
United States Environmental Protection Agency

Research and Development

Environmental Research Laboratory Corvallis, OR 97333 EPA 600/3-89/038a October 1989

SEPA

Wetland Creation and Restoration: The Status of the Science Vol. I



EPA/600/3-89/038 October 1989

WETLAND CREATION AND RESTORATION: THE STATUS OF THE SCIENCE

ŝ,

Volume I: Regional Reviews

Edited by:

Jon A. Kusler Association of State Wetland Managers Box 2463 Berne, New York 12025

and

Mary E. Kentula NSI Technology Services Corporation U.S. EPA Environmental Research Laboratory 200 S.W. 35th Street Corvallis, Oregon 97333

DISCLAIMER/CREDITS ON CONTRACTS

This project has been funded by the United States Environmental Protection Agency (EPA) and conducted at EPA's Research Laboratory in Corvallis, Oregon, through Contract 68-C8-0006 to NSI Technology Services Corp. and Contract CR-814298-01-0 to the Association of State Wetland Managers. It has been subjected to the Agency's peer review and approved for publication.

This document reflects the diverse points of view and writing styles of the authors. The opinions expressed herein are those of the authors and do not necessarily reflect those of the EPA. The official endorsement of the Agency should not be inferred.

Mention of trade names of commercial products does not constitute endorsement or recommendation for use.

22

Cover by Kathryn Torvik

CONTENTS

VOLUME I: REGIONAL REVIEWS

Foreword
Introduction
Executive Summary
Wetland Mitigation Along the Pacific Coast of the United States 1 Michael Josselyn, Joy Zedler, and Theodore Griswold
Creation and Restoration of Tidal Wetlands of the Southeastern United States
Creation and Restoration of Coastal Plain Wetlands in Florida
Creation and Restoration of Coastal Wetlands in Puerto Rico and the U.S. Virgin Islands 103 Roy R. Lewis, III
Creation, Restoration, and Enhancement of Marshes of the Northcentral Gulf Coast
Creation and Restoration of the Coastal Wetlands of the Northeastern United States
Regional Analysis of the Creation and Restoration of Seagrass Systems
Creation and Restoration of Forested Wetland Vegetation in the Southeastern United States 199 Andre F. Clewell and Russ Lea
Freshwater Marsh Creation and Restoration in the Southeast
Restoration and Creation of Palustrine Wetlands Associated with Riverine Systems of the Glaciated Northeast
Regional Analysis of the Creation and Restoration of Kettle and Pothole Wetlands
Regional Analysis of Fringe Wetlands in the Midwest: Creation and Restoration
Creation and Restoration of Riparian Wetlands in the Agricultural Midwest
The Creation and Restoration of Riparian Habitat in Southwestern Arid and Semi-Arid Regions 359 Steven W. Carothers, G. Scott Mills, and R. Roy Johnson
Restoration of Degraded Riverine/Riparian Habitat in the Great Basin and Snake River Regions 377 Sherman E. Jensen and William S. Platts
Riparian Wetland Creation and Restoration in the Far West: A Compilation of Information 417 John T. Stanley
Overview and Future Directions

VOLUME II: PERSPECTIVES

Wetland Restoration/Creation/Enhancement Terminology: Suggestions for Standardization 1 Roy R. Lewis, III
Information Needs in the Planning Process for Wetland Creation and Restoration 9 Edgar W. Garbisch
Wetland Evaluation for Restoration and Creation
Wetland Dynamics: Considerations for Restored and Created Wetlands
Restoration of the Pulse Control Function of Wetlands and Its Relationship to Water Quality Objectives
Vegetation Dynamics in Relation to Wetland Creation
Long-term Evaluation of Wetland Creation Projects
Regional Aspects of Wetlands Restoration and Enhancement in the Urban Waterfront Environment 85 John R. Clark
Waterfowl Management Techniques for Wetland Enhancement, Restoration and Creation Useful in Mitigation Procedures
Wetland and Waterbody Restoration and Creation Associated with Mining
Mitigation and The Section 404 Program: A Perspective
Options to be Considered in Preparation and Evaluation of Mitigation Plans
Contributors 159

FOREWORD

v

Attempts to compensate for wetland losses by creating new wetlands or restoring degraded ones have greatly increased in recent years in federal, state, and local wetland protection efforts. The scientific and policy questions generated by such efforts have been intensely debated by regulators, developers, consultants, and academics. While research and dialogue show wide agreement on several key points with regard to restoration and creation, many doubts remain regarding technical certainties and proper utilization of creation or restoration to compensate for new impacts to wetlands.

In 1985, the Environmental Protection Agency (EPA) began a multiyear research program to examine the scientific issues which result from wetland creation and restoration. EPA's Office of Research and Development (ORD) manages this program through its Environmental Research Laboratory in Corvallis, Oregon. As part of this overall program, ORD embarked on an effort to synthesize the knowledge accumulated to date into a statement of the status of the science of wetland creation and restoration. The Agency views this document as a first step in meeting the needs of wetlands regulators for an analytical framework from which to make decisions concerning wetland creation and restoration. Although intended for use primarily by federal staff involved with the Clean Water Act Section 404 program, this status report should prove useful to state regulatory personnel as well as to the private sector.

The report describes current scientific knowledge involved with wetland creation and restoration from a regional perspective and from the perspective of selected common denominator topics. It is to be noted that the report focuses on scientific issues with restoration and creation, not on policy issues. It identifies the limits of our knowledge and attempts to set priorities for future research.

A wide range of pertinent scientific and technical data, plus the hands-on information which has accumulated in recent years was compiled. A thorough literature synthesis was undertaken which incorporated available data from across the country. This information was then integrated to assess the status of wetland creation and restoration on a regional basis. The authors of the papers attempted to infer broad similarities and general mitigation "truths", both positive and negative, with respect to potential success of wetland creation and restoration projects. In addition to information routinely collected in specific research efforts, they attempted to draw upon material which has not been reported in the juried literature.

Beyond the "cold facts" literature review, the synthesis achieved a valuable goal which is central to the development of a status report--the effort gathered scientists and technicians together who represent much of the expertise concerning mitigation in the United States. It was also the goal of those directly involved to review, analyze, touch upon, or discuss the various concepts and findings which numerous unnamed individuals have brought to this discourse on wetland restoration and creation.

The EPA is thankful to all those individuals, both named and unnamed, who helped to focus and compile information. The time and effort given by these individuals, particularly those experts who have assisted the EPA Corvallis Research Lab, are greatly appreciated. The content of this status report evidences quite clearly the enthusiasm, conviction, and professionalism of the experts throughout the United States who participated.

One note of caution on the use of this report: it is not a policy document, nor is it intended to define, express or endorse any federal policy toward many tough issues in wetland mitigation, such as inkind/out-of-kind compensation or on-site/off-site approaches. The views expressed are those of the authors and not necessarily those of the Agency.

We hope you will find the document useful and stimulating.

The Office of Wetlands Protection

BACKGROUND

The U.S. Fish and Wildlife Service estimated that 30-40% of the original wetlands in the United States have been lost and that destruction continues at 300-400,000 acres per year (Tiner 1984). In the last decade, interest has increased in wetland restoration and creation at all levels of government, in the scientific community, and in the private sector. Restoration and creation have been advocated to:

- -- reduce the impacts of activities in or near wetlands,
- -- compensate for additional losses,
- restore or replace wetlands already degraded or destroyed, and
- -- serve various new functions such as wastewater treatment, aquaculture, and waterfowl habitat.

The U.S. Environmental Protection Agency in January 1986 adopted a Wetlands Research Plan (Zedler and Kentula 1986) to assist the Agency in implementing its responsibilities to protect the nation's wetlands resource. Agency personnel surveyed in the planning process agreed that there was a pressing need to determine how well created and restored wetlands compensate for losses permitted under Section 404 of the Clean Water Act. The research proposed was designed to improve methods of creating, restoring, and enhancing wetlands and wetland functions; to provide guidance for the design of effective projects; and to develop methods for evaluating the potential and actual success of projects.

This status report is the first major publication resulting from the research initiated on wetland creation and restoration. Conceived as a mechanism for identifying the adequacy of the available information, this status report will help set priorities for the research program and provide Agency personnel with an analytical framework for making 404 permit decisions based on the status of the science of wetland creation and restoration.

Concern about the status of the wetland resource and interest in enhancing it through wetland creation and restoration continues to be strong in the U.S. Numerous meetings and symposia have been held to discuss wetlands issues. Recently, at the request of the EPA, the Conservation Foundation convened the National Wetlands Policy Forum to address major policy concerns. The goal was to develop sound, broadly supported guidance on how federal, state, and local wetlands policy could be improved. In its final report (The Conservation Foundation 1988) the Forum specifically recommended that: "the nation establish a national wetlands protection policy to achieve no overall net loss of the nation's remaining wetlands base, as defined by acreage and function, and to restore and create wetlands, where feasible, to increase the quality and quantity of the nation's wetland resource base".

The Forum went on to emphasize that the goal of no net loss does not imply that individual wetlands will be untouchable. Therefore, a substantial increase in efforts to restore and create wetlands is inherent to attaining the Forum's objective. These recommendations attest to the timeliness of the research prescribed in the EPA Wetlands Research Plan (Zedler and Kentula 1986).

This status report is not the first attempt to gather information on wetland creation and restoration (Table 1). Previous works are cited throughout this report. The purpose of this endeavor was to build upon previous work, not to duplicate it. An effort was made to capture information not published elsewhere and incorporate it with published literature to produce a unique resource.

HOW THE REPORT WAS PREPARED

A meeting was held in February 1987 to discuss a draft plan for this status report. The objectives were to insure that appropriate topics were covered and presented in a format that would be useful to Agency 404 personnel. At the meeting the scientists actively involved in wetland creation and restoration, who ultimately became authors for the chapters in the report, together with representatives of the EPA Regions and the Office of Wetlands Protection critiqued a proposed outline and a list of potential topics. Key questions considered were: What information about wetland creation and restoration is needed? For what wetland types in what parts of the country is there sufficient information about creation and restoration to form a unit for a regional review? What specific information should be presented in each of the regional reviews and how should it be organized? The recommendations were incorporated into the final plan. The authors were then commissioned to prepare individual chapters in the report. Once prepared in draft form, the papers underwent an extensive peer review process.

The authors of the chapters in this volume were selected because of their expertise in particular areas of wetland science or their active involvement in a specific aspect of wetland creation and restoration. An effort was made to separate the Table 1. The best known of the compilations of information on wetland creation and restoration in the U.S.

PROCEEDINGS OF THE ANNUAL CONFERENCE ON WETLANDS RESTORATION AND CREATION

15 years of proceedings sponsored by the Hillsborough Community College, Tampa, Florida

THE WORK OF THE DREDGED MATERIAL PROGRAM OF THE U.S. ARMY CORPS OF ENGINEERS

See reports published, such as:

Saucier, R.T., C.C. Calhoun, Jr., R.M. Engler, T.R. Patin, and H.K. Smith. 1978. Executive overview and detailed summary: dredged material research program. Tech. Rep. DS-78-212. U.S. Army Engineers Waterways Exp. Station, Vicksburg, Mississippi.

Newling, C.J. and M.C. Landin. 1985. Long-term monitoring of habitat development at upland and wetland dredge material disposal sites, 1974-1982. Tech. Rep. D-85-5. U.S. Army Engineers Waterway Exp. Station, Vicksburg, Mississippi.

CREATION AND RESTORATION OF COASTAL PLANT COMMUNITIES

1982. Lewis, R.R. (Ed.). CRC Press, Inc., Boca Raton, Florida.

WETLAND RESTORATION AND ENHANCEMENT IN CALIFORNIA

1982. Josselyn, M. (Ed.). Rep. T-CSGCP-007. Tiburon Centr. Environ. Studies, Tiburon, California.

WETLAND CREATION AND RESTORATION IN THE UNITED STATES FROM 1970 TO 1985: AN ANNOTATED BIBLIOGRAPHY

1986. Wolf, R.B., L.C. Lee and R.R. Sharitz. Wetlands 6(1): 1-88.

MITIGATING FRESHWATER WETLAND ALTERATIONS IN THE GLACIATED NORTHEASTERN UNITED STATES: AN ASSESSMENT OF THE SCIENCE BASE.

1987. Larson, J.S. and C. Niell (Eds.). Publ. 87-1. Environ. Inst., Univ. Mass., Amherst, Massachusetts.

WETLAND FUNCTIONS, REHABILITATION, AND CREATION IN THE PACIFIC NORTHWEST: THE STATE OF OUR UNDERSTANDING

1987. Strickland, R. (Ed.). Publ. 86-14. Wash. State Dept. Ecol., Olympia, Washington.

PROCEEDINGS OF THE NATIONAL WETLAND SYMPOSIUM: MITIGATION OF IMPACTS AND LOSSES

1988. Kusler, J.A., M.L. Quammen and G. Brooks (Eds.). Association of State Wetland Managers, Berne, New York.

PROCEEDINGS OF A CONFERENCE: INCREASING OUR WETLAND RESOURCES

1988. Zelanzny, J. and J.S. Feierabend. Nat. Wildl. Fed., Washington, D.C. science perspectives presented in this status report from the policy views of agencies involved in wetland management. Therefore, primarily scientists who are not associated with a government agency were commissioned to prepare papers. Authors were also requested to avoid policy judgments on key topics fraught with policy implications, such as onsite/offsite mitigation, inkind/out-of-kind mitigation, and mitigation banks.

It was also recognized that the success of this project depended on the participation of the many other experts in the field. Attempts were made to involve them through presentations and discussions at meetings of wetland scientists, the information gathering process, and the review procedure.

Meetings of authors were held to assess their progress at various stages of the project. To get early feedback, authors also presented outlines of their papers in special sessions of previously scheduled meetings of wetland scientists, such as the annual meeting of the Society of Wetland Scientists. EPA personnel were encouraged to attend and to provide input. Authors of regional reviews of inland and coastal wetlands were later assembled in separate meetings to discuss their first drafts and to identify common issues. In September 1987, some of the authors presented their draft papers at the Association of State Wetland Manager's National Symposium: Hydrology.

The National Wetland Technical Council was invited to assist in the evaluation of research needs. A meeting of the Council was held to discuss the research issues presented in the draft manuscripts. The Council's recommendations are reported in the statement of research needs which constitutes the final chapter of Volume I, prepared by Council members Dr. Joy B. Zedler and Dr. Milton W. Weller.

WHAT THE REPORT IS AND IS NOT

This report is a preliminary evaluation of the status of the science of wetland creation and restoration in the United States. It is, by no means, the final word. It intentionally avoids a variety of key issues which were deemed more policy than scientific in nature.

This status report is composed of two volumes. The first volume is a series of regional reviews. Each review summarizes wetland creation and restoration experiences in broadly defined wetland "regions" (e.g., Pacific coastal wetlands, wooded wetlands of the Southeast). The authors were asked to summarize the available information, identify what has and has not been learned, and recommend research priorities. Their primary task was to synthesize and evaluate information from as many sources as possible, including personal

experience.

The second volume is a series of theme papers, covering a wide range of topics of general application to wetland creation and restoration (hydrology, management techniques, planning).

The amount and quality of information available to the authors was uneven by region and topic, so the papers vary in length and level of detail. This is particularly apparent in the regional reviews. The most quantitative and best documented information was available for Atlantic coastal wetlands, consequently, the reports on these systems heavily cite the juried literature. Conversely, information on the creation and restoration of inland freshwater wetlands was spotty, at best, so the authors drew more heavily on personal experience.

Much was learned from this effort to document the status of the science despite the information gaps; the key conclusions are presented in the Executive Summary. Throughout the preparation of this report, authors and informed contributors continually affirmed that the creation and restoration of wetlands is a complex and often difficult task. This, in turn, pointed to the need for setting clear, ecologically sound goals for projects and developing quantitative methods for determining if they have been met. To validate the goal setting process, wetland science must progress. and the role of wetlands in the landscape must be understood. Only then can one truly evaluate which ecological functions of naturally occurring wetlands are provided by created and restored wetlands.

ACKNOWLEDGEMENTS

We appreciate the contribution made by many individuals during the preparation of this status report. Personnel from the EPA Office of Wetlands Protection and Regions responded generously with their time when we needed advice and reviews. Dr. Eric M. Preston, the EPA Project Officer, was supportive of the effort and provided valuable advice.

We especially want to thank those who contributed information, in many cases data from personal files. With these contributions previously unpublished material is now available. A host of wetland scientists and managers reviewed the manuscripts, providing valuable counsel that led to improved papers. Dr. Mary Landin of the U.S. Army Corps of Engineers' Waterways Experiment Station, Dr. Charles Seqelquist of the U.S. Fish and Wildlife Service's National Ecology Center, and Dr. Mary Watzin of the U.S. Fish and Wildlife Service's National Wetlands Research Center coordinated reviews of all the manuscripts from their respective labs. The manuscripts were copy edited by Gail Brooks and word-processed by Joyce G. Caron and Carol DeYoung. Members of the EPA Wetlands Research Team responded, sometimes at a moment's notice, with help on a variety of tasks. Arthur D. Sherman balanced numerous jobs, while tracking the progress of the individual papers. Without his assistance many tasks in this project could not have been completed. Stephanie Gwin, Frances Morris, Jean Sifneos, and Donna Frostholm performed a myriad of chores to prepare the manuscripts for printing. Their attention to detail was greatly appreciated.

Jon and I want to personally thank the authors of this document. They responded to our requests with enthusiasm and a sense of humor, despite the short deadlines that we set. Most of all, we appreciate their dedication to this project and their commitment to the advancement of wetland science.

Mary E. Kentula and Jon A. Kusler

LITERATURE CITED

- The Conservation Foundation. 1988. Protecting America's Wetlands: An Action Agenda; The Final Report of the National Wetlands Policy Forum. Washington, D.C.
- Tiner, R.W., Jr. 1984. Wetlands of the United States: Current Status and Recent Trends. U.S. Fish and Wildlife Service, National Wetland Inventory. Washington, D.C.
- Zedler, J.B. and M.E. Kentula. 1986. Wetland Research Plan. EPA/600/3-86/009, Environmental Research Lab., U.S. Environmental Protection Agency, Corvallis, Oregon. Nat. Tech. Infor. Serv. Accession No. PB86 158 656/AS.

х

EXECUTIVE SUMMARY

Jon A. Kusler and Mary E. Kentula

INTRODUCTION

This executive summary is divided into three principal sections: (1) conclusions concerning the adequacy of our scientific understanding concerning wetland restoration and creation; (2) recommendations for filling the gaps in scientific knowledge; and (3) recommendations for wetland managers with regard to restoration and creation based upon the status of our scientific understanding.

The following general conclusions are offered with regard to the adequacy of our scientific understanding and the success of restoration and creation projects in meeting particular project goals.

ADEQUACY OF THE SCIENCE BASE

1. Practical experience and the available science base on restoration and creation are limited for most types and vary regionally.

Experience in wetland restoration and creation varies with region and wetland type, as does the evaluation and reporting of such experience in the scientific literature. Hundreds and perhaps thousands of coastal and estuarine mitigation projects have been constructed along the Eastern seaboard. These projects have been subject to a fair amount of follow-up monitoring and have been quite widely reported in the literature. Fewer projects have been implemented on the Gulf and Pacific coasts and, correspondingly, there is a smaller literature base.

In general, much less is known about restoring or creating inland wetlands. However, two types of inland wetland projects have been quite common: impoundments to create waterfowl and wildlife marshes, and creation of marshes on dredged spoil areas along major rivers. Despite the number of these impoundment projects and a relatively large literature base dealing with waterfowl production and other related topics, only a modest portion of the literature critically examines these efforts. A modest literature base is available on wetlands created on dredged spoil. The best known research is that of the U.S. Army Corps of Engineers Dredged Materials Program.

2. Most wetland restoration and creation projects do not have specified goals, complicating efforts to evaluate "success".

Project goals have rarely been specified, even in cases where wetlands have been intentionally restored or created. This has complicated efforts to evaluate "success". Lacking such goals, success has commonly been interpreted as the establishment of vegetation that covers a percentage of the site and exists for a defined period of time (e.g., 2-3 years). Such measures of success, however, do not indicate that a project is functioning properly nor that it will persist over time. Often these criteria have some relationship to the characteristics of natural wetlands of the same type in the region, but this relationship is limited. In the rare cases where project goals have been formulated and follow-up studies conducted, there have been situations where failure to meet specific goals has occurred although there was partial or total revegetation of the site.

Ideally, success should be measured as the degree to which the functional replacement of natural systems has been achieved. This is much more difficult to assess and cannot be routinely quantitatively determined. The ability to estimate success of future projects will be fostered through establishing specific goals that can be targeted in an evaluation.

3. Monitoring of wetland restoration and creation projects has been uncommon.

Despite thousands of instances in which wetlands have been intentionally or unintentionally restored or created in the United States, in the last 50 years there has been very little short term monitoring and even less long term monitoring of sites. Monitoring of sites and comparisons with naturally occurring wetlands over time would provide a variety of information including rates of revegetation, repopulation by animal species, and redevelopment of soil profiles, patterns of succession, and evidence of persistence.

Executive Summary

SUCCESS OF RESTORATION AND CREATION

1. Restoration or creation of a wetland that "totally duplicates" a naturally-occurring wetland is impossible; however, some systems may be approximated and individual wetland functions may be restored or created.

Total duplication of natural wetlands is impossible due to the complexity and variation in natural as well as created or restored systems and the subtle relationships of hydrology, soils, vegetation, animal life, and nutrients which may have developed over thousands of years in natural systems. Nevertheless, experience to date suggests that some types of wetlands can be approximated and certain wetland functions can be restored, created, or enhanced in particular contexts. It is often possible to restore or create a wetland with vegetation resembling that of a naturally-occurring wetland. This does not mean, however, that it will have habitat or other values equaling those of a natural wetland nor that such a wetland will be a persistent, i.e., long term, feature in the landscape, as are many natural wetlands.

2. Partial project failures are common.

For certain types of wetlands, total failures have been common (e.g., seagrasses, certain forested wetlands). Although the reasons for partial or total failures differ, common problems include:

- lack of basic scientific knowledge;
- lack of staff expertise in design, and lack of project supervision during implementation phases;
- * improper site conditions (e.g., water supply, hydroperiod, water depth, water velocity, salinity, wave action, substrate, nutrient concentration, light availability, sedimentation rate, improper grades (slopes);
- * invasion by exotic species;
- * grazing by geese, muskrats, other animals:
- destruction of vegetation or the substrate by floods, erosion, fires, other catastrophic events;
- * failure of projects to be carried out as planned;
- failure to protect projects from on-site and offsite impacts such as sediments, toxics, off-road vehicles, groundwater pumping, etc.; and
- failure to adequately maintain water levels.

3. Success varies with the type of wetland and target functions including the requirements of target species.

A relatively high degree of success has been achieved with revegetation of coastal, estuarine, and freshwater marshes because elevations are less critical than for forested or shrub wetlands, native seed stocks are often present, and natural revegetation often occurs. Marsh vegetation also quickly reaches maturity in comparison with shrub or forest vegetation. However, some types of marshes, such as those dominated by <u>Spartina</u> <u>patens</u>, have been difficult to restore or recreate due to sensitive elevation requirements.

Much less success has been achieved to date with seagrasses and forested wetlands. The reasons for lack of success for seagrasses are not altogether clear, although use of a site where seagrasses have previously grown seems to improve the chances for establishing the plants. Lack of success for forested wetlands is due, at least in part, to their sensitive long term hydrologic requirements. Such systems also reach maturity slowly.

Although certain types of wetland vegetation may be restored or created, there have been few studies concerning the use of restored or created wetlands by particular animal species. Restoration or creation of habitat for ecologically sensitive animal or plant species is particularly difficult.

4. The ability to restore or create particular wetland functions varies by function.

The ability to restore or create particular wetland functions is influenced by (1) the amount of basic scientific knowledge available concerning the wetland function; (2) the ease and cost of restoring or creating certain characteristics (e.g., topography may be created with relative ease, while creation of infiltration capacity is difficult); and (3) varying probabilities that structural characteristics will give rise to specific functions. For example (note this is meant to be illustrative only):

- * Flood storage and flood conveyance functions can be quantitatively assessed and restored or created with some certainty by applying the results of hydrologic studies. Topography is the critical parameter and this is probably the easiest parameter to restore or recreate.
- * Waterfowl production functions may be assessed or created with fair confidence in some contexts, due to the large amount of experience, scientific knowledge, and information on marsh design, and marshes are, relatively speaking, easily restored or recreated.
- * Wetland aesthetics may or may not be difficult

to restore or create, depending on the wetland type and the site conditions. Visual characteristics are, in general, much easier to restore than subtle ecological functions.

- * Some fisheries functions may be assessed and restored or created. However, the ability to restore or create fisheries habitat will depend on the species and the site conditions.
- * Some food chain functions may be assessed, restored, or created. Other more subtle functions are difficult due to the lack of basic scientific knowledge and experience.
- * Certain pollution control functions (e.g., sediment trapping) may be relatively easy to assess and create. However, others (e.g., immobilization of toxic metals) may be difficult to create, particularly in the long term because of uncertainties concerning the long term fate of pollutants in wetlands and their impact on the wetland system.
- * Groundwater recharge and discharge functions are difficult to assess and create. One confounding factor is that soil permeability may change in a creation or restoration context (e.g., a sandy substrate may quickly become impermeable due to deposition of organics).
- * Heritage or archaeological functions (e.g., a shell midden located in a marsh) are impossible to restore or create since they depend upon history for their value.

5. Long term success may be quite different from short term success.

Revegetation of a restored or created wetland over a short period of time (e.g., one year) is no guarantee that the area will continue to function over time. Unanticipated fluctuations in hydrology are a particularly serious problem for efforts to restore or create wetland types (e.g., forested wetlands) with very sensitive elevation or hydroperiod requirements. Droughts or floods may destroy or change the targeted species composition of projects.

Hydrologic fluctuations also occur in natural wetlands. But hydrologic minima and maxima as well as "normal" conditions exist within tolerable ranges at particular locations, otherwise the natural wetland types would not exist. Natural wetlands have been tried and tested by natural processes and are, in many instances, "survivors".

Long term damage to or destruction of restored or created systems may be due to many other factors in addition to unanticipated hydrologic changes. Common threats include pollution, erosion and wave damage, off-road vehicle traffic, and grazing. Excessive sediment is a serious problem for many restored or created wetlands located in urban areas with high rates of erosion and sedimentation. Unlike many natural wetlands, restored or created wetlands also often lack erosional equilibrium (in a geomorphologic sense) with their watersheds.

6. Long term success depends upon the ability to assess, recreate, and manipulate hydrology.

The success of a project depends to a considerable extent, upon the ease with which the hydrology can be determined and established, the availability of appropriate seeds and plant stocks, the rate of growth of key species, the water level manipulation potential built into the project, and other factors. To date, the least success has been achieved for wetlands for which it is very difficult to restore or create the proper hydrology. In general, the ease with which a project can be constructed and the probability of its success are:

- Greatest overall for estuarine marshes due to (1) the relative ease of determining proper hydrology; (2) the experience and literature base available on restoration and creation; (3) the relatively small number of wetland plant species that must be dealt with; (4) the general availability of seeds and plant stocks; and (5) the ease of establishing many of the plant species. However, it is difficult or impossible to restore or create certain estuarine wetland types due to narrow tidal range or salinity tolerances, e.g., high marshes dominated by Spartina patens on the East Coast. The same is true of estuarine wetlands in regions or areas with unique local conditions, e.g., the hypersaline soils common in southern California salt marshes.
- * Second greatest for coastal marshes for the same reasons as those given for estuarine wetlands. However, high wave energies and tidal ranges of the open coast reduce the probability of success.
- * Third greatest for freshwater marshes along lakes, rivers, and streams. The surface water elevations can often be determined from stream or lake gauging records. There is a fair amount of literature and experience in restoring and managing these systems. However, vegetation types are often more complex than those of coastal and estuarine systems. Problems with exotic species are common. Determination and restoration or creation of hydrology (including flood levels) and hydrology/sediment relationships are more difficult. This is frequently compounded by altered hydrology and sedimentation patterns due to dams and water extractions.

- Fourth greatest for isolated marshes supplied predominantly by surface water. There is limited experience and literature on restoring or creating such wetlands except for waterfowl production where water levels are manipulated on a continuing basis. Determination and restoration of hydrology is very difficult unless mechanisms are available for actively managing the water supply. Depending on the wetland type, plant assemblages can also be complex.
- Fifth greatest for forested wetlands along lakes, rivers, and streams. Determination and restoration or creation of hydrology is very difficult due to narrow ranges of tolerance. Water regimes may be evaluated with the use of records for adjacent waters, but such records are often not sensitive enough. There is also limited literature or experience in restoring such systems. Vegetation is diverse; both the understory and canopy communities may need to be established. Moreover, it may take many years for a mature forest to develop.
- Sixth greatest for isolated freshwater wetlands (ranging from marshes to forested wetlands) supplied predominantly with ground water. Determining and creating the hydrology is very difficult. There is limited experience and literature except on some prairie pothole wetlands.
- 7. Success often depends upon the long term ability to manage, protect, and manipulate wetlands and adjacent buffer areas.

Restored or created wetlands are often in need of "mid course corrections" and management over time. Original design specifications may be insufficient to achieve project goals. Created or restored wetlands are also particularly susceptible to invasion by exotic species, sedimentation, pollution, and other impacts due to their location in urban settings and the inherent instability of many of their systems. Careful monitoring of systems after their original establishment and the ability to make mid course corrections and, in some instances, to actively manage the systems, are often critical to long term success.

Efforts to create or enhance waterfowl habitat by wildlife agencies and private organizations through the use of dikes, small dams, and other water control structures have been quite successful due, in large measure, to the ability to control and alter the hydrologic regime over time. Water levels may be changed if original water elevations prove incorrect for planned revegetation. Drawdown and flooding may be used to control exotics and vegetation successional sequences.

However, most wetland restoration or creation efforts proposed by private and public developers do not involve water control measures. In addition, few developers are willing to accept long term responsibility for managing systems. Water level manipulation capability and long term management capability are also insufficient, in themselves, without long term assurances that the system will be managed to achieve particular wetland functional goals. For example, water level manipulation and long term management capability exist for most flood control, stormwater, and water supply reservoirs. But wetlands along the margins of these reservoirs are often destroyed by fluctuations in water levels dictated by the primary management goals.

Restored or created wetlands should be designed as self sustaining or self managing systems unless a project sponsor (such as a wildlife agency or duck club) clearly has the incentive and capability for long term management to optimize wetland values.

The management needs of restored or created wetlands are not limited to water level manipulation. Common management needs for both wetlands subject to water level manipulation and those not subject to such manipulation include:

- -- Replanting, regrading, and other mid-course corrections.
- -- Establishment of buffers to protect wetlands from sediment, excessive nutrients, pesticides, foot traffic, or other impacts from adjacent lands.
- -- Establishment (in some instances) of fences and barriers to restrict foot traffic, off-road vehicles, and grazing animals in wetlands.
- Adoption of point and non-point source pollution controls for streams, drainage ditches, and runoff flowing into wetlands.
- -- Control of exotics by burning, mechanical removal, herbicides, or other measures.
- Periodic dredging of certain portions of wetlands subject to high rates of sedimentation (e.g., stormwater facilities).

8. Success depends upon expertise in project design and upon careful project supervision.

Hydrologic and biological as well as botanical and engineering expertise are needed in the design of many projects. In addition, the involvement of experts with prior experience in wetland restoration or creation is highly desirable. This is particularly true where a wetland with multiple functions is to be created from an upland site. Less expertise may be needed where restoration is to occur, the original hydrology is intact, and nearby natural seed stocks exist.

Careful project supervision is also needed to insure implementation of project design. It is not enough to design a project and turn it over to traditional construction personnel. For example, bulldozer operators often need guidance with regard to critical elevation requirements, drainage, and the spreading of stockpiled soil. Plantings must be shaded from the sun and kept moist until they are placed in the ground.

9. "Cook book" approaches for wetland restoration or creation will likely be only partially successful.

Too little is known from a scientific perspective about wetland restoration to provide rigid, "cook book" guidance. The interdependence of a large number of site-specific factors also warrants against too rigid an approach. For example, in a salt marsh, maxima and minima in hydrologic conditions for particular plant species may depend not only on elevation but on salinity, wave action, light, nutrients, and other factors. Often the best model is a nearby wetland of similar type.

Although "cook book" prescribing rigid design criteria are not desirable, guidance documents suggesting ranges of conditions conducive to success are possible. Requirements for wetland creation that incorporate such general criteria, combined with incentives and flexibility to allow for experimentation offer an increased probability of success as well as a contribution to the information base.

FILLING THE GAPS IN SCIENTIFIC KNOWLEDGE

A variety of measures are needed to fill the gaps in our scientific knowledge. Authors list specific research needs in their papers. The National Wetland Technical Council provides an overview of research needs in the final paper of Volume I of this report (see Zedler and Weller).

The full range of topics needing further research is impressive and perhaps intimidating, given the limited funds available for wetland research. Cost effective measures will be needed to fill the gaps, relying, to the extent possible, upon cooperative sources of funding and innovative strategies. For example, the private and public development sector may be able to provide a portion of the needed research through the monitoring of various restoration and creation projects. Research in wetland restoration and creation may also take place cost-effectively as part of broader lake restoration, strip mine restoration, river restoration, reforestation, Superfund clean up, or post natural disaster (flood, fire, landslide) recovery efforts. Some of the measures needed to fill the gaps include:

1. Systematic monitoring of restoration or creation projects.

Given the high cost of demonstration projects, the greatest potential for filling gaps in scientific knowledge may lie with careful monitoring of selected types of new restoration or creation projects.Standardized methods for project evaluation and project monitoring are needed to facilitate determination of "success" and comparisons between systems and approaches. A regional and national database on projects should be created.

Monitoring should involve:

- -- Careful baseline studies on the original wetland systems before they are degraded or destroyed,
- Monitoring of selected features of the new or restored systems at periodic intervals (e.g., six months, a year, three years, five years, ten years, twenty-five years, etc.) to determine characteristics of the restored or created wetlands (vegetation types, vegetation growth rates, fauna, etc.), functions of the wetlands and persistence of the wetlands. The precise features needing monitoring and the level of monitoring detail will differ, depending upon the type of wetland and specific research need.

Monitoring of new projects can be made a condition of project approval, although, equitably and practically, there must be limits to the prior or post-construction studies and to the duration of the post-construction monitoring period. Project sponsors may be required to carry out monitoring to insure project success over a specified period of time, but they may balk at more basic research responsibilities. Cooperative projects between project sponsors and academic institutions and non profit or government research organizations may reduce the burden on project sponsors while improving the quality of long term monitoring. Such cooperative projects may also involve comparisons between restored or created wetlands and natural wetlands in the region.

After the fact monitoring of restoration and creation projects already in existence may also provide invaluable information, although many such projects lack detailed baseline information concerning the original wetland or the specifics of the restoration or creation effort (e.g., size, substrate, planting, etc.).

2. Demonstration projects.

Wetland demonstration projects established by universities, research laboratories, or agencies to test various restoration or creation approaches offer the greatest "control" and have the greatest potential for answering some research questions. The National Wetland Technical Council (see Zedler and Weller, this volume) recommends the establishment of a series of such demonstration projects on a regional basis. However, such projects will likely be expensive to establish and monitor. Funds may be generated by making such projects multi-objective like the riverine wetland demonstration projects on the Des Plaines River north of Chicago established by Wetland Research. This demonstration project also provides a regional park and wetland education area.

3. Traditional scientific research.

More traditional scientific research is needed on a wide variety of specific topics. Many of the topics relate to basic issues in wetland science, not simply wetland restoration or creation. Some of this research needs to be conducted on natural as well as altered or created systems. The research could involve laboratory experiments, traditional field research, the monitoring of restoration or creation projects, and the establishment of demonstration projects.

Particularly critical topics include:

- 1. The hydrologic needs and requirements of various plants and animals, minima water depths, hydroperiod, velocity, dissolved nutrients, and the role of large scale but infrequent hydrologic events such as floods and long term fluctuations in water levels.
- 2. The importance of substrate to flora, fauna, and various wetland functions such as removal of toxics.
- 3. Characteristics of rates of natural revegetation in contrast with various types of plantings.
- 4. A comparison of the functions of natural versus restored or created wetlands with special emphasis upon habitat value for a broad range of species, food chain support, and water quality protection and enhancement functions.
- 5. An evaluation of the stability and persistence of restored or created systems in various contexts and in comparison with natural systems.
- 6. An evaluation of the impact of sediment, nutrients, toxic runoff, pedestrian use, use by off-road vehicles, grazing, and other impacts upon restored or created wetlands and their

functions in various contexts. Further investigation of management alternatives to reduce or compensate for such impacts is also needed.

7. Landscape level comparisons of natural and restored or constructed systems from a broad range of perspectives (see Zedler and Weller, this volume).

Further research into wetland restoration and creation will help provide the scientific know-how for restoring systems which are already degraded as well as for reducing future impacts. It will, more broadly, test the limits of knowledge of wetland ecosystems and how they function. The result will be the production of invaluable, broadly applicable, scientific information. Without such knowledge, the restoration and creation of wetlands in many contexts will continue to be largely a matter of trial and error.

4. Continued synthesis of existing scientific knowledge.

Additional specific guidance documents based upon existing information could be prepared for the restoration and creation of specific types of wetlands and specific functions. The present synthesis, like previous efforts, has been limited by time, funding, and geographical scope. Moreover, pertinent information is constantly being generated.

Such synthesis efforts might productively draw upon the "grey" wetland literature, such as permit files and the records of wildlife refuge managers and nonprofit land management organizations. They might also productively draw (where applicable) upon the larger body of scientific literature with information of potential interest to specific aspects of restoration or creation. These include scientific reports and studies pertaining to restoration of lakes, restoration of streams, restoration of strip-mined areas, Superfund clean up efforts, and restoration of other ecological systems such as prairies. Studies of natural response and recovery processes for systems impacted by floods, volcanoes, fires, and other natural processes should also be consulted.

Synthesis efforts should focus not only upon the creation or restoration of systems but their subsequent maintenance and management. Particularly good candidates for such syntheses (because of the large number of restoration or creation efforts now being attempted) include:

- Wetlands created to serve as stormwater detention areas,
- Wetlands along the margins of flood control and water supply reservoirs and other

impoundments designed to provide habitat, control erosion, protect water quality, etc.,

Wetlands designed to serve as primary, secondary, or tertiary treatment facilities.

÷

RECOMMENDATIONS FOR WETLAND MANAGERS

There are many policy questions and mixed policy-science questions which the wetland regulator must address in evaluating permits proposing wetland restoration and creation such as prior site analysis requirements (e.g., alternative site analysis); acceptable levels of degradation for the original wetlands; desired levels of compensation (e.g., acreage ratios); types of compensation (e.g., in-kind, out-of-kind), and location of compensation (on-site, off-site). These questions were not addressed by the present study which focused only upon the adequacy of the scientific base for wetland restoration and creation. However, based upon this science review, recommendations may be made which have broad scale applicability to restoration or creation efforts wherever they may occur:

1. Wetland restoration and creation proposals must be viewed with great care, particularly where promises are made to "restore" or "recreate" a natural system in exchange for a permit to destroy or degrade an existing more or less natural system.

Experience to date indicates that too little is known about restoration and creation and there are too many variables to predict "success" for restoration or creation in many contexts. There have been too few projects with too little monitoring, and, there is too limited a literature base. This does not mean, however, that wetlands with characteristics approximating certain natural wetlands or with specific functions resembling those of the natural wetlands cannot, in some instances, be restored or created. Enough is known to suggest key factors or considerations in restoration and creation. And there is a considerable body of experience pertaining to certain types of wetlands (e.g., marshes for water fowl production) in certain contexts.

2. Multidisciplinary expertise in planning and careful project supervision at all project phases is needed.

Experience to date suggests that project success will depend, to a considerable extent, upon the care with which plans are prepared and implemented and the expertise of the project staff. Restoration and creation projects require slightly different types of inputs at each phase:

- Project design. Wetland restoration or creation without hydrologic design will fail. This does not mean that a hydrologist must be involved in every project but that hydrology must be carefully considered. Careful documentation of elevations and other hydrologic characteristics of naturally occurring systems, including either the original unaltered system or nearby systems, can be a helpful guide. Individuals with hydrologic as well as botanical and biological expertise are needed in project design. A soils expert may also be needed (depending upon the project).
- <u>Project implementation</u>. Careful supervision of bulldozer operators and other implementation personnel by someone with a complete understanding of the critical parameters for the project such as grade, drainage, soil, and planting needs is critical.
- -- <u>Post project monitoring and mid-course</u> <u>corrections</u>. Botanical and biological expertise is often needed for project monitoring and to design mid-course corrections.

A project applicant should provide information concerning the qualifications of project staff at each phase of project design and implementation, such as degree qualifications, work experience, etc.

3. Clear, site-specific project goals should be established.

Because no wetland can be restored or duplicated exactly, it is important that the applicant establish site-specific goals for a restoration and creation project related to existing and proposed wetland characteristics and functions. These goals should be used to assist design, monitoring, and follow-up as well as to act as a benchmark for success. These goals can, depending upon the circumstances, relate to the size of the area to be restored, the functions to be restored, the type of vegetation, the density of vegetation, vegetation growth rates, target fauna species, intended management activities and other parameters.

4. A relatively detailed plan concerning all phases of a project should be prepared in advance to help the regulatory agency evaluate the probability of success for that type of wetland, at that site, meeting specific goals.

Generalized project information indicating that a project applicant will "create a wetland" at a particular site provides no real basis for determining the probable success of a project. Although needed information will differ, depending upon the type of wetland and area, at a minimum, a plan is needed:

- -- setting forth clear project goals and measures for determining project success,
- -- indicating the boundaries of the proposed restoration or creation area,
- -- indicating proposed elevations,
- -- indicating sources of water supply and connection to existing waters and uplands,
- -- indicating proposed soils and probable sedimentation characteristics,
- indicating proposed plant materials,
- -- indicating whether exotics are, or may be, present and, if so, what is to be done to control them,
- indicating the methods and timing for plantings (if replanting is to take place),
- setting forth a monitoring program, and
- -- setting forth proposed mid-course correction and project management capability.

The amount of formality and detail needed for a restoration plan may depend upon the size of the project, its location, the type of wetland, and other factors.

5. Site-specific studies should be carried out for the original system prior to wetland alteration.

Due to complexities in natural systems, the lack of an extensive scientific base, and difficulties in formulating standards for restoration or creation at a site, a careful inventory of wetland characteristics (size, hydroperiod, soil type, vegetation types and densities, fauna) should take place prior to wetland destruction to determine wetland values and functions, act as a guide for restoration at the site or creation at an analogous site, and form the comparative basis for determining the success of the restoration or creation project.

6. Careful attention to wetland hydrology is needed in design.

Although the basic design needs for "successful" (i.e., meeting specified goals) wetland restoration or creation will differ by type of wetland and area, wetland hydrology is the key (although not necessarily sufficient in itself) to long term functioning systems. Relevant hydrologic factors include: water depths (minima, maxima, norms), velocity, hydroperiod, salinity, nutrient levels, sedimentation rates, levels of toxics and other chemicals, etc.

7. Wetlands should, in general, be designed to be self-sustaining systems and "persistent" features in the landscape.

To the extent possible, restoration and creation projects should be self-sustaining without the need for continued water level manipulation or other management over the life of the project unless such management is an intentional feature of the project (e.g., a wildlife refuge for waterfowl production) and a government agency or other responsible body with long term maintenance powers will have responsibility for the project.

Restoration or creation projects attempting to replace natural wetlands or designed to serve long term objectives should also include design features insuring the long term existence of such projects. To be persistent, wetlands must not be located in areas where natural or man-made processes such as wave action, excessive sedimentation, toxics, or changes in water supply will destroy them. However, many must also undergo periodic major stresses such as fires, floods, and icing over which interrupt the vegetational sequences that occur in most natural wetlands. Such stress must be of a magnitude sufficient to interrupt successional sequences but not great enough to destroy the wetland.

8. Wetland design should consider relationships of the wetland to the watershed water sources, other wetlands in the watershed, and adjacent upland and deep water habitat.

Although cost may prevent broad scale analyses for every restoration and creation project, an analysis of a proposed restoration or creation in a broader hydrologic and ecological context is needed, particularly where "in-kind" goals are not to be applied, where the existing wetland is already degraded, where specific habitat or other values dependent upon the broader context are to be created, or where expected urbanization or other alterations in the watershed or on adjacent lands may threaten the wetland to be created or restored.

9. Buffers, barriers, and other protective measures are often needed.

Protective measures are needed for many restored or created wetlands which may be threatened by excessive sedimentation, water pollution, diversion of water supply, foot traffic, offroad vehicles, and exotic species. Such measures are particularly needed in urban or urbanizing areas with intensive development pressures. Measures may include buffers, fences or other barriers, and sediment basins.

10. Restoration should be favored over creation.

In general, wetland restoration at the site of an existing but damaged or destroyed wetland will have a greater chance of success in terms of recreating the full range of prior wetland functions and long term persistence than wetland creation at a non-wetland site. This is due to the fact that preexisting hydrologic conditions are often more or less intact, seedstock for wetland plants are often available, and fauna may reestablish themselves from adjacent areas.

11. The capability for monitoring and midcourse corrections is needed.

Due to the lack of basic scientific knowledge, lack of experience in restoring and creating many types of wetlands, and the possibility that any effort will fail to meet one or more goals, restoration and creation projects should be approached as "experiments". The possibility of mid-course corrections should be reflected in project design in the event that the project fails to meet one or more specified goals. Such corrections may involve replanting, regrading, alterations in hydrology, control of exotics, or other measures.

12. The capability for long term management is needed for some types of systems.

In some instances, long term management capability is critical to the continued functioning of a system. such management may include water level manipulation, control of exotics, controlled burns, predator control, and periodic sediment removal.

13 Risks inherent in restoration and creation and the probability of success for restoring or creating particular wetland types and functions should be reflected in standards and criteria for projects and project design.

Risks and probability of success should be reflected in the stringency of design requirements, area ratios (e.g., 1:1.5, 1:2) and standards for possible mid-course corrections for projects. Where restoration or creation is very risky or the possibility of project failure may have serious consequences (e.g., destruction of endangered species), successful completion of the restoration or creation project prior to damage or destruction to the original wetland is needed.

14. Restoration for artificial or already altered systems requires special treatment.

Restoration and creation efforts for wetlands already in an altered condition raise special issues and special problems. In restoring an altered wetland, an historical analysis suggesting natural conditions and functions may provide better guidance for restoration than simple documentation and replication of the status quo. A regional analysis of wetland functions and values and "needs" is also desirable.

WETLAND MITIGATION ALONG THE PACIFIC COAST OF THE UNITED STATES

Michael Josselyn Romberg Tiburon Center for Environmental Studies San Francisco State University

Joy Zedler and Theodore Griswold Pacific Estuarine Research Laboratory San Diego State University

ABSTRACT. Mitigation to compensate for coastal wetland losses has taken place under federal and state permit policies for over 15 years. As a result, a substantial data base has developed in the scientific and governmental literature on which to base recommendations for improvement in mitigation practice. The purpose of this chapter is to review the status of wetland mitigation along the Pacific coast based on the available literature and more recent evaluations.

An important distinction must be made when evaluating the effectiveness of mitigation in off-setting wetland losses. Many projects have failed due to lack of compliance with permit requirements, e.g., have never been implemented or were completed without regard to permit specifications. On the other hand, mitigation effectiveness for those projects which have been completed is more difficult to assess. Functional success involves evaluation not only based on objectives; but on our knowledge of wetland hydrology and ecology, fields of science which have only recently received significant attention. Given the rarity of Pacific coastal wetlands and the substantial losses which occurred prior to the Clean Water Act, mitigation must be considered only after avoidance measures are thoroughly considered.

Mitigation for Pacific coastal wetlands is not a "cookbook" exercise. The concept that wetlands are simple ecosystems that can be re-created with little forethought must be rejected. Hydrologic characteristics of a mitigation site are especially important as they structure the possible wetland habitats that can be created. Within the Pacific coastal zone, four general hydrological types occur:

- Wetlands associated with small coastal rivers or lagoons, often subject to sandbar closure,
- Wetlands associated with major estuaries and coastal embayments,
- Wetlands associated with rivers, and
- Non-tidal wetlands such as vernal pools.

Within each of these broad categories, specific opportunities and constraints must be considered prior to approving mitigation proposals. In-kind habitat replacement will not be feasible if mitigation is proposed across types, given their significant differences. Most importantly, watershed management must also be considered within each hydrologic type as an important criteria in evaluating the potential success of a mitigation proposal.

Permit applications must include information on project goals and habitat objectives. Goals and objectives must be specific and stated within a time frame that can be monitored. In addition, a number of elements need to be included within mitigation proposals:

- Description of existing conditions including information on site history, topography, hydrology, sedimentation, soil types, presence of existing wetlands and wildlife, and adjacent land uses.
- Description of proposed hydrological conditions as related to the specific requirements of the wetland vegetation and habitat desired.
- Means by which mitigation site constraints such as subsidence, excessive sedimentation, and poor substrate are to be ameliorated.

- Planting procedures, especially within tidal sites with poor soils or limited seed recruitment. If planting is not required, the period of time after implementation during which full plant establishment is expected should be determined and justified in light of the habitat lost.
- Determination of appropriate buffers that provide protection to the wetland.
- Enforceable procedures to provide construction project oversight by qualified engineers, hydrologists.
- Monitoring programs to allow enforcement of permit requirements and provide further information on the effectiveness of mitigation projects as a means to increase wetland resources rather than to simply offset losses.

Outside of site specific review, resource agencies must assess the long-term implications of individual permit approvals. Re-appraisal should be based on detailed analysis contained within accessible database files. Such appraisal can provide important information on regional trends and means by which mitigation can be re-directed to better serve fish and wildlife needs.

INTRODUCTION

The distribution and functioning of Pacific Coast wetland systems has been described in numerous reviews (Macdonald 1977, 1986, Zedler 1982, Zedler and Nordby 1986, Josselyn 1983, Seliskar and Gallagher 1983, Simenstad 1983, Phillips 1984, Strickland 1986). Several symposia, workshops, and guidebooks have been published on the status of wetland restoration within the region (Josselyn 1982, Harvey et al. 1982, Hamilton 1984, Josselyn and Buchholz 1984, Zedler 1984, Strickland 1986, Josselyn 1988b). A baseline for determining the distribution of wetland types as well as trends in habitat losses and gains is also available (Boule' et al. 1983, Marcus 1982, Handley and Quammen in press). With this background of information, why then are scientists and agency personnel debating whether wetland restoration and creation are effective management tools for mitigating wetland habitat degradation and loss on the Pacific coast?

Race (1985) brought the controversy to the forefront with her article concerning the lack of success of mitigation projects in San Francisco Bay. She argued that many wetland mitigation sites had failure due to lack of establishment by either natural or planted wetland vegetation or problems in creating appropriate elevations for marsh vegetation. She also noted problems in determining project adherence to mitigation requirements due to poor permit descriptions. Her analysis included experimental plantings, dredge material disposal sites, and sites restored by dike breaching. Harvey and Josselyn (1986) countered that Race had overemphasized experimental plantings in her analysis and had ignored the fact that significant wetland habitats had been created despite the lack of specific planning objectives. Nevertheless, Race's arguments and the experience with

mitigation in other regions of the country have continued to fuel the debate (O'Donnell 1988).

Further analyses of wetland mitigation success in San Francisco Bay were conducted by Eliot (1985) and Bay Conservation and Development Commission (BCDC) (1988). They found inconsistencies between completed projects and stated goals, most of which could be attributed to lack of enforcement or poor planning and implementation. Kentula (1986) observed similar problems in evaluating wetland mitigation in the Pacific Northwest and criticized the lack of quantitative data necessary to evaluate project effectiveness. Quammen (1986) best described the evaluation problem by distinguishing criteria for: compliance (how well permit and regulatory obligations were met) and <u>function</u> (how well the created wetland functions replace those of natural wetlands) success. Previous reviews have failed to separate these; and what may be a failure in one evaluation can be successful in another.

This chapter focuses on the <u>functional success</u> or <u>effectiveness</u> of wetland mitigation projects within the coastal zone of the western United States (exclusive of Alaska and Hawaii). Though we make recommendations on implementation and monitoring activities that can improve compliance success, our primary attention is centered on the technical and scientific criteria used to plan and implement a wetland mitigation project. This book is written for those reviewing Section 404 permits in which wetland mitigation is proposed. We assume that all steps necessary to avoid or minimize the requirement for habitat replacement have been taken prior to consideration of mitigation.

WETLAND TYPES ALONG THE PACIFIC COAST

The extent of wetlands within the coastal counties of California, Oregon, and Washington is estimated at 67,100 hectares (166,000 acres), or 1.4 percent of the nation's total coastal wetland acreage (Table 1). If the inland counties around San Francisco Bay are included in the total, the amount of wetland extent is doubled to 134,000 hectares (332,000 acres). Two-thirds of the Pacific coast's salt marsh and tidal mudflats are located in San Francisco Bay. The greatest amount of forested wetland is found along the north coast in Washington.

This chapter focuses primarily on emergent wetlands (marshes) as that term is used by the U.S. Fish and Wildlife Service Wetland Classification System (Cowardin et al. 1979). We recognize, however, that most marshes are a complex of unconsolidated bottom, open water, unconsolidated shore, and emergent vegetation. Furthermore, we emphasize estuarine and palustrine habitats within the coastal zone, though some habitats such as vernal pools extend far inland. We have not considered riparian or wooded wetlands.

Coastal wetlands can be further distinguished by the type of estuarine system with which they are associated. The hydrologic characteristics of these systems greatly influence the functioning of the emergent wetland and dictate the types of restoration and creation feasible.

WETLANDS ASSOCIATED WITH SMALL COASTAL RIVERS OR LAGOONS SUBJECT TO SANDBAR CLOSURE

Most wetlands along the Pacific coast are associated with relatively small coastal streams and rivers. Of 85 named wetland systems for the Pacific coast (summarized in Macdonald 1986), at least 50 would be considered within this category. Though some are open to tidal action throughout the year via either natural or man-made channels, others are subject to sandbar closure during some or all of the year. The emergent wetlands are clearly subject to annual and interannual variation in salinity and hydrologic regimes. Frequently, these systems exhibit sharp haloclines where the denser oceanic water entering through the sandbar occurs on the bottom of the lagoon while freshwater remains on the surface. These systems are also subject to significant sedimentation when the sandbar is present.

Examples of lagoonal wetlands system include: Netarts Bay, and Salmon River, Oregon; and Albion River, Pescadero Marsh, San Elijo Lagoon, Estero Americano, and Tijuana Estuary in California.

WETLANDS ASSOCIATED WITH MAJOR ESTUARIES AND COASTAL EMBAYMENTS NOT SUBJECT TO SAND BAR CLOSURE

These wetlands cover the largest acreage along the Pacific Coast, especially those associated with San Francisco Bay. These wetlands have been created by the deposition of sediment and subsequent inundation of low lying lands as sea level has risen. Estuarine wetlands are subject to seasonal salinity changes related to freshwater inflow, but the variation is usually not as great as that experienced in coastal lagoons. Estuarine wetland soils exhibit both vertical and horizontal gradients in salinity due to tidal fluctuations and freshwater flow. Saline tidal marshes are found near the estuary mouth and freshwater tidal marshes at the head. Too much sedimentation can be a problem in these wetland systems, particularly in small estuaries downstream from lumbering and agricultural land uses.

Examples of estuarine wetlands include: Grays Harbor, in Washington, Willapa Bay, Humboldt Bay, Tomales Bay, San Francisco Bay, and San Diego Bay, in California.

WETLANDS ASSOCIATED WITH RIVERS ENTERING AT THE COASTAL ZONE

A few large rivers discharge directly into the Pacific Ocean with no enclosed basin in which freshwater and salt water mix appreciably. Tidal action may cause vertical zonation of the vegetation, but the primary factor influencing marsh composition is freshwater flow. Due to the relatively rapid river flow, sedimentation and erosion modify sites, causing shifts between emergent and mudflat communities.

Examples of this type of wetland system are the Columbia River and Eel River.

VERNAL POOLS

Vernal pools are seasonally wet habitats which have hard pan soils that retain water in shallow depressions. Plant species of varying tolerance to the depth and duration of flooding germinate within the pool. Most species are annual and have short life histories; the seeds provide the mechanism for survival during the long dry period. Invertebrate species are also adapted to the ephemeral nature of the pools and survive the dry period by such mechanisms as cyst formation. Vernal pools within the coastal zone are more common in the southern portion of the west coast, though many have been lost to development.

Table 1. Wetland area in hectares for the coastal counties of Washington, Oregon, and California (from Alexander et al. 1986). San Francisco Bay data from National Wetlands Inventory maps prepared by US Fish and Wildlife and includes tidal and diked marsh. Dash (--) indicates no data available.

STATE	SALT MARSH	FRESH MARSH	TIDAL FLATS	WOODED	TOTAL
California	8741	1780	5423	1376	17320
SF Bay	41253	60	25876	140	67329
Oregon	7608	2549	10198		2 0355
Washington	9591	7123	890	11817	29421
Total	67193	11512	42387	13333	134425

While more prevalent inland, examples of vernal pool habitats can be found on coastal terraces near Santa Barbara and San Diego.

MAN-MADE WETLANDS

A number of man-made wetland types play an important role in regional wildlife habitats. For example, many of the tidal wetlands around San Francisco and San Diego Bays have been converted to salt ponds. These impoundments currently support a number of wading birds such as black-necked stilts, avocets, and herons, which may not have been as common historically as they are now. In Suisun Marsh within northern San Francisco Bay, the tidal wetlands have been diked and managed as seasonal impoundments to attract waterfowl. Water management is designed to encourage specific plants to attract waterfowl and to discourage disease and vector problems.

Throughout the west coast, dikes and levees have converted many tidal wetlands to seasonal wetlands due to the impoundment of rainwater during the winter. These habitats include sites that support wetland species throughout the year as well as fields that are farmed for a significant portion of the year. In many instances, they provide important habitat for migratory waterfowl during the winter and spring months.

Finally, wetlands designed to provide treat-

ment for point or non-point wastewater sources are increasing in number throughout the west coast. The Arcata Wetland Complex in Humboldt Bay and the Mountain View wetland in San Francisco Bay provide wildlife habitat while reducing nutrient and suspended sediment loads (Demgen 1981). More recently, wetlands have been designed to treat urban runoff (Meiorin 1986). Though designed to replicate natural wetlands, these sites must be highly managed to control water quality and potential health problems.

SUMMARY

Each of these wetland types has a different set of functional values that must be considered when attempting to manage or restore them (Table 2). Small, freshwater/brackish water ponds have a broad range of functions, whereas vernal pools provide only a few functions. Diked wetlands do not provide significant fishery habitat, but are more important as flood storage basins than tidal marshes. In addition, there are different management issues associated with each. For example, land uses within the watershed must be considered when attempting to restore wetlands in coastal rivers and lagoon systems, as they are subject to high siltation. On the other hand, estuarine wetlands are less susceptible to siltation, but can be impacted by pollutants entering the estuary.

DISTINGUISHING FEATURES OF PACIFIC COASTAL WETLANDS

The volume and timing of freshwater inflow is the most important natural variable affecting the distribution and functioning of coastal and estuarine wetlands along the Pacific coast of the

chain support, (FH) fishery habitat, (WH) wildlife habitat, (AR) active recreation, (PA) passive recreation, (GWD) ground water discharge, (GWR) ground water recharge, (FS) flood storage. Most functions are applicable to all wetland types; this table focuses on those most important in the management and Table 2. Significant wetland functions associated with various West coast wetland types and major management problems to be considered in their restoration or enhancement. Wetland functions from Adamus (1983) include: (SA) shoreline anchoring, (ST) sediment trapping, (NR) nutrient retention, (FCS) food restoration of these habitats.

WETLAND TYPE			2	IMPORTANT WETLAND FUNCTIONS	NT WE	TLAND	FUNC	SNOIL				MANAGEMENT ISSUES ASSOCIATED
	SA	्र	ЧЧ	ŝ	Æ	M	AA	H	GWD GWR		ស	WITH RESTORATION
Wetlands associated with low flow rivers and lagoons		×		×	×	×	×	×		×	×	Fluctuating freshwater inflow, erosion in watershed with deposition in wetland, seasonally variable mouth closure.
Major estuarine wetlands	×		×	×	×	×	×	×				High density land use adjacent to site; pollutants in estuary.
Coastal riverine wetlands		×			×	×	×	×	×			Watershed activities affect downstream functioning, possible catastrophic change in wetland distribution due to floods.
Vernal pools				×		×						Small size, need for seed source, subject to seasonal and Interannual variability in water availability.
Man-made wetlands												
Diked, managed wetlands			×	×		×	×	×		×	×	Subsidence of land surfaces due to compaction, management of water control structures to affect habitat modification.
Unmanaged seasonal wetlands		×	×	×		×		×		×	×	High adjacent land use, seasonal and Interannual variability depending upon rainfall.
Freshwater/brackish ponded wetlands		×	×	×	×	×	×	×	×	×	×	Watershed management and non-point source pollutants.
Wastewater wetlands			×	×	×		×				×	Water quality maintenance, possible.

5

United States (Onuf and Zedler 1987, Macdonald 1986). Freshwater inflow affects water and soil salinity, sediment and nutrient transport, and, consequently, plant and animal distributions and productivity. Other factors usually considered in explaining the biogeography of wetlands are of lesser significance along the Pacific coast. For example, annual temperature differences between Washington and southern California are moderated by the maritime influence of the Pacific Ocean; altitude is not important as all coastal marshes are near sea-level; and soil types are usually similar as a consequence of recent sedimentation and limited peat accumulation.

Along the Pacific coast, from 30 to 50 degrees North latitude, Macdonald (1977) described four climatic zones, all of which are based on available water (the difference between precipitation and evaporation) (Table 3). There is a net annual excess of water above 40 degrees and a net deficit below that latitude. The coastal wetland vegetation ranges from dominance by sedges and tules in the north to cordgrass and succulents in the south.

The frequency and duration of freshwater inflows markedly affect the structure and ecological function of coastal systems. There are several scales of variability in streamflow, with definite seasonal pulses (most streams in southern California do not flow at all during the long summer drought), occasional major floods, and rare catastrophic floods that completely alter wetland morphometry (e.g., 40% reduction in the low-tide volume of Mugu Lagoon during a recent flood, (Onuf 1987)). The impacts are large because the downstream sediment traps (coastal wetlands) are relatively small. In addition to changing morphometry, major floods can eliminate fish and invertebrate populations, most of which have limited tolerance to low-salinity water, especially when seawater is rapidly replaced by fresh water.

No less important are the seasonal pulses of freshwater, which control the establishment of many wetland plants. Most coastal halophytes are tolerant of hypersalinity, but their seeds may not exhibit high germination percentages in salt water, and their seedlings may not survive in marine conditions. The "low-salinity gap" that accompanies occasional winter floods is responsible for germination and establishment of many species in the arid southwest (Zedler and Beare 1986). At the same time, artificial prolongation of winter freshwater inflows (from post-flood discharges from reservoirs or year-round release of treated wastewater) can allow native salt marsh vegetation to be invaded by, or even replaced by, weedy hydrophytes (e.g., Typha and Scirpus species). Restoration of coastal wetlands is especially difficult where the natural hydrology cannot be recovered because permanent structures (dams) regulate the timing of flows and other human needs (wastewater treatment, importation of water)

dictate volumes of flow.

Coastal geography also influences the role of runoff on wetland systems. Unlike the broad, gently sloping coastal plain of the Atlantic and Gulf coasts of the United States, the Pacific coast is characterized by mountain ranges and steep cliffs punctuated by small rivers flowing to the ocean. Most of these rivers have mean annual flows of less than 100 cubic meters per second with peak flows typically occurring between November and April. However, storm events, or less frequently, geologic episodes (vulcanism and earthquakes) can cause catastrophic floods that rush down steep slopes and narrow river valleys. Such events affect coastal wetlands for decades after the floods.

The size of coastal wetlands is limited by the steep topography and lack of protection by barrier beaches. Significant exceptions to this rule exist, such as the estuarine systems of Puget Sound and the broad tidal marsh plains within Humboldt and San Francisco Bays. Boule' et al. (1983), in a review of the coastal wetlands of Oregon and Washington, determined that within the emergent vegetated wetland category, wetlands greater than 100 acres comprised 75% of the total acreage within estuaries, whereas 90% of the palustrine (includes riparian) wetlands were less than 100 acres, with 45% less than 10 acres.

Coupled with size is the isolation of most wetland systems along the Pacific coast. In the Pacific Northwest, the steep coastal topography separates the adjacent watersheds. In areas of low landforms, urbanization has isolated wetlands. In the Los Angeles, San Diego, San Francisco Bay and Seattle-Tacoma areas, population growth has been extremely rapid, exceeding an 85% increase between 1950 and 1980. In Oregon and in less urbanized counties, population density and growth rates have been less than 60% during the same period. Their population densities are an order of magnitude smaller than urbanized areas (Figure 1). Urban development consumes wetland habitat and isolates the remnant wetlands, making it difficult for wildlife species to move between wetlands. Kunz et al. (1988) observed in Washington that the highest number of wetland impacts coincided with the counties of highest population and proximity to water bodies. In California, isolation and loss of wetland habitats are the major reasons for the comparatively high number of rare and endangered species in coastal California.

Given the loss of wetlands within the Pacific coastal zone (70% along the California coast (Marcus 1982), the relative isolation of wetlands, and the frequency of catastrophic events, the remaining systems gain importance for their rarity, rather than their abundance (Onuf et al. 1978). These wetlands provide critical habitat for species during specific life history phases, e.g., larval stage, breeding, nesting, and wintering. One cannot

LOCATION	LATITUDE (°N)	RAINFALL (cm)	EVAPORATION (cm)	NET WATER BUDGET	TEMPERATURE RANGE (°C)	CLIMATIC ZONE
SEATTLE	47.36	90	30	60	14	Mesothermal
EUREKA	40.45	100	40	60	6	Humid meso thermal
SAN FRANCISCO	37.45	50	120	<70>	7	Semi-arid
SAN DIEGO	32.53	25	160	<135>	8	Arid

 Table 3. Environmental factors affecting wetland distribution and function along the pacific coast of North America.

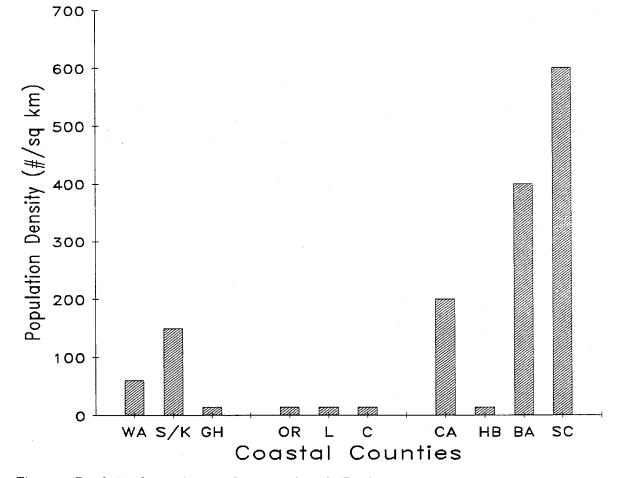


Figure 1. Population density for coastal counties along the Pacific coast. Densities for all coastal counties in each state precede selected counties within those states. S/K refers to the Snohomish/King County area around Seattle/Tacoma, GH refers to Gray's Harbor, L refers to Lincoln County, C refers to Coos County, HB refers to area surrounding Humboldt Bay, BA refers to all counties directly bordering on San Francisco Bay (excluding Suisun Marsh), and SC refers to all counties between Santa Barbara and San Diego.

measure value simply by determining productivity or contribution to the marine or estuarine food chains, but must consider that many species have been extirpated or severely reduced in number due to lack of wetland habitat during certain periods of their life history.

STATUS OF WETLAND MITIGATION ALONG THE PACIFIC COAST

Before evaluating the ecological aspects of wetland mitigation, a review of the extent and type of projects which have occurred is necessary. It is not possible to list all the projects which have been undertaken as records are inconsistent and incomplete. Instead, we have relied on compilations by other authors, recognizing that overlaps and omissions have occurred (Table 4).

Unfortunately, the evaluation of completed projects is inconsistent and such projects are difficult to compare. The simplest evaluation was whether or not the project has been completed; that is "have physical acts been carried out" rather than "has comparable habitat been established...". Success under this criteria was a function of permit enforcement rather than effectiveness of the restoration or enhancement plan. Other evaluations used general (and usually undefined) criteria such as vegetation establishment or functional capabilities to reach a decision on success. Because these were based on the evaluation of a single individual, biases and past experience were likely to have affected the outcome unless systematic methods and standard criteria were used. In one study, the opinions of several biologists and hydrologists concerning a site's effectiveness were averaged (BCDC 1988).

Two conclusions can be gleaned from these evaluations. First, the majority of completed projects did create some wetland habitat. Second, a significant percentage of projects evaluated did not meet the expectations of wetland function anticipated either as specified in the permit language or as judged by an expert observer. Most evaluators felt that the permit language needed to be more specific. Interestingly, no one suggested the development of a standardized methodology to address the problem of variation between evaluators.

Eliot (1985) addressed the issues of off-site versus on-site mitigation and the ratio of developed wetland to restored wetland. She found no difference in permit compliance between off-site and on-site mitigation and no consistent ratio of acreage restored to acreage filled. Kunz et al. (1988) found that within Washington between 1980 and 1986, mitigation negotiations had resulted in a net loss of wetland acreage: from 62 hectares of functional wetland to 40 hectares of created/restored wetland. Such continued net losses in wetland acreages have stimulated some agencies to increase the ratio of wetland restored to wetland filled (BCDC 1988).

Each of the studies provided a number of recommendations for future projects:

- The most common recommendation was to improve the permit to include more detail on the habitat to be created with specific design objectives and features.
- Second, a more precise habitat evaluation of the development site versus the proposed mitigation site is needed. This would allow a better comparison between what was lost and what habitat values are being created.
- Third, improved and more consistent monitoring of projects should be required. This should be the responsibility of the applicant, not the jurisdictional agency. A performance bond was suggested by Cooper (1987) to require the applicant to meet certain habitat objectives over a 5-year period in order to be released from the monetary bond.
- Fourth, the mitigation site should be constructed prior to or concurrently with the project development to reduce non-compliance.
- Finally, a uniform database for recording mitigation projects should be developed. Such a system would allow for frequent updating of projects and tracking compliance.

Several controversies concerning wetland mitigation in the Pacific Coast were not resolved by the authors, though most commented on them.

- 1. Should degraded offsite wetlands be used as mitigation sites?
 - These sites may appear to have low value for wildlife or other wetland functions, yet may still be classified as jurisdictional wetlands. By enhancing these habitats, do greater wildlife benefits accrue despite the net loss of wetland acreage at the permit sites?
- 2. How far should wetland mitigation sites be from the permit site?

Do fish and wildlife which utilized the developed site move readily to the distant site? For many migratory species, movement to

application. Method refers to general procedures to make evaluations; office refers to examination of literature or personal communication and field refers to site visits by author(s). classification of project considered. Review refers to source(s) used to locate sites or provide criteria for evaluation, e.g., objectives stated in permit Reports of wetland restoration/enhancement projects along the West Coast of the contiguous United States. Habitat type refers to general USFWS Table 4.

COMMENTS	Dealt with restoration from diked wetlands.	Included experimental plantings, References to 5 previous listings.	Description of Conservancy projects; enhancement and restor projects.	Of 58 projects, only 2 claimed as "successful".	Included experimental plantings.	General review, only a few specific projects described.	Reviewed various components needed for good restoration plan.	Federal/state projects had lowest % success.
EVALUATION	No evaluation though remarks given for ind. sites.	No evaluation though remarks given for sites.	No evaluation	Complete: 31 <i>%</i> In progress: 44% Incomplete ² : 24%	Success of all projects reviewed is "debatable".	No evaluation	No evaluation	Success: 65% Partial: 25% Fallure: 10%
METHOD	Field	Office	Office	Office with 15 field visits	Field visits	Office	Office	Field visits
REVIEW	Actual site work	Permit file	Coastal Cons. records	Corps/ BCDC permits	BCDC permit and the "successful establishment" of wet. veg.	Oregon State Lands and US Fish and Wildlife.	USFWS admin. records	Adamus Tech.
NO. SITES	Ø	ĸ	301	ß	E	**	223	ß
HABITAT TYPE STANDARD	Estuarine	Estuarine/Palustrine/ Lacustrine	Estuarine/Palustrine	Estuarine	Estuarine	Estuarine/Palustrine/ Lacustrine/Riverine	Estuarine/Palustrine	Estuarine
LOCATION REVIEWED	California (San Francisco Bay)	California	California	California (San Francisco Bay)	California (San Francisco Bay)	Washington Oregon	Washington	California
АЛТНОВ	Harvey et al (1982)	Josselyn and Buchholz (1982)	McCreary and Robin (1984)	Eliot (1985)	Race (1985)	Kentula (1986)	Cooper (1987)	Zentner (1988)

9

Table 4. (Continued)

AUTHOR	LOCATION REVIEWED	HABITAT TYPE STANDARD	NO. SITES	REVIEW	METHOD	EVALUATION	COMMENTS
BCDC (1988)	California (San Francisco Bay)	Estuarine	8	BCDC permit	Field visits	Successful: 33% Partial: 39% No decision: 6% Failure: 11% In Progress: 11%	
Schafer (pers. comm.) WSDOT ⁴	Washington	Palustrine	o	WSDOT files	Field	Completed projects; no evaluation	All 0.5 - 2.0 acre replacement projects.
Pritchard (pers. comm.) Seattle Aquarium ⁵	Washington	Estuarine	Ŋ	Adopt-a-Beach	Field	Completed or in progress	Information on status is provided.

¹ Of 30 projects reviewed, 11 partially or fully implemented; remainder are pending or planned.

² Incomplete by date specified in permit.

³ Of 22 projects reviewed, 14 were implemented; 8 planned.

⁴ Project Development Office, WSDOT, Olympia, WA 98504.

⁵ Adopt-a-Beach, Seattle Aquarium, Pier 59, Waterfront Park, Seattle, WA 98101.

10

another location may be feasible, but for less mobile species or species dependent upon specific environmental factors in the region of the developed site, the mitigation site may not be suitable.

3. Should mitigation provide for in-kind habitat losses?

Most authors argue that agency staff must be prepared to manage for regional habitat goals, not on a project-by-project basis. Regional habitat goals would not necessarily call for in-kind habitat replacement.

4. How long is appropriate for wetland succession to occur prior to determining whether the site is successful?

Most authors state that 3 to 4 years is needed for a site to reach a stage where it can be evaluated in terms of meeting the project objectives. On some sites with unusual conditions, e.g., non-native soils, poor conditions for plant establishment, or where subsidence has occurred, this period may be as long as 7 to 20 years. There is little information on what constitutes a comparable wetland in terms of species diversity and abundance.

5. Should natural events such as floods, siltation, or sea-level changes be considered in determining whether or not a site is successful?

In other words, if natural events modify a site's ability to achieve the desired objectives, should these events be controlled or the site reconstructed?

FUNCTIONAL DESIGN OF RESTORATION PROJECTS

A number of reports have outlined the necessary planning procedures for the implementation of wetland restoration projects along the Pacific coast (Sorensen 1982, Zedler 1984, Josselyn and Buchholz 1984, Kunz et al. 1988, Boule' 1988). In addition, specific engineering criteria have also been developed, especially for wetlands involving dredge material disposal (U.S. Army Corps of Engineers 1983 a,b). Each has recognized the necessity of establishing specific project objectives and consideration of hydrologic, biologic, engineering, and cost constraints and opportunities in the design process. The purpose of this section is to review the experience of wetland restoration along the Pacific Coast and to make specific recommendations that should be considered when evaluating Section 404 mitigation proposals.

REGIONAL PERSPECTIVE

"Rarity" is the term which distinguishes the wetland habitats of the Pacific coastal plain. The scarcity of continuous wetland habitats along the coast makes regional planning critical to the viability of fish and wildlife species associated with wetlands. When proposals are presented to eliminate habitats in one part of a biogeographic region and to consolidate or replace those habitats in another part of the region, consideration must be given to the ability of species to accommodate such shifts.

While migratory birds are able to move great distances, resident species with restricted ranges are unlikely to become re-established in the new locations, especially where development separates the various wetland habitats. At present, there have been no successful transplants of wetland fauna to new restoration sites, although it has been attempted with the salt marsh harvest mouse in San Francisco Bay and with rare beetles in the Tijuana Estuary. Most project proponents assume that the fauna will move or colonize a new wetland area over a period of time. This assumption is likely to result in a loss of species diversity.

The practice of giving mitigation credits for converting one wetland habitat type (e.g., shallow water) to another (e.g., deep channels) should be carefully reviewed for impacts on regional wetland resources. This is particularly true in southern California where entire lagoonal systems are being modified as mitigation for port development. Such projects may completely eliminate the use of a wetland by particular species which must seek suitable habitat in more distant locations.

The perceived importance of commercial and recreational fisheries over non-game wildlife resources may also drive mitigation planning. In Washington, Kunz et al. (1988) found that most mitigation projects were directed towards anadromous fish habitat regardless of the type of wetland lost, resulting in a gradual loss in the diversity of wetland habitats. For the six year period analyzed, an average of 2.1 habitats were lost/project and only 1.4 habitat types/project were restored through mitigation. This may be an appropriate planning strategy if part of an overall regional plan; however, it is more likely the inadvertent result of individual permit decisions.

Regional planning is difficult to implement as most projects are reviewed individually rather than as a whole. The U.S. Fish and Wildlife Service National Wetland Inventory can be utilized to reduce this problem. A comprehensive inventory is being completed for San Francisco Bay which will provide information on the acreage and average size of various wetland types (Peters and Bohn 1987). The NWI maps and data can be used to establish the general amount and diversity of various wetland types in the proposed project area and the impact of loss or change of a particular wetland habitat. At the very least, permit applications should discuss the significance of the proposed habitat modification relative to the quantity of various wetland types in the region. In addition, agency staff need to evaluate individual projects on the basis of cumulative impact over time and should periodically review the regional wetland habitat changes that have resulted from permit approvals.

CONDITIONS AT THE MITIGATION SITE

Existing conditions represent the starting point for all project planning. Mitigation proposals should review and evaluate the hydrologic, edaphic, and biologic conditions for both the development and mitigation sites (Sorensen 1982). Increasingly, studies have shown that even degraded wetland sites may have important wetland values to rare and endangered plants and animals, migratory birds, and hydrologic functions in the region. Sites presumed to have little value may provide vital refuge for species during storm events or support rare and endangered species due to lower interspecific competition with other species within these marginal habitats. As a result, one cannot assume that the loss of a degraded wetland can be appropriately mitigated by either the creation or restoration of habitat at another site.

Habitat evaluation techniques such as the U.S. Fish and Wildlife Service's Habitat Evaluation Procedure (HEP) and the joint Federal Highway Administration and U.S. Army Corps of Engineers Wetland Evaluation Technique (WET, Version 2) can be used to assess both the development and mitigation site to determine their relative wetland values. Only a few training classes are offered each year and therefore the lack of familiarity with these methodologies limits their application. In addition, the absence of uniform habitat suitability models in coastal wetlands limits the application of HEP. Ideally, WET and HEP offer the ability to assess wetlands in the absence of long-term data bases. Otherwise, the evaluation should include year-long data on habitat use, especially for sites that support migratory birds or seasonal fish nursery areas. The likelihood that a single year's data represents the regional "norm" should also be indicated by comparison of rainfall, stream flow, and temperature data for measurement years and the period of record.

As an alternative to in-depth site evaluation, most regulators must rely on descriptive site evaluations. The information that should, at a minimum, be included is listed in Table 5. A site containing landfill material or habitat for rare species will require more research to address those concerns. In addition, the type of wetland proposed for the mitigation site may also require more specific data. For instance, a mitigation site receiving urban run-off will require further evaluation to determine the quality of the water entering the site.

The final product produced from this evaluation should be a series of maps illustrating the existing topography, hydrologic features, vegetation, and presence of any unique attributes which need to be preserved or enhanced in the mitigation plan.

CRITICAL ASPECTS TO A SUCCESSFUL MITIGATION PLAN

The important aspects of a mitigation plan that are specifically applicable to the Pacific West Coast are dependent on the type of wetland restored or created. However, there is no "cookbook" solution and the issues discussed below should be considered the minimum information necessary to evaluate a permit application.

Wetlands Associated with Low Flow Rivers and Lagoons

These systems are dominated by seasonal hydrographic events which affect salinity, sand bar closure, and sedimentation. Therefore, long-term hydrographic records are important in evaluating the feasibility of mitigation plans. These may be developed from available data or through the use of computer models (Zedler et al. 1984). A number of features need to be determined: frequency of various flow events, duration, and flow rates, as has been done for the Tijuana Estuary (Williams and Swanson 1987). Examination of aerial photographs and some knowledge of off-shore currents may be required to predict the frequency and duration of sandbar closure as well. Given the dynamic nature of these systems, mitigation plans within these wetlands should not attempt to create wetland types different than those that existed historically.

Hydrographic information is necessary in order to predict likely vegetation patterns in the system. Generally, pickleweed (<u>Salicornia virginica</u>) is tolerant of high salinity and will persist in systems that are closed either periodically or permanently by an outer sandbar (Onuf and Zedler 1987). Cordgrass (<u>Spartina foliosa</u>), on the other hand, requires some freshwater inflow in spring and regular tidal fluctuations. Extremely high flows may completely shift the balance within the emergent plant community to one of fresh and

DESCRIPTION	PRODUCT
Past uses of site including past functioning as wetland.	Description, map, or photographs illustrating historic uses.
Surface topography including elevations of levees, drainage channels, ponds, islands.	Topographic map with 1 foot contour intervals, 1" to 100 or 200 scale.
Location of culverts tide gates, pumps, and outlets.	Elevations for all structures, size and type of structure, current operational status.
Description of hydrologic conditions affecting the site.	Water budget for site including inflow, precipitation, evaporation, and outflow; tidal range, history of sand-bar closure.
Current potential for flooding by high flows, extreme tides, and storms. Adequacy of any external or internal levees.	Evaluation of current flood control protection using appropriate runoff models.
Analysis of sediment inflow, outflow, and retention.	Evaluation of historic sedimentation rates and projected due to watershed development.
Description of existing soils with analysis of suitability for supporting wetland plants.	Presence of hydric and non-hydric soils, salinity, toxic compounds in filled areas.
Determination of COE jurisdictional wetlands, if any.	Boundary map illustrating wetland extent on mitigation site.
Description of existing habitat with analysis of degraded areas and any habitat with current high value to wildlife.	Vegetation map with list of dominant species and location of non-native nuisance species and species of regional concern.
Description of wildlife using the site, indicating those species which may be displaced by mitigation activity.	Listing of wildlife known to use site, especially species of special concern (incl. rare and endangered).
Analysis of wildlife habitat adjacent to site, indicating those species likely to benefit or be impacted by the mitigation.	Map showing site in reference to surrounding habitats, preferably NWI maps. List of species benefited or impacted.
	 Past uses of site including past functioning as wetland. Surface topography including elevations of levees, drainage channels, ponds, islands. Location of culverts tide gates, pumps, and outlets. Description of hydrologic conditions affecting the site. Current potential for flooding by high flows, extreme tides, and storms. Adequacy of any external or internal levees. Analysis of sediment inflow, outflow, and retention. Description of existing soils with analysis of suitability for supporting wetland plants. Determination of COE jurisdictional wetlands, if any. Description of existing habitat with analysis of degraded areas and any habitat with current high value to wildlife. Description of wildlife using the site, indicating those species likely to benefit or be impacted by the

Table 5. Existing conditions which should be included in the evaluation of proposed mitigation sites.

a server a s

brackish water species (Zedler 1983). Closure of the sandbar may lead to a decline in all species due to long-term inundation or hypersaline conditions; however, pickleweed is most likely to persist (Ferren 1985).

Wetlands Associated with Major Estuaries

Most sites available for the mitigation of estuarine wetlands loss are within highly urbanized areas (San Diego Bay, San Francisco Bay, Humboldt Bay, and Puget Sound). High density land uses adjacent to the mitigation sites present serious constraints to the development of wildlife habitat. In addition, pollution from urban runoff, adjacent landfills, and within the bay water itself may affect the suitability of certain sites.

Wetland mitigation projects within these areas frequently have involved restoration of former tidal wetlands that had been diked. Most diked areas have undergone some degree of subsidence due to a variety of factors, including oxidation of organic matter, drying and compaction of the clay and peat soils, erosion of soil during farming activities, overdrafting of ground water, or lack of sediment sources sufficient to maintain elevations relative to rising sea-level. In some cases, diked areas that have received fill have also been used for mitigation. In these cases, the underlying marsh surface has been lowered by the compression of marsh clays and peats. Because all the fill material needs to be removed prior to restoration, the end result is a former marsh surface below its natural level.

The most common problem in restoring diked or filled wetlands is the re-establishment of elevations necessary for marsh plants. This can be done through placement of dredged material, on-site grading, control of water levels, or allowing natural sedimentation (Harvey et al. 1982, Josselyn 1988b). The selection of the most appropriate method depends on economic feasibility and the time allowed for establishment of an emergent marsh. For example, grading and construction of water control structures can be expensive; however, marsh planting can begin immediately following construction. Allowing sedimentation and accretion to create suitable elevations for emergent vegetation is less costly, but may delay marsh establishment for 10 to 20 years. However, in the interim, the site will provide wetland habitat values associated with open water. Use of dredge material can be effective, especially when the economics of other disposal methods is prohibitive. The site can then be planted almost immediately.

Where man-made fill is to be removed, it is important that all the fill material be excavated even if this requires over-excavation and backfilling. At a site in Humboldt Bay, wood debris was left after excavation to create intertidal elevations. When tidal action was restored, the wood debris floated to the surface and was deposited throughout the newly created wetland. Five years following restoration, decomposition of the wood debris continued to cause water quality problems and methane gas production (Josselyn 1988a). Similar problems can occur in sites subject to previous industrial processes. Despite five years of daily tidal action, a former salt crystallizer that was restored to tidal action in San Francisco Bay has failed to re-vegetate due to the presence of thick layers of salt that were not excavated (Josselyn pers. obs.).

Dredged material placement and grading of formerly submerged muds can lead to acidic soils or "cat-clays", especially in the creation of high marsh and islands (Josselyn and Buchholz, 1984). Liming is recommended as a treatment for this problem (Clar et al. 1983) but has had mixed results in San Francisco Bay (Josselyn and Buchholz 1984, Newling and Landin 1985). The acidic soils may last for 10 years or more and, therefore, it is best to prevent such conditions from developing. If islands or high marsh areas are planned, it is preferable to use upland soils that are low in sulfate.

Within estuaries, tidal ranges may either increase or decrease as one moves from the ocean to the head of an estuary. Consequently, plant distribution will shift in relation to the individual species' tolerance to inundation. In addition, some species such as tules and cattails are less tolerant of submergence as salinity increases (Atwater et al. 1979). As a result, their vertical distribution range is reduced towards the mouth of the estuary. Mitigation plans should include information on typical distributional profiles for nearby habitats to assure appropriate elevations.

Coastal Riverine Wetlands

These wetland types are most vulnerable to activities within the watershed. Lumbering, mining, and urbanization have generally increased rates of sedimentation and the movement of logs, debris, and pollutants through these wetlands. As a result, the tidal prism has decreased within these systems due to filling at the river mouth and deposition of material to form levees along the edges of the river as it enters the coastal plain. The levees isolate the natural riparian wetlands along the edge of the river by blocking flood and tidal flows. Furthermore, sedimentation may result in the loss of tidal flats and eelgrass beds.

The two primary means of enhancing or restoring these systems are (1) watershed management to reduce sedimentation or log deposition downstream and (2) removal of levees along river edges and restoration of stream-bank vegetation. Without effective watershed management, downstream restoration will fail. Watershed management requires that a detailed analysis be conducted which considers climate, precipitation rates, vegetation types, slope stability and aspect, soil type and composition, water discharge, and land use. Unfortunately, the required coordination between agencies responsible for watershed management and coastal resources is a significant problem. In California, the State Coastal Conservancy has provided a unique model to provide the coordination and funding for a number of watershed management programs in Tomales Bay, Morro Bay, Los Penasquitos Lagoon, and others.

Vernal Pools

Vernal pool restoration and creation projects are subject to unique problems. As isolated wetlands within upland habitats, the shallow pools are especially susceptible to off-road vehicle damage. Thus, sites must be fenced. Their special hydrology, i.e., short hydroperiods, is difficult to create. Soils must have the necessary clay layer that will retain water during the wet season. Detailed topographic mapping before construction and contouring during construction are required. Not only must the pool depth and cross-sectional profile be correct, but the local drainage area must not be too large or too small. Placement within a large catchment will increase water depth and prolong inundation. In one vernal pool preserve, leakage of an irrigation pipe artificially prolonged the hydroperiod and cattails and other marsh species invaded the pools within one growing season (P. Zedler, pers. comm.). Eradication measures are required, because the cattails will persist even after the pool's normal hydroperiod is restored. Construction of pools within coastal scrub areas also damages the surrounding vegetation which may require restoration to provide a natural transitional landscape.

Most of the biological information on vernal pools describes the vascular plants. The plankton, food webs, and nutrient dynamics are also critical in assessing pool functions before destruction or after restoration or creation. In Southern California, where pool destruction has endangered certain plants, we recommend that no future permits for the destruction of existing pools be granted until restoration/creation efforts can demonstrate that natural functions can be replaced. To insure that vernal pool biodiversity is maintainable, artificial pools should be monitored during environmental extremes, including catastrophic drought.

<u>General Considerations Applicable to All</u> <u>Sites</u>

Replacement acreage ratios--

The loss of wetlands due to development pressures has been substantial. Permit reviews have indicated that often the loss of acreage has not been fully compensated within the mitigation project (Eliot 1985, Kunz et al. 1988). In addition, considerable delays between the wetland loss at the development site and wetland establishment at the mitigation site result in net decline in habitat availability to fish and wildlife (BCDC 1988). Therefore, in no case should mitigation be permitted on less than a one-to-one replacement and in most projects, especially those anticipating delay in implementation, the replacement ratio should be greater.

Timing of mitigation projects--

Construction of mitigation projects should be timed to reduce impacts to existing fish and wildlife and should precede the permitted wetland development.

Most mitigation sites are either located within or adjacent to existing wetlands. The protection of the existing fish and wildlife must be considered in selecting the period of time during which construction activity is allowable. For example, migratory waterfowl primarily utilize wetlands during the spring months (March through April) and in the fall (September through November). In Washington and Oregon, the birds may be present earlier during the fall migration and some may overwinter in southern California wetlands. Most juvenile fish are found within wetlands during the spring and summer months, and construction in sites that are utilized by juvenile salmon smolt should be restricted during the spring. The critical periods (e.g., nesting) in the life stages of rare and endangered species must be considered. Restrictions for protection of wildlife must be balanced with the feasibility of construction during certain seasons.

It is not known how long mitigation sites will take to develop wetland habitat values comparable to natural wetlands (see examples cited in Kentula 1986). Differences in construction techniques, variation in plant establishment, and differences in the colonization of new sites by animals makes it difficult to predict the rate of succession in restoration sites. In western tidal marshes, plant invasion generally proceeds from the higher to lower elevations of the site (Niesen and Josselyn 1981). Thus, high marsh sites are likely to be rapidly colonized by vegetation within a few years whereas lower portions are more slowly revegetated, unless artificial propagation is undertaken. Areas above tidal action invariably require initial plantings and irrigation.

Plant establishment in tidal marshes usually takes two to four years, though it can be accelerated by planting. If natural seed sources are not readily available, plant establishment may take five to seven years. This is particularly true for Pacific cordgrass. Freshwater and brackish marshes are colonized by cattails and tules within one year, whereas woody species such as willows and alders establish quickly, but maturity isn't reached until three to five years.

Because restoration sites may not become vegetated in the first year or two, construction of the mitigation project site should begin prior to the permitted development. Given the frequent delays in construction projects, it is not unreasonable to request mitigation to begin several years prior to the proposed development project (see Zedler in press). Kunz et al. (1988) found that out of 26 projects permitted in Washington State, only two habitat compensation projects were completed before the project impacts began. The average time lag for compensation was 1-3 growing seasons.

Construction oversight and inspection--

Few engineering or construction firms have specific experience in wetland creation and restoration. Working drawings and bid specifications must be prepared by a civil engineer and only experienced contractors in wetland restoration should be hired. However, there are several stages during the development of working drawings and actual site construction that should also include the involvement of a wetland biologist and/or hydrologist (Table 6). As with any complicated construction project, problems are likely to occur and judgments from professional wetland scientists will be needed. Regulatory personnel do not have the time to make such decisions. Therefore, the permit itself must require the applicant to assure on-site review by knowledgeable personnel.

Revegetation of mitigation sites--

There is often debate over the necessity to revegetate mitigation sites. Most agree that given the correct hydrologic regime, wetland plants will eventually become established. The question is one of timing and desired composition. How long is an acceptable period of time before emergent vegetation is established? Race (1985) considered a number of restoration projects in the San Francisco Bay area failures due to the lack of coverage by vegetation; but many of these sites became fully vegetated after 3 to 4 years of natural recolonization (Josselyn pers. obs.).

There are a number of reasons to require re-vegetation by artificial means:

- 1. A specific wetland plant community may be necessary to support certain fish and wildlife species. Where a rare habitat type will be destroyed by the permitted development, replacement habitat should be provided in advance.
- 2. Salvaging wetland plants from the development site may be desirable to preserve

genetic diversity. In addition, some species, especially woody plants associated with riparian areas, are valuable due to their age. It might be desirable to transplant these species to the mitigation site rather than propagate from seedlings. However, they must often be cut back severely to become established and the high cost of transplanting mature plants limits the number that can be transplanted. For annual and herbaceous species, transferring soil from the impacted wetland to the mitigation site may be sufficient to re-establish a mixed plant community.

- 3. Invasive and/or exotic species may be better controlled if a revegetation program is initiated early in the restoration project. For example, native high marsh and transition zone species will have difficulty colonizing if more aggressive exotic species become established first. The planting of native species may give the desirable plants a competitive edge over the non-native species.
- 4. Isolated wetlands may not receive sufficient water-borne seeds or native species nearby may not produce large numbers of viable seeds. For example, in the southern portion of San Francisco Bay, Pacific cordgrass does not produce seeds during dry years when water salinities are high; thus, its invasion there is much slower than in the northern portion of the bay where water salinities are regularly reduced by freshwater inflow in the spring.

West coast re-vegetation techniques have been reviewed by Knutson (1976) and Zedler (1984). The technique selected depends upon the availability of plant material, the area to be planted, the soil conditions, the need to protect plants from grazers and other plant competitors, and other site-specific factors. Regardless of the technique used, the following general guidelines are recommended:

- 1. Use native species from the local region.
- 2. Do not allow commercial "cultivars" as a replacement for native species.
- 3. If transplanting from nearby sites is necessary, require monitoring of the donor site to assure that it is not decimated by the extraction of plant material.
- 4. The time of planting for high marsh and transition zone species should occur during the fall, prior to the rainy season, unless irrigation is used.
- 5. Soil conditions on the site should be monitored prior to planting to assure that salinity, moisture, and pH are appropriate for the planned species.

Table 6.	Stages in engineering and construction that should be inspected and approved by a wetland
	biologist and/or hydrologist. It is assumed that a civil engineer, licensed contractor, and
	appropriate construction supervisory staff are also involved.

ACTIVITY	INDIVIDUAL	APPROVAL
Working drawings	Biologist	Approval of overall plans, elevations, and planting specifications, if any.
	Hydrologist	Location, elevation, and type of water control structures.
Bid documents	Biologist	Timing of construction, type of equipment, if specified.
Start work meeting	Biologist	Location of all construction activity, including staging areas and disposal sites.
On-site supervision	Biologist Hydrologist	On-call to review any changes to the plan due to unforeseen problems.
Acceptance of work	Biologist Hydrologist	Approval of elevations, work modifications, site clean-up.

Use of buffers between mitigation sites and upland development--

The use of buffers between wetlands and upland development is a controversial topic. Buffers are usually upland areas that are not within areas regulated by federal and state agencies. Landowners consider such uplands as developable property. However, resource agencies usually require buffers as part of approved land-use plans. As a result, the nature, size, and use of the buffer zone often becomes a subject of intense debate fueled by the lack of scientific information on the effectiveness of various buffer configurations.

Ecologically, a buffer is a transition zone between one type of habitat and another. Often, these habitat edges support a more diverse flora and fauna than either of the two adjoining habitats (Jordan and Shisler 1988). Buffers are also important in reducing excess nutrient and sediment loading to wetlands. On the other hand, land-use planners view buffers as transitions from higher density uses on adjoining lands. Under such a definition, the buffer itself may have a land-use such as public access, recreation, green-belt, or even parking lots or roads. Thus, the use of buffers in land-use planning is to reduce connectivity between the upland and wetland rather than encourage wildlife utilization.

Width is the most frequently cited criterion for buffers. Generally, thirty meters is recommended. However, the selection of any distance is subjective; the width should depend on the use of the upland area and the sensitivity of the species planned for the mitigation site. Ecologists usually do not have the information necessary to determine the most appropriate distance for individual situations. Based on field study, White (1986) recommended that 30m buffers would reduce impacts of human intrusion on Belding's savannah sparrows, an endangered species in Southern California. Josselyn et al. (1988) determined that water birds varied in their response to disturbance depending upon acclimation and distance, but usually reacted within 25 to 45m.

Other features of buffer zones include fencing to reduce human and pet intrusion, vegetation and berms to reduce noise and visual intrusion, and open water to separate pedestrians from wetlands. Of these, vegetation, especially native shrubs and trees, may be the most effective, as it also provides wildlife habitat. In reviewing mitigation plans, the planned land-use adjacent to the mitigation site must be considered. Habitat for highly sensitive species cannot be planned next to industrial parks unless elaborate buffers are provided. In addition, upland development will introduce unwanted predators on wetland wildlife such as Norway rats, feral cats, and unleashed dogs. Though predator control plans have been proposed for some mitigation projects, no plan has been implemented nor shown to be effective. High density upland uses will limit the opportunities for on-site mitigation. It is then appropriate either to scale down the development proposal or consider off-site mitigation.

MONITORING PROGRAMS

Two levels of monitoring are necessary. The first level is one of enforcement. Is the project being completed in compliance with the permit specifications? This level of monitoring can be accomplished through annual site visits by regulatory personnel or, at a minimum, submission of site photography by the permittee. A requirement in the issued permit for an annual report on the mitigation project during the first 3-10 years may ensure regular review. The length of time required should be dependent upon the complexity of and experience with the type of habitat proposed.

The second level of monitoring involves evaluating the effectiveness of the restoration project. A variety of monitoring programs have been suggested (Zedler et al. 1983, Zedler 1984, Josselyn and Buchholz 1984), and the need for monitoring has been expressed by many agencies. Unfortunately, few mitigation projects have required detailed monitoring; and of those that have, the results have not been used to effect changes. In a review of 404 permits in Washington State, Kunz et al. (1988) found that only 31% of the permits incorporated monitoring study requirements.

Typically, mitigation site monitoring is of short duration (one year) and only requires data collection on vegetation coverage. If monitoring is to be an effective tool to evaluate the success of achieving mitigation goals, it should be redirected towards understanding the functions of the mitigation site as opposed to its appearance (Shisler and Charette 1984). Josselyn and Buchholz (1984) outlined the types of monitoring required for various habitat functions.

Thom et al. (1987) reported on a monitoring program directed towards understanding the functioning of a restoration project on the Puyallup River estuary in Washington that was designed for several target species. Portions of the restoration were designed to support juvenile salmonids, waterfowl, shorebirds, raptors, and small mammals. A design was then selected that includeda sedge marsh, a cattail marsh, unvegetated mudflats, and channels. The monitoring program was directed to sampling selected physical, chemical, and biological parameters to evaluate the successful establishment of vegetation and the utilization by the target species.

Several wetland sites along the Pacific Coast have been examined at least five years after creation (Josselyn and Buchholz 1984, Newling and Landin 1985, Faber 1986, Josselyn 1988a, Josselyn et al. 1987, Landin et al. 1987, BCDC 1988). These studies have generally observed that, given appropriate hydrologic conditions, functioning wetland habitat in terms of both vegetation colonization and animal utilization evolved over time. The restoration sites did not meet all the objectives stated but provided functions not anticipated. Thus, monitoring and evaluation of success or failure should be flexible and based on ecologic function rather than preconceived notions of how a wetland should look. For example, in Humboldt Bay, a high marsh habitat was planned for the Bracut mitigation bank. Poor substrate conditions have restricted plant establishment by typical high marsh species, but have allowed the extensive colonization by a rare plant species, Humboldt Bay owl's clover (Josselyn 1988a). On the basis of the permit objectives, this project would be considered a failure, yet it provides a very effective habitat for a rare species. Nevertheless, one must carefully evaluate whether in-kind habitat replacement is still being provided if the mitigation site varies too much from the stated objectives.

Monitoring is often accepted as a passive activity with little enforcement. Agency personnel must review monitoring reports and request peer-review to assure unbiased reporting (Zedler 1988). Action should be taken to correct problems at the mitigation site. Kunz et al. (1988) recommended that contingency plans be included as part of the permit if the mitigation should fail. They and Cooper (1987) suggested a performance bond as a means to assure funding for corrective measures.

Successful restoration is based on past experience and predictions from experimental research. With this in mind, future projects should necessarily include in their design at least some degree of experimentation to ensure site-specific success, while contributing to our overall understanding of how best to restore a full, healthy wetland. Because many Pacific coastal wetlands are small and isolated, they are often managed for a relatively few target resources (i.e., endangered species habitat). Information is therefore needed regarding the establishment and maintenance of particular species as well as the general ecosystem. Important research needs that may be incorporated into a plan include (but are not limited to) plant/hydrologic relationships, wildlife habitat utilization, and nutrient removal functions of wetlands (Weller et al. 1988; LaRoe 1988).

Significant gaps exist in the understanding of the effect of various hydroperiods on west coast plants. Despite this, hydrologic modifications (dike breaching, tidal restoration, etc.) are often major components of restoration plans, and improper hydrology often leads to colonization of mitigation areas by non-target species. Period and frequency of soil saturation affect different plant species in different ways, though hydrologic limits are not well defined. <u>Salicornia virginica</u> growth, for example, is inhibited but not entirely eliminated by prolonged inundation. Whether this inhibition allows for the establishment of other species (i.e., <u>Spartina</u>) is not yet clear, nor is it clear how long <u>Salicornia</u> can withstand complete inundation.

In a similar way, there are significant gaps regarding the effect of salinity variation on plant growth and seedling establishment. Widely variable salinities may decrease diversity in wetlands (Zedler 1982), however experimental evidence is needed before salinity effects on individual species can be adequately described. While it is generally accepted that the proper design of the physical ecosystem component (topography, soils properties, hydraulic circulation, sediment budget, etc.) is crucial to a successful mitigation plan, these areas have received much less research than biological aspects of coastal marshes. The extensive body of research on estuarine and fluvial processes must be extended to wetland processes.

The goal of most mitigation projects extends to the restoration of an entire ecosystem. A workable, self perpetuating system that supports the desired (target) wildlife species is often desired but seldom realized, particularly on sites of less than 5 acres. One of the reasons for this is simply an incomplete understanding of the systems being restored. The physical factors and even outward appearance (vascular plants) of an area may seem right for a given species to colonize, however several more subtle factors may deter colonization. Prey species must be available for the target species, extending the need for information to the lower trophic levels of the food chain. Adjacent land uses may affect the desirability of the restored area for wildlife use. The area may just be too small for the desired species, or perhaps misplaced among surrounding habitats. To gain specific knowledge of these factors and how they affect the desired wildlife, broad range experimentation can be incorporated into future project plans, increasing the success of those mitigation projects and the ones to follow.

With ever-increasing human population in the Pacific coast region, wetlands have become important for their capacity to remove nutrients from sewage effluent and urban runoff. In some projects, water quality improvement is an incorporated goal in the mitigation agreement. How this function affects the other functions of a restored wetland is still unclear however, and presents another need for further research. The effect of pollutants on the food chain is likely to have a direct influence on the health of the wildlife that colonizes the area, yet information regarding these effects is scarce. Controlled experimentation incorporated into project plans would greatly assist in the understanding of the impact of these factors.

ACKNOWLEDGEMENTS

The authors wish to acknowledge the review and guidance provided by Jon Kusler and Mary Kentula in the preparation of this chapter. In addition, anonymous reviews by over 10 individuals greatly assisted in giving a larger perspective to the text. The following individuals supplied reports or preprints of material that were important to our review: Mary Burg, Washington State Department of Ecology; Ken Brunner, U.S. Army Corps of Engineers; James Schaefer, Washington State Department of Transportation; Kenneth Raedeke, University of Washington; Ken Pritchard, Adopt-a-Beach Program; Ron Thom, University of Washington; Francesca Demgen, Demgen Aquatics; Jeff Haltiner, Philip Williams and Associates, and John Zentner, Zentner and Zentner. Finally, students at San Francisco State University who assisted in the preparation of the manuscript are: Michael Nelson, Molly Martindale, and John Callaway.

14.15 A.C. 新闻

- Alexander, C.E., M.A. Broutman, and D.W. Field. 1986. An Inventory of Coastal Wetlands of the USA. National Oceanic and Atmospheric Administration, Washington, D.C.
- Adamus, P.R., and L.T. Stockwell. 1983. A Method for Wetland Functional Assessment. Federal Highway Administration, U.S. Department of Transportation, FHWS-IP-82-23.
- Atwater, B.F., S.G. Conard, J.N. Dowden, C.W. Hedel, R.L. MacDonald, and W. Savage. 1979. History, landforms, and vegetation of the estuary's tidal marshes, p. 265-285. In T.J. Conomos, (Ed.), San Francisco Bay: The Urbanized Estuary. Pacific Division, Amer. Assoc. Advance. Sci., San Francisco, California.
- Bay Conservation and Development Commission. 1988. Mitigation: An Analysis of Tideland Restoration Projects in San Francisco Bay. Bay Conservation and Development Commission, San Francisco, California.
- Boule', M.C. 1988. Wetland creation and enhancement in the Pacific Northwest, p. 130-136. In J. Zelazny and J.S. Feierabend (Eds.), Increasing Our Wetland Resource: Proceedings of A Conference. National Wildlife Federation. Washington, D.C.
- Boule', M.C., N. Olmsted, and T. Miller. 1983. Inventory of Wetland Resources and Evaluation of Wetland Management in Western Washington. Washington State Department of Ecology, Olympia.
- Camp, Dresser and McKee, Inc. 1980. Bracut Marsh Restoration Project. Prepared for the California State Coastal Conservancy. Oakland, California.
- Clar, M., R. Kort, H. Hopkins, N. Page, and C. Lee. 1983. Restoration Techniques for Problem Soils. EL-83-1, Final Report. U.S. Army Corps of Engineers, Waterways Experiment Station, Washington, D.C.
- Cooper, J.W. 1987. An overview of estuarine habitat mitigation projects in Washington State. <u>Northwest</u> <u>Environ. Jour.</u> 3(1): 113-127.
- Cowardin, L.M., V. Carter, F.C. Golet, and E.T. LaRoe. 1979. Classification of Wetlands and Deep-Water Habitats of the United States. U.S. Fish and Wildlife Service, Biological Services Program, Washington, D.C. FWS/OBS-79/31.
- Cuneo, K. 1978. Hayward Shoreline Marsh Restoration Project. Prepared for East Bay Regional Park District by Madrone Associates. Oakland, California.
- Demgen, F. 1981. Enhancing California's Wetland Resource Using Treated Effluent. Prepared for California State Coastal Conservancy by Demgen Aquatic Biology. Vallejo, California.
- Eliot, W. 1985. Implementing Mitigation Policies in San Francisco Bay: A Critique. Prepared for California State Coastal Conservancy. Oakland, California.
- Faber, P. 1986. Report on the Current Status of the Muzzi Marsh. Prepared for Golden Gate Bridge Highway and Transportation District. San Francisco, California.

- Ferren, W. 1985. Carpenteria Salt Marsh: Environment, History, and Botanical Resources of a Southern California Estuary. Publ. Number 4. Department of Biological Sciences, University of California, Santa Barbara.
- Hamilton, S.F. 1984. Estuarine Mitigation. The Oregon Process. Oregon Division of State Lands, Salem, Oregon.
- Handley, L.R. and M.L. Quammen. In press. Wetland Trend Analysis for Lower San Francisco Bay. <u>Coastal</u> <u>Zone '87 Supplemental Volume</u>. Coastal Zone Civil Engineers, New York.
- Harvey, T.H., P. Williams, and J. Haltiner. 1982. Guidelines for Enhancement and Restoration of Diked Historic Baylands. Prepared for San Francisco Bay Conservation and Development Commission. San Francisco, California.
- Harvey, T.H. and M.N. Josselyn. 1986. Wetland restoration and mitigation policies: comment. <u>Environ.</u> <u>Management</u> 10(5): 567-569.
- Jordan, R.A. and J.K. Shisler. 1988. Research needs for the use of buffer zones for wetland protection, p. 433-435. In J.A. Kusler, M.L. Quammen, and G. Brooks (Eds.), Mitigation of Impacts and Losses. Association of State Wetland Managers Technical Report No. 3. Berne, New York.
- Josselyn, M. (Ed.). 1982. Wetland Restoration and Enhancement in California. Proceedings of A Conference, February, 1982, California State University, Hayward. California Sea Grant Program Report No. T-CSGCP-007. Tiburon Center for Environmental Studies, Tiburon, California.
- Josselyn, M. 1983. The Ecology of San Francisco Bay Tidal Marshes: A Community Profile. U.S. Fish and Wildlife Service. FWS/OBS-83/23. Washington, D.C.
- Josselyn, M. 1988a. Bracut Wetland Mitigation Bank, Biological Monitoring: 1987, Final Report. Prepared for California State Coastal Conservancy. Oakland, California.
- Josselyn, M. 1988b. Effectiveness of coastal wetland restoration: California, p. 246-251. In J.A. Kusler, M.L. Quammen, and G. Brooks (Eds.), Mitigation of Impacts and Losses. Association of State Wetland Managers Technical Report No. 3. Berne, New York.
- Josselyn, M.N. and J. Buchholz 1982. Summary of past wetland restoration projects in California, p. 1-10. In M.N. Josselyn (Ed.), Wetland Restoration and Enhancement in California. California Sea Grant College Program. Report #T-CSGCP-007. LaJolla, California.
- Josselyn, M. and J. Buchholz. 1984. Marsh Restoration in San Francisco Bay: A Guide to Design and Planning. Technical Report No. 3. Tiburon Center for Environmental Studies, San Francisco State University, California.

- Josselyn, M., J. Duffield and M. Quammen. 1987. Evaluation of habitat use in natural and restored tidal marshes in San Francisco Bay, California, p. 3085-3095. In Coastal Zone '87. American Society of Civil Engineers, New York.
- Josselyn, M., M. Martindale, J. Duffield. 1988. Public Access and Wetlands: A Study of the Impact of Recreational Use on Wetlands. Prepared for California State Coastal Conservancy. Oakland, California.
- Kentula, M. 1986. Wetland creation and rehabilitation in the Pacific Northwest, p. 119-150. In R. Strickland, (Ed.), Wetland Functions, Rehabilitation, and Creation in the Pacific Northwest: The State of Our Understanding. Washington State Department of Ecology, Olympia, Washington.
- Knutson, P.L. 1976. Dredge Spoil Disposal Study: San Francisco Bay and Estuary: Appendix K. Marsh development. U.S. Army Corps of Engineers, San Francisco, California.
- Kunz, K., M. Rylko, and E. Somers. 1988. An assessment of wetland mitigation practices in Washington state. Nat. Wetlands Newsletter 10(3): 2-4.
- Landin, M.C., C.J. Newling and E.J. Clairain, Jr. 1987. Miller Sands Island: A dredged material wetland in the Columbia River. In Proceedings of conference, Eighth Annual Meeting of the Society of Wetland Scientists, May, 26-29, 1987. Seattle, Washington.
- La Roe, E.T. 1988. Mitigation research needs: summary, p. 431-432. In J.A. Kusler, M.L. Quammen, and G. Brooks (Eds.), Mitigation of Impacts and Losses. Association of State Wetland Managers Technical Report No. 3. Berne, New York.
- Macdonald, K.B. 1977. Plant and animal communities of Pacific North American salt marshes, p. 167-191. In V.J. Chapman, (Ed.), Ecosystems of the World. Volume West Coast Ecosystems. Elsevier Scientific Publications Co., Amsterdam.
- Macdonald, K.B., (Ed.). 1986. Pacific Coast Wetlands Function and Values: Some Regional Comparisons. Symposium Proceedings, Western Society of Naturalists, 63rd Annual Meeting, Long Beach, December 1982. Prepared by K.B. Macdonald & Assoc., Inc. San Diego, California.
- Marcus, M.L. 1982. Wetlands Policy Assessment: California Case Study. Prepared for Office of Technology Assessment, Washington, D.C. by ESA/Madrone Consultants. Novato, California.
- Meiorin, E.C. 1986. Demonstration of Urban Stormwater Treatment at Coyote Hills Marsh: Final Report. Association of Bay Area Governments, Oakland, California.
- Newling, C.J. and M.C. Landin. 1985. Long-Term Monitoring of Habitat Development at Upland and Wetland Development Sites, 1974-1982. Technical Report D-85-5. U.S. Army Corps of Engineers, Waterways Experimental Station, Vicksburg, Massachusetts.
- Niesen, T. and M. Josselyn. 1981. The Hayward Regional Shoreline Marsh Restoration: Biological Succession During the First Year Following Dike Removal. Sorensen, J. 1982. Towards an overall strategy in

Tiburon Center for Environmental Studies Technical Report No. 1. San Francisco State University.

- O'Donnell, A. 1988. The policy implications of wetlands creation, p. 141-144. In J. Zelazny and J.S. Feierabend (Eds.), Increasing Our Wetland Resource: Proceedings of A Conference. National Wildlife Federation. Washington, D.C.
- Onuf, C.P. 1987. The Ecology of Mugu Lagoon: An Estuarine Profile. U.S. Fish and Wildlife Service. Biol. Rep. 85. Washington, D.C.
- Onuf, C.P., M.L. Quammen, G.O. Shaffer, C.H. Peterson, J.W. Chapman, J. Cermak, and R.W. Holmes. 1978. An analysis of the values of Central and Southern California coastal wetlands, p. 189-199. In P.W. Greeson, J.R. Clark, and J.E. Clark (Eds.), Wetlands Functions and Values: The State of Our Understanding. American Water Resources Association, Minneapolis, Minnesota.
- Onuf, C. and J.B. Zedler. 1987. Pattern and process in arid-region salt marshes, p. 570-581. In D.D. Hook, W.H. McKee, Jr., H.K. Smith, J. Gregory, V.G. Burrell, Jr., M.R. DeVoe, R.E. Sojka, S. Gilbert, R. Banks, L.H. Stolzy, C. Brooks, T.D. Matthew, and T.H. Shear (Eds.), The Ecology and Management of Wetlands. Timber Press, Portland, Oregon.
- Peters, D., and J.T. Bohn. 1987. Wetland Mapping: San Francisco Bay/Delta Area, California. Coastal Zone '87 Supplemental Volume. Coastal Zone Civil Engineers, New York.
- Phillips, R.C. 1984. The Ecology of Eelgrass Meadows in the Pacific Northwest: A Community Profile. U.S. Fish and Wildlife Service. FWS/OBS-84/24.
- Quammen, M.L. 1986. Summary of conference and information needs for mitigation in wetlands, р. 151-158. In R. Strickland (Ed.), Wetland Functions, Rehabilitation, and Creation in the Pacific Northwest: The State of Our Understanding. Washington State Department of Ecology, Olympia, Washington.
- Race, M.S. 1985. Critique of present wetlands mitigation policies in the United States based on an analysis of past restoration projects in San Francisco Bay. Environ. Management 9: 71-82.
- San Francisco Bay Conservation and Development Commission. 1988. Mitigation: An Analysis of Tideland Restoration Projects in San Francisco Bay. Staff Report.
- Seliskar, D.M. and J.L. Gallagher. 1983. The Ecology of Tidal Marshes of the Pacific Northwest Coast: A Community Profile. U.S. Fish and Wildlife Service. FWS/OBS-82/3.
- Shisler, J.K. and D.J. Charette. 1984. Evaluation of Artificial Salt Marshes in New Jersey. New Jersey Agricultural Station Publ. No. P-40502-01-84. Rutgers University, New Brunswick, New Jersey.
- Simenstad, C.A. 1983. The Ecology of Estuarine Channels of the Pacific Northwest Coast: A Community Profile. U.S. Fish and Wildlife Service, Office of Biological Services. FWS/OBS-83/05. Washington, D.C.

designing wetland restorations, p. 85-95. In M. Josselyn (Ed.), Wolden Bestoration and Enhancement in California. California Sea Grant Program Report No. T-CSGCP-007. Tiburon Center for Environmental Studies, Tiburon, California.

- Strickland, R., (Ed.). 1986. Wetland Functions, Rehabilitation and Creation in the Pacific Northwest: The State of Our Understanding. Proceedings of conference, April 30 - May 2, 1986, Port Townsend, Washington. Publ. No. 86-14. Washington State Department of Ecology, Olympia.
- Swift, K. 1988. Salt marsh restoration: assessing a southern California example. M.S. Thesis, San Diego State University, San Diego, California.
- Thom, R.M., R.G. Albright, and E.O. Salo. et al. 1985. Tidal Wetland Design at Lincoln Street on the Puyallup River. Unpublished report. Fisheries Research Institute University of Washington, Seattle.
- Thom, R.M., C.A. Simenstad, and E.O. Salo. 1987. The Lincoln Street Wetland System in the Puyallup River Estuary, Washington. Phase 1 Report: Construction and Initial Monitoring, July, 1985 to December, 1986. FRI-UW-8706. Fisheries Research Institute, University of Washington, Seattle.
- United States Army Corps of Engineers. 1983a. Engineering and Design: Dredging and Dredged Material Disposal. EM1110-2-5025. U.S. Army Corps of Engineers, Washington, D.C.
- United States Army Corps of Engineers. 1983b. Engineering and Design: Beneficial Uses of Dredged Material. EM1110-2-5026. U.S. Army Corps of Engineers, Washington, D.C.
- United States Fish and Wildlife Service. 1988. Biological Opinion 1-1-78-F-14-R2: The Combined Sweetwater River Flood Control and Highway Project (Project), San Diego County, California. March 30, 1988. Portland, Oregon.
- Weller, M.W., J.B. Zedler, and J.H. Satner. 1988. Research needs for better mitigation: future directions, p. 428-430. In J.A. Kusler, M.L. Quammen, and G. Brooks (Eds.), Mitigation of Impacts and Losses. Association of State Wetland Managers Technical Report No. 3. Berne, New York.
- White, A. 1986. Effects of habitat type and human disturbance on an endangered wetland bird: Beldings Savannah Sparrow. M.S. Thesis, San Diego State University, San Diego, California.
- Williams, P.B. and M. Swanson. 1987. Tijuana Estuary Enhancement Hydrologic Analysis. Prepared for San Diego State University. San Diego, California.
- Philip Williams and Associates. 1981. Final Marsh Management Plan for the Village Shopping Center, Corte Madera: Phase Two, Preliminary Design. Report No. 134. Philip Williams and Associates, San Francisco, California.

- Zedler, J.B. 1982. The Ecology of Southern California Coastal Salt Marshes: A Community Profile. U.S. Fish and Wildlife Service, Office of Biological Services. FWS/OBS-81/54. Washington, D.C.
- Zedler, J.B. 1983. Freshwater impacts in normally hypersaline marshes. <u>Estuaries</u> 6:306-346.
- Zedler, J.B. 1984. Salt Marsh Restoration: A Guidebook for Southern California. California Sea Grant College Program. Report No. 7-CSGCP-009. La Jolla, California.
- Zedler, J.B. 1988. Salt marsh restoration: lessons from California, p. 123-238. In J. Cairns (Ed.), Management for Rehabilitation and Enhancement of Ecosystems. CRC Press, Boca Raton, Florida.
- Zedler, J.B. and P.A. Beare. 1986. Temporal variability of salt marsh vegetation: the role of low salinity gaps and environmental stress, p. 295-306. In D. Wolfe (Ed.), Estuarine Variability. Academic Press, New York.
- Zedler, J.B., J. Covin, C. Nordby, P. Williams, and J. Bolland. 1986. Catastrophic events reveal the dynamic nature of salt-marsh vegetation in Southern California. <u>Estuaries</u> 9(1):75-80.
- Zedler, J.B., M. Josselyn, and C.P. Onuf. 1983. Restoration techniques, research, and monitoring: vegetation, p. 63-72. In Josselyn, M. (Ed.), Wetland Restoration and Enhancement in California. California Sea Grant Program Report No. T-CSGCP-007. Tiburon Center for Environmental Studies, Tiburon, California.
- Zedler, J.B., W.P. Magdych, and San Diego Association of Governments. 1984. Freshwater Release and Southern California Coastal Wetlands: Management Plan for the Beneficial Use of Treated Wastewater in the Tijuana River and San Diego River Estuaries. San Diego Association of Governments, San Diego, California.
- Zedler, J.B. and C.S. Nordby. 1986. The Ecology of Tijuana Estuary, California: An Estuarine Profile. U.S. Fish and Wildlife Service and California Sea Grant Program. Biological Report 85(7.5).
- Zedler, P.H. and C. Black. (submitted). Species preservation in artificially constructed habitats: Preliminary evaluation based on a case study of vernal pools at Del Mar Mesa, San Diego County. Proceedings, Urban Wetlands Conference, Association of State Wetland Managers, Berne, New York.
- Zentner, J.J. 1988. Wetland restoration success in coastal California, p. 216-219. In J. Zelazny and J.S. Feierabend (Eds.), Increasing Our Wetland Resource: Proceedings of A Conference. National Wildlife Federation. Washington, D.C.

APPENDIX I: SUGGESTED READING

Bay Conservation and Development Commission. 1988. Mitigation: An Analysis of Tideland Restoration Projects in San Francisco Bay. Bay Conservation and Development Commission, San Francisco, California.

Field studies of success of eighteen mitigation projects required by BCDC. Includes analysis of effectiveness of mitigation system.

Bay Institute of San Francisco. 1987. Citizen's Report on the Diked Historic Baylands of San Francisco Bay. L. Treais (Ed.). The Bay Institute of San Francisco, Sausalito, California.

This report describes the types and extent of proposals which effect the 80 square miles of wetlands along the San Francisco Bay shoreline by reviewing the development and restoration proposals of sixteen diked historic bayland sites around the bay.

Bierly, K.F. 1987. Mitigation Bank Handbook: Procedures and Policies for Oregon. Division of State Lands, Salem, Oregon.

This handbook outlines the concept of mitigation banking under Oregon state law. It describes management and ecological terms related to mitigation, the process of estuarine mitigation, and specifics of mitigation banking, such as, how to establish and operate a mitigation bank, and possible sites for mitigation banks in Oregon.

Blomberg, G. 1987. Development and mitigation in the Pacific Northwest. <u>Northwest Env. Jour</u>, 3(1): 63-91.

Briefly reviews legislative framework for mitigation, federal and state agencies involved in mitigation, and coastal zone management programs in Washington and Oregon. Evaluates federal, state, and local mitigation requirements.

Boule', M.C., N. Olmsted, and T. Miller. 1983. Inventory of Wetland Resources and Evaluation of Wetland Management in Western Washington. Washington State Department of Ecology, Olympia.

This report presents a comprehensive inventory of wetlands and discusses the trends in development of wetlands in the last 100 years in western Washington State. It also evaluates the effectiveness of Washington State's Shoreline Management Act and recommends improvements to the program.

Chan, E., G. Silverman, and T. Bursztynsky. 1982. San Francisco Bay Area Regional Wetlands Plan for Urban Runoff Treatment. Volume 1: Plan and Amendments to the Environmental Management Plan. Association of Bay Area Governments, Berkeley, California.

This document presents the results of ABAG's 1981-82 water quality planning program including such topics as wetlands in relation to water quality, the environmental function of wetlands in the Bay Area, state and local policies governing wetland development and guidelines for wetland creation and enhancement.

Cooper, J.W. 1987. An overview of estuarine habitat mitigation projects in Washington State. <u>Northwest</u> <u>Environ. Jour.</u> 3(1):113-127.

Analyzes mitigation projects that have been designed to offset or compensate for estuarine losses in Washington State in the previous four years. The projects were designed to either: 1) create new replacement habitat, or 2) rehabilitate and upgrade existing wetlands.

Demgen, F. 1981. Enhancing California's Wetland Resource Using Treated Effluent. Prepared for California State Coastal Conservancy by Demgen Aquatic Biology, Vallejo, California.

Describes existing projects in California and the agencies with permitting authority over wastewater wetland projects. Also contains a list and brief discussion of coastal and estuarine dischargers in California.

Dennis, N.B. and M.L. Marcus. 1984. Status and Trends of California Wetlands. Prepared for the California Assembly Resources Subcommittee on Status and Trends by ESA/Madrone Assoc, Novato, California.

This report documents the importance of California's wetlands, reviews their present status and predicts the future of the remaining wetlands.

Eliot, W. 1985. Implementing Mitigation Policies in San Francisco Bay: A Critique. Prepared for California State Coastal Conservancy. Oakland, California.

This report evaluates the effectiveness of state and federal mitigation policies for wetland creation and restoration. Most of the 58 mitigation projects examined were unsuccessful; recommendations were made for improvements in mitigation policy.

Faber, P.M. 1982. Common Wetland Plants of Coastal California: A Field Guide for the Layman. Pickleweed Press, Mill Valley, California.

A field guide for brackish, freshwater and salt marsh plants using photocopy reproductions of the plants for easy identification.

Ferren, W. 1985. Carpenteria Salt Marsh: Environment, History, and Botanical Resources of a Southern California Estuary. Publ. Number 4. Department of Biological Sciences, University of California, Santa Barbara.

Inventory and evaluation of the botanical resources of a southern California estuary in the context of its environment and history. Hamilton, S.F. 1984. Estuarine Mitigation: The Oregon Process. Oregon Division of State Lands, Salem.

The official administrative rules for mitigation in Oregon's estuaries are presented in this publication. The state's estuarine ecosystems are described in detail along with a system for assigning "relative value" to different habitat types for the purpose of providing full compensatory mitigation.

Harvey, T.H., P. Williams, and J. Haltiner. 1982. Guidelines for Enhancement and Restoration of Diked Historic Baylands. San Francisco Bay Conservation and Development Commission, San Francisco, California.

This technical report provides guidelines for selecting sites and designing restoration and enhancement projects for wetlands.

Horak, G.C. 1985. Summaries of Selected Mitigation Evaluation Studies. U.S. Fish and Wildlife Service, Washington, D.C. Report No. WELUT-86/W03.

Presents brief summaries of past mitigation evaluation studies followed by a critique on the effectiveness of the studies and recommendations for improvement.

Horak, G.C. 1985. Bibliography and Selected Characteristics of Mitigation Evaluation Studies. U.S. Fish and Wildlife Service, Washington, D.C. Report No. WELUT-86/W02.

A listing of all U.S. mitigation evaluation reports organized alphabetically by author; includes a chart listing the type of project and resources effected by the action.

Josselyn, M. (Ed.). 1982. Wetland Restoration and Enhancement in California. Proceedings of A Conference, February, 1982, California State University, Hayward. California Sea Grant Program Report No. T-CSGCP-007. Tiburon Center for Environmental Studies, Tiburon, California.

Conference proceedings which discuss selected aspects of wetland ecology including hydrology, sedimentation and salt marsh fauna in addition to reviewing potential wetland restoration sites in California, regulations governing wetland restoration and design strategies for restoration projects.

Josselyn, M. and J. Buchholz. 1984. Marsh Restoration in San Francisco Bay: A Guide to Design and Planning. Technical Report No. 3. Tiburon Center for Environmental Studies, San Francisco State University.

Evaluates the success of past marsh restoration projects in Marin County, California and reviews several topics important to wetland design including erosion and scdimentation, vegetation and wildlife habitat.

King County Dept. of Planning and Community Development. 1986. Viability of Freshwater Wetlands for Urban Surface Water Management and Nonpoint Pollution Control: An Annotated Bibliography. Washington State Department of Ecology, Olympia. Report No. 87-7B.

Most listings refer to the use of wetlands for the treatment of secondary sewage effluent. Entries primarily from conference and symposia proceedings, research reports, government publications, and scientific journals.

Kunz, K., M. Rylko, and E. Somers. 1988. An assessment of wetland mitigation practices in Washington State. <u>Nat. Wetlands Newsletter</u> 10(3):2-4.

Examines types of projects for which mitigation is required, their location, and impacted wetland acreage; characteristics of the mitigation projects such as habitat type, habitat loss and gain, and habitat functions lost and gained; the characteristics of the mitigation process such as permit specifications and implementation time.

Lewis, J.C. and E.W. Bunce (Eds.). 1980. Rehabilitation and Creation of Selected Coastal Habitats: Proceedings of a Workshop. U.S. Fish and Wildlife Service, Biological Services Program, Washington, D.C. FWS/OBS-80/27.

Collection of papers containing information which may be applied in the rehabilitation and creation of coastal habitats.

Macdonald, K.B. 1977. Plant and animal communities of Pacific North American salt marshes, p. 167-191. In Ecosystems of the world. Volume 1. West coast ecosystems. Elsevier Scientific Publications Co. Amsterdam.

This paper summarizes the present knowledge of salt-marsh ecosystems developed along the west coast of North America; emphasis is placed on vascular plants most characteristic of the salt marshes.

Macdonald, K.B., (Ed.). 1986. Pacific Coast Wetlands Function and Values: Some Regional Comparisons. Symposium Proceedings, Western Society of Naturalists, 63rd Annual Meeting, Long Beach, December 1982. Prepared by K.B. Macdonald & Assoc., Inc., San Diego, California.

Papers treating the ecological function and potential values of Pacific Coast wetlands. Full texts of invited papers and abstracts of contributed papers.

Marcus, M.L. 1982. Wetlands Policy Assessment: California Case Study. Prepared for Office of Technology Assessment, Washington, D.C. by ESA/Madrone Consultants, Novato, California.

This report traces the history of wetland losses in California, reviews regulations governing wetland management and evaluates the effectiveness of the Corps of Engineers 404/10 program.

Phillips, R.C. 1984. The Ecology of Eelgrass Meadows in the Pacific Northwest: A Community Profile. U.S. Fish and Wildlife Service. FWS/OBS-84/24. This report describes the physiographic setting of the eelgrass community, the distribution of the grass beds, autecology of the eelgrass in terms of growth and reproductive strategies and physiological requirements and functions.

Roelle, J.E. 1986. Mitigation Evaluation: Results of a User Needs Survey. National Ecology Center, U.S. Fish and Wildlife Service, Ft. Collins, Colorado.

Results of a survey of U.S. Fish and Wildlife Service's Ecological Services offices on the importance of mitigation evaluation activities and on the utility of three different data bases.

Seliskar, D.M. and J.L. Gallagher. 1983. The Ecology of Tidal Marshes of the Pacific Northwest Coast: A Community Profile. U.S. Fish and Wildlife Service. FWS/OBS-82/32.

This report describes the structure and ecological functions of tidal marshes of the Pacific Northwest coast. It includes such topics as the physical and chemical marsh environment, marsh distribution, biotic communities, ecological interactions and management of tidal marshes.

Smith, S.E., (Ed.). 1983. A Mitigation Plan for the Columbia River Estuary. Columbia River Estuary Study Taskforce (CREST). Astoria, Oregon.

This report evaluates the resources and habitats of the Columbia River Estuary on an estuary-wide basis. It provides a detailed, step-by-step description of the permit application/mitigation planning process in order to expedite this process.

Strickland, R., (Ed.). 1986. Wetland Functions, Rehabilitation and Creation in the Pacific Northwest: The State of Our Understanding. Proceedings of conference, April 30-May 2, 1986, Port Townsend, Washington. Publ. No. 86-14. Washington State Department of Ecology, Olympia.

A technical review of wetland functions including hydrology and sedimentation, water quality, nutrient cycling, primary production and wildlife use, written for wetland managers and policy makers. Transcripts of conference working groups discuss successes and current limitations in wetland rehabilitation.

Warrick, S.F. and E.D. Wilcox. 1981. Big River: The Natural History of an Endangered Northern California Estuary.Environmental Field Publication No. 6. University of California, Santa Cruz.

This publication documents the geography and natural history of the Big River Estuary, located near Mendocino, California. By addressing such topics as the geology of the estuary, vegetation, and aquatic and terrestrial life this study describes the negative effects of sedimentation due to logging in the watershed.

Weinmann, F., M. Boule', K. Brunner, J. Malek and V. Yoshino, 1984. Wetland plants of the Pacific Northwest. U.S. Army Corps of Engineers, Seattle District.

Fifty-nine species of wetland plants are described and illustrated with color photographs. Definitions and a general introduction to wetlands are also provided.

Wiedemann, A.M. 1984. The Ecology of Pacific Northwest Coastal Sand Dunes: A Community Profile. U.S. Fish and Wildlife Service. FWS/OBS-84/04.

An ecological description of Pacific Northwest coastal sand dunes.

Zedler, J.B. 1984. Salt Marsh Restoration: A Guidebook for Southern California. California Sea Grant College Program. La Jolla, California.

This book offers technical advice for all stages of the restoration and enhancement of disturbed salt marshes, based on a six year study of the Tijuana Estuary.

Zedler, J.B., J. Covin, C. Nordby, P. Williams, and J. Bolland. 1986. Catastrophic events reveal the dynamic nature of salt-marsh vegetation in Southern California. <u>Estuaries</u> 9(1): 75-80.

Reports on a sixteen year study of the effect of hydrological disturbances including flooding, dry-season streamflow, and drought, on cordgrass (<u>Spartina foliosa</u>) distribution in the Tijuana Estuary.

Zedler, J.B., W.P. Magdych, and San Diego Association of Governments. 1984. Freshwater Release and Southern California Coastal Wetlands: Management Plan for the Beneficial Use of Treated Wastewater in the Tijuana River and San Diego River Estuaries. San Diego Association of Governments, San Diego, California.

Presents five recommendations based on findings of previous technical studies. Identifies various agencies involved in administration and regulation in the estuaries and indicates those which will be responsible for implementation of each of the five recommendations.

Zedler, J.B. and C.S. Nordby. 1986. The Ecology of Tijuana Estuary, California: An Estuarine Profile. U.S. Fish and Wildlife Service and California Sea Grant Program. Biological Report 85(7.5).

This report discusses the diverse ecological communities of the Tijuana Estuary, analyzes data on the vegetation, algae, invertebrates, fishes and birds found in the estuary, their ecological interrelationships and relationships of the biota with the physical environment.

APPENDIX II: SELECTED PROJECT PROFILES

VERNAL POOL PROJECT IN SAN DIEGO COUNTY

Project Profile: Mitigation for destruction of vernal pools by creating artificial pools.

Wetland Type: Vernal pool (palustrine, emergent wetland, nonpersistent).

Location: Del Mar Mesa, just west of Interstate Highway 15 near Rancho Penasquitos, San Diego County, California.

Size: Forty pools ranging in size from 15.3 m^2 to 385.7 m^2 in area. The total pool surface area created was $1,854 \text{ m}^2$.

Goals of project:

To create artificial vernal pool ecosystems that would replace those lost during highway construction at another site.

The objectives were:

- 1. Providing the correct hydroperiods by controlling pool depth and substrate type;
- 2. Introducing vascular plant species, with special attention given to the endangered plant, mesa mint (Pogogyne abramsii);
- Predicting long-term success from studies of plant population dynamics through a five-year study, and understanding reasons for success or failure of population establishment and maintenance.

Implementation involved:

- Creating 40 depressions approximately 10 km north of the highway construction site in a 2-km-long area that contained natural vernal pools. About one-third of the pools were interspersed among natural pools (within one soil type), and the remaining two-thirds were located in two clusters away from natural pools (on a different soil type);
- 2. Collecting seed and soil from natural pools near the mitigation site and from the site that was later covered by Highway 52;
- 3. Seeding the artificial depressions; and
- 4. Monitoring hydroperiods and vascular plant growth to assess success.

Judgement of success:

It is not possible to judge the long-term success of the ecosystem creation program, because it has been less than two years since construction in fall 1986. Native plants have become established in most of the artificial vernal pools, and most support the target endangered plant. However, the pools differ from natural pools in their basic appearance. The peripheral vegetation is sparse, and different soil characteristics (crusting) may be responsible. Rainfall has been highly variable, making it difficult to predict what the long-term success will be. Monitoring of the total ecosystem was not required in the mitigation agreement. Thus, it is not possible to say whether the native aquatic community of algae, invertebrates, frogs, and birds has been created.

Significance:

This mitigation program is significant in two respects: (1) it is an attempt to create an entire ecosystem and its endangered plant populations, and (2) it is linked to a university research program that has focused on the ecology of mesa mint for the past 10 years.

A substantial monitoring/research program has been approved in concept. The research program is designed to identify conditions that lead to successful establishment of the native plants (especially the mesa mint), as well as to explain reasons for any failure. The field work involves detailed measurements of water levels in selected pools, intensive surveys of mesa mint densities and distributions of all vascular plant species across the pools, and monitoring the phenology and reproduction of mesa mint.

The research project has helped determine measures necessary for successful habitat creation. By using an experimental design with planted and unplanted pools, the necessity of providing seed has been determined. Of the pools left unplanted, none supported mesa mint at the end of the second growing season. Only a few other native plants have become established in unplanted pools. Pools provided with seed have developed native plant species, and these will be followed to determine whether the populations increase, remain stable, or decrease through time. Thus, the long-term success can be predicted from longer-term monitoring, and association of population changes with pool characteristics (e.g., surface and groundwater levels) will help to explain reasons for success or failure.

Reports:

Reports are prepared annually for the California Department of Transportation (Caltrans); Zedler, P.H. and C. Black (submitted).

Contacts:

<u>Monitoring and research</u>: Dr. Paul H. Zedler, Professor of Biology, San Diego State University, San Diego, CA 92182-0057.

Project management: John Rieger, Caltrans, 2829 Juan Street, Old Town, PO Box 81406, San Diego, CA 92138.

SWEETWATER/PARADISE MARSH MITIGATION IN SAN DIEGO COUNTY

Project Profile: Mitigation for highway construction through salt marsh by modifying existing salt marsh and converting upland to tidal salt marsh.

Wetland type: Tidal salt marsh, mud flat, and freshwater wetlands.

Location: Sweetwater/Paradise Creek marsh, west of I-5 at State Route 54 interchange, San Diego County, Calif.

Size: Ten hectares of disturbed high salt marsh changed to tidal channels and low marsh plus approx. 7 hectares of uplands to be converted to tidal channels and intertidal marsh.

Goals of project:

To create nesting habitat for the Light-Footed Clapper Rail (<u>Rallus longirostris levipes</u>) and foraging area for the California Least Tern (<u>Sterna albifrons</u> <u>browni</u>) by enhancing the wetland area adjacent to the highway and flood control channel. To establish a viable population of salt marsh bird's beak (<u>Cordylanthus</u> <u>maritimus</u> ssp. <u>maritimus</u>).

The specific objectives of Phase 1 of the restoration project were to:

- 1. Create appropriate elevations for low, middle, and high salt marsh habitat;
- 2. Revegetate graded sites with the appropriate salt marsh plants;
- 3. Improve tidal influence by creating tidal channels in salt marsh segments;
- 4. Increase habitat area for prey species of the clapper rail (crabs and other invertebrates) and least tern (fish) by creating mudflat and increasing deep channel area;
- Salvage native salt marsh plants from impacted areas for propagation and use in later stages of restoration;
- 6. Convey approximately 300 acres of marshland and environmentally sensitive upland in perpetuity to public ownership for the preservation of endangered species prior to the initiation of Phase 2 construction.

Project implementation involved:

- 1. Grading existing (degraded) salt marsh to create the appropriate topography for low and middle salt marsh in the form of eight islands;
- 2. Creating deep channels surrounding the restored marsh area to prevent intrusion by pests, and creating smaller tidal channels to facilitate tidal flushing within the marsh, enhance plant growth and, therefore, rail habitat;
- 3. Opening both areas to tidal flushing (north area completed Sept. 1984, south area in Oct. 1984);
- Planting the islands and side banks with low-marsh vegetation in the form of transplants (collected from a nearby source);
- Creating a tidal <u>Spartina</u> nursery and an irrigated middle-marsh plant nursery near the restoration site for salvaging plants removed from the project area, to be used in subsequent and remedial plantings; and
- Monitoring the success of the planting, remedial planting as needed, and fencing areas that show signs of grazing;

Judgement of success:

The project has had success in establishing cordgrass, although the area with plants is less than the area planted. Present and future habitat value to the clapper rail is uncertain due to several problems incurred during the restoration process:

- Grading plans were not followed in the formation of the islands and channels. This has resulted in a reversal of planned water flows in some areas, increasing erosion along many of the creek banks, and significantly altering the graded wetlands. Some channels are filling in rapidly and are fully exposed at medium-low tide, reducing their effectiveness as barriers to intrusion by predators and humans.
- In the northern half of the restoration site, cordgrass plantings had high mortality. In some places this was due to changing hydrology and erosion of the planted area. A tidal gate was inadvertently installed, and it impounded water in the northern half of the restoration site until its removal, in stages, in 1987 and 1988. The elevation of best cordgrass transplant success was about 0.15 m higher where water impounded than in the fully tidal area downstream. In general, cordgrass mortality could not be explained by soil characteristics (salinity, organic matter content, soil texture), but a successful experimental replanting or "ecoassay" suggested that poor techniques, rather than site factors, were responsible for high mortality of the initial transplants (Swift 1988).

Åd e

- Remedial planting has not occurred. A tidal gate to the upstream restoration area was inadvertently installed (only the frame was slated for construction in phase 1 of the project, with the remaining structure to be completed after the flood control channel was completed). This has resulted in the artificial impounding of seawater in the upstream area and significant alteration of the hydrologic conditions for cordgrass. Though measured and planted at the same absolute elevations as downstream plantings, upstream transplants appear to be a full foot higher in the marsh. This is largely due to sluggish tides caused by a culvert and a tide gate that separates the two areas. (This problem has been recognized by the permittee and the tide gate is slowly being disassembled). Relative tidal elevation (including hydrological influences), therefore, may differ considerably from absolute elevation, and should be considered in the planting process.
- 4. Planting densities in some areas did not match permit specifications (planting centers increased to about 15cm) because of an inadequate amount of transplanting stock. Establishment time and habitat value both suffer because of this, and it is an avoidable problem.
- 5. During the excavation and dredging operations, a former dump site was uncovered, yielding large amounts of broken glass and debris that complicated the transplanting process. Toxic concentrations of lead were also found, resulting in the need to remove substrata to an off-site disposal.
- 6. Nursery areas differed in their ability to propagate cordgrass, with elevation of excavation the most important limiting factor. One cordgrass nursery has filled in and is the largest monospecific stand in the

restoration area. The other cordgrass nursery (which has sparse cordgrass) gets little tidal flushing and is apparently at a higher relative elevation. The success of salvaging middle- and high-marsh plants is difficult to evaluate at this point.

7. Significant items of trash, including a 10-m long catamaran hull that repeatedly flattened large areas of planted cordgrass (Swift 1988), enter the site as floating debris and smother transplants. This hinders the establishment process.

In addition, the hydrology of the restored area will change significantly during later phases of the project when tidal flows will also come through the flood control channel between the two sites. The rate of this change will be crucial to the final success of the project due to the inability of many marsh plants to adjust to rapid changes in hydrology.

In August 1988, the mitigation site will become part of a large (approx. 120 hectare) Refuge, managed by the U.S. Fish and Wildlife Service, as ordered by the U.S. District Court in settlement of a lengthy lawsuit.

Significance:

The most significant aspect of this project is the establishment of functional goals for the constructed and modified wetlands and the requirement of high standards for achieving goals. Four concepts of function, maintenance of species diversity, food chain support, and ecosystem resilience, were adopted in the process of setting mitigation objectives and in assessing success. The project sponsors are required to manage the area until these objectives are achieved. Rather than setting a specific time limit for compliance, sponsors must monitor the site to show that the goals have been reached and maintained for two consecutive years. These requirements are the strongest yet required for a coastal wetland mitigation program, and may well set the tone for all future projects.

This site was also chosen to flag several different problems that can develop in the course of mitigating wetland loss. These include:

- 1. Legal battles over land transfer--timing is important and may delay the project. In some cases, the transfer of lands is the key to a mitigation proposal's acceptance. When the transfer agreement is changed or comes under legal scrutiny after the development/construction project is underway (as is the case at Sweetwater marsh), the entire mitigation proposal must be re-evaluated--a costly and time consuming job. This can be avoided by requiring the land transfer to be completed prior to the commencement of construction or development.
- 2. Excessive demands on mitigation lands for urban open space uses. The City of Chula Vista tried to change the initial mitigation agreement by imposing 7 easements for road crossings, utilities, extensive public access to wetlands, public marina construction, and for local management rights to supersede federal mitigation goals. The Sierra Club sued to enforce the original agreement. After three years of litigation, a plan that was substantially more protective of natural resources was mandated by the court as part of the settlement agreement. The result was an overall reduction in the amount of land that could be developed.

- 3. History of the site (e.g., former dump sites) and contingency plans. Preliminary research required by the project should include a brief chronology of the uses of the site. Many areas in or near wetlands have previously been used as solid waste dump sites, and excavation and grading operations will need to deal with proper disposal of potential hazardous wastes. If the history of the property is known, then proper cleanup measures should be included in the mitigation plan. If the historical information is not available, then contingency plans should be included in the plan.
- 4. Failure to follow plans (grading, tide gate, etc.). By not following the grading plans specified in the mitigation agreement, the actual topography and hydrology of the restored marsh differs considerably from that which was proposed. The premature completion of the tidegate represents a potentially damaging influence on the upstream marsh by impounding water and slowing drainage. These conditions are also likely to change the structure of the marsh away from what was proposed. In either case, if the mitigation plan was followed or consultation (prior to change) was required by the plan, the adverse effects could have been avoided.
- 5. Poor monitoring. Since the completion of the revegetation program, there has been little quantitative information gathered on use of the restored area by birds or prey species or on vegetation establishment. Because the mitigation plan did not require an explicit monitoring program (of both plant establishment and subsequent use by birds), the determination of success is completely subjective. In all projects that set specific goals, monitoring programs must be required and enforced if they are to be accurately judged for success. In recognition of the need for improved monitoring, the new compensation measures require extensive monitoring for approximately 5 years.
- 6. Factors other than elevation to consider in planting cordgrass and other marsh plants. A project-wide planting scheme based on absolute elevations would not be advised in most projects, because there may be very different physical characteristics at the same absolute elevation. Two areas in the project site, for example, may be at the same absolute elevation, but one is upstream and the other downstream. These two areas may be at totally different tidal elevations due to muted hydrology. This demonstrates that when creating a revegetation/restoration program, site-specific characteristics (e.g., hydrology) should be incorporated into the plan.

Reports:

Reports are prepared annually for the CaliforniaDepartment of Transportation (Caltrans); Swift, K. (1988); U.S. Fish and Wildlife Service (1988).

Contacts:

Project management: John Rieger, Caltrans, 2829 Juan Street, Old Town, PO Box 81406, San Diego, CA 92138.

AGUA HEDIONDA CREEK AND LAGOON, SAN DIEGO COUNTY

Project Profile: Mitigation for road construction in a wetland, dredging and discharging fill material for construction of a desiltation system, and damage from utility pole movement.

Wetland type: Tidal salt marsh, brackish ponds, freshwater marsh, riparian woodland, and upland transition

Location: Agua Hedionda Creek and Lagoon at Hidden Valley Road, Carlsbad, San Diego County, California.

Size: 5.6 hectares of road fill, 7.5 hectares wetland enhancement, and over 70 hectares of land title transfer.

Goals of project:

To create and enhance wetland habitats lost or impacted by road construction within the lagoon wetland boundaries.

The objectives of this project were to:

- Expand tidal wetlands with the provision of additional salt marsh habitat;
- 2. Increase tidal circulation and expand tidal prism of the lagoon;
- 3. Increase quality and diversity of salt marsh food chain;
- 4. Enhance lagoon's water quality and salinity levels by increasing tidal circulation;
- 5. Enhance functional capacity of the overall lagoon ecosystem;
- 6. Create new wetland habitat from existing upland;
- 7. Establish a controlled interface (restricting access) along the lagoon;
- 8. Assure success through specified monitoring program;
- 9. Promote public appreciation of lagoon ecosystem; and
- 10. Acquire wetlands for wildlife preservation.

Implementation involved:

- 1. Constructing openings in the "fingers" area along dikes adjacent to upland area to facilitate tidal flushing and prevent intrusion by humans or potential predators;
- 2. Lowering and recontouring the ends of three peninsular fill areas to create one hectare of additional salt marsh habitat (to increase tidal action to new and existing salt marsh and mud flats, and provide protected open water habitat for shorebirds);
- 3. Revegetating the recontoured (newly intertidal) area with the proper salt marsh species at specific densities;

- 4. Revegetating the transitional area with plant species suitable for wetland/upland interface (as opposed to solely upland) to create a dense landscape buffer zone and natural barrier to human intrusion;
- 5. Extending and widening existing tidal channels at east end of lagoon to provide increased intertidal habitat, increasing tidal influence to the salt marsh, and providing additional bird nesting habitat;
- 6. Revegetating channel banks with <u>Salicornia</u> salvaged from a nearby area;
- Removing sediments, fill, and debris at the mouth of a storm drain and extending freshwater wetlands to a broader area (5.5 acres). Revegetating this area with representative freshwater marsh and willow riparian species;
- 8. Lowering of an open field (3 hectares) adjacent to the project to expand freshwater wetlands habitat. Revegetating this area with representative marsh and riparian woodland species;
- 9. Supplying sufficient water to wetland extension areas to insure not only survival of the plants, but natural recruitment as well;
- 10. Creating a 0.8 hectare "bird nesting island" with fill material and sediment excavated from the storm drain wetland extension;
- 11. Erecting a temporary fence along the north side of Cannon Road to restrict off road vehicle use in the flood plain during construction;
- 12. Creating two (0.1 hectare) small brackish pond habitat areas to provide additional wildlife use site away from the main lagoon area in an area not normally vegetated with wetland plants (amended);
- 13. Monitoring progress of implementation and any need for remedial action in annual reports to be sent to the Army Corps of Engineers, U.S. Fish and Wildlife Service, the Environmental Protection Agency, and California Department of Fish and Game for three years. If after the 2nd year, less than 80% survival rate is evident, plants shall be replaced to ensure 80% survival;
- 14. Creating an interpretive center (kiosk) explaining the historical and biological resources of the lagoon; and
- 15. Transferring title of over 70 hectares of low lying land from the landowner to the Wildlife Conservation Board of the State of California.

Judgement of success:

This project involved the restoration of several different types of wetlands throughout the lagoon, none of which can currently be considered successful. The overall impact of the mitigation on the lagoon ecosystem cannot be considered beneficial. Nearly two years after initial planting of the revegetation areas, nearly all of the plantings have failed to produce their specified habitat values, and "enhanced functional capacity of [the] overall lagoon" is not apparent.

Lowering and recontouring did not increase tidal salt

marsh habitat. Though the surrounding dikes have been breached and tidal channels exposed, most of the area that was revegetated lies above tidal influence. As a result, initial revegetation plantings have either died or failed to spread due to inadequate circulation, animal grazing, human disturbance, and weed invasion.

Tidal channels at the east end of the lagoon have been widened and banks have been planted with a single row of <u>Salicornia virginica</u> that is spreading very slowly. Revegetating the wetland/upland transition area with the establishment of a controlled interface (proposed dense landscape buffer zone) to restrict access to the lagoon is not evident in most areas. Temporary fences along the north side of Cannon road have fallen into disrepair and no longer exclude off-road vehicle activity in the flood plain or marsh areas. Uncontrolled off-road vehicle activity has disturbed substantial portions of mud flat and salt marsh habitat and hindered restoration efforts.

Freshwater wetland expansion efforts have been only slightly more successful. Sediments and debris removed from a storm drain are still piled next to the channel, presumably awaiting use later in the project. Initial non-irrigated riparian (willow) woodland plantings have completely failed, and unused planting material from initial revegetation efforts is scattered throughout the area. Renewed efforts at revegetation with irrigation (drip lines and sprinkler systems) have just begun in two expansion areas that are slated for freshwater marsh and riparian habitat. Channel clearing and recontouring in these areas were supposed to supply sufficient water to ensure survival of plants and natural recruitment. In both cases, plantings are currently irrigation dependent and sufficient water supply for natural recruitment is not evident.

The "bird nesting island" does not appear to have been created at all, however this is not necessarily a detriment. The site proposed for the island (which was to have been constructed with fill from the aforementioned storm drain) is now <u>Salicornia</u> marsh, and construction of the island at this time would result in a net loss of wetland habitat.

Excavation of the two brackish ponds revealed a deeper water table than was suspected, negating the possibility of a brackish water habitat away from the main lagoon area. One pond is now tidal and unvegetated, and the other appears to have been filled in (or never created).

Interpretive center (kiosk) explaining the historical and biological resources of the lagoon has not yet been constructed and there is no evidence of an ongoing monitoring program. The agencies that were supposed to receive annual progress reports have not received any data or preliminary reports as of July 1987 (Nancy Gilbert, USFWS, pers. comm.).

Finally, the transfer of over 70 hectares of low lying land from the landowner to public ownership (State of California) has not yet occurred.

Significance:

This project was chosen for the variety of modifications and improvements promised. Its lack of success serve to identify the following "red flags".

- 1. The importance of designing proper topographic and hydrologic (inundation and salinity) conditions for wetlands. Wetland vegetation, by definition, is governed by the dominant local hydrologic conditions. Without the proper hydrologic conditions, the revegetation process will not produce the desired habitat conditions.
- 2. The importance of restricting access to wetlands. From construction/revegetation phases until vegetated buffers have fully filled in, it is imperative that access be limited to wetlands. Inadequate public awareness and the degraded appearance of wetlands during revegetation periods often seems to invite off road vehicle activity that can permanently disrupt existing wetland areas as well as newly restored ones.
- 3. The need to create and enforce explicit monitoring programs. In this case, the project calls for 80% survival after two years with remedial plantings to replace those plants short of an 80% survival rate (at year 2). Initial plantings experienced closer to a 20% survival rate, and remedial plantings have just recently been initiated (as the second anniversary of the plantings nears). The survival of these plantings is to be monitored for one year.
- 4. The need to require thorough assessment of successful compliance with project objectives. This includes not only specific objectives such as planting schemes and grading plans, but also overall objectives for the ecosystem. If the project states that a habitat of some form is to be created, then all aspects of the restoration should be examined to assess whether the project indeed has created habitat, or is merely a group of plantings.

Reports:

Progress reports required by the project permit are as yet unavailable.

Contacts:

Implementation and monitoring: Pacific Southwest Biological Services Inc., PO Box 985, National City, CA 92050.

Project management: Wayne Callaghan, c/o Cal Communities, 38 Red Hawk, Irvine, CA 92714.

Nancy Gilbert, U.S. Fish and Wildlife Service, 24000 Avila Road, Laguna Niguel, CA 92656.

HAYWARD REGIONAL SHORELINE, ALAMEDA COUNTY

Project Profile: Mitigation for access road construction to new bridge crossing; loss of salt pond, emergent marsh, and mudflat habitat.

Wetland type: Tidal salt marsh, mudflat, and island.

Location: Alameda County at West Winton Blvd. on eastern shore of south San Francisco Bay.

Size: 80 hectares.

Goals of project:

To restore tidal action to former salt crystallizers and recreate tidal emergent salt marsh.

Specific objectives in plan included:

- 1. Creation of extensive area to be colonized by cordgrass (Spartina foliosa);
- 2. Excavation of channels and deep basins that would retain water during low tide to serve as waterbird habitat;
- 3. Creation of islands for nesting habitat; and
- 4. Provision of public access pathways and educational signs.

Project implementation involved:

- 1. Excavation and grading of site prior to reintroduction of tidal action to create basins, channels, and islands;
- 2. Construction of levees and bridges for public access; and
- 3. Breaching of levees in two locations to allow tidal flow, with a sill left to retain water within restoration site during low tide.

Judgement of success:

A number of studies have been completed on this site. Niesen and Josselyn (1981) reported on studies completed the during first year following re-introduction of tidal action. Salt and boron levels dropped dramatically in surface layers of former crystallizer to concentrations similar to those observed in natural marshes. However, lower layers of soil retained high salt concentrations in those areas formerly used in the final process of salt production. Island areas developed cat clay problems with extremely low pH values. Fish and invertebrate species colonized rapidly and appeared at similar levels as nearby mudflat areas. Extensive bird use was noted throughout the site.

Race (1985) noted that vegetation had not become established as expected after two years following dike breaching. Most vegetation appeared to colonize at debris line within wetland. A number of experimental plantings of cordgrass were conducted on the site and appeared to have stimulated establishment so that by 1987, cordgrass was distributed throughout the site, though coverage was still less than 5% overall (San Francisco Bay Conservation and Development Commission 1988) Denser coverage by cordgrass was noted closer to tidal breach and few plants were observed in the former crystallizer region. Erosion of the shoreline, both within and outside the site is occurring.

Josselyn et al. (1987) noted that while bird use is high, it is generally less than observed at a nearby natural marsh. The channels and open basin that were excavated have silted in with sediment. The "nesting islands" were not observed to support any substantial bird utilization.

Significance:

This project is an example of a site which provides wetland functions, but in a different manner than planned. There is high bird and fish use of the mudflats. However, revegetation has been very slow. Some "red flags" which should be considered are:

- Planting of cordgrass appears to be essential in areas of poor seed sources as in south San Francisco Bay. Project managers place less importance on planting as there is a general attitude of letting "nature take its course". This may be appropriate in some situations, but in regions of slow regrowth, may result in reduced habitat quality for desired species while plants are becoming established.
- 2. Siltation and erosion were not considered in the planning of the site. The creation of specific habitat features needs to consider the realistic expectations of longevity. Channels and basins sizes should be considered in relation to similar features in natural marshes, not as a feature which can be designed to suit human perceptions of appropriate habitat distribution.
- 3. Soil conditions must be anticipated as limitations to plant growth. Salt layers in former crystallizers appear to still limit plant establishment. These areas should have been disced or plowed to allow break up of the salt layers. As for islands, development of cat clays has been described by many authors and should be anticipated in any excavation and deposition of former bay muds at elevations above mean high water (MHW).
- 4. Islands are not natural features of wetlands and their size and configuration need to be compared to actual habitats used by waterbirds.

Reports:

Cuneo (1978), Niesen and Josselyn (1981), Josselyn et al. (1987).

Contacts:

Peter Koos, East Bay Regional Park District, Skyline Blvd, Oakland, CA.

SHOREBIRD MARSH, MARIN COUNTY

Project Profile: Mitigation for fill within seasonal wetland for construction of regional shopping center. Wetland created for purposes of consolidation of wetland acreage and flood storage.

Wetland type: Seasonally tidal saltmarsh with open water, emergent vegetation, and islands

Location: Corte Madera, California.

Size: 14 hectares.

Goals of project:

To provide for flood control during winter months and to create tidal saltmarsh during summer months.

Specific objectives in plan included:

- Creation of extensive area to be planted with cordgrass (<u>Spartina foliosa</u>);
- 2. Creation of islands and channel habitat for fish and wildlife use;
- Provision of water control structure to pump water out of site during flood periods and to limit maximum tidal height during summer months to +0.3 m NGVD, approximately 1 m lower than normal MHHW level;
- 4. Creation of linear basin to provide treatment of urban runoff from shopping center and nearby streets; and
- 5. Provision of public pathways and vegetated buffers.

Project implementation involved:

- 1. Excavation and grading of site to create desired topography;
- Construction of pump station and water control structure to provide for flood control and dampened tidal action;
- 3. Excavation of outflow channel to Bay; and
- 4. Planting of marsh and buffer vegetation.

Judgement of success:

The site was to be managed for flood control from October 15 to April 15 of each year and then operated as controlled tidal marsh during remainder of year. The town employees (Public Works) were responsible for management. During first year following completion, no tidal action was introduced to site as the Town did not have a copy of the management plan. During second year of operation, a number of problems confounded the operation of the site as a tidal marsh:

- Flap gates protecting local businesses leaked allowing high water to back up into drainage ditches;
- 2. The electronic system used to control the water control structure was defective and difficult to use;
- 3. The outfall channel had silted up and retarded flow from the water control structure; and
- 4. Town employees were still not familiar with the purposes of operation of the site.

A local citizen's committee took responsibility for oversight of the marsh operation and a consulting firm (Wetlands Research Associates, Inc.) was hired to implement a biological monitoring program and develop a planting plan. A number of steps were taken to alleviate the problems noted above, including replacement of the water control operating system, repair of the flap gates, and dredging of the outfall channel and outer mudflat. The local citizen's committee educated the responsible Town employees on the need to properly manage the wetland system.

Several experimental plantings were conducted by the biological consultant, however, the success of the

plantings was limited by lack of summer tidal action. By the third year, tidal action was implemented during the summer and full planting of marsh vegetation is planned. No recruitment of marsh vegetation has been noted and there has been a substantial die-back of brackish water vegetation that had previously grown on the site.

Buffer vegetation has been planted. Coyote Brush (<u>Baccharis pilularis</u>) and marsh gumplant (<u>Grindelia</u> <u>humilis</u>) have been successful when planted prior to winter rains. Otherwise, irrigation is required for successful upland plant establishment.

The effectiveness of a portion of the marsh designed for urban runoff pollutant control has never been tested and the weir system proposed to increase residence time in this portion of the marsh never used. Several proposals have been made to develop a small peninsula that extends into the marsh, though none have been implemented. Finally, drainage problems for a portion of the surrounding business has necessitated the construction of a holding basin with a pump station that will discharge into the marsh. Since this drainage area includes mostly automobile dealers and gas stations, it is likely to increase pollutant discharge to the marsh.

A large number of waterfowl utilize the marsh during the migratory season. Herons feed extensively within the marsh during the summer. The Marin Audubon Society has kept records of the bird species utilizing the wetland. Several low islands receive use as a gull roosting area. The higher, steep sloped islands receive little bird use during daylight hours.

Significance:

This project is an example of a site which is designed to serve multiple purposes: mitigation for fill within a wetland, flood storage, and urban runoff pollutant control. It points out several problems inherent in complex projects.

- 1. The purpose regarded as having the greatest economic advantage to the community will receive highest priority. The town is primarily interested in the flood storage function and is eager to lower the water level in the marsh as soon as possible prior to the rainy season and maintain it at low levels as long as possible during the spring.
- 2. Most communities do not have the staff to manage complex systems, especially those which do not have a direct impact on the well-being of local residents. Therefore, the urban runoff pollutant control portion of the marsh has never been managed as planned due to the difficulty of setting up the system and the lack of knowledge of its function. Staff are not inclined to "calibrate" the tidal action within the marsh for the sole benefit of wildlife.
- 3. Local citizen groups and an effective biological consultant can be instrumental in stimulating the proper implementation of a marsh design. This interest must be sustained, however, so that problems are handled over the long-term and not just in the first year.

Reports:

Philip Williams and Associates.

Contacts:

James Buchholz, Wetlands Research Associates, Inc., San Rafael, CA.

Philip Williams, Philip Williams and Associates, San Francisco, CA.

Town Engineer, Town of Corte Madera, CA.

BRACUT MARSH MITIGATION BANK

Project Profile: Creation of a wetland to provide mitigation for fill in a number of smaller "pocket marshes" within an urban area.

Wetland type: Tidal salt marsh and transitional fringe.

Location: Arcata Bay in Humboldt County at Bracut on U.S. Highway 101.

Size: 2.5 hectares.

Goals of project:

To restore tidal action to diked area that had been partially filled with wood debris and river-run gravel.

Specific objectives in the plan included:

- 1. To establish as productive a marsh as possible and maximize the habitat value of the property;
- 2. To provide sufficient circulation and drainage of tidal flows to maintain a constant supply of nutrients, sediment and oxygen to the marsh system;
- 3. To furnish an adequate soil substrate to promote the growth and reproduction of marsh and upland vegetation; and
- 4. To minimize future maintenance requirements.

Project implementation involved:

- 1. Breaching of levee at a width sufficient to allow unrestricted tidal flow, but not wide enough to allow wave action to erode interior levees;
- 2. Outer levee armoring with rip-rap to provide protection from winds and storms;
- 3. Constructing inner islands immediately inside the dike breach to reduce erosive wave action within wetland;
- Placing bay mud over lower portions of marsh to provide suitable substrate for marsh plant establishment;
- 5. Removing debris from upper portion of marsh; and
- 6. Planting of <u>Spartina</u> in areas as needed.

Judgement of success:

This project has been very controversial due to lack of establishment of marsh vegetation and possible water quality problems. The former is due to poor substrate conditions in the higher portions of the marsh where the river-run gravel forms a hard surface. The marsh was designed using an intertidal plant distribution plan taken from San Francisco Bay (Camp, Dresser and McKee (1980). It has been subsequently learned that the cordgrass within Arcata Bay is a different species than the San Francisco Bay form, has a very different elevational distribution, and is non-rhizomatous, i.e., it does not spread very rapidly from the initial plant shoot. Consequently, marsh plantings on the site have not spread significantly beyond their original location, though natural recruitment has brought in marsh plants within the lower portion of the mitigation site.

In the higher portions of the marsh, the hard surface persists and few wetland plants have become established. The exception is a rare and endangered species, <u>Orthocarpus castillejoides var. humboldtiensis</u> (Humboldt Bay owl's clover) which grows around temporary pools in the higher portions of the marsh. It is very prevalent throughout the site.

Water quality problems have been noted in the lower portion of the site where white filaments and strong anaerobic odors have been noted. Wood debris is prevalent immediately below the surface and gas bubbles of methane are frequent. Apparently the decay of the wood debris is resulting in poor water quality, especially during low tide when shallow ponds heat up.

Bird use on the property is variable. Most observers have noted abundant bird use in the high marsh during high tides with most species moving off-site during low tide periods. Besides roosting, no other use appears significant. A study is underway to quantify the bird use.

Significance:

This project demonstrates the difficulties involved when restoring filled wetlands. The nature of the fill can have a long-term effect on the marsh restoration. In most cases, the fill causes the native soil material to be compacted and therefore, below the level desired for the establishment of intertidal species. The problems which occur include:

- 1. Leaving of high organic matter fill beneath the marsh can result in decay and leaching of undesirable substances; and
- 2. Inappropriate substrata, especially in higher portions of the marsh where sedimentation is not significant, will reduce the ability of marsh vegetation to become established.

Several problems could have been corrected at the design phase:

- 1. Appropriate intertidal elevations could have been produced by over-excavating the site and filling it with dredge spoils;
- 2 The rip-rap placed along the levee was over-engineered and could have been reduced in scope; and
- 3. Better knowledge of the local intertidal distribution of plants would have produced more appropriate elevations for various species.

Finally, one must consider that marginal wetlands can provide important habitat for species not normally able to compete within a mature wetland. The presence of Humboldt Bay owl's clover is due to the lack of other wetland vegetation and the peculiar nature of the substrate. This "accident" has provided an important habitat for a rare and endangered species.

Reports:

Camp, Dresser, and McKee (1980); Josselyn (1988a).

Contacts:

Liza Riddle, State Coastal Conservancy, Oakland, CA.

LINCOLN STREET MARSH WETLAND MITIGATION

Project Profile: Off-site mitigation for fill in a 10 acre parcel containing both wetland and upland habitats. Site selected for restoration was former fill site.

Wetland type: Tidal salt marsh with transitional upland areas.

Location: Puyallup River estuary, Pierce County, Washington.

Size: 3.9 hectares (2.2 hectares wetland and 1.7 hectares upland).

Goals of project:

Replace a wetland/upland region within an industrial complex at the Port of Tacoma with a mixture of mudflats, tidal channels, marshes, trees, grassland, and shrubland.

Specific objectives of the project were designed to:

1. Create habitat in specified ratios to support the following groups:

GROUP	AREAL PERCENTAGE OF SITE			
Juvenile salm	nonids	50		
Waterfowl		20		
Shorebirds		10		
Raptors		10		
Small mamm	als	10		

- 2. Monitor the ecological performance of the mitigation site; and
- 3. Maintain the site in perpetuity.

Project implementation involved:

1. Excavation of former fill and disposal off-site;

- 2. Grading to contour site to specific habitat types based on elevation;
- 3. Creation of new dike and tidal entrance to site; and
- 4. Planting of Lyngby's sedge, <u>Carex lyngbyei</u>.

Judgement of Success:

The site has been operated for too short a period (1985 to present) to make significant conclusions on its success. Thom et al. (1987) reported excellent survival of transplanted sedge shoots with a four-fold increase in the number of plants during the first growing season.

Target species were utilizing the site to a high degree and in far greater numbers than previously noted for the developed site. Juvenile salmonids were found within the main and finger channels and there appeared to be an abundance of prey resources to provide rearing habitat for juvenile fish.

The provision of a long-term monitoring program is quite important in evaluating the utilization of the mitigation site.

Significance:

The project is important as an example of establishment of detailed habitat features for specific species. Secondly, the performance of biological monitoring far exceeds that of most other initial studies.

Some problems have been reported that should be mentioned:

- 1. The excavated substrate had contaminants which required testing and disposal; and
- 2. Siltation is occurring in the entrance of the wetland and may affect tidal exchange.

Reports:

Thom et al. (1985, 1987).

Contacts:

Ron Thom, School of Fisheries, University of Washington, Seattle.

Mary Burg, Washington Department of Transportation, Seattle.

Kathy Kunz, Environmental Protection Agency, Region 10, Seattle.

CREATION AND RESTORATION OF TIDAL WETLANDS OF THE SOUTHEASTERN UNITED STATES

Stephen W. Broome Department of Soil Science North Carolina State University

ABSTRACT. Methods of creation and restoration of tidal wetlands in the Southeastern United States were summarized from published papers, reports, and first-hand experience. Publications by the U.S. Army Corps of Engineers which report research related to marsh habitat creation with dredged material and for shoreline erosion control were significant sources of information.

Critical aspects which should be considered in planning and implementing a tidal marsh creation or restoration project are:

- o Initial planning Evaluate environmental impact on existing habitat, public acceptability, costs, and exposure to waves and currents that might cause erosion.
- o Elevation in relation to tide level A surface must be created to provide the hydrologic regime to which the desired vegetation is adapted.
- o Wave climate and currents The susceptibility of the site to erosion should be evaluated.
- o Salinity The salinity of tidal and interstitial water determine the plant species.
- o Slope and tidal range These factors affect the areal extent of the intertidal zone, the zonation of plant species, drainage and erosion potential.
- o Soil chemical properties Availability of plant nutrients and the possibility of toxic contaminants should be considered.
- o Soil physical properties These affect trafficability, i.e., bearing capacity, for planting operations and erodibility.
- o Timing of construction Construction should be completed well in advance of optimum planting dates.
- o Cultural practices Select the plant species adapted to environmental conditions at the site, use vigorous transplants or seedlings of local origin, plant at a spacing that will provide cover in a reasonable length of time, fertilize with N and P to enhance initial growth.
- o Maintenance Observe the site periodically to determine the need for replanting, fertilization, wrack removal and control of undesirable plant species, excessive traffic or grazing.

Critical research needs include the following:

- o Site selection Improved methods for predicting the probability of success on sites exposed to wave energy are needed. Methods of comparing the relative value of created tidal marsh and the habitat it displaces should be developed.
- o Revegetation A better understanding of the environment required for optimum growth of a number of plant species is needed. Methods of creating tidal freshwater marshes need further investigation.
- o Documentation of tidal marsh development The ecological function and structure of created or restored marshes must be more thoroughly evaluated. This information is

needed as a basis for making decisions on mitigation. Practical and economical methods are needed to evaluate success of individual marsh creation or restoration projects.

CHARACTERISTICS AND TIDAL WETLAND TYPES OF THE REGION

REGIONAL CHARACTERISTICS

The geographical area discussed in this chapter includes the coastal region of Georgia, South Carolina, North Carolina and Southeastern Virginia located between latitude 31° and 38° North (Fig. 1). The area lies in the Carolinian and Virginian provinces as defined by the U.S. Fish and Wildlife Service (Cowardin et al. 1979). The climate is humid, temperate to subtropical with mild winters, hot, humid summers and high rainfall (Table 1). The area is a part of the Atlantic Coastal Plain. This plain is composed of layered marine and non-marine sediments which were formed as the sea advanced repeatedly over the area and then withdrew (Oaks and DuBar 1974). The topography is relatively flat and gently sloping toward the ocean.

WETLAND TYPES

Tidal marshes in the region are found along low to moderate energy shorelines of estuaries. They range from narrow fringes, where tidal range is narrow, to large expanses where tidal ranges are wide and the area of intertidal land is extensive. The majority of marshes are saline (euhaline) or brackish (mixohaline) with a smaller amount of freshwater marshes at the upper reaches of tidal influence.

The regularly flooded intertidal salt marshes are dominated by nearly pure stands of smooth cordgrass (<u>Spartina alterniflora</u>). The high salt marsh extends from mean high water to the limit of flooding by extreme storm or spring tides. Plants that dominate the high marsh are saltmeadow cordgrass (<u>S. patens</u>), saltgrass (<u>Distichlis spicata</u>) and black needlerush (<u>Juncus roemerianus</u>).

The transition from salt to fresh marshes is a continuum with plant species diversity increasing as salinity decreases. Plant species characteristic of brackish marshes include black needlerush, saltmeadow cordgrass, big cordgrass (<u>S. cynosuroides</u>), sawgrass (<u>Cladium</u> <u>jamaicense</u>) and shrubs such as groundselbush (<u>Baccharis halimifolia</u>), marsh elder (<u>Iva</u> <u>frutescens</u>) and wax myrtle (<u>Myrica cerifera</u>). In the U.S. Fish and Wildlife Service wetland classification system (Cowardin et al. 1979), salt and brackish water tidal marshes are classified as follows: system, estuarine; subsystem, intertidal; class, emergent wetland; subclass, persistent and water chemistry, euhaline (30-40 parts per thousand (ppt) or mixohaline (0.5-30 ppt).

Tidal freshwater wetlands are located upstream from tidal salt marshes and downstream from nontidal freshwater wetlands. They are characterized by salinity less than 0.5 ppt, plant and animal communities dominated by freshwater species and daily lunar tidal fluctuation (Odum et al. 1984). While salt and brackish marshes are dominated by a few plant species, tidal freshwater marshes are characterized by a large and diverse group of plants. In the U.S. Fish and Wildlife Service classification system, persistent emergent tidal freshwater marshes are in the palustrine system and emergent wetland class. If the vegetation is non-persistent, it falls in the riverine system and emergent wetland class. Persistent emergent wetlands are dominated by plant species that remain standing through the winter until the beginning of the next growing season. Palustrine persistent emergent wetlands are characterized by such plants as cattails (Typha



Figure 1. The geographical area discussed in this chapter is the coastal region of Virginia, North Carolina, South Carolina and Georgia in the Southeastern United States. spp.), bulrushes (<u>Scirpus</u> spp.), sawgrass, sedges (<u>Carex</u> spp.), giant cutgrass (<u>Zizaniopsis</u> <u>miliaceae</u>) and common reed (<u>Phragmites</u> <u>australis</u>). Nonpersistent emergent wetlands are dominated by plants that fall to the surface of the substrate or are present only below the surface at the end of the growing season so that there is no obvious sign of emergent vegetation. Examples of plant species present in non-persistent wetlands are arrow arum (<u>Peltandra virginica</u>), pickerelweed (<u>Pontederia cordata</u>), arrowheads (<u>Sagittaria</u> spp.), and wild rice (<u>Zizania</u> <u>aquatica</u>).

Geographical Range

Regularly flooded smooth cordgrass marshes in the region are best developed and most extensive in South Carolina and Georgia where there is a wide tidal range and an abundance of silt and clay sediments supplied by rivers. According to estimates compiled by Teal (1986), 68% of the east coast's regularly flooded smooth cordgrass marshes occur in South Carolina and Georgia. There are 115,037 ha in South Carolina and 126,564 ha in Georgia, with less extensive areas in North Carolina (23,634 ha) and Virginia (33,469 ha) (Table 2). Brackish marshes make up about 33% of the total tidal marsh in the region (Table 2).

While not nearly as extensive as salt and brackish marshes, significant areas of tidal freshwater marshes are found in Virginia, South Carolina and Georgia. Tidal freshwater marshes represent only 11% of the total tidal marshes in the region. In North Carolina, inlets in the barrier islands are narrow and few in number, and the estuaries are large, resulting in a narrow lunar tidal range. Tides are irregular and controlled by wind direction and velocity; therefore, there is very little tidal freshwater marsh. The Cape Fear River in the southern part of the state is an exception. It empties directly into the Atlantic Ocean, has a one meter tidal range and 1200 ha of freshwater tidal marsh (Odum et al. 1984). Marshes bordering the Currituck and Albemarle Sounds, which are fresh to brackish and are flooded by winddominated tides, were classified as shallow fresh marsh by Wilson (1962). These are not tidal freshwater marshes by the definition of Odum et al. (1984) that specifies regular lunar tides as a criteria. About 70% of the tidal marshes in North Carolina are brackish and irregularly flooded.

Functions of Tidal Wetlands

Several publications have reviewed the extensive literature on wetland functions and values (Greeson et al. 1979, Tiner 1984, Daiber 1986, Mitsch and Gosselink 1986, Adamus et al. 1987). Tiner (1984) divided wetland benefits into three basic categories: (1) fish and wildlife

values, (2) environmental quality values and (3)socio-economic values. Fish and wildlife values listed were habitat nursery and spawning grounds for fish and shellfish, habitat for waterfowl and other birds, and habitat for furbearers and other wildlife. Environmental quality values include water quality maintenance (such as filtering pollutants, sediment removal, oxygen production, nutrient cycling and chemical and nutrient absorption), aquatic productivity and microclimate regulation. Socio-economic values are flood control, protection from wave damage, erosion control, groundwater recharge, timber and other natural products, accumulation of peat, livestock grazing, fishing and shellfishing, hunting and trapping, recreation, aesthetics, education, and scientific research.

Adamus et al. (1987) listed the following key functions and values of wetlands: ground water recharge and discharge; floodflow alteration; sediment stabilization; sediment and toxicant retention; nutrient removal and transformation; production export; wildlife diversity and abundance; aquatic diversity and abundance; recreation; and, uniqueness and heritage.

An often overlooked function of wetlands is removal of CO_2 from the atmosphere by accumulation of organic carbon in saturated soils that inhibit decomposition (Armentano 1980). The importance of this wetland function may be more widely recognized in the future because of increasing concern about higher levels of atmospheric CO_2 .

Since Odum (1961) espoused the idea that tidal marshes contribute to estuarine and coastal productivity, a great deal of research has been conducted to evaluate productivity of these marshes and their effect on the estuarine ecosystem (Daiber 1986). Because of regular or irregular tidal flooding, marshes are an integral part of the ecosystem of the adjacent water body. Tidal marshes are also among the most productive ecosystems in the world (Tiner 1984). Although primary production of the vegetation is quite high, it varies from one location to another and within a given marsh. Turner (1976) reviewed salt marsh macrophyte production along the east and Gulf Coasts of the United States and found a range from 300-2000g m⁻² yr⁻¹ of annual aboveground production with a trend of decreasing productivity from south to north. A generally positive correlation also exists between tidal amplitude and productivity that is, at least in part, due to the energy subsidy provided by the tide (Odum 1979). Other factors such as salinity and nutrient availability can modify the tidal amplitude effect. Production of roots and rhizomes generally equals or exceeds aboveground production. Belowground production of a transplanted smooth cordgrass marsh in

	Latitude	Mean Annual Rainfall1 (in)	Mean Annual Temp. 1 (°F)	Mean Annual Min. Temp ² (°F)	Ave. Frost- Free Period ³ (da)
Norfolk, VA	36° 54'	46	60	15-20	240-270
Cape Hatteras, NC	35° 16'	57	62	20-25	270-300
Morehead City, NC	34° 44'	61	63	15-20	240-270
Wilmington, NC	34°16'	53	63	20-25	240-270
Charleston, SC	32° 47'	45	66	20-25	270
Beaufort, SC	32° 23'	47	66	20-25	270-300
Savannah, GA	32° 8'	48	67	20-25	270-300
Brunswick, GA	31°9'	48	68	20-25	> 300

Table 1. Climatic data from locations along the Coast of Virginia, North Carolina, South Carolina and Georgia.

¹ U. S. Dept. of Commerce Climatological Data, Mean Annual Rainfall and Temperature 1951-1985.

² USDA Agric. Research Service Plant Hardiness Zones Map, 1960.

³ Based on the period 1921-1950.

Table 2. Area of tidal marshes in Virginia, North Carolina, South Carolina, and Georgia in hectares (acres).

Marsh Type	Va ^a	NC	SC	GA	Regional Totals	% of total
Freshwater Tidal	15,814 (39,075)	1,214 (3,000) ^b	26,155 (64,531) ^b	19,040 (47,047) ^b	62,147 (153,653)	11.0
Brackish Water	36,868 (91,100)	58,418 (144,350) [¢]	14,149 (34,962) ^d	75,010 (185,346) ^e	184,445 (455,758)	32.6
Salt Water	33,469 (82,700)	23,634 (58,400) ^f	135,373 (334,501)\$	126,564 (312,736) ^e	319,040 (788,337)	56.4
	· · · · · · · · · · · · · · · · · · ·	······································				

Total 86,151 (212,875) 83,267 (205,750) 175,637 (433,944) 220,614 (545,129) 565,669 (1,397,748)

Silberhorn (pers. comm.), Virginia Wetlands Inventory

^b Odum et al. 1984

^c Wilson 1962 and Odum et al. 1984 (46,900 acres of "shallow fresh marsh" reported by Wilson minus 3,000 acres assigned to tidal fresh marsh by Odum et al. plus 100,450 acres called "irregularly flooded salt marsh" by Wilson).

d Tiner 1977

a

e Kundell 1986

f Wilson 1962

^g Tiner 1977; total includes 50,249 acres of high salt marsh

North Carolina was estimated to be 1.1 times aboveground production (Broome et al. 1986).

A portion of the organic material produced by marsh plants is transported by tidal flushing to surrounding waters, providing a source of organic detritus that becomes a part of the estuarine food web (Teal 1962). There is considerable evidence linking primary production of wetlands to aquatic secondary production, and information suggesting that wetland destruction results in lowered production of estuarine organisms of interest to man (Odum and Skjei 1974). However, there is still controversy about the actual value of tidal marshes in estuarine ecosystems. From a review of literature, Nixon (1980) concluded that the widely accepted views of tidal marshes as large exporters of organic matter that support secondary production, and the role of marshes in nutrient cycling are not well substantiated by research. He further stated that our understanding of the interaction between coastal marshes and coastal waters is still incomplete.

Although there may be some debate and much to learn about the role of tidal marshes in coastal ecosystems, there is sufficient evidence of their value to warrant preservation and protection by government regulations. In spite of regulatory protection, disturbances or destruction of marshes may occur illegally or accidentally and permits for various types of manipulation of marshes are issued when benefits to the public outweigh adverse effects to the environment. Restoration and creation of new marshes is conducted in an attempt to mitigate damage for whatever reason it might occur.

EXTENT OF TIDAL WETLAND CREATION AND RESTORATION

TYPICAL GOALS

The goals of tidal wetland creation and/or restoration generally fall in the following categories: (1) dredged material stabilization or creation of marsh habitat using dredged material; (2) shoreline erosion control; (3) mitigation of destruction of, or adverse impact on, natural stands; and, (4) research. Many projects have a combination of two or more of these goals.

SUCCESS IN ACHIEVING GOALS

Historical Perspective

Marsh vegetation has been planted in some parts of the world for many years with quite different goals. In Europe, Spartina townsendii (the fertile form is now known as <u>S. anglica</u>) was planted extensively during the 1920's and 1930's, to reduce channel silting, for coastal erosion protection and to reclaim land for agriculture (Ranwell 1967). Spartina anglica was introduced to China in 1963 and since that time 30,000 ha have been planted, providing important economic, social and ecological benefits (Chung and Zhuo 1985). These benefits were reported as bird habitat, animal fodder, pasture, aquaculture, green manure, amelioration of saline soil, and land reclamation (Chung 1982). Spartina alterniflora was introduced to China in 1979 because of its potential for producing more biomass than S. anglica. After five years, successful plantings amounted to 260 ha (Zhuo and Xu 1985). The concept of marsh restoration or creation to

preserve and enhance estuarine ecosystems is relatively new. Knutson et al. (1981) surveyed planted salt marshes in the United States and reported that the earliest plantings documented in the literature were in the 1950's along tidal rivers in Virginia for the purpose of stabilizing shorelines (Phillips and Eastman 1959, Sharp and Vaden 1970). Some of these sites have remained stable after more than 30 years. Knutson also discovered one shoreline planting in Virginia reported to have been planted in 1928.

Dredged Material and Shoreline Stabilization

Research on the feasibility of salt marsh development on dredged material was begun in 1969 by N.C. State University with financial support provided by the U.S. Army Corps of Engineers, Coastal Engineering Research Center (Woodhouse et al. 1972, Woodhouse et al. 1974). This work was later extended to include stabilization of eroding shorelines (Woodhouse et al. 1976). The plant species investigated were <u>S.</u> <u>alterniflora</u> and <u>S. patens</u>. Techniques of propagation, both vegetatively and from seed, were developed and several dredged material islands and shorelines were successfully vegetated.

Successful dredged material and shoreline stabilization studies were also carried out in the Chesapeake Bay (Garbisch et al. 1975), Galveston Bay (Dodd and Webb 1975) and San Francisco Bay (Knutson 1976). A comprehensive study of wetland habitat development with dredged material was conducted by the Dredged Material Research Program of the U.S. Army Engineer Waterways Experiment Station. Major marsh

development sites were located at Windmill Point, James River, Virginia (Lunz et al. 1978); Buttermilk Sound, Georgia (Reimold et al. 1978); Apalachicola Bay, Florida (Krucynski et al. 1978); Bolivar Peninsula, Galveston Bay, Texas (Allen et al. 1978, Webb et al. 1978); Salt Pond No. 3, South San Francisco Bay, California (Morris et al. 1978); and Miller Sands, Columbia River, Oregon (Clairain et al. 1978). Results from these and other projects have demonstrated the feasibility of tidal marsh habitat development with dredged material and provided guidelines for implementation (Environmental Laboratory 1978, U.S. Army Corps of Engineers 1986). Woodhouse (1979) summarized information on coastal marsh creation in the United States discussing plant propagation, planting, fertilization, and management of the major plant species.

Knutson et al. (1982) documented the wave damping value of smooth cordgrass along a shoreline of Chesapeake Bay, Virginia. More than 50 percent of wave energy from boat wakes was dissipated within the first 2.5 m of marsh and all of the energy was dissipated within 30 m.

Conversion of Upland to Intertidal Marsh

Interest in mitigation of impacts on natural marshes led to investigations of creating marsh-creek systems on uplands graded to suitable intertidal elevations. These were areas previously used for borrow pits or undisturbed uplands (Broome et al. 1982, 1983a, 1983b; Priest and Barnard 1987). Converting upland sites to intertidal marsh requires careful attention to grading to the correct elevations and attention to soil chemical properties, particularly pH and nitrogen and phosphorus availability.

Restoration of Damaged Habitat

Mitigation of violations often involves simple removal of fill material from marshes to restore the surface to its initial elevation and to allow the vegetation to reestablish naturally. Marsh restoration efforts may also be necessary after vegetation has been destroyed by toxic chemical or oil spills (Seneca and Broome 1982). This requires removing the toxic material or delaying planting until the effects have diminished.

FACTORS AFFECTING SUCCESS OR FAILURE

The degree of success that can be achieved in developing tidal marsh habitat at a particular site may be limited by any one of a number of factors or a combination of factors. Transplanting vegetation at the correct elevation in relation to tidal regime at the site is a prerequisite to success. A second factor that often affects initial establishment and long term stability is wave stress (Knutson et al. 1981, This is important for Allen et al. 1986). shoreline erosion projects and where dredged material shorelines are exposed to long fetches. Strong currents also cause erosion and undermining of planting sites in certain locations such as along channels or inlets.

Other factors that may affect success include: tidal amplitude; slope of the area to be planted; depth of water off shore; shoreline orientation; shape of the shoreline; large boat wakes; salinity of interstitial and tidal water; sediment supply, including littoral drift; fertility status of the soil; soil physical properties, particularly texture and degree of compaction; soil erodibility; shading by trees; excessive use by domestic or feral animals and wildlife such as geese, muskrat, or nutria; and foot or vehicular traffic. Management practices also affect success. These include using viable propagules of a plant species adapted to the environment of the site, proper planting time, and fertilization. Environmental and management factors affecting success will be discussed in detail in the following section.

÷ę.

DESIGN OF CREATION/RESTORATION PROJECT

PRECONSTRUCTION CONSIDERATIONS

Careful and thorough planning will increase the probability of success of wetland habitat creation or restoration projects. Two important considerations are location and characteristics of the site.

Location

Location of a planting site is important with

regard to logistics of equipment, supplies, and personnel. Marsh development sites are often in areas accessible only by boat, which increases the time and cost of equipment transportation. Location is also important in terms of salinity and tidal regime, which determine the plant species adapted to the site. Several factors should be taken into consideration in locating dredged material disposal sites for marsh development (Environmental Laboratory 1978, U.S. Army Corps of Engineers 1986). These include availability for disposal; capacity of the area to hold the volume of material to be dredged; proximity to the dredging project; physical and engineering features; environmental and social acceptability, such as impacts on existing habitat, disturbance of water quality and flow, and public perception of the project; and tidal fetch and current considerations that might cause erosion.

Site Characteristics

A number of site characteristics should be considered in determining the feasibility of marsh establishment and in the planning process. These are discussed in the following sections.

Elevation, Slope and Tidal Range --

The areal extent of the intertidal zone is determined by elevation, slope and tidal range. These factors determine the degree of submergence, which, in turn, affects the elevation range and zonation of plants within the marsh. The elevation required by marsh vegetation at a given site is best determined by observing and measuring the lower and upper elevation limits of a nearby natural marsh. Alternatively, trial plantings extending well below and well above the estimated limits of survival can be made to determine the elevation range (Woodhouse 1979). In irregularly flooded areas with old marshes and eroding peat soils, elevations of the entire natural marsh may be near the upper limit of transplant survival and transplants may grow well below those elevations (Broome et al. 1982).

Marsh vegetation grows on a wide range of slopes. The more gentle the slope the greater the area available for growth of intertidal vegetation. Gentle slopes also dissipate wave energy over a greater area, reducing the probability of erosion. Slopes that are too flat can result in poor surface drainage leading to waterlogging and high salinities.

Tidal range, the vertical distance between high and low water, is important in determining the area of the intertidal zone, import and export of sediments, nutrients and organic matter, drainage and zonation of vegetation. It is generally easier to establish a viable marsh in an area with a wide regular tidal range than in an area with irregular wind-driven tides. This is particularly true on exposed shorelines where wider fringes of vegetation are more resistant to erosion.

Wave Climate --

Severity of wave climate is an important factor that affects initial establishment and long term stability of marshes. Four shoreline characteristics (average fetch, longest fetch, shore configuration, and grain size of sediments) are useful indicators of wave climate severity (Knutson et al. 1981, Knutson and Inskeep 1982). Planting success is inversely related to fetch, the distance over water that wind blows to generate waves. The shoreline configuration or shape is a subjective measure of the shoreline's vulnerability to waves. For example, a cove is sheltered while a headland is more vulnerable. Grain size of beach sand is also related to wave energy. Fine-grained sands generally indicate low energy, while coarser textured sand indicates high energy. This is of course affected by the texture of sand available in a particular environment. Knutson et al. (1981) developed a numerical site evaluation form for rating potential success using these four indicators.

Boat traffic and offshore depth are two other factors that should be considered when evaluating wave climate. Boat and ship wakes are particularly significant in areas along channels. Shallow offshore water reduces severity of waves reaching the shore (Knutson and Inskeep 1982).

A shoreline erosion control study in Virginia estuaries found that using the vegetative site evaluation form effectively predicted success or failure in establishing marsh fringes along shorelines (Hardaway et al. 1984). Establishing a fringe of <u>S. alterniflora</u> and <u>S. patens</u> could be accomplished with no maintenance planting required where average fetch was less than 1.0 nautical mile (1.8 km). Along shorelines exposed to 1.0 to 3.5 nautical miles (1.8-6.5 km) plantings in coves and bays had a better chance of survival. Maintenance planting was also necessary on shorelines with this type of exposure. Where average fetches were 3.0 to 5.5 nautical miles (5.6-10.2 km), establishing marsh grasses was impractical without a permanent offshore breakwater. Marsh establishment was unsuccessful where the fetch was greater than 5.5 nautical miles (10.2 km). Effects of fetch could be modified by tidal range. Experience in North Carolina has shown that the chance of success in establishing shoreline marsh fringes increases as the regular tidal range increases, resulting in a wider intertidal zone for planting (Broome et al. 1981).

Salinity --

Salinity of the tidal water and the interstitial water determines which plant species should be planted and the type of plant community that will eventually colonize a site. Salinities of interstitial water may become too high for plant growth especially in depressions that do not drain at low tide. Clay or other restrictive layers in dredged material may cause perched water tables, also resulting in concentrated soil solutions due to evaporation. Grading old dredged material disposal sites may expose surfaces with high residual salt concentrations. Residual salt may have accumulated in a ponded area sometime in the past and then covered with spoil during a subsequent dredging operation.

Very favorable conditions for plant growth occur when seepage from adjacent uplands produces low salinity in the soil water. Such seepage may also provide a supply of plant nutrients to enhance growth.

Soil or Substrate -

Mechanical operations such as grading, shaping and planting are generally easier on sandy soils than silt or clay because of the greater bearing capacity and trafficability of sand. The disadvantage of sandy material is its low nutrient supplying capacity. This is usually not a problem where tidal waters are rich in nutrients and transport nutrient rich sediments; but, fertilizers can increase plant growth on sandy material during the establishment period. Recently deposited silts and clays are often high in nutrients but are usually soft, presenting problems for equipment operation and in anchoring plants until they are established. Silts and clays along eroding shorelines may be compact and hard, making opening and closing planting holes difficult.

Sedimentation -

A moderate amount of sedimentation from tidal and wave action, long shore drift or from uplands has a stimulating effect on growth by supplying nutrients. In the case of shorelines, accumulation of sediments prevents erosion. Excessive accumulation can damage plants and increase elevations above the normal range of intertidal vegetation. Blowing sand is often a problem on dredged material disposal sites. Sand fencing and/or vegetation should be used to protect the intertidal zone to be planted from blowing sand.

Sunlight ---

Shading by trees may be a problem on some shorelines. Hardaway et al. (1984) found insufficient sunlight to be a limiting factor to marsh establishment along some creeks in Virginia.

Traffic --

Excessive foot or vehicular traffic must be excluded from the planting site.

Wildlife Predation --

Creating wildlife habitat is a principal objective of marsh creation; however, excessive use and feeding can destroy a planting, especially during the establishment period. Canada geese as well as snow geese graze on smooth cordgrass rhizomes and have been known to seriously damage new plantings. Garbisch et al. (1975) were able to minimize damage caused by Canada geese by placing a 1.3m wide band of wire netting on the soil surface along the seaward edge of a planting. Maximizing plant density and first year production also minimized damage since geese prefer not to feed in dense tall stands of smooth cordgrass.

Dense populations of muskrats may denude large areas of brackish-water marshes (Gosselink 1984) and nutria may also be a problem. In North Carolina, muskrats selectively removed smooth cordgrass from a brackish-water planting which included big cordgrass, saltmeadow cordgrass, and black needlerush. Trapping of muskrat and nutria or exclusion by fencing may be necessary to protect plantings in some situations.

Contaminated Sediment --

Dredged material from industrial or heavily populated areas may contain contaminants such as heavy metals, pesticides, and petroleum that may be detrimental to growth of plants. An even greater concern is the potential for plant uptake and release of contaminants into the environment. Toxic material may damage organisms that feed directly on the plant material or the toxins may be passed to other organisms through the food web (U.S. Army Corps of Engineers 1986). The possibility of toxic contaminants in dredged material should be taken into consideration in areas where contamination is likely.

CRITICAL ASPECTS OF THE PROJECT PLAN

Timing of Construction

Planning should allow for obtaining permits if necessary, and construction and final grading of planting sites well in advance of optimum planting dates for the vegetation. Several weeks are required for settling of areas that receive fill material. Permitting and construction delays are not uncommon and can often cause delays beyond acceptable planting dates. This can be costly if potted seedlings have been produced. since long holding periods may result in poor quality or even death of the plants.

The optimum planting dates for intertidal vegetation in the Southeast are between April 1 and June 15. Dates earlier than April 1 increase the likelihood of storm damage before plants have taken root and field-dug plants are more difficult to obtain. Dates later than June 15 limit the length of the growing season available for plants to become established.

Construction Considerations

Perhaps the most critical aspect of creating an intertidal marsh is grading the soil surface to the elevation that provides the hydrologic regime to which the plant species of interest are adapted. This is especially critical in areas with a small tidal amplitude. The elevation range for marsh establishment at a site along the Pamlico estuary in North Carolina was only 0.37 m (0.06 to 0.43 m msl) (Broome et al. 1982); consequently, accurate and precise grading was necessary to produce a viable marsh. Slopes should be as gentle as possible while still insuring good surface runoff at low tide. Slopes in the range of 1 to 3 percent are preferable. Elevation zones occupied by a particular plant species should be determined from observation of nearby natural marshes or from trial plantings on the site. A surveyor's level may be used to relate the elevation limits of a natural marsh to a planting site or water levels on the nearest marsh may be observed. When the water level is standing at the upper limit of growth on the natural marsh, mark the waterline at the site to be planted. Repeat this procedure when the water level is standing at the lower limit of the natural marsh. In regularly flooded saline areas, the vertical range of smooth cordgrass is from about mean sea level to mean high tide and salt meadow cordgrass occupies the zone from mean high tide to the storm tide line.

Hydrology

Mitsch and Gosselink (1986) state that "Hydrology is probably the single most important determinant for the establishment and maintenance of specific types of wetlands and wetland processes". It is obvious that attempts to create or restore tidal marsh will fail without proper attention to elevation, tidal flooding, and drainage, as has been discussed previously. Factors other than tides that influence hydrology of tidal marshes are precipitation, surface inflows and outflows, groundwater, and evapotranspiration (Mitsch and Gosselink 1986).

When restoring or creating a narrow fringe of marsh along a shoreline, the important hydrologic considerations are wave climate and planting at the correct elevation in relation to tide levels. Broader and larger marsh systems require that a drainage system of channels that simulate natural creeks be installed for good tidal exchange and drainage and to provide access to fauna. Greater use by fishes, benthos, and shorebirds were reported where tidal channels were purposely created in man-made marshes (Newling and Landin 1985).

A local, natural marsh-creek system should be surveyed to determine appropriate depth, width, and spacing of drainage channels.

Other hydrologic factors affect productivity of marshes. Precipitation, runoff from the watershed, and freshwater seepage increase growth of salt marsh vegetation and affect species composition and diversity. Functions of marshes such as nutrient cycling, organic matter accumulation, import and export of organic matter and mineral nutrients, and many other chemical and physical processes are affected by hydrologic conditions.

<u>Substrate</u>

The physical and chemical properties of the substrate or soil are important factors in tidal marsh restoration and creation. Physical properties affect bearing capacity and trafficability which determine the equipment and methods that can be used in grading, shaping, and planting. Mechanical operations and planting are easier on sandy soils, allowing use of mechanical transplanters of the type used for tobacco or vegetable plants. Soft dredged material requires innovative planting techniques such as planting from rafts at high tide or using walkways for access (Environmental Laboratory 1978). The availability of plant nutrients in tidal marshes is related to many physical, chemical, and biological processes. Just as in upland soils, the nutrients available to plants at a given location and within a marsh are quite variable. Soil differences are mitigated to some extent by the effects of tidal inundation and the chemically reduced state of saturated soils. Tidal exchange affects soil chemical and biological processes, including deposition of sediment, influx and efflux of nutrients and flushing of toxins. Seawater is quite high in Mg, Ca, K and S and apparently provides adequate amounts of these nutrients to salt and brackish water marsh vegetation.

When soils are waterlogged, air movement is restricted, resulting in anaerobic (reduced) conditions. Oxidation- reduction processes in the soil that are important to plant nutrition are affected by anaerobic conditions (Redman and Patrick 1965). Any nitrate nitrogen present in the soil is subject to denitrification and loss to the atmosphere. Organic matter decomposition is slower and less complete and nitrogen that is released by decomposition accumulates in the ammonium form. Iron and manganese compounds are reduced to more mobile forms and sulfur is present in the sulfide form. The pH values of reduced soils tend to be buffered around neutrality. Plant available soil phosphorus is also increased by anaerobic conditions. As ferric iron (Fe⁺⁺⁺) is reduced to ferrous iron (Fe⁺⁺), phosphorus compounds present as ferric phosphate are released into solution (Mitsch and Gosselink 1986).

A number of studies have shown that nitrogen is a limiting factor in growth of smooth cordgrass in natural marshes (Sullivan and Daiber 1974, Valiela and Teal 1974, Broome et al. 1975). Nitrogen may also limit growth in freshwater tidal marshes (Simpson et al. 1978). Phosphorus is abundant in many fine textured sediments such as those present in marshes along the Georgia coast and provides an ample supply for the vegetation (Pomeroy et al. 1969); however, phosphorus is in short supply in some salt marsh soils. Fertilizer experiments on smooth cordgrass growing on a sandy soil at Ocracoke Island, NC indicated that P availability became a growth limiting factor as N rates were increased. Applications of N and P fertilizers produced more growth than N alone (Broome et al. 1975).

When establishing a tidal marsh, whether on dredged material, an eroding shoreline, or on a graded upland site, the response to fertilization depends on the inherent fertility of the soil and the amount of nutrients supplied by tidal inputs or other sources such as seepage, runoff, precipitation, and nitrogen fixation. Finetextured dredged materials are often rich in nutrients and plant growth is not limited by nutrient supply (Environmental Laboratory 1978, U.S. Army Corps of Engineers 1986). Plant growth response to N and P fertilization is more likely on sandy dredged material with little silt or clay sediment being brought in by the tide and where the tidal water is low in N and P (Woodhouse et al. 1974).

Nitrogen and phosphorus are likely to be growth limiting factors along eroding shorelines. This is particularly true where shorelines have migrated to the point that the soil surface of the intertidal zone is the argillic horizon (subsoil) of an upland soil. In the Southeast, this type of soil material typically has a high P fixation capacity. It is high in hydrous oxides of iron and aluminum, exchangeable aluminum, and kaolinitic clays that are capable of sorption of large amounts of phosphorus, causing it to be unavailable or slowly available to plants (Tisdale et al. 1985). Physical properties of subsoil material make planting more difficult and may affect growth by limiting root penetration.

An experiment testing rates and sources of N and P fertilizer on transplants of smooth cordgrass along an eroding shoreline of the Neuse River in North Carolina demonstrated that adequate fertilization was necessary for successful establishment of vegetation (Broome et al. 1983c) (Fig. 2). A soil test from the site indicated no organic matter, a pH of 5.17, and the following nutrient concentrations in mg dm³: NH₄-N, 18; NO₃-N, O; P, 1.3; K, 86; Ca, 700; and Mg 291. The texture was sandy clay loam (62%sand, 13% silt, and 25% clay). Rates of N and P were tested using ammonium sulfate and concentrated superphosphate banded at the time of planting. Biomass increased with increasing rates up to 224 kg ha⁻¹N (200 lbs ac⁻¹N) and 49 kg-ha⁻¹P (100 lbs ac⁻¹P₂O₅) (Fig. 3). In one growing season, the unfertilized control plants produced an average biomass of 8 grams and 5 stems per plant. The highest rate of N and P produced an average biomass of 214 g per plant and 32 stems per plant. The slowrelease fertilizer materials Osmocote and Mag Amp were compared to the soluble sources, ammonium sulfate and concentrated superphosphate. When the two slow-release materials were used separately, they did not produce better plant growth than the soluble materials at equal rates. The Mag Amp and Osmocote applied in combination were significantly better than the soluble materials. The slow release materials would be expected to have a greater advantage on sand which has a lower capacity to retain applied nutrients. Application of Osmocote in the planting hole has become a common practice in marsh establishment and is quite effective.

Effects of the initial fertilizer treatments were also apparent in the second growing season. Nitrogen and P were retained by the soil and/or recycled by the plants. The effects of additional fertilization were determined by topdressing one block of the experiment in June. Ammonium sulfate at the rate of 112 kg ha⁻¹N (100 lbs ac⁻¹N) and concentrated superphosphate at the rate of 49 kg ha⁻¹P (100 lbs ac⁻¹P₂O₅) were spread evenly on the soil surface at low tide. When harvested in October the fertilized block had an aerial biomass of 770 g m² and 527 stems m⁻² compared to 367 g m⁻² and 260 stems m⁻² in the control block.

Plant nutrients are not deficient on all shorelines and fertilization may not be necessary for successfulmarsh establishment. No fertilizer was applied to a smooth cordgrass planting along the shoreline of Bogue Banks, a North Carolina barrier island (Broome et al. 1986). The substrate was sand; however, soil test results indicated a P concentration of 65 g dm⁻³, which is much higher than the previously discussed Neuse River shoreline. The planting developed into a 15-meter wide fringe of marsh that was effective in reducing shoreline erosion



Figure 2. An unfertilized row of smooth cordgrass (left) compared with a row fertilized with N only (center) (112 kg ha⁻¹ N) and N and P (right) (224 kg ha⁻¹ N and 25 kg ha⁻¹ P). The planting was done along the Neuse River in North Carolina on June 13 and photographed August 30.

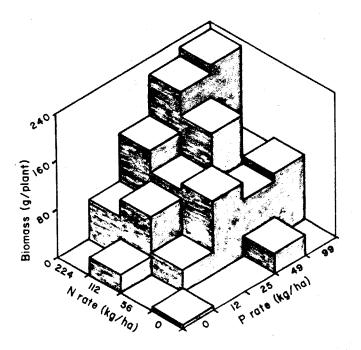


Figure 3. The effects of N and P rates on oven-dry weight of smooth cordgrass transplanted June 13 and sampled September 19.

and was comparable to a nearby natural marsh in biomass production (Fig. 4a, 4b). Possible sources of nutrients for the marsh were seepage from adjacent sandy upland soils, which included fertilized lawns and septic tank drainage fields, tidal water, and sediments deposited by tides and waves. Soil problems may be encountered when mitigation projects involve grading upland sites to elevations suitable for intertidal habitat. Cuts into the B and C horizon of soils in the southeast expose a new surface that is likely to be acid and deficient in plant One alternative is to strip and nutrients. stockpile the topsoil, grade the site and replace the topsoil to bring the surface to the correct intertidal elevation. Topsoil is higher in organic matter and has better chemical and physical properties but also may be nutrient deficient. Disadvantages are that replacing topsoil adds to the expense of site preparation, and on wooded sites roots, stumps and other debris may be returned with the topsoil, making planting more difficult. A second option is to determine the nutrient status and pH of the new surface and add fertilizers and lime if needed. Chemical deficiencies can be corrected but undesirable physical properties can make planting difficult.

A series of brackish-water marshes were established in cooperation with the phosphate mining industry in North Carolina, first with borrow pits (Fig. 5a, 5b) and then with two sites graded from pine woodland (Broome et al. 1982; 1983b; 1986). These sites provided some insight into soil fertility problems that may be encountered. Species planted were smooth cordgrass, big cordgrass, saltmeadow cordgrass and black needlerush.

Soil test results indicated low available soil P at all the sites even where topsoil was replaced (Table 3). Phosphorus levels were extremely low (1 mg dm^{-3}) at one site graded into the subsoil. Measurements of pH were generally in the range of 4.5 to 5, but these levels did not adversely affect plant growth. Fertilization with N and P was essential for establishment and growth of marsh vegetation at these sites. Broadcast application and incorporation by discing before planting was the most practical fertilization method. The best rates were 112 kg ha⁻¹N (100 lbs ac⁻¹N) from ammonium sulfate and 98 kg ha-1 P (200 lbs $ac^{-1}P_2O_5$). Aboveground biomass of the cordgrass was equivalent to nearby natural marshes after two growing seasons, while black needlerush required three growing seasons.

An unexpected occurrence at one of the sites was development of extremely acid soils (pH 2.5) over about 25 percent of the 2.5 ha area. These subsurface areas exposed by grading apparently contained sulfides that oxidized when exposed, thus reducing the pH. Yellow incrustations of jarosite on the surface were another indicator of acid sulfate soils, which are also known as cat clays (Bloomfield and Coulter 1973). Marsh plants did not survive in areas with pH values below 3.0. Liming at the rate of 26900 kg ha-1 (24,000 lbs ac⁻¹, in addition to the effects of tidal flushing and soil saturation, raised pH values above 4.0 and marsh vegetation was successfully established. The pH of acid soils tends to increase when they are flooded and become reduced (Gambrell and Patrick 1978). Problems with these kinds of soils can be avoided by keeping them saturated to prevent oxidation or by liming if oxidation occurs. A decrease in pH of soil samples upon air drying is an indicator of potential acid sulfate soils.

Soil testing should be done during the planning stages of marsh restoration or creation projects.

Revegetation

All of the site characteristics previously discussed should be taken into consideration when establishing or encouraging establishment of tidal marsh vegetation. Perhaps the two most important factors are elevation with respect to tidal regime and salinity. Elevation affects frequency and length of time of inundation, which, in turn, determines zonation of plants. Only a limited number of plant species can tolerate high salinities. Saline, regularly flooded, intertidal areas are revegetated with smooth cordgrass and saltmeadow cordgrass is planted in the occasionally flooded zone immediately above mean high water. Species most frequently planted on brackish-water sites include smooth cordgrass at the lower elevations, big cordgrass, saltmeadow cordgrass, black needlerush and saltgrass. For initial stabilization, smooth cordgrass may be planted at sites with lower salinities and at higher elevations than where it normally occurs. This is done because of availability of plants and on the assumption that plant communities adapted to the environment will eventually colonize the site.

Information and experience in freshwater wetland creation is more limited (Wolf et al. 1986) and marsh creation sites in inland waterways often revegetate naturally. There is the potential for propagation of a number of different species since species diversity is higher in freshwater marshes. Odum et al. (1984) state that freshwater tidal marshes of he Mid-Atlantic and Georgia Bight regions may contain as many as 50 to 60 plant species at a single location. Descriptions of propagation methods for a number of these species are reported by Kadlec and Wentz (1974) and the U.S. Army Engineer Waterways Experiment Station (Environmental Laboratory 1978). Garbisch




Figure 4. a) A shoreline at Pine Knoll Shores, North Carolina in May 1974, one month after transplanting smooth cordgrass.

b) Pine Knoll Shores after three growing seasons.




Figure 5. a) A borrow pit, near the Pamlico estuary in North Carolina, graded and planted with smooth cordgrass and big cordgrass in May 1980.

b) The same area, July 1, 1982.

Site			N	Mg dm ⁻³	-		Organic Matter
	pH	NH4-N	Р	K	С	Mg	. (%)
Borrow Pit						· · · ·	
topsoil	4.4	72	5	66	349	106	3.5
subsoil	4.7	24	3	55	267	177	0.1
Graded upland	4.8	3	1	58	87	189	<0.1

Table 3.Results of analyses of soil samples from two brackish-water marsh creation sites in North Carolina^a.One site was a borrow pit, the other was a pine forest upland graded to intertidal elevations.

^a Analyses were done by the North Carolina Department of Agriculture Soil Testing Laboratory using the Mehlich 3 extractant to determine P, K, Ca, and Mg and Mehlich 1 for NH_4 -N.

(pers. comm. 1987) has had success with establishment of softstem bulrush (Scirpus validus), arrow arum (Peltandra virginica) and pickerelweed (Pontederia cordata) at the lower elevations of tidal freshwater marshes; and common threesquare (Scirpus americanus) and rice cutgrass (Leersia orvzoides) at higher elevations. Methods were reported for successful establishment of peat-pot seedlings of pickerelweed along a shoreline in the uppermost freshwater region of Chesapeake Bay, Maryland (Garbisch and Coleman 1977). Tidal freshwater marshes can become established rapidly on suitable sites without planting. A dredged material site at Windmill Point, James River, Virginia became vegetated by natural colonization 6 months after construction (Lunz et al. 1978, Newling and Landin 1985).

Availability of plant propagules is often a problem in creation and restoration of tidal marshes. Ideally, seed or transplants should come from near the planting site because of the possibility of genetic variation. Adaptation of plants to local conditions often results in the formation of ecotypes, especially in populations with wide geographic range (Kadlec and Wentz 1974). There is considerable morphological and physiological variation among populations of smooth cordgrass (Seneca et al. 1975) and local populations are likely to be better adapted to their environmental conditions than are populations further north or south. Ecotypic variation is also documented for <u>Typha</u> spp. (cattails) (Kadlec and Wentz 1974). It is probably best to avoid using planting stock from other regions for most species until more is known about ecotypic variation.

Several publications are available that outline planting methods (Woodhouse et al. 1974, Garbischet al. 1975, Woodhouse 1979, Broome et al. 1981 and Lewis, R.R. 1982). Reference to these publications and personal experience were used in the summary of revegetation methods for salt and brackish-water vegetation that follows. Practical techniques of propagation and revegetation have been demonstrated for the species that are discussed and many of the planting techniques and principles described could be applied to other vegetation. Any species of plant may be transplanted to a new site at some level of effort and expense, but there are relatively few tidal wetland plant species that are routinely and economically propagated on a large scale.

Smooth Cordgrass (Spartina alterniflora) --

Revegetation with smooth cordgrass has been studied and established successfully more than any other native intertidal vegetation of the southeastern United States. It may be propagated from seeds, by digging from natural stands or produced in nurseries.

Seeding - Seed production is most abundant in recently colonized open stands or along edges such as creek banks. Seeds mature and are ready for harvest in late September in the northern part of the region. Maturity progresses from north to south and may be as late as November in Georgia, but may vary within stands and from year to year. Harvesting should be done before seeds are lost by shattering, but not before maturity (Fig. 6). Seed heads can be clipped with knives, clippers or any mechanical aids available. Store the seedheads moist in refrigeration for 3-4 weeks before threshing. This results in easier separation of seeds from stems. The threshed seeds should be stored in plastic containers filled with seawater or artificial




Figure 6. Mature smooth cordgrass seed heads.

seawater so that the seeds are submerged. This inhibits germination during storage and loss of viability that occurs if the seeds are allowed to desiccate. Even when seeds are stored properly, storage life is only about one year; consequently, annual seed harvests are necessary.

Smooth cordgrass can be established by direct seeding on sites protected from waves, but successful germination and growth is generally limited to the upper half of the intertidal zone. Before planting, a seedbed should be prepared using a rototiller, harrow, rake or other tillage implement. Sow seeds evenly at the rate of 100 viable seeds per square meter and till again to incorporate to a depth of 2 to 3 cm. When seeding is successful, complete cover is attained by the end of the first growing season.

Direct seeding is usually the most economical method of propagation, but is impractical on sites that receive even moderate wave energy. Another negative aspect of this method is that the quantity of seeds needed for large areas are often not available. If seed supply is limited, the seeds are more effectively utilized by growing potted seedlings.

Field dug plants -- Excellent transplants can be dug from recently established stands on sandy material such as dredged material disposal sites, around inlets where sand is accumulating, or along the edges of marshes. Avoid old marshes which have a dense root mat. Plants from new stands are more vigorous, have larger stems and are easier to dig and separate. Plants are dug by loosening with a shovel and separating individual stems by hand. Good plants have large stems, with small, actively growing shoots and rhizomes attached and a well developed root system. Ideal height is about 30 cm but a wide range may be used. An individual can dig 200 to 500 plants per hour depending on conditions at the site. Removal of plants from young stands on sandy soils causes minimal damage since the areas revegetate quickly from remaining rhizomes and shoots. After plants are dug, it is important to prevent drying. Roots should be kept packed in moist sand until transplanted. A nursery site may be established if a suitable sandy, unvegetated, intertidal area in available. Such an area transplanted on one-meter centers in the spring produces good transplants for the following year's planting season.

Plugs, planting units including a soil core, root mass and associated stems, are in most cases less desirable than single stem transplants. More labor is required to harvest, transport and transplant plugs but this may be the best alternative if planting stock must be obtained from old marshes growing on peat, clay or silty soils.

<u>Seedlings</u> -- A good method of producing planting stock is to grow seedlings in pots or flats either in a greenhouse or outdoors during warm weather (Fig. 7). Plastic tray pack liners with 36, 5-cm square compartments are good containers for plant production (Fig. 8). Plastic is better than peat pots because roots and rhizomes are confined in individual planting units. Roots and rhizomes grow through peat pots, creating a solid mat. Seedlings may be grown in a commercial potting mix or a mixture of equal parts sand, peat and sterilized topsoil. Treating seeds with a fungicide before planting is a good practice. One effective method is soaking the seeds in a solution of 25%household bleach for 10 to 15 minutes and rinsing with tap water. Plant 5 to 10 seed per pot or compartment and keep the potting soil wet with daily watering. Flooding is not necessary. Three to four months are required to grow seedlings in a greenhouse to the appropriate size for planting in the field. Seeding in February produces good seedlings for transplanting in April or May. Fertilize as needed with Hoagland's solution or a commercial liquid or granular fertilizer according to rates recommended on the package. Diseases may be а problem when seedlings are small, particularly during long periods of cloudy weather. Fungicide sprays such as Banrot are effective in preventing disease damage to seedlings.

It has been recommended that seedlings to be transplanted in areas with salinities above 15 ppt be pre-conditioned by growing in or applying solutions of salt water (Garbisch et al. 1975). However, results of recent experiments indicated no advantage of preconditioning with salt water. Seedlings were grown in solutions of O, 10, 20, and 30 ppt sodium chloride in a greenhouse and transplanted to a dredged material site with interstitial water of 25-30 ppt and tidal inundation with water of about 30 ppt. Survival of transplants was near 100% and there was no difference in appearance and growth of plants due to the salinity pre-treatments (Broome, unpublished data).

There are several advantages to using potgrown seedlings: (1) there is very little planting shock since an intact root system is transferred to the field and growth resumes quickly. Survival is virtually 100% on favorable sites; (2) disturbance of natural stands is avoided; (3) potgrown seedlings provide a source of plants when suitable digging sites are not available; and (4) seedlings can be held longer than dug plants if there are delays in site preparation. Disadvantages are: (1) cost (40 to 60 cents per plant); (2) advance planning is necessary to allow time to grow plants; (3) plants growing in pots or flats are bulky and inconvenient to




Figure 7. Greenhouse production of three species of cordgrass.




Figure 8. Big cordgrass seedlings approximately three months from time of seeding.

transport. Racks or shelves in a covered trailer or truck are required for hauling large numbers of plants and transportation by boat is also inconvenient; and (4) the potting media does not contain the marsh soil flora and fauna that would be present on the roots of field-dug transplants. This may delay development of a marsh as a total ecosystem.

Transplanting techniques -- Techniques of transplanting field-dug or pot-grown plants are very similar and depend on site conditions. Mechanization is feasible on large accessible sites with soil material that will support equipment and is relatively free of stumps, roots or other debris. A farm tractor with a transplanter used for tobacco or vegetable plants is quite efficient, particularly on sandy soils (Fig. 9). Some machines may require modification of the row openers to work on certain soil materials. Models are available that accommodate potted seedlings as well as fielddug plants and fertilizer distributors may also be attached. Mechanical planters produce a more uniform planting and are much faster and more economical than hand planting.

Hand planting, however, is the method most often used for intertidal vegetation. A hole is opened with a spade or dibble to a depth of about 15 cm, the plant is inserted by a second worker, and the soil firmed around the plant (Fig. 10). As with machine planting, a better job can be done at low tide when there is no water on the surface. Portable power augers are useful for opening holes on compact soils (Garbisch et al. 1975). If slow-release fertilizer is being used, it should be placed in the hole before the plant is inserted. Adequate planting depth and firming the soil around the plant are important to prevent plants from floating out or being dislodged by wave action.

Spacing of transplants is an important consideration because it affects numbers of plants required, probability of success on exposed sites and how rapidly cover is achieved. The number of plants, cost of plants and labor requirements increase as density is increased. For example, to plant one hectare on 1 m spacing, 10,000 plants are required (4,047 plants per acre), while planting on 0.5 m spacing requires 40,000 plants per hectare (16,196 plants per acre). On exposed sites such as eroding shorelines, closer spacing increases the chance of successful establishment. Spacing of 45 to 60 cm (1.5 to 2 ft) has been found to be adequate. On favorable, protected sites, a 1-meter spacing is adequate to provide complete cover of smooth cordgrass approximately one year after transplanting. On large protected sites where rapid cover is not critical, even wider spacing may be acceptable to reduce planting costs. Seeds produced by the transplants, in addition to spread by rhizomes,

are often an important factor in producing a complete cover when plants are widely spaced.

Optimum planting dates for smooth cordgrass are from April 1 to June 15, however, earlier or later planting dates may be necessary due to extenuating circumstances. Earlier planting increases the chances of storm damage and field dug plants are more difficult to obtain. Later dates shorten the growing season available for initial establishment and spread of plants, making them more susceptible to winter erosion on exposed sites.

The benefits of fertilization vary from site to site depending on the availability of nutrients in the soil. Analysis of a soil sample by the state agricultural soil testing lab is useful in determining the need for phosphorus fertilization and the pH, but soil tests are generally not effective in predicting the need for nitrogen. Transplants will benefit from fertilization during the first growing season on most sites, which is important on sites that are subject to erosion. The method of fertilization that has become most widely used (and is very effective) is placement of the slow release fertilizer Osmocote in the planting hole at the rate of about 1 oz (30 g) of material per plant. The 14-14-14 analysis with a 3-month release time is most often used, although several other analyses are available. If conventional soluble fertilizer materials are used, do not place them in direct contact with the plant root because of the salt effect. Open a hole about 5 cm from the plant for the fertilizer. Conventional fertilizer is much cheaper, but the nitrogen is available over a shorter period of time. With proper management and repeat applications conventional fertilizers can be as effective as slow release materials. Suggested amounts of fertilizer are listed in Table 4.

An alternative to fertilizing individual plants is broadcasting fertilizer before planting and incorporating it into the soil by discing. Apply 112 kg ha⁻¹ (100 lbs ac⁻¹) N in the ammonium form (ammonium sulfate or urea) and 50 to 100 kg ha ^{1}P (100 to 200 lbs ac $^{1}P_{2}O_{5}$) as concentrated superphosphate (45% P_2O_5). The nitrate form of N is subject to denitrification and loss under flooded conditions and it is likely that plants adapted to flooded soils are better adapted to utilizing the ammonium form of N. Additional fertilization later in the growing season or in subsequent growing seasons may be needed until the stand is established and recycling of nutrients within the marsh system is adequate. The need for additional fertilization can be determined by general appearance, color and growth of the plants. Apply the fertilizer by broadcasting evenly to the soil surface at low tide at the rate of 112 kg ha⁻¹ (100 lbs ac⁻¹)N and 49 kg ha⁻¹P (100 lbs ac⁻¹ P_2O_5). If additional




Figure 9. Planting smooth cordgrass on a dredged material disposal area with a small tractor and mechanical transplanter.



Figure 10. Hand planting field-dug smooth cordgrass transplants.

Analysis Fertilizer Material	N	P_2O_5	K ₂ O	amount per plant (g)
• OSMOCOTE (7-9 month release)	18	6	12	15-30
^a OSMOCOTE (3 month release)	14	14	14	15-30
^a Mag Amp ⁺	7	40	6	15
^a OSMOCOTE	14	14	14	15
^b ammonium sulfate+	21	0	0	15
^b concentrated superphosphate	0	46	0	10
^b mixed fertilizers	10	10	10	25-50

Table 4.Suggested rates of fertilizer to apply in the planting hole (slow release fertilizers) or in a hole
several inches from the plant (soluble fertilizer materials).

^a Slow-release materials

^b Soluble materials

applications are needed only the N may be necessary since P is adsorbed and retained by the soil.

Salt meadow cordgrass (S. patens) --

Field-dug transplants or potted seedlings are suitable for transplanting. Vigorous plants should be dug from relatively young, open stands and held in moist sand until planted. The Soil Conservation Service has also successfully produced saltmeadow cordgrass transplants in upland field nurseries. The Cape May, New Jersey plant materials center now has trials in progress to select and release a superior cultivar.

Direct seeding is usually not a viable alternative for saltmeadow cordgrass; however, seedlings can be produced in pots or flats. Collect seeds when mature in late September, thresh and store dry in a refrigerator or cold room. Grow the seedlings in flats using the same methods as described for smooth cordgrass. Seeds tend to take longer to germinate than smooth cordgrass.

Use the same transplanting techniques as described for smooth cordgrass except for fertilization. Placing Osmocote in the planting hole is certainly effective but is not necessary because of the location of saltmeadow cordgrass above mean high water. Conventional sources of N and P can be broadcast on the soil surface at the same rates as described for smooth cordgrass. This can be done immediately before or after transplanting, or preferably, several weeks after planting when a root system has developed to utilize the nutrients more efficiently. Saltmeadow cordgrass responds vigorously to N fertilization and may benefit from several applications during a growing season.

Big Cordgrass (S. cynosuroides) --

Production of potted seedlings is the best method of propagating big cordgrass. Field-dug plants are difficult to obtain and survival of transplants is poor unless a site can be found with young seedlings 20 to 30 cm in height. These make good transplants but are rarely available. Seed should be collected when mature in mid to late September. Big Cordgrass seeds mature 2-3 weeks earlier than smooth cordgrass. Store the seed refrigerated in estuarine water or artificial seawater diluted to 10 ppt. Grow seedlings using the methods described for smooth cordgrass. Big cordgrass seedlings germinate quickly, grow rapidly and are quite vigorous.

Use the planting techniques described for smooth cordgrass. One exception is spacing if a quick cover is needed. The rhizomes of big cordgrass are shorter, resulting in slower spread and a bunchy growth habit. A spacing of 60 cm is the maximum that should be used to insure complete cover in the second growing season.

Black Needlerush (Juncus roemerianus) --

Survival of field-dug transplants is usually unsatisfactory. If this method is used, include at least one growing rhizome tip in the planting unit. Pot-grown seedlings are, however, an excellent method of propagating black needlerush. Collect clusters of seeds when mature in mid to late June and store refrigerated in paper bags. The seeds are very small and the seedlings grow slowly. Sow the seeds in November on the surface of potting soil in a flat in a greenhouse. Cover with a thin layer of potting soil. When seedlings are 3-5 cm in height, transfer individual seedlings to tray pack type flats. Fertilize and care for the seedlings as described for smooth cordgrass. They should be ready for transplanting in May or June.

Follow planting techniques as described for smooth cordgrass. Use a maximum of 60 cm spacing since black needlerush grows and spreads slowly. It responds to fertilization on soils that are very low in N and P, but its nutrient requirements for optimum growth are apparently lower than the <u>Spartina</u> species.

Saltgrass (Distichlis spicata) --

Saltgrass may be established by transplants, rhizomes, seeds and plugs (Environmental Laboratory 1978). Optimum transplanting dates are January through March. Seeds are harvested in the fall when mature and should be stored refrigerated because of a low-temperatureafter-ripening requirement (Amen et al. 1970). Seedlings may be grown in pots or flats as described for smooth cordgrass.

Reintroduction of Fauna

It is logical to predict that, if tidal marsh habitat is created with a physical environment, hydrology and vegetation similar to natural marshes in the area, fauna that utilize such habitat will colonize the new marsh. The time required to accomplish this is unknown and undoubtedly would vary with marsh type and species of fauna. Tidal flooding is one transport mechanism which expedites and facilitates introduction of fauna to a new marsh. The roots and attached soil of field-dug transplants are a source of microbes, meio- and macrofauna. Birds, reptiles, amphibians, and mammals can migrate to the new habitat.

One can always successfully argue that there are differences between a marsh that is hundreds of years old and a recently created marsh. One obvious difference is organic matter in the soil, which may be high in nearby natural marshes and near zero in the created marsh. This difference may or may not affect the value and function of the created marsh.

One criticism of marsh creation and mitigation is that very little is known about whether created marshes function like natural marshes (Race and Christie 1982). In their review, Race and Christie found limited data comparing fauna of created and natural marshes. Cammen (1976a, 1976b) found greater macroinvertebrate biomass in natural marshes than three-year old planted marshes and there were differences in species composition. Those planted marshes were sampled after 15 years and results showed that numbers and species of infauna were similar to natural marshes. Reimold et al. (1978) recorded increases over time in numbers of crab burrows in a planted marsh in Georgia. Microbial biomass at the same site was 2 to 6 times lower than at natural areas two years after planting.

A study in Texas comparing abundance of macrofauna in transplanted marshes 2-6 years old with natural marshes, found consistently lower densities of brown shrimp, grass shrimp, pinfish, and gobies in the planted marshes. Juvenile blue crab densities were the same in both marsh types (Minello et al. 1986).

Abundance and species composition of fish and mobile invertebrates are being compared in planted and natural marshes in North Carolina as part of current research by the National Marine Fisheries Service. Sampling during the first year after planting <u>S. alterniflora</u> on dredged material indicated that species composition was different and the organisms were less abundant than in natural marshes. Similar results were found in a three-year-old <u>S.</u> alterniflora marsh created by grading an upland to intertidal elevations and transplanting. However, no difference was found in abundance or species composition of fish and mobile invertebrates utilizing a twelve-year-old planted marsh when compared to nearby natural marshes (Thayer, National Marine Fisheries Service, pers. comm.).

Newling and Landin (1985) reported results of long-term monitoring of seven Corps of Engineers marsh creation sites. The created marshes were found to be equal to nearby natural marshes in faunal species diversity and abundance, including aquatic organisms.

The structure of a man-made marsh-creek system was compared to three natural creeks in the Pamlico estuarine system in North Carolina by determining temporal changes in species composition of finfish and benthic invertebrate communities (West and Rulifson 1987). The man-made system was 2 to 4 years old over the study period. Finfish communities and benthic invertebrate communities (species composition and seasonal changes in species abundance) were also similar in the man-made and control creeks. To provide some measure of marsh function, growth and survival of spot (<u>Leiostomus xanthurus</u>) held in cages in each system was measured. Increase in weight of the caged spot in the man-made marsh system equalled or exceeded that of the control creeks.

More research is needed on the rate at which the faunal component colonizes created marshes and the need for introduction of certain fauna.

Buffers and Protective Structures

Wave protection structures are

beneficial where wave energy is a limiting factor in establishment and long-term stability of vegetation. Temporary protection during the establishment period, when the planting is most vulnerable to wave energy, is critical to success in many cases. Wave protection has been successfully accomplished with earthen dikes, sandbags, tire breakwaters, erosion-control mats, and plant rolls (Webb 1982; Allen et al. 1986; U.S. Army Corps of Engineers 1986).

A sandbag dike was effective in protecting a 4-ha marsh planting site at Bolivar Peninsula, Texas, but it was recommended that more cost effective alternatives be considered (Allen et al. 1978). A sand dike around the perimeter of an 8-ha freshwater marsh site at Windmill Point, Virginia provided protection for development of a freshwater tidal marsh (Environmental Laboratory 1978).

Floating or fixed tire breakwaters have been found to provide protection for vegetation. In Mobile Bay, Alabama, Smooth cordgrass sprigs behind a floating tire breakwater had a 56% survival rate, those behind a fixed breakwater a 24% survival rate, and those with no protection, a 4.0% survival rate (Allen and Webb 1982). A horizontal mat of floating tires with foam flotation was ineffective in protecting a shoreline planting of smooth cordgrass along the Neuse River in North Carolina (Broome, unpublished data). The draft, or emersed depth, of the horizontal mat was too shallow to be effective during high storm tides when most erosion occurred, while the water was too shallow for tires in the vertical position under normal conditions. The effectiveness of a floating tire breakwater is determined by its length, width and draft. The draft should be greater than half the height of significant waves (Ross 1977). A major disadvantage of using tires is that they are aesthetically undesirable and provision must be made for removal when they have served their purpose. Properly designed floating breakwaters can be towed to another site for re-use.

One effective method of protecting shoreline plantings is construction of a wooden breakwater parallel to the shore. Distance from the shore and height of the breakwater depend on water depth.

Other types of plant protection include various types of matting anchored to the soil surface and burlap plant rolls (Allen et al. 1984). Plant rolls, burlap bundles and plants sprigged through Paratex mat were found to be promising methods of erosion control by holding plants in place on dredged material in Mobile Bay, Alabama. However, a replicated experiment on three dredged material islands in North Carolina showed no benefit to using plant rolls as compared to conventionally transplanted smooth cordgrass (personal observation).

Other hazards that might require protective action include human foot and vehicular traffic, grazing animals and blowing sand. Signs and fences can be used to discourage human use and fencing or trapping and removal can be used to exclude some animals. Sand fencing and transplanting dune vegetation are effective in intercepting blowing sand.

Long-Term Management

The goal of marsh creation is to establish a wetland that is like the natural system it is designed to emulate; or, one that will become like that system through succession of the flora and fauna. Ideally such a system should be self sustaining and maintenance free. However, maintenance is often necessary to insure success, particularly in the first few years after transplanting. One of the first maintenance requirements on shorelines exposed to wave action is replacement of plants that may be washed out. Wrack or litter along drift lines should be removed if there is danger of smothering plants. Additional fertilization may be necessary on infertile sites even during the second or third growing season. Response to fertilization and rate required can be determined on a small scale on test plots before fertilizing an entire planting.

Invasion by undesirable plant species may be a problem on fresh and brackish water sites. One of the most ubiquitous weeds is common reed (<u>Phragmites australis</u>) (Daiber 1986). It is an aggressive plant found throughout the world in freshwater marshes and it is able to withstand moderate to high salinities. Common reed can quickly invade spoil or other areas where vegetation has been disrupted by mechanical or other means. Its ability to out compete and eliminate other vegetation and its low wildlife value has made it undesirable and unpopular.

One means of discouraging invasion of unwanted vegetation on marsh creation sites is to insure rapid cover of the transplanted vegetation by close spacing and other good management practices. Other control methods are cutting, draining, saltwater flushing and herbicides. Work by the Delaware Department of Natural Resources has demonstrated that the herbicides Rodeo and Roundup (glyphosphate) are effective in controlling common reed. Because of lack of specificity and the potential of environmental damage, herbicides should be used in a tidal marsh only if no other alternatives are available (Daiber 1986).

Monitoring created or restored marshes can range from periodic visual observations to detailed scientific measurements of structure and function of the system and comparison with similar natural systems. Monitoring is desirable to measure success of a project and to determine additional needs or inputs such as replanting, fertilization control of undesirable plants, removal of debris, control of wildlife pests, and human traffic. Choosing appropriate methods for monitoring depend on the characteristics of the site, type of vegetation, the objectives to be accomplished and time and resources available. The degree of success reported for a project is likely to affect permitting decisions on other similar projects.

ಿ ಬಡಕ ಸನ

A photographic record is an effective, lowcost method of monitoring a planting site. Permanent stations should be marked at the site for photographs at each visit to record growth and development of the vegetation. Aerial photography is generally more difficult and expensive to obtain, but is quite useful. Remote sensing methods have also been used to estimate biomass of wetland vegetation by correlation with spectral radiance (Daiber 1986). Photographs provide a perspective of the scope and nature of a project with which to supplement numerical data. Videotape might also provide a planted site.

Growth measurements of vegetation are important in recording development. Zonation of vegetation in tidal marshes due to elevation with respect to tidal inundation adds to sampling problems. For example, with smooth cordgrass planted along shorelines, there are often three zones with different height and biomass. The seaward edge typically has poor growth, then a zone of good growth in the middle of the planting and a zone of poor growth at higher elevations. The pattern of growth may be reversed at other locations but there is usually some type of zonation. Because of the effects of zonation, stratified random sampling is often more appropriate than random sampling over an entire vegetation type. The stratified method involves sampling within each elevation zone that can be delineated visually. In the case of the shoreline described above one might choose to sample only the zone of maximum growth or all three zones depending on the objectives. Before deciding on any sampling scheme, consult a statistician.

The first measurement might be an estimate of survival rate four to six weeks after transplanting. This provides a measure of initial planting success, including quality of the planting material, planting methods, and the effects of wave action. It also determines the need for replanting. On large areas selected lengths of rows may be randomly chosen and counted to estimate survival.

Growth measurements at the end of the growing season are often used as a measure of Useful parameters include height, success. number of stems, cover, basal area, aboveground biomass (clipped plots), and digging and coring to measure belowground biomass. At the end of the first growing season, individual hills may still be identifiable and sampled as such. When cover is evenly distributed quadrat sampling should be used. Quadrats 0.25, 0.50 or 1.0 m² are often used depending on the homogeneity of the vegetation. Destructive sampling (clipping and weighing) probably provides the most accurate measure of growth. For <u>Spartina</u> species, clipping samples at the end of the growing season apparently has very little effect on subsequent growth; however, it should be minimized on exposed areas subject to erosion. Sampling belowground biomass can be very damaging to stands on exposed sites. Clipping does affect growth of black needlerush. Plots clipped in autumn often remain bare or are invaded by saltgrass during the next growing season.

The following measurements of plant growth were adopted by Woodhouse et al. (1974) to characterize success of plantings of <u>Spartina</u>:

- Aerial dry weight For first year growth, 1. individual hills were randomly selected, plants were clipped at the sediment surface, dried in a forced air oven at 70°C and weighed to the nearest gram. At the end of the second growing season and thereafter, samples consisted of quadrats 0.25 m² in size. Only the live material (current year's growth) was retained. If other plants (invaders) are present in the samples, they should be separated by species, identified, dried and weighed. This provides a measure plant succession over time. Peak of standing crop biomass is an underestimate of net annual primary productivity (NAPP) because it does not account for mortality, decomposition, or growth occurring after the peak. Several more time consuming methods have been utilized to more accurately estimate NAPP (Shew et al. 1981).
- 2. Belowground dry weight For first year transplants, roots and rhizomes attached to the clipped plants were simply dug from the soil and washed on a 2 mm screen. The plant

material remaining on the screen was ovendried and weighed. After complete cover was achieved, belowground material was sampled by taking cores from the clipped quadrats. Cores were taken to a depth of 30 cm with a stainless steel coring tube, which had an inside diameter of 8.5 cm. Cores were separated into 0-10 and 10-30 cm lengths, washed on a 2 mm sieve, the plant material was oven-dried and weighed. Some researchers attempt to separate live and dead material.

- 3. Number of stems The number of stems in a clipped sample was counted.
- 4. Number of flowering stems The number of flowers or seed heads in each sample was recorded.
- 5. Height The height was measured either before or after clipping. First year transplants were measured from the base of the plant to the highest point. The five tallest stem heights were measured in quadrat samples.
- 6. Basal area The area occupied by stems at ground level was determined by holding the clipped stems tightly bunched and measuring their cross sectional diameter. Cross sectional area was calculated and reported per hill or per unit area.

Other useful measurements include percent cover, percent cover by species, number of colonizers, and qualitative observations such as vigor and color (U.S. Army Corps of Engineers 1986).

The number of samples required to adequately represent a given area or vegetation type varies. A general rule-of-thumb is a minimum of 15 samples. Interpreting the results requires sampling a nearby reference marsh with similar vegetation or relying on reported literature values for comparison.

The length of time to sample varies with type of vegetation and location. A three to five year time frame is reasonable to determine if growth of vegetation on a planted site is comparable to similar natural marshes. A ten-year study of a planted smooth cordgrass marsh in North Carolina showed that the aerial standing crop was greater than an adjacent natural marsh by the end of the second growing season and was equal to the natural marsh throughout the remainder of the study period. Four growing seasons were required for belowground standing crop to equal the natural marsh (Broome et al. 1986).

The broader question of whether created or restored marshes have equal value and perform the same functions as natural marshes is more difficult to evaluate. In addition to primary production, development of faunal communities and chemical and physical characteristics of the soil and nutrient cycling must be evaluated. A long-term monitoring effort has been conducted by the U.S. Army Corps of Engineers on corpsbuilt wetlands (Landin 1984, U.S. Army Corps of Engineers 1986).

RESEARCH NEEDS

Information and research needs related to creation and restoration of tidal wetlands in the southeastern United States can be divided into the following general categories: (1) site selection, design and preparation; (2) plant propagation techniques and cultural practices; and (3) documentation of development of biological communities and functional processes in created systems. This includes determining the time required for development to occur, the successional patterns, and comparison of communities and processes with similar natural systems.

Site Selection. Design. and Preparation

A primary need in site selection is improved methods of predicting the probability of success of plantings exposed to wave energy. A better understanding is needed of how the effects of fetch on planting success are modified by depth of offshore water, tidal range, and physical properties and erodibility of the sediments. Cost effective methods for protecting plantings from wave energy need further study. These include structures such as breakwaters (floating or fixed) and design of dredged material disposal sites. Habitat displacement is an important issue to consider. Marsh creation results in the loss of upland habitat when grading is done to produce intertidal elevations. Bottom or mud-flat habitat is lost when fill is used to create marsh.

<u>Plant Propagation Techniques and Cultural</u> <u>Practices</u>

Methods for propagation and planting of smooth cordgrass, saltmeadow cordgrass, big

cordgrass and black needlerush are well documented. These methods can be found in published reports and have been applied over a wide geographic area and range of conditions. There is less published material and apparently less information and experience in creating tidal freshwater marshes.

Topics that warrant further investigation are listed below:

- 1. Plant propagation techniques and planting methods should be improved to reduce costs.
- 2. A better understanding of the physical environment required for optimum growth of big cordgrass and black needlerush is needed. The elevation in relation to tidal inundation, soil conditions, and nutrient requirements are not well understood.
- 3. More work on source and rate of nitrogen fertilization is needed over a variety of locations and soil types. The effectiveness of urea when applied at planting and as a topdressing needs to be tested. Sulfur-coated urea might be a lower cost alternative to Osmocote as a source of slow-release N for a starter fertilizer.
- 4. The role of mycorrhizae in mineral nutrition and growth of marsh vegetation should be investigated. The growth of greenhouse-grown seedlings may be affected by the absence of mycorrhizae when transplanted on soils created by grading upland sites.
- 5. The necessity of pre-conditioning pot-grown smooth cordgrass with salt water before transplanting to field conditions where salinities are 20-30% should be tested further. This is a recommendation found in the literature; however, preliminary tests in North Carolina, both in the field and greenhouse have shown that seedlings grown without salt treatment survived well when transferred to a high-salinity environment.
- 6. Restrictive layers in dredged material, such as old marsh surfaces or clay layers, often cause salinities of planting sites or parts of planting sites to exceed the tolerance of marsh vegetation. This occurs when drainage is restricted and evaporation concentrates salts. Means of recognizing and correcting this problem should be investigated.
- 7. Methods and the necessity for planting freshwater tidal vegetation should be further investigated. Freshwater tidal marsh constitutes only 11% of the total tidal marsh in the region; consequently, less

experience has been gained with this type of vegetation. Lunz et al. (1978) concluded from results at the Windmill Point, Virginia site that tidal freshwater marshes establish rapidly on suitable sites without planting. Is this generally the case, or do certain sites need to be planted to prevent invasion by undesirable species or erosion? The best plants from the standpoint of ease of propagation, planting and desirability, should be determined.

Documentation of Marsh Development

The feasibility of creating tidal marshes has been adequately demonstrated although techniques continue to be refined and improved. Despite this feasibility, the question of how these marshes compare structurally and functionally to similar natural systems has not been answered to the satisfaction of many scientists and policy makers. Many authorities take the position that new or restored wetlands ought to meet a functional test (Larson 1987) since wetlands are not only plant communities, but ecosystems that provide specific functions. Evaluating functions of created tidal wetlands is difficult in light of the controversy that still exists over the contribution of natural marshes to estuarine processes (Nixon 1980). Variability among natural marshes of the same type and between different types of marshes also makes comparisons difficult. For example, a smooth cordgrass stand established on sand in an area where natural marshes are relatively young will likely be comparable to the natural marsh for most measurements in a few years. In contrast, in areas where natural marshes are old and have accumulated peat several meters thick, a marsh created by grading an upland mineral soil or a borrow pit will lack such peat and differ from the natural marshes. Soil organic matter concentrations, soil physical and chemical and hydraulic properties, conductivity will remain measurably different for many vears.

If differences between created and natural marshes are observed or measured, the question remains, are these differences important? Comparative data is important in assessing the impact of replacing natural marshes with created marshes, but decisions on permitting mitigation projects will ultimately require value judgments.

Comparative studies of created and natural marshes are needed to provide data to be used as a basis for making mitigation decisions. Perhaps of even greater importance, such studies can provide insights into the broader role of both natural and created tidal marshes in estuarine ecosystems. Created marsh systems can be used for studies beginning at time zero and following over time the development of primary production, successional changes, changes in the flora and fauna, and changes in soil chemical and physical properties. Comparisons can be made with bare unplanted areas as well as with natural marshes.

Some research topics that would provide interesting comparative data and valuable basic information are listed below:

- 1. Evaluating plant productivity and succession over significant time periods (5-10 years) for different marsh types and locations.
- 2. Determination of nutrient flux, accretion of sediments, accumulation of mineral

Adamus, P.R., E.J. Clairain, Jr., R.D. Smith, and R.E.
Young. 1987. Wetland Evaluation Technique (WET); Vol. II Methodology. Operational Draft Technical Report Y-87. U.S. Army Engineer

Waterways Expt. Sta., Vicksburg, Mississippi.

- Allen, H.H., E.J. Clairain, Jr., R.J. Diaz, A.W. Ford, L.J. Hunt, and B.R. Wells. 1978. Habitat Development Field Investigations, Bolivar peninsula. Marsh and Upland Habitat Development Site, Galveston Bay, Texas. Summary report. U.S. Army Engineer Waterways Expt. Sta. Tech. Rep. D-78-15.
- Allen, H.H. and J.W. Webb, Jr. 1982. Influence of breakwaters on artificial salt marsh establishment on dredged material, p. 18-35. In F.J. Webb (Ed.), Proc. of the Ninth Annual Conf. on Wetland Restoration and Creation, Hillsborough Community College, Tampa, Florida.
- Allen, H.H., J.W. Webb, and S.O. Shirley. 1984. Wetlands development in moderate wave-energy climates, p. 943-955. Proc. Conf. Dredging '84, Waterway, Port, Coastal and Ocean Division ASCE/Nov. 14-16, 1984. Clearwater Beach, Florida.
- Allen, H.H., S.O. Shirley, and J.W. Webb. 1986. Vegetative stabilization of dredged material in moderate to high wave-energy environments for created wetlands, p. 19-35. In F.J. Webb (Ed.), Proc. of the Thirteenth Annual Conference on Wetland Restoration and Creation, Hillsborough Community College, Tampa, Florida.
- Amen, R.D., G.E. Carter, and R.J. Kelly. 1970. The nature of seed dormancy and germination in the salt marsh grass <u>Distichlis spicata</u>. <u>New Phytol.</u> 69:1005-1013.
- Armentano, T.V. 1980. Drainage of organic soils as a factor in the world carbon cycle. <u>BioScience</u> 30:825-830.
- Bloomfield, C. and J.K. Coulter. 1973. Genesis and management of acid sulfate soils, p. 265-336. In N.C.

nutrients and organic carbon, nutrient cycling, and soil development.

- 3. Study of the abundance and production of benthic micro- meio- and macrofauna.
- 4. Evaluation of the hydraulic conductivity of marsh soils and the exchange of interstitial water with estuarine water.
- 5. Evaluation of habitat value, particularly for fishes.
- 6. Develop methods for practically and economically evaluating the success of marsh creation and restoration projects by identifying key indicator species and processes to be measured.

LITERATURE CITED

Brady (Ed.), Advances in Agronomy, Vol 25. Academic Press, New York.

- Broome, S.W., W.W. Woodhouse, Jr., and E.D. Seneca. 1975. The relationship of Mineral Nutrients to growth of <u>Spartina alterniflora</u> in North Carolina.
 I. Nutrient status of plants and soils in natural stands. <u>Soil Sci. Soc. Am. Proc.</u> 39(2):295-301.
- Broome, S.W., E.D. Seneca, and W.W. Woodhouse, Jr. 1982. Establishing brackish marshes on graded upland sites in North Carolina. <u>Wetlands</u> 2:152-178.
- Broome, S.W., E.D. Seneca, and W.W. Woodhouse, Jr. 1981. Planting Marsh Grasses for Erosion Control. UNC Sea Grant College Publication UNC-SG-81-09.
- Broome, S.W., E.D. Seneca, and W.W. Woodhouse, Jr. 1983a. Creating brackish water marshes for possible mitigation of wetland disturbance, p. 350-369. In J. Hernandez (Ed.), Proceedings: First Annual Carolina Environmental Affairs Conference of the Univ. of North Carolina. Institute for Environmental Studies, Chapel Hill, North Carolina.
- Broome, S.W., E.D. Seneca, and W.W. Woodhouse, Jr. 1983b. Creation of brackish water marsh habitat, p. 319-338. In D.J. Robertson (Ed.), Reclamation and the Phosphate Industry. Florida Institute of Phosphate Research, Clearwater Beach, Florida.
- Broome, S.W., E.D. Seneca, and W.W. Woodhouse, Jr. 1983c. The effects of source, rate and placement of N and P fertilizers on growth of <u>Spartine</u> <u>alterniflora</u> transplants in North Carolina. <u>Estuaries</u> 6:212-226.
- Broome, S.W., E.D. Seneca, and W.W. Woodhouse, Jr. 1986. Long-term growth and development of transplants of the salt-marsh grass <u>Spartina</u> <u>alterniflora</u>. <u>Estuaries</u> 9:63-74.

Broome, S.W., C.B. Craft, and E.D. Seneca. 1988.

Creation and development of brackish-water marsh habitat, p.197-205. In J. Zelazny and J.S. Feiersbend (Eds.), Proceedings of a conference: Increasing ourwetland resources. Nat. Wildl. Fed., Washington, D.C.

- Cammen, L.M. 1976a. Abundance and production of macroinvertebrates from natural and artificially established salt marshes in North Carolina. <u>Am.</u> <u>Midl. Nat.</u> 96:487-93.
- Cammen, L.M. 1976b. Macroinvertebrate colonization of <u>Spartina</u> marshes artificially established on dredge spoil. <u>Estuarine Coastal Mar. Sci.</u> 4:357-72.
- Chung, H.C. 1982. Low marshes, China, p. 131-145. In R.R. Lewis (Ed.), Creation and Restoration of Coastal Plant Communities. CRC Press, Inc., Boca Raton, Florida.
- Chung, H.C. and Zhuo Rongzong. 1985. Twenty-two years of <u>Spartina anglica</u> Hubbard in China. Journal of Nanjing University. Research Advances in <u>Spartina</u> p. 31-35.
- Clairain, E.J., Jr., R.A. Cole, R.J. Diaz, A.W. Ford, R.T. Huffman, L.J. Hunt, and B.R. Wells. 1978. Habitat Development Field Investigations, Miller Sands Marsh and Upland Habitat Development Site, Columbia River, Oregon. Summary report. U.S. Army Engineer Waterways Experiment Sta. Tech. Rep. D-77-38.
- Cowardin, C.M., V. Carter, F.C. Golet, and E.T. LaRoe. 1979. Classification of Wetlands and Deepwater Habitats of the United States. U.S. Fish and Wildl. Serv. FWS/OBS-79/31.
- Daiber, F.C. 1986. Conservation of Tidal Marshes. Van Nostrand Reinhold Co., New York.
- Dodd, J.D. and J.W. Webb. 1975. Establishment of Vegetation for Shoreline Stabilization in Galveston Bay. U.S. Army Corps of Engineers, Misc. Paper 75-6.
- Environmental Laboratory. 1978. Wetland Habitat Development with Dredged Material: Engineering and Plant Propagation. Technical Report DS-78-16, U.S. Army Waterways Experiment Station, Vicksburg, Mississippi.
- Gambrell, R.P. and W.H. Patrick, Jr. 1978. Chemical and biological properties of anaerobic soils and sediments, p. 375-423. In D.D. Hook and R.M.M. Crawford (Eds.), Plant Life in Anaerobic Environments. Ann Arbor Sci. Pub. Inc., Ann Arbor, Michigan.
- Garbisch, E.W., Jr., P.B. Woller, and R.J. McCallum. 1975. Salt Marsh Establishment and Development. U.S. Army Corps of Engineers, Technical memorandum 52.
- Garbisch, E.W., Jr. and L. B. Coleman. 1977. Tidalfreshwater marsh establishment in Upper Chesapeake Bay: <u>Pontederia cordata</u> and <u>Peltandra</u> <u>Virginica</u>, p. 285-298. In E.R. Good, D.F. Whigham, and R.L. Simpson, Freshwater Wetlands: Ecological Processes and Management Potential. Academic Press, New York.

- Gosselink, J.D. 1984. The Ecology of Delta Marshes of Coastal Louisiana: A Community Profile. U.S. Fish Wildl. Serv. FWS/DBS-84/09.
- Greeson, P.E., J.R. Clark, and J.E. Clark. 1979. Wetland Functions and Values: The State of Our Understanding. American Water Resources Assoc., Minneapolis, Minnesota.
- Hardaway, C.S., G.R. Thomas, A.W. Zacherle, and B.K. Fowler. 1984. Vegetative Erosion Control Project: Final Report. Virginia Institute of Marine Science, Gloucester Point, Virginia.
- Kadlec, J.A. and W.A. Wentz. 1974. State-of-the-art Survey and Evaluation of Marsh Plant Establishment Techniques: Induced and Natural. Vol. I: Report of Research. U.S. Army Engineer Waterways Expt. Sta. Tech. Rep. D-74-9.
- Knutson, P.L. 1976. Development of Intertidal Marshlands upon Dredged Material in San Francisco Bay, p. 103-118. In Proc. of Seventh World Dredging Conference, San Francisco, California.
- Knutson, P.L., J.C. Ford, and M.R. Inskeep. 1981. National survey of planted salt marshes (vegetative stabilization and wave stress). <u>Wetlands</u> 1:129-157.
- Knutson, P.L., R.A. Brochu, W.N. Seelig, and M. Inskeep. 1982. Wave damping in <u>Spartina</u> <u>alterniflora</u> marshes. <u>Wetlands</u> 2:87-104.
- Knutson, P.L. and M.R. Innskeep. 1982. Shore Erosion Control with Salt Marsh Vegetation. U.S. Army Coastal Engineering Research Center, Technical Aid 8203.
- Krucynski, W.L., R.T. Huffman, and M.K. Vincent. 1978. Habitat Development Field Investigations, Apalachicola Bay Marsh Development Site, Apalachicola Bay, Florida. Summary Report. U.S. Army Corps of Engineers, Technical Report. D-78-32.
- Kundell, J.E. and S.W. Woolf. 1986. Georgia Wetlands: Trends and Policy Options. University of GA. Carl Vinson Institute of Government, Athens, Georgia.
- Landin, M.C. 1984. Habitat development using dredged material, p. 907-917. In R.W. Montgomery and J.W. Leach (Eds.), Dredging and Dredged Material Disposal Vol. 2. American Society of Civil Engineers, New York.
- Landin, M.C. and C.J. Newling. 1987. Habitat Development Case Studies: Windmill Point Wetland Habitat Development Field Site, James River, Virginia, p. 76-84. In M.C. Landin (Ed.), Beneficial Uses of Dredged Material: Proceedings of the North Atlantic Regional Conference 12-14 May 1987, Baltimore, Maryland.
- Larson, J.S. 1987. Wetland Creation and Restoration: An outline of the Scientific Perspective, p. 73-79. In J. Zelazny and J.S. Feierabend (Eds.), Increasing Our Wetland Resources, Proc. of a Conference held October 4-7, 1987. National Wildlife Federation, Washington, D.C.

- Lewis, R.R. (Ed.). 1982. Creation and Restoration of Coastal Plant Communities. CRC Press Inc. Boca Raton, Florida.
- Lunz, J.D., T.W. Zeigler, R.T. Huffman, R.J. Diaz, E.J. Clairain, and L.J. Hunt. 1978. Habitat Development Field Investigations Windmill Point Marsh Development Site James River, Virginia. Summary report. U.S. Army Engineer Waterways Expt. Sta. Tech. Rep. D-77-23.
- Minello, T.J., R.J. Zimmerman, and E.J. Klima. 1986.
 Creation of fishery habitat in estuaries, p. 106-120.
 In M.C. Landin and H.K. Smith (Eds.), Beneficial
 Uses of Dredged Material. U.S. Army Waterways
 Expt. Sta. Tech. Rep. D-87-1.
- Mitsch, W.J. and J.G. Gosselink. 1986. Wetlands. Van Nostrand Reinhold Co., New York.
- Morris, J.H., C.L. Newcombe, R.T. Huffman, and J.S. Wilson. 1978. Habitat Development Field Investigations, Salt Pond No. 3 Marsh Development Site, South San Francisco Bay, California. Summary Report. U.S. Army Engineer Waterways Expt. Sta. Tech. Rep. D-78-57.
- Newling, C.J. and M.C. Landin. 1985. Long-term Monitoring of Habitat Development at Upland and Wetland Dredged Material Disposal Sites, 1974-1982. U.S. Army Engineer Waterways Expt. Sta. Tech. Rep. D-85-5.
- Nixon, S.W. 1980. Between coastal marshes and coastal waters - A review of twenty years of speculation and research on the role of salt marshes in estuarine productivity and water chemistry, p. 437-525. In P. Hamilton and K.B. MacDonald (Eds.), Estuarine and Wetland Processes with Emphasis on Modeling. Plenum, New York.
- Oaks, R.Q., Jr. and J. R. Dubar. 1974. Post-Miocene Stratigraphy Central and Southern Coastal Plain. Utah State University Press, Logan, Utah.
- Odum, E.P. 1961. The role of tidal marshes in estuarine production. <u>New York State Conserv</u>. 16:12-15.
- Odum, E.P. 1979. The value of wetlands: a hierarchical approach, p. 16-25. In P.E. Greeson, J.R. Clark, and J.E. Clark (Eds.), Wetland Functions and Values: The State of Our Understanding. American Water Resources Assoc., Minneapolis, Minnesota.
- Odum, W.E. and S.S. Skjei. 1974. The issues of wetlands preservation and management: A second view. <u>Coastal Zone Manage. J.</u> 1(2):151-163.
- Odum, W.E., T.J. Smith, III, J.K. Hoover, and C.C. McIvor. 1984. The Ecology of Tidal Freshwater Marshes of the United States East Coast: A Community Profile. U.S. Fish Wildl. Serv. FWS/DBS-83/17.
- Phillips, W.A. and F.D. Eastman. 1959. Riverbank stabilization in Virginia. <u>J. of Soil and Water</u> <u>Cons.</u> 14:257-259.
- Pomeroy, L.R., R.E. Johannes, E.P. Odum, and B. Roffman. 1969. The Phosphorus and Zinc Cycles

and Productivity in a Salt Marsh, p. 412-419. In D.J. Nelson (Ed.), Proc. of the Second National Symposium on Radioecology, U.S. Atomic Energy Commission, Washington, D.C.

- Priest, W.I., III and T.A. Barnard, Jr. 1989. Plant community dynamics in a recently planted wetland bank. <u>Wetlands</u> in press.
- Race, M.S. and D.R. Christie. 1982. Coastal zone development: mitigation marsh creation and decision making. <u>Environ. Management</u> 6:317-328.
- Ranwell, D.S. 1967. World resources of <u>Spartina</u> <u>townsendii</u> (sensu lato) and economic use of <u>Spartina</u> marshland. <u>J. Appl. Ecol.</u> 4:239-256.
- Redman, F.H. and W.H. Patrick Jr. 1965. Effect of submergence on several biological and chemical soil properties. Louisiana State Univ. Agric. Exp. Sta. Bull. No. 592.
- Reimold, R.J., M.A. Hardisky, and P.C. Adams. 1978. Habitat Development Field Investigations, Buttermilk Sound Marsh Development Site, Atlantic Intracoastal Waterway, Georgia. U.S. Army, Waterways Expt. Stat. Tech. Rep. D-78-26, Vicksburg, Mississippi.
- Ross, N.W. 1977. Constructing Floating Tire Breakwaters. Proc. Am. Chemical Soc. Sym. Conservation in the Rubber Industry, Chicago, Ill.
- Seneca, E.D., W.W. Woodhouse, Jr., and S.W. Broome. 1975. Saltwater marsh creation, p. 427-437. In L.E. Cronin (Ed.), Estuarine Research Vol. II. Geology and Engineering, Academic Press, New York.
- Seneca, E.D. and S.W. Broome. 1982. Restoration of Marsh Vegetation Impacted by the Amoco Cadiz Oil Spill and Subsequent Cleanup Operations at Ile Grande, France. Interim Rept. to Dept. of Commerce, National Oceanic and Atmospheric Administration, Washington, D.C.
- Sharp, W.C. and J. Vaden. 1970. Ten-year report on sloping techniques used to stabilize eroding tidal river banks. <u>Shore and Beach</u> 38:31-35.
- Shew, D.M., R.A. Linthurst, and E.D. Seneca. 1981. Comparison of production computation methods in a southeastern North Carolina, <u>Spartina alterniflora</u> salt marsh. <u>Estuaries</u> 4:97-109.
- Simpson, R.L., D.F. Whigham, and R. Walker. 1978. Seasonal patterns of nutrient movement in a freshwater tidal marsh, p. 243-257. In R.E. Good, D.F. Whigham, and R.L. Simpson (Eds.), Freshwater Wetlands: Ecological Processes and Management Potential. Academic Press, New York.
- Sullivan, M.J. and F.C. Daiber. 1974. Response in production of cordgrass, <u>Spartina alterniflora</u>, to inorganic nitrogen and phosphorus fertilizer. <u>Chesapeake Sci.</u> 15(2):121-123.
- Teal, J.M. 1962. Energy flow in the salt marsh ecosystem of Georgia. <u>Ecology</u> 43(4): 614-624.
- Teal, J.M. 1986. The Ecology of Regularly Flooded Salt Marshes of New England: A Community Profile. U.S. Fish Wildl. Serv. Biol. Rept. 85(7.4).

- Tiner, R.W., Jr. 1977. An Inventory of South Carolina's Coastal Marshes. S.C. Wildl. and Mar. Res. Dept. Tech. Rep. No. 23. Charleston, South Carolina.
- Tiner, R.W., Jr. 1984. Wetlands of the United States: Current Status and Recent Trends. U.S. Fish and Wildlife Service, Washington, D.C.
- Tisdale, S.L., L.N. Werner, and J.D. Beaton. 1985. Soil Fertility and Fertilizers. MacMillan, New York.
- Turner, R.E. 1976. Geographic variations in salt marsh macrophyte production: A review. <u>Marine</u> <u>Science</u> 20:47-68.
- U.S. Army Corps of Engineers. 1986. Beneficial Uses of Dredged Material. Engineer Manual 1110-2-5026. Office, Chief of Engineers, Washington, D.C.
- Valiela, I. and J.M. Teal. 1974. Nutrient limitation in salt marsh vegetation, p. 547-563. In R.J. Reimold and W.H. Queen (Eds.), Ecology of Halophytes. Academic Press, New York.
- Webb, J.W., Jr. 1982. Salt marshes of the western Gulf of Mexico, p. 89-109. In R.R. Lewis III (Ed.), Creation and Restoration of Coastal Plant Communities. CRC Press Inc. Boca Raton, Florida.
- Webb, J.W., J.D. Dodd, B.W. Cain, W.R. Leavens, L.R. Hossner, C. Lindau, R.R. Stickney, and H. Williamson. 1978. Habitat Development Field Investigations, Bolivar Peninsula Marsh and Upland Habitat Development Site, Galveston Bay, Texas. U.S. Army Corps of Engineers Dredged Material Research prog. Tech. Rept. D-78-15.

West, T.L. and R.R. Rulifson. 1987. Structure and

function of man-made and natural wetlands in the Pamlico River estuary, North Carolina. (Abstract) Amer. Fish. Soc. Annual Meeting, Sept. 14-18, 1987. Winston Salem, North Carolina.

- Wilson, K.A. 1962. North Carolina Wetlands Their Distribution and Management. North Carolina Wildlife Resources Commission.
- Wolf, R.B., L.C. Lee, and R.R. Sharitz. 1986. Wetland creation and restoration in the United States from 1970 to 1985: An annotated bibliography. <u>Wetlands</u> 6:1-88.
- Woodhouse, W.W., Jr. 1979. Building Salt Marshes along the Coasts of the Continental United States. U.S. Army Corps of Engineers, Coastal Engineering Research Center, Special Report No. 4.
- Woodhouse, W.W., Jr., E.D. Seneca, and S.W. Broome. 1972. Marsh Building with Dredge Spoil in North Carolina. North Carolina State Univ. Agric. Exp. Sta. Bull. 445.
- Woodhouse, W.W., Jr., E.D. Seneca, and S.W. Broome. 1974. Propagation of <u>Spartina alterniflora</u> for Substrate Stabilization and Salt Marsh Development. U.S. Army Coastal Engineering Research Center, Fort Belvoir, Virginia.
- Woodhouse, W.W., Jr., E.D. Seneca, and S.W. Broome. 1976. Propagation and Use of <u>Spartina alterniflora</u> for Shoreline Erosion Abatement. U.S. Army Coastal Engineering Research Center, Ft. Belvoir, Virginia.
- Zhuo Rongzong and Xu Guowan. 1985. A note on trial planting experiments of <u>Spartina alterniflora</u>. Journal of Nanjing University, Research Advances in Spartina. p. 352-354.

Daiber, F.C. 1986. Conservation of Tidal Marshes. Van Nostrand Reinhold Company, New York.

Complete up-to-date information on management, restoration and maintenance of tidal marshes is presented with emphasis on temperate North American east coast marshes and those of western Europe. Subjects covered include natural processes of tidal marshes, water management using dikes, ditches and impoundments, vegetation management, waste treatment, dredged material for restoration, pollution and legal concerns and management concepts of the future. There is an extensive list of references that is useful for finding additional information.

Environmental Laboratory. 1978. Wetland Habitat Development with Dredged Material: Engineering and Plant Propagation. U.S. Army Waterways Expt. Sta. Vicksburg, Miss. Tech. Rep. DS-78-16.

This report is a summary of literature and research related to marsh development that was conducted by the Waterways Experiment Station. Engineering aspects presented are protective and retention structures, substrate and foundation characteristics, dredging operations, and elevation and drainage requirements. Vegetation aspects discussed are selecting plant species, collecting and storing plant materials, selecting propagules, planting, maintenance and monitoring, natural colonization, and costs. Tables of 115 plant species showing propagation methods, growth requirements, and other information are useful, although they are too superficial for application without further reading.

Greeson, P.E., J. R. Clark, and J. E. Clark (Eds.). 1979. Wetland Functions and Values: The State of our Understanding. American Water Resources Association, Minneapolis.

This book is the proceedings of the National Symposium on Wetlands held in Lake Buena Vista, Florida, Nov. 7-10, 1978. It is a comprehensive and useful volume covering the following wetland topics: conservation, management and evaluation, food chains, habitat value, hydrology, effects on water quality, aesthetic values and harvest value of wetland products.

Herner and Company. 1980. Publication Index and Retrieval System. U.S. Army Engineer Waterways Exp. St., Vicksburg Miss. Tech. Rep. DS-78-23.

Abstracts of more than 200 reports resulting from the Dredged Material Research Program are presented. The publication is useful in selecting and retrieving reports relevant to a particular project. National Technical Information numbers are provided for obtaining publications from NTIS, Springfield, VA. 22161.

Kadlec, J.A. and W.A. Wentz. 1974. State-of-the-Art Survey and Evaluation of Marsh Plant Establishment Techniques: Induced and Natural, Volume 1: Report of Research. U.S. Army Engineer Waterways Expt. Sta., Vicksburg, Mississippi.

Information on the establishment of marsh and aquatic vegetation was reviewed by searching literature and contacting knowledgeable individuals. The following topics were covered: plant species distribution, site requirements, habitat tolerances of plant species, ecotypic variation, natural establishment, propagation methods, water management, and site selection and preparation.

Knutson, P.L. and W.W. Woodhouse, Jr. 1983. Shore Stabilization with Salt Marsh Vegetation. U.S. Army, Corps of Engineers, Coastal Engineering Research Center Special Report No. 9.

Guidelines for using coastal marsh vegetation as a shore erosion control measure are presented. Criteria are provided on determining site suitability, selecting plant materials, planting procedures and specification, estimating costs, and assessing impacts.

Lewis, R.R. III. (Ed.). 1982. Creation and Restoration of Coastal Plant Communities. CRC Press Inc., Boca Raton, Florida.

Contains detailed information on planting, and management of coastal vegetation. Subjects covered by the nine chapters are as follows: coastal sand dunes of the United States, Atlantic coastal marshes, salt marshes of the northeastern Gulf of Mexico, salt marshes, low marshes of China, low marshes of peninsular Florida, mangrove forests, and seagrass meadows.

Mitsch, W.J. and J.G. Gosselink. 1986. <u>Wetlands</u>, Van Nostrand Reinhold Company, New York.

This is a comprehensive textbook covering the scientific and management aspects of freshwater and coastal wetlands, with emphasis on wetlands of the United States. The book presents a general view of principles and components of wetlands that has broad application to many wetland types and a detailed ecosystem view of dominant wetland types. Topics presented include: wetland types of the United States; hydrology, biogeochemistry, biology and ecosystem development of wetlands; tidal salt marshes; tidal fresh marshes; mangrove wetlands; freshwater marshes; northern peatlands and bogs; southern deepwater swamps; riparian wetlands; and management of wetlands. The book is a useful reference and contains an extensive list of literature cited.

Odum, W.E., T.J. Smith III, J.K Hoover, and C.C. McIvor. 1984. The Ecology of Tidal Freshwater Marshes of the United States East Coast: A Community Profile. U.S. Fish Wildl. Serv. FWS/OBS-83/17. This report provides a thorough review of the ecology of tidal freshwater marshes from southern New England to Northern Florida. Topics discussed are plants, ecosystem processes, invertebrates, fishes, amphibians and reptiles, birds, mammals, values and management practices, and a comparison of tidal freshwater marshes and salt marshes. The report is a very useful reference for anyone interested in freshwater tidal marshes or wetlands in general.

U.S. Army Corps of Engineers. 1986. Beneficial Uses of Dredged Material. EM 1110-2-5026. Office, Chief of Engineers, Washington, D.C.

The manual contains a section on both engineering and biological aspects of wetland development on dredged material. There is detailed information on stabilization, propagation, planting costs, project design and site preparation.

Wolf, R.B., L.C. Lee, and R.R. Sharitz. 1986. Wetland creation and restoration in the United States from 1970 to 1985: an annotated bibliography. <u>Wetlands</u> 6:1-88.

This is an annotated bibliography that deals with creation and restoration of wetlands. Emphasis is on site engineering and preparation and plant propagation. Topics covered by the articles include site selection, planning, engineering and design, seeding, plant material selection, transplanting, harvest, fertilization, costs and maintenance. Methods for propagating about 150 plant species can be found in the articles cited.

Woodhouse, W.W., Jr. 1979. Building Salt Marshes along the Coasts of the Continental United States.
U.S. Army Corps of Engineers, Coastal Engineering Research Center, Spec. Rep. No. 4.

The report is a summary of available information on salt marsh creation. Topics discussed are the value and role of marshes, the feasibility of marsh creation and the effects of salinity, slope, exposure and soils on marsh establishment. Plants suitable for marsh building are described for each region. Plant propagation, planting, fertilization, and management techniques are discussed.

Zelazny, J. and J. S. Feierabend (Eds.). 1988. Proceedings of a conference: Increasing our wetland resources. National Wildlife Federation, Washington, D.C.

The proceedings of a conference held October 4-7, 1987 in Washington, D.C. covering a wide range of wetland topics including the following: wetlands policy and management; creation and restoration; mitigation; stormwater, municipal and mine waste treatment; design and planning of restoration projects; and biological monitoring.

APPENDIX II: PROJECT PROFILES

VIRGINIA WETLAND BANK, GOOSE CREEK

Wetland Type: A regularly flooded brackish-water marsh planted with smooth cordgrass, big cordgrass, saltmeadow cordgrass, saltgrass, wax myrtle (<u>Myrica</u> <u>cerifera</u>), marsh elder (<u>Iva frutescens</u>) and sea myrtle (<u>Baccharis halimnifolia</u>).

Date planted and type of Propagule: Summer 1982; field-dug and some nursery grown plants.

Location: Goose Creek, Elizabeth River, Chesapeake Virginia off Route 191 (Jolliff Road) west of Bowers Hill interchange.

Size: 9.14 acres (3.7 ha).

Goals of Project:

The goal of the project was to establish a wetland bank for the Virginia Department of Transportation (VDOT). An accounting system was set up for the VDOT to draw on the banks resources when highway construction destroys wetlands. The accounting system was started with a credit of 7 acres (approximately 2/3 of the total area). When wetland vegetation is affected by highway construction, and mitigation is required, an equal area is subtracted from the bank.

Judgement of Success:

The project is successful. The vegetation has developed and the banking system is in use.

Significance:

The project is an apparently successful application of the mitigation banking concept. Studies of the structural and functional ecology of the marsh are being done by scientists at the Virginia Institute of Marine Science.

Reports: Priest and Barnard 1987.

Contacts: Walter I Priest, III or Thomas A. Barnard, Jr. Virginia Institute of Marine Science Gloucester Point, Virginia 23062 Tel 804-642-7385

> E. Duke Whedbee, Jr. Environmental Specialist Commonwealth of Virginia Department of Transportation 1401 East Broad Street Richmond, Virginia 23219 Tel 804-786-2576

WINDMILL POINT, VIRGINIA

Wetland Type: Freshwater tidal.

Date Planted and Type of Propagule: July, 1974. Sprigged and seeded with a number of freshwater marsh plants.

Location: James River, 0.4 km west of Windmill Point, Prince George County, Virginia.

Size: 9.3 ha.

Goals of Project:

Goals of the project were to investigate methods of creating freshwater tidal marsh with dredged material and to conduct studies on benthic invertebrates, fish, wildlife, plants and soil characteristics.

Judgement of Success:

The initial study was successful; however, most of the site was subsequently lost to erosion and subsidence. A combination of emergent marsh and shallow water habitat remains.

Significance:

The site is an example of creation of a large scale tidal freshwater marsh. The study is thoroughly documented in several reports by the Waterways Experiment Station. Most of the planted wetland vegetation was grazed and destroyed by wildlife (particularly Canada geese) and the upland seeded vegetation was displaced by native plant invasion. Wetland plants became well established by natural colonization leading to the conclusion that planting intertidal freshwater sites is not necessary in that area.

Reports: Landin, M.C. and C.J. Newling 1987. Lunz et al. 1978.

Contact: Dr. M.C. Landin U.S. Army Waterways Experiment Station P. O. Box 631 Vicksburg, Mississippi 39180-0631

VIRGINIA VEGETATIVE EROSION CONTROL PROJECT

Wetland Type: Smooth cordgrass and saltmeadow cordgrass.

Date Planted and Type of Propagule: Late Spring of 1981 and 1982. Potted seedlings of smooth cordgrass and saltmeadow cordgrass produced by the Soil Conservation Service National Plant Materials Center in Beltsville, MD, and the Soil Conservation Service Plant Materials Center in Cape May, New Jersey.

Location: Twenty four sites along the shoreline of Virginia Chesapeake Bay and its tributaries.

Size: Various sizes.

Goals of Project:

- 1. To supplement previous research with detailed site analysis of the early stages of marsh development.
- 2. To more precisely define the physical limits of marsh planting in terms of wave stress.
- 3. To provide demonstration.

Judgement of Success:

The project was successful in achieving its goals.

Significance:

The study added to information needed to determine the limits of tolerance of marsh plantings to wave stress.

Report: Hardaway et al. 1984

Contact: Scott Hardaway

Virginia Institute of Marine Science School of Marine Science College of William and Mary Gloucester Point, Virginia 23062

NORTH CAROLINA PHOSPHATE PROJECT AREA II

This marsh creation site was constructed by North Carolina Phosphate Corporation (Agrico) and subsequently acquired by Texasgulf Chemicals Co.

Wetland Type: Irregularly flooded (wind dominated tides) Brackish water (0-15 ppt. depending on rainfall, runoff, season, etc.). Natural marsh vegetation in the area is dominated by black Needlerush, big cordgrass, saltmeadow cordgrass and saltgrass.

Date Planted and Type of Propagule: Planted in April and May 1983 with pot-grown seedlings of big cordgrass, smooth cordgrass, saltmeadow cordgrass and black needlerush.

Location: Near Aurora, NC adjacent to South Creek, a tributary of the Pamlico River. The drainage system of the created marsh is connected to the estuary at the mouth of Drinkwater Creek.

Size: 2 ha.

Goals of the Project:

The goal of the project was to investigate the feasibility of creating brackish water marsh habitat by grading an upland site to an intertidal elevation and planting with marsh vegetation. The purpose of creating marsh was to mitigate losses of natural marsh that might occur in association with phosphate mining. The ultimate objective of North Carolina Phosphate Corporation was to obtain permits to mine through the headwaters of small tributaries, which occur as small inclusions in the mining area, in exchange for creating new marshes.

Judgement of Success:

The project was successful after correcting soil problems. The pH was below 2.5 over about 25% of the area and soil phosphorus levels were very low.

Significance:

It is an example of a large-scale mitigation project using pot-grown seedlings of brackish-water marsh vegetation. The marsh is in an irregularly flooded area with a narrow elevation range in which marsh vegetation grows. It is not threatened by erosion and offers an opportunity for long term studies of flora, fauna, structure and function of a created marsh.

Reports Broome, Craft, and Seneca 1988. West and Rulifson 1987

Contacts: Mr.William A. Schimming Texasgulf Chemicals Inc. P.O. Box 48 Aurora, NC 27806 Tel-919-322-4111

> Steve Broome Department of Soil Science Box 7619 North Carolina State University Raleigh, NC 27695-7619 Tel-919-737-2643

PINE KNOLL SHORES, NORTH CAROLINA

Wetland Type: A regularly flooded intertidal salt marsh that is a pure stand of smooth cordgrass below mean high water. Saltmeadow cordgrass dominates a narrow band of high marsh. The smooth cordgrass occurs as a marsh fringe about 15 m wide along the shoreline of Bogue Sound. Salinity of the estuarine water varies from 20-35 ppt. The interstitial water is often around 10 ppt. due to seepage from the upland.

Date Planted and Type of Propagule: Planted in April 1974 with field-dug transplants of smooth cordgrass.

Location: The site is along the shoreline of the barrier island of Bogue Banks in the town of Pine Knoll Shores.

Size: The marsh is about 15 m wide and extends 500 m along the shoreline. Total area is about 0.75 ha.

Goals of the Project:

Goals of the project were to test planting techniques and to determine the value of smooth cordgrass for shoreline erosion control.

Judgement of Success:

The project was very successful in preventing shoreline erosion. It has been observed over a period of 13 years.

Significance:

The planting has prevented erosion of a shoreline over a long period of time and records of biomass production and elevation of the shoreline have been maintained.

Reports	Woodhouse et al.	1976
-	Broome et al. 198	6

Contact: Steve Broome Department of Soil Science Box 7619 North Carolina State University Raleigh, NC 27695-7619 Tel 919-737-2643

EVALUATION OF MARSH VEGETATION PLANTED ON DREDGEDMATERIAL IN NORTH CAROLINA AS FISHERY HABITAT

Wetland Type: Salt water, regularly flooded (<u>S. alterniflora</u>) and high marsh (<u>S. patens</u>). The seagrasses <u>Halodule wrightii</u> and <u>Zostera marina</u> were also planted.

Date Planted and Type of Propagule: March through June 1987. Field-dug and greenhouse grown seedlings of <u>S. alterniflora</u> and <u>S. patens</u> were planted in experimental plots designed by personnel of the National Marine Fisheries Service.

Location: Three dredged material disposal sites in North Carolina were planted using the same experimental design: the Harker's Island dredge spoil island in Core Sound off marker 34 along Bardens Inlet Channel, the westernmost dredge spoil island at Swansboro, and the large dredge spoil island at New River Inlet near Sneads Ferry.

Size: The marsh planting was 185 x 30 meters at each site. The total area for the three sites is 1.67 ha.

Goals of the Project:

- 1. To evaluate techniques for establishing salt marsh habitat to reduce erosion and channel refilling at dredged material disposal sites.
- 2. To generate fishery habitat and evaluate its utilization by certain target fishery species.

Judgement of Success: Too early to determine.

Significance:

It is a statistically designed, replicated experiment that should be useful in comparing the value of planted and unplanted plots to certain target fishery species. The seagrass plantings are also an interesting feature of the project.

Contacts Dr. Gordon Thayer or Dr. Mark Fonseca National Marine Fisheries Service Beaufort, North Carolina 28516 Tel 919-728-8747 Mr. Frank Yelverton U.S. Army Engineer District, Wilmington P. O. Box 1890 Wilmington, North Carolina 28402 Tel 919-343-4640

Dr. Stephen W. Broome Department of Soil Science Box 7619 North Carolina State University Raleigh, North Carolina 27695-7619 Tel 919-737-2643

Q,

WINYAH BAY, SOUTH CAROLINA

Wetland Type: Smooth cordgrass.

Date Planted and Type of Propagule: No planting was done. Complete cover by natural colonization of smooth cordgrass is achieved approximately three years after disposal of dredged material at the proper elevation (Steve Morrison pers. comm.). The project was started in 1974 with dredging every 12-18 months.

Location: Winyah Bay, Georgetown, South Carolina.

Size: 100 acres.

Goals of Project:

The goal was to create salt marsh from open water by disposal of dredged material to replace salt marsh lost in Winyah Bay due to diking for rice fields.

Judgement of Success: Successful.

Significance:

The project is an example of salt marsh creation by disposal of dredged material at the correct elevation with no planting of vegetation. Controversy now exists over the displacement of shallow water habitat with salt marsh.

Contacts: Steve Morrison or John Carothers Charleston District Corps of Engineers Tel 803-724-4258

BUTTERMILK SOUND, GEORGIA

Wetland Type: Brackish water; regularly flooded.

Date Planted and Type of Propagule: Planted in June 1975. Field dug sprigs and seeds of seven plant species were planted in an experimental design. These were: Borrichia frutescens, Distichlis spicata, Iva frutescens, Juncus roemerianus, Spartina alterniflora, Spartina cynosuroides and Spartina patens.

Location: In the Atlantic Intracoastal Waterway near the mouth of the Altamaha River, Glynn County, Georgia.

Size: 2.1 ha.

Goals of Project:

The goals of the project were to determine the feasibility of establishing the seven plant species tested on dredged material. The effect of fertilizer and inundation on plant growth was determined. Water chemistry, soil chemistry, soil microbiology, invading plants, and crab burrows were monitored. Observations were made on use of the area by aquatic organisms and wildlife.

Judgement of Success: Successful.

Significance:

It is a brackish-water marsh development site with a number of experimental variables imposed. The results of the work are well documented and the U.S. Army Corps of Engineers Waterways Experiment Station continues to follow the site.

Reports Reimold et al. 1978. Newling and Landin 1985.

Contact: Dr. Mary C. Landin Department of the Army Waterways Experiment Station Corps of Engineers P.O. Box 631 Vicksburg, Mississippi 39180-0631

KINGS BAY, GEORGIA

Wetland Type: Regularly flooded salt marsh; smooth cordgrass.

Date Planted and Type of Propagule: To be determined.

Location: Kings Bay Naval Submarine Base, St. Marys, GA.

Size: 30 acres.

Goals of Project:

The goal of the project is to create salt marsh to mitigate losses of natural marsh related to dock construction, dredging and dredged material disposal required for construction of a submarine base.

Significance:

It is a large scale mitigation project involving creation of a smooth cordgrass marsh from an upland borrow pit. It has potential as a research site for comparing created and natural marshes.

Contact: Mr. Bob Peavy

Regulatory Branch (CESAS-OP-F) U.S. Army Eng. District, Savannah P.O. Box 889 Savannah, GA 31402-0889

CREATION AND RESTORATION OF COASTAL PLAIN WETLANDS IN FLORIDA

Roy R. Lewis III Lewis Environmental Service, Inc.

ABSTRACT. Despite hundreds of mangrove and tidal marsh restoration and creation efforts in Florida over the last fifteen years, current efforts are largely more art than science. Adequate monitoring and reporting are rare, and no institutional memory exists to improve the review and monitoring process.

Based on a critical review of actual projects and the sparse literature, five factors appear most important to successful wetland establishment; these are:

1. Correct elevations for the target plant species;

2. Adequate drainage provided by gradual slopes and sufficient tidal connections; and

3. Appropriate site selection to avoid wave damage.

4. Appropriate plant materials.

5. Protection from human impacts.

OVERVIEW OF THE REGION

CHARACTERISTICS OF THE REGION

<u>Climate</u>

Geology

The state of Florida is the emergent portion of a large plateau called the Floridian Plateau which is a projection of the North American continent dividing the Atlantic Ocean from the Gulf of Mexico. The plateau is about equal land area and submerged plateau with depths to 100 m.

The land area of the state consists of two sedimentary provinces. The North Gulf Coast province is largely characterized by clastic sands produced by erosion of the North American continent and includes the panhandle and Big Bend areas of the state. The Florida Penisular province is characterized by a higher percentage of nonclastic sediments with increasing proportions of biologically or chemically produced carbonate materials to the south. Overlying these pleistocene sediments are holocene features derived from warm subtropical plant community growth and hardening of exposed limestone (Drew and Schomer 1984). These plant derived sediments include wetland organic peats that may reach two meters or more in depth. Florida's climate is characterized by relatively high mean annual rainfall (122-152 cm/yr) and a humid subtropical temperature pattern (daily maximum in July of 32 °C). Mean daily maximum temperatures in the winter average 20 °C. Mean daily low temperatures range from 5°C to 16°C, depending upon the portion of the state measured. Winter is the driest period with most of the rain falling in the summer months of June-September. Hard freezes are rare, normally occurring only once or twice per century. Snow occurs very rarely as flurries in the north part of the state, and even here rarely remains on the ground.

Hurricanes are common, but more frequently strike the shore in southern Florida rather than the Panhandle. Tornadoes are also common but are not as destructive as in other areas since most are of the relatively weak waterspout type (Fernald and Patton 1984).

Ecoregions

Bailey (1978) divides Florida into three coastal ecoregion provinces: Louisianian, West Indian,

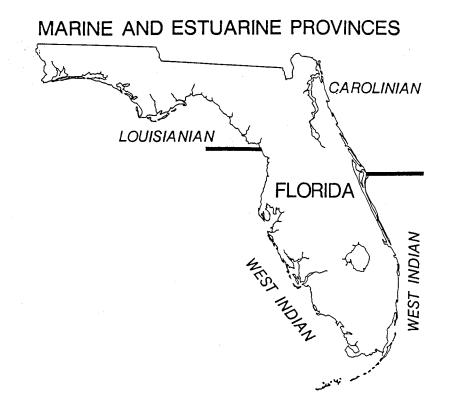


Figure 1. The marine and estuarine provinces of Florida (modified from Bailey 1978).

and Carolinian (Figure 1). The Carolinian province includes all the Atlantic coast of Florida south to Cape Canaveral and is characterized by extensive marshes, well developed barrier islands, turbid waters, small to moderate tidal ranges (0.3-2.0 m), and winter minimum temperatures of 5°C. The West Indian province extends from Cape Canaveral on the Atlantic Coast to Cedar Key on the Gulf coast and is characterized by more tropical flora and fauna, winter minimum temperatures of 16°C, and small tidal ranges (0.6-1.0 m). The Louisianian province extends from the mid-Gulf coast at Cedar Key to beyond the state line in the Panhandle, and includes Louisiana and much of coastal Texas. It is characterized by low wave energy, extensive marshes, generally temperate fauna, and small (0.6-1.0 m) tidal ranges (Cowardin et al. 1979).

WETLAND TYPES

Four estuarine or marine emergent wetland types occur in Florida. These are mangrove forest, tidal marsh, oligohaline marsh, and salt barren. In general the major mangrove forests are limited to the southern half of the state (the West Indian province area of Bailey 1978 [Figure 1]), while the major tidal marsh areas are found in the northern half of the state (the Louisianian and Carolinian provinces of Bailey 1978). This is due to the sensitivity of mangroves to freezing temperatures which limits their northern distribution (Odum et al. 1982). The cold resistant herbaceous marsh species are the dominant species is areas where mangroves are not present, but other factors such as salinity play an important role, and extensive tidal marshes are found mixed with mangroves in central and southern Florida (Durako et al. 1985).

The other two wetland types have received little study and neither their distribution around the state nor their areal cover has been determined. It is likely they are found statewide where conditions allow.

Key functions performed by these wetlands include shoreline protection, fisheries and wildlife habitat, water quality maintenance, and sources of primary production (Seaman 1985). Each of the wetland types is briefly described below to characterize major differences in functions.

Mangrove Forests

Mangrove forests in Florida are composed of four species of trees: <u>Rhizophora mangle</u> L. (red mangrove), <u>Avicennia germinans</u> (L.) L. (black mangrove), <u>Laguncularia racemosa</u> Gaertn. f. (white mangrove), and <u>Conocarpus erecta</u> L. (buttonwood). The tree species are generally

distributed along a gradient in the intertidal zone with the red mangrove at the lowest elevations and the buttonwood at the highest. Forest structure in Florida is, however, not uniform and many variations on the classic zonation pattern first described by Davis (1940) occur (Snedaker 1982, Lewis et al. 1985). In addition, due to factors such as local topography, time since the last freeze event, changes in freshwater discharge, and other periodic disturbances, a given intertidal plant community can include marsh species at elevations lower or higher than the forest itself, and within windfalls or lightning strike areas of the forest. As noted, mangroves are cold sensitive tropical plants, and for this reason exhibit latitudinal zonation dependent on their cold tolerance (Lot-Hergueras et al. 1975, McMillan 1975, Lugo and Patterson-Zucca 1977, McMillan and Sherrod 1986). The black mangrove is the most cold tolerant species and extends northward along the Gulf coast to Louisiana as scattered shrubs within the predominant tidal marsh vegetation. There are approximately 273,000 ha of mangrove forest remaining in Florida, a reduction of 23% since World War II (Lewis et al. 1985).

An important characteristic of all mangroves is that their reproduction includes seedling dispersal by water and by vivipary. Vivipary means that there is no true or independent "seed", but continuous development from embryo to seedling while attached to the parent tree (Gill and Tomlinson 1969). For this reason the final reproductive unit released from the parent tree is often referred to as a "propagule" (Rabinowitz 1978).

Ecologically, mangroves are considered important as fisheries habitat (Lewis et al. 1985), as sources of detritus to support estuarine food chains (Odum et al. 1982), and as shoreline stabilizers (under limited conditions; Carlton 1974).

Tidal Marshes

Atlantic coastal marshes in Florida are dominated by <u>Spartina alterniflora</u> Loisel. (smooth cordgrass), while Gulf coast marshes are dominated by <u>Juncus roemerianus</u> Scheele (black needlerush). Several other plant species are common minor components of the marshes including <u>Spartina</u> <u>patens</u> (Ait.) Muhl. (saltmeadow cordgrass), <u>Distichlis spicata</u> (L.) Greene (saltgrass), and <u>Batis</u> <u>maritima</u> L. (saltwort). Tidal marshes are widely distributed around the coast of Florida and often intermingle with mangrove communities (Durako et al. 1985). There are approximately 155,000 ha of tidal marsh in Florida (Lewis et al. 1985).

Reproduction takes place by waterborne seeds and asexually produced rhizomes. Due to their rhizomatous method of asexual propagation and ability to rapidly expand and anchor, some tidal marsh species such as smooth cordgrass are often pioneer colonizers of disturbed habitats and are replaced as other species such as mangroves naturally invade such habitats (Davis 1940, Lewis and Dunstan 1976, Lewis 1982a, 1982b).

<u>Oligohaline Marshes</u>

Though often not recognized as a distinct plant community (Durako et al. 1985), these marshes are unique in both their floral composition and their ecological role, and thus are treated here as a distinct plant community. Oligonaline is defined by Cowardin et al. (1979) as referring to "water with a salinity of 0.5 to 5.0 ppt due to ocean-derived salts" (p. 43). In Florida, oligohaline marshes are herbaceous wetlands located in tidally influenced rivers or streams where the plant community exhibits a mixture of true marine plants and typical freshwater taxa (Typha, Cladium) that tolerate low salinities. The predominant plant species of oligohaline marshes include black needlerush, Acrostichum aureum L. (leather fern), Typha domingensis (brackish water cattails), Cladium jamaicense Crantz (sawgrass), <u>Scirpus robustus</u> Pursh. (bulrush), and Hymenocallis palmeri S. Wats. (spider lily).

Ecologically, oligohaline marshes (Rozas and Hackney 1983) and low salinity mangrove forests are becoming recognized as critical nursery habitat for such species as the <u>Callinectes sapidus</u> (blue crab), <u>Centropomus undecimalis</u> (snook), <u>Megalops atlanticus</u> (tarpon), and <u>Elops saurus</u> (ladyfish) (Odum et al. 1982, Gilmore et al. 1983, Lewis et al. 1985 [Figure 2]). Because recognition of this key role in estuarine life cycles has come only recently, much of this habitat has been lost or highly modified. The reduced amount of this habitat type may represent a limiting factor in total population sizes of some estuarine-dependent species.

Salt Barrens

The salt barren represents the upper intertidal flat which is inundated typically only by spring tides once or twice a month. This results in hypersaline conditions with seasonal expansion of typically low-growing succulent salt tolerant vegetation with lower interstitial salinities during the rainy season, and retreat with less frequent inundation and rainfall. This produces the characteristic open unvegetated patches of the salt barren substrate. These areas are also referred to as salt flats or salinas. The salt barren is typically located behind a mangrove forest or tidal marsh at a somewhat higher elevation and often occurs on exposed rock outcrops with shallow sand sediments. Although technically oligonaline marshes, salt barrens are treated here as a distinct plant community due to their unique flora and ecological value. Common plant species consist of saltwort, saltgrass, <u>Salicornia bigelovii</u> Torr. (annual glasswort), Salicornia virginica L. (perennial glasswort), Monoanthochloe littoralis Engelm. (key

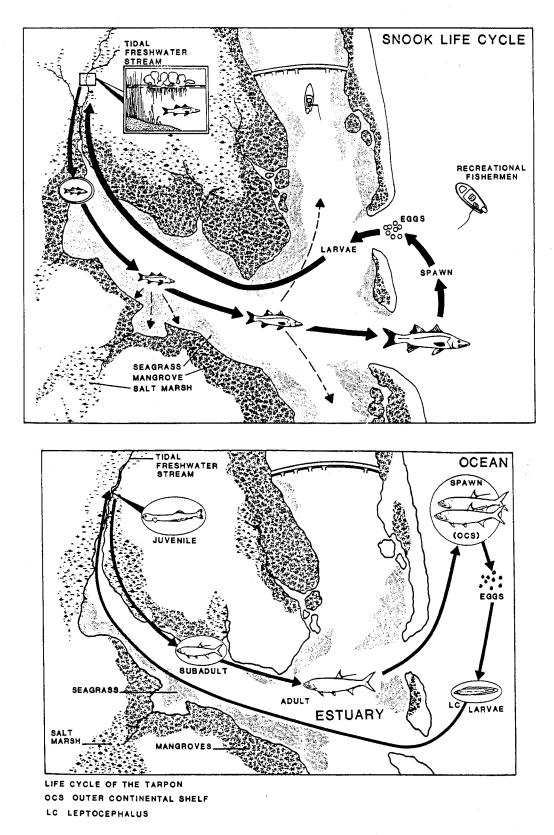


Figure 2. Life cycle of snook (top) and tarpon (bottom) in Florida, illustrating the role of oligohaline wetlands (from Lewis et al. 1985).

grass), <u>Limonium carolinianum</u> (Walt.) (sea lavender), <u>Blutaparon vermiculare</u> (L.) Mears (samphire), and <u>Sesuvium portulacastrum</u> L. (sea purslane).

These areas have unique ecological values as seasonal feeding areas for wading birds when the lower elevation mudflats are more routinely inundated (Powell 1987), and as night feeding habitat on spring tides for snook, tarpon, and ladyfish (G. Gilmore pers. comm.). However, due to their low structural complexity and apparent lack of numerous fauna, these areas are often assumed to have low ecological value. Data now being generated strongly contradicts this assumption.

EXTENT TO WHICH CREATION/RESTORATION HAS OCCURRED

INTRODUCTION

Of the four types of wetlands discussed above, the historical emphasis of creation and restoration has been first on mangrove forests and on tidal marshes second. There are no published reports of attempts to create or restore oligohaline marshes or salt barrens, although several projects have been undertaken. In 1982, Lewis (1982b) listed 14 mangrove planting projects in Florida and Kruczynski (1982) listed two tidal marsh plantings on the Gulf coast of Florida. Since these early publications, hundreds of projects have been undertaken. Most of them have been regulatory agency or court ordered restoration projects due to illegal filling of wetlands, or mitigation projects for wetland fill or excavation allowed by permits. Lewis and Crewz (in prep.) have undertaken an analysis of the data available about these numerous projects as part of a Florida Sea Grant sponsored project (No. R/C-E-24) entitled "An analysis of the reasons for success and failure of attempts to create or restore tidal marshes and mangrove forests in Florida". A major conclusion of their two year effort has been that the database from which to draw any quantitative conclusions as to actual number of projects completed, types of plants used, and the general success of these projects is too widely scattered and unorganized to allow proper analysis. No agency contacted during the study keeps an organized file of wetland restoration and creation projects undertaken under their jurisdiction. The principal investigators were required to interview individual knowledgeable persons even to partially identify the many projects.

Following preliminary identification of projects, the available data were reviewed and 35 specific project sites were chosen for site visits and detailed analyses (Figure 3). These interviews, site analyses and the experience of the author form the bulk of the information upon which the following discussions are based. Frequent reference will be made to the available literature but it is important to understand that hundreds of "experiments" in the form of restoration and creation projects in the ground have not been subject to even routine "success" analyses (i.e., did the plants live?). This situation must be corrected and a central database created if we are to learn from our mistakes and be able to prepare adequate guidelines to assure success, and to define situations in which success is not possible.

TYPICAL GOALS OF PROJECTS

Offset Adverse Environmental Impacts Through Mitigation

Since 1969, Florida statutes have required a permit from the Florida Department of Environmental Regulation [FDER] in order to excavate or fill certain wetlands (Chap. 403 F.S.). The original statute did not require mitigation. Mitigation has been required on an informal basis in permit negotiations since the mid-1970s without any guidelines or performance criteria.

In 1984 the Florida Legislature passed a new wetlands protection act (Chap. 403.91) consolidating some previously scattered provisions and with new language stating that the Department of Environmental Regulation shall "consider measures ... to mitigate adverse effects". No further statutory guidance was provided. Following extensive hearings, on June 11, 1987, the FDER adopted detailed criteria outlining circumstances and conditions for mitigation. The rules have been subject to several legal challenges, which have delayed their implementation, now anticipated for September 1988. Because of this law, mitigation to offset adverse impacts of wetland loss has become the prime goal of wetland restoration and creation efforts, but the state still lacks detailed criteria as to when such effort does in fact accomplish that goal.

<u>Create Additional Habitat or Enhance</u> Existing Habitat

Aside from the permit system which has been the driving force behind the wetland restoration team and creation in Florida, some efforts have been made to reverse trends of habitat loss through restoration and creation only for the sake of creating additional fishery and wildlife habitat. These efforts have been limited by lack of funds. When a permit to fill a wetland is involved, there is often significant financial reward due to the improved development potential; the cost of mitigation is just part of the cost of doing business.

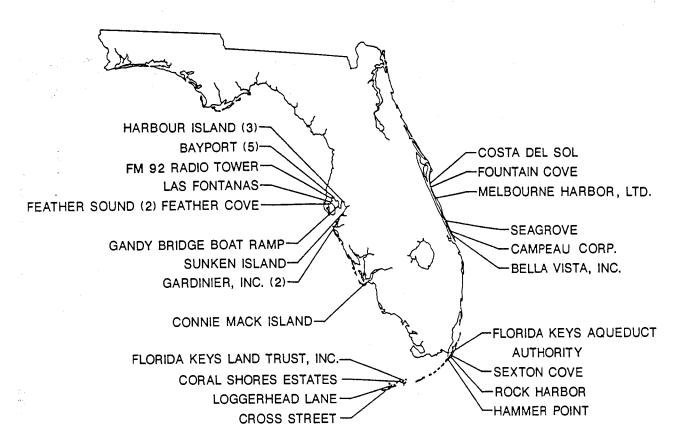


Figure 3. Field inspection sites of tidal creation/restoration locations in Florida (from Lewis and Crewz, in prep.).

In Florida, examples of marine or estuarine habitat restoration or creation not related to a permit decision are rare. Lewis et al. (1979) reported on several mitigation projects, but also included a description of the use of dredged material from a harbor deepening project in Tampa Bay to create an emergent island with an intertidal lagoon as habitat enhancement. Hoffman and Rodgers (1981a, 1981b) described in detail, the successful volunteer efforts to plant a smooth cordgrass marsh in the created lagoon of this island. Hoffman et al. (1985) listed seventeen restoration or creation projects in Tampa Bay between 1971-1981, and noted that only the one described above was for habitat restoration. Banner (1983) and Anonymous (1984) described the development of a \$550,000 restoration trust fund for the Florida Keys as part of a legal settlement which, to date, has restored 4 ha of tidal wetlands at 12 sites.

More recently, the State Legislature passed a law requiring a special \$300/yr license to use a gillnet for commercial fishing in certain coastal counties in Florida (Pasco, Pinellas, Manatee, Hillsborough). The money is specifically earmarked for "marine habitat restoration and research". The Florida Department of Natural Resources is managing the funds and over \$200,000 is presently being spent on experimental habitat restoration of tidal marshes, mangrove forests, and seagrass meadows in Tampa Bay.

Some habitat restoration work has been attempted in Biscayne Bay, but, due to the lack of success in most attempts (Alleman 1982), current work is largely directed toward preserving existing wetlands and creating artificial reefs (Department of Environmental Resources Management 1985).

Stabilize Eroding Shorelines

Most of the shoreline erosion problems in Florida occur along the Atlantic and Gulf beaches in areas where wave energy is too high to allow for the use of intertidal vegetation for stabilization. Knutson et al. (1981) report on a national survey to identify tidal marsh planting sites for erosion control and list a total of 84 sites in 12 states. Only two of these (unspecified locations) were in Florida. Courser and Lewis (1981) report the successful stabilization of 60 m of eroding shoreline in Tampa Bay using smooth cordgrass. Teas (1977) reports that mangroves planted on an eroding shoreline in Biscayne Bay were unable to survive due to erosional forces. Smith (1982) describes attempts to control erosion at two sites in the Indian River. Some survival of herbaceous plantings of smooth cordgrass, salt hay, and seaside paspalum occurred but essentially all attempts to establish mangroves failed.

Achieve A Preset Percentage Survival For Installed Plant Materials

The goal most commonly listed as a condition for defining success of a restoration or creation project is survival of the installed plant materials at the end of a specified period. The percent survival specified is usually between 70% and 85%, although on occasion 100% survival is required. However, the method of determining such a percentage is usually not specified. Preestablished plots of varying sizes are used and are typically established in a haphazard rather than a truly random manner. An important requirement to the validity of such an approach is the preparation of an accurate description of the immediate pre- and post-planting ("time zero") conditions. It is often assumed that these conditions are identical to those outlined in a proposal or required in permit conditions. It has been the author's experience that this is rarely the case. Changes in the site due to construction problems or delays, and problems in plant material availability and timing of planting, are the norm. Because of these problems, it is impossible to say with any accuracy whether 10% or 90% of the projects achieve their preset survival goals. It is also questionable if percent survival alone is the best single criterion to measure.

Improve Water Quality

Improvement in water quality is often a verbal or written general goal of such projects, but to this author's knowledge, it has never been quantified prior to construction (e.g., increase dissolved oxygen by 10%) and then measured after construction and/or planting to determine if the goal was achieved.

Establish Similar "Habitat Values" in Wetlands Created or Restored For Mitigation

Establishment of "equivalent habitat values" are the most recent "buzz words" in goals for wetlands restoration and creation. They are meant to signify the integration of successful plant material establishment with fishery and wildlife habitat establishment and water quality improvements. In the literature, equivalency has most often been measured by qualitative measures such as species presence in conjunction with plant cover (Reimold and Cobler 1986, Dial and Deis 1986). More quantitative measures of fauna have been made by Cammen (1976) and Cammen et al. (1976) in created tidal marshes in North Carolina, and by Minello et al. (1987) in Texas. Based on the interest placed in "functional equivalency" of wetlands created or restored for mitigation and their natural counterparts (see <u>National Wetlands</u> <u>Newsletter</u> Vol. 8, No. 5, 1986), it is likely that this goal will be more frequently specified and included in permit conditions. However, problems will probably arise from the lack of uniform sampling techniques and data analysis. This will hamper comparisons between studies and determination of the "best" sampling strategy. It is hoped that the ongoing work of the National Marine Fisheries Service's Habitat Restoration Program will reduce some of these problems.

REASONS FOR SUCCESS/FAILURE

Excessive Wave Energy

Savage (1972, 1979) was one of the first to note the problems created by wave energy in preventing either volunteer or planted mangroves to survive on exposed shorelines. He felt that of all the mangrove species, the black mangrove was perhaps the best candidate for attempted shoreline stabilization projects because of its greater cold tolerance and its cable root and pneumatophore network. Carlton (1974), in summarizing the work to date, noted the repeated failures of mangrove plantings on exposed shores as reported earlier by Autry et al. (1973) and others; he questioned the value of mangroves as land builders, but left the door open for some use of mangroves as "accumulators of sediment" and possible land stabilizers. Teas (1977), following on the work of Kinch (1976) and Hannan (1976), also attempted transplanting of red, black and white mangroves to an exposed causeway site in Biscayne Bay but none survived after 24 months. He also revisited the site of a 32-year old planting of 4,100 red mangrove propagules that had initially achieved 80% survival after one year. The planter had stated that "...it seems probable that many will survive to maturity" (Davis 1940, p. 382). The inspection revealed none had survived. It is thus well documented that mangroves are not generally suitable plant materials for exposed or eroding shorelines unless some offshore protection is provided. Reark (1983) describes the planting of mangroves in constructed planters (Figure 4) where wave protection is provided. Rivers (pers. comm.) Crewz, in prep.). reports that approximately 3,000 m of exposed shoreline in the Florida Keys have been planted with mangroves behind a low riprap wall to provide protection. Both techniques appear to be effective.

A similar approach was followed by Lewis and Dunstan (1976) in studying secondary succession in disturbed mangrove areas and the natural ability of smooth cordgrass to colonize dredged material deposits and act as nurse plants (<u>sensu</u> MacNae 1968) to assist in the colonization of unstable or shifting sand areas. Because of the previous work of Woodhouse et al. (1974, 1976) and Garbisch et al. (1975), smooth cordgrass appeared to be better




Figure 4. Mangrove planter constructed and planted in front of existing seawalled fill, north Biscayne Bay, Dade County, Florida.

plant material than mangroves for installation on unstable shorelines in Florida (Lewis 1982a). Consequently, smooth cordgrass has since been more broadly used while mangrove plantings are limited to warmer parts of the state in more protected waters (Lewis and Crewz, unpublished data). Guidelines for evaluating potential sites for their suitability for smooth cordgrass plantings, given existing wave energy and exposure, are described by Knutson et al. (1982).

Improper Planting Elevation

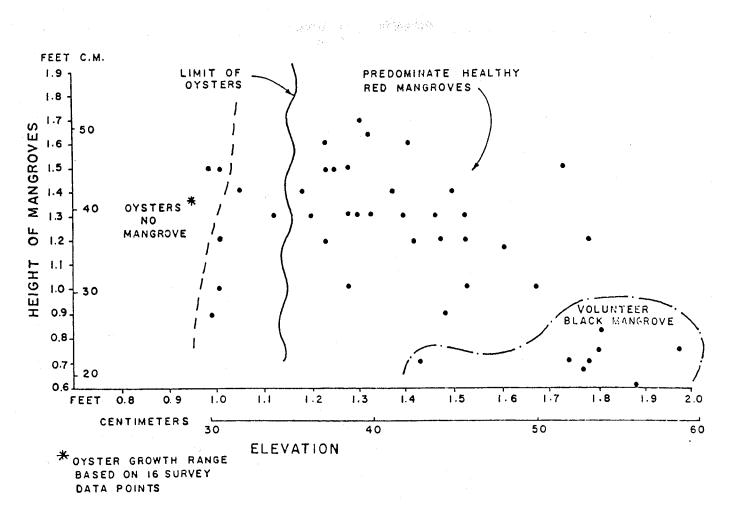
Savage (1972, 1979) does not mention elevation as a critical element in the establishment of mangroves. Teas et al. (1976) state that "elevation with respect to tidal levels was a significant factor in mangrove establishment" and indicate that the red mangrove seedlings would successfully establish in low energy areas "... at elevations ranging from mean high water to mean low water", while black and white mangrove volunteers did not establish below +0.3 m mean sea level (MSL). The suggested range of red mangrove establishment is in disagreement with later work. Teas (1977) emphasizes the importance of "tidal depth of planting" as an important factor in the successful establishment of planted mangroves but offers no specifics, only repeating the advice of Pulver (1976) to plant in the usual tidal range occurrence of the species. Woodhouse (1979) incorrectly states that all three mangrove species "are found growing at elevations from slightly below mean tide level (MTL) to well above MHW [mean high water]. Where both mangroves and salt marsh occur together, the mangroves extend seaward of the salt marsh" (p. 42). Teas (1981) recommends appropriate tidal levels of "generally between mean sea level and mean high water" (p. 98), or 0.0 m to +0.4 m National Geodetic Vertical Datum (NGVD). Lewis (1982b) again notes the importance of elevation but offers no specific guidelines beyond

those of Pulver (1976) and the data of Goforth and Thomas (1980) indicating higher survival of planted red mangroves above mean sea level.

This lack of specificity and errors in interpreting data has led to the incorrect conclusion by many that mangroves could be successfully planted anywhere within the intertidal zone. Good experimental evidence which establishes the best zone of planting is rare. Stephen (1984) (Figure 5) published the first data clearly showing that at the specific site location examined (Naples, Florida), the optimum tidal elevation of planted red mangroves was +0.4 m NGVD, and that volunteer black mangroves were abundant only above an elevation of +0.4 m NGVD. These data are further supported by the previously published elevation range information of Detweiler et al. (1976) from Tampa Bay, where the mean elevation of red mangroves naturally colonizing a disturbed area was +0.3 m NGVD. For white mangroves it was also +0.3 m NGVD and for black mangroves it was +0.4 m NGVD. Elevations of mangroves in an undisturbed area were very similar. Provost (1973, 1976) also emphasized the normal occurrence of tidal plants in the upper tidal range. Beever's (1986) recommended tidal ranges for planted mangroves correctly start at mean high water (about +0.3 m NGVD) but extend too high (up to +0.9 m NGVD).

Similar work is currently underway for an 80-hectare mangrove mitigation project in Broward County on Florida's east coast (Mangrove Systems, The agreed target elevation for Inc. 1987). excavation areas, in order to encourage red mangrove establishment, was +0.2 m NGVD. Ongoing experimental work indicates that a range of elevations between +0.3 and +0.5 m NGVD is more appropriate (Mangrove Systems, Inc. 1987). The inappropriate +0.2 m NGVD tidal elevation had been written into permits issued by the Florida Department of Environmental Regulation and the U.S. Army Corps of Engineers (FDER #060942909, COE #84J-2528) in spite of evidence provided by the author during permit drafting indicating that such an elevation was too low for optimum mangrove growth. Based on the experimental work cited above, the regulatory agencies agreed (in 1987) to allow modification of the permit to provide for excavation of uplands to a range of elevations between +0.3 m and +0.4 m NGVD for natural mangrove seedling recruitment. If such natural recruitment does not result in the presence of one mangrove seedling for each 4 square meters (2 m centers) over at least 50% of the area within a year; then actual planting of mangroves must take place in the bare areas. Based on the natural colonization rates observed in the test plot area (Figure 6), this density should be achieved within the allowed one year from excavation.

Salt marsh vegetation occurs throughout a tidal range similar to that of mangroves. Planted smooth cordgrass will survive and expand at a slightly



 $\mathcal{L}_{2}^{(1)} \mathcal{L}_{2}^{(1)} \mathcal{L}_{2}^{(1)} \mathcal{L}_{2}^{(1)} \mathcal{L}_{2}^{(1)}$

Figure 5. Mangrove occurrence and height related to tidal elevations (datum NGVD). From Stephen (1984).



Figure 6. Volunteer mangrove colonization 8 months after site excavation in West Lake, Broward County, Florida.

lower elevation than mangroves (+0.2 m NGVD) and is commonly found growing in deeper water in front of a mangrove fringe (Lewis 1982a). It will not survive planting at 0.0 NGVD as stated by Beever (1986).

No Provision for Slope and Drainage

It has been common practice in the past to design sites to be graded to specified elevations as flat, uniform areas. The normal vagaries of excavation often leave pockets at lower elevations within which tidal waters stand after the tide recedes. These undrained areas are typically difficult to plant, and volunteer seedlings do not survive, probably because of hypersalinity due to evaporation and high water temperatures.

For these reasons, all sites should be designed with a positive slope towards open tidal waters, and drainage ditches or swales should be placed at regular intervals to eliminate stagnant pockets. An added benefit of ditches or swales is that they provide access routes for forage fish species such as <u>Cyprinodon</u> and <u>Fundulus</u>. These are important as wading bird food supplies and serve as links in the mangrove food chain as prey species for larger commercially and recreationally important fishery species such as snook, tarpon, redfish, and spotted seatrout.

The value of these tidal streams is being tested by the National Marine Fisheries Service with paired plots of smooth cordgrass, half with and half without tidal streams. The utilization of these areas by fish will be compared. Minello et al. (1987) have recommended the addition of such access channels to restoration/creation projects based on their work in Texas. Unfortunately, the Florida Department of Environmental Regulation's draft mitigation technical manual (Beever 1986) does not recognize slope and drainage as significant factors in wetlands creation and restoration.

<u>Nurserv-Grown Plant Materials Not</u> <u>Properly Acclimated to Site Conditions</u>

Although both mangroves (Teas 1977) and smooth cordgrass (Garbisch et al. 1975) can be grown in freshwater, the direct planting of freshwater nursery material in areas where the salinity exceeds 15 ppt is not recommended. Prior acclimation of the nursery stock to water with gradually increasing salinities should occur over a period of several weeks.

Another problem is the use of plant materials from a different ecological zone. McMillan (1975) has reported on the different tolerances to cold of black mangroves from different latitudes. The differences are such that some strains survive a given low temperature, while others do not. Clearly, plant materials should come from stock native to the region.

Human Impacts

Humans can cause intentional and unintentional direct damage to installed plant materials or indirect damage due to the creation of footpaths or off road use by 4-wheel drive vehicles. Teas (1977) and Alleman (1982) report problems with vandalism, and the author has observed similar problems at restoration sites in urbanized areas. Provision for fences, locked gates, or natural water barriers should be made in such areas.

DESIGN OF CREATION/RESTORATION PROJECTS

PRECONSTRUCTION CONSIDERATIONS

Location

The location of a potential site is important because of three considerations: logistics, cost, and habitat value.

Logistically, sites accessible by land are easier (and cheaper) to build and monitor than those only accessible by water. They are accessible year-round, while bad weather may increase costs associated with sites accessible only by water. The cost of a project is directly related to accessibility by the necessary heavy equipment and personnel. Land-accessible sites where excavation is necessary can cost as much as \$62,000/ha to construct and plant. Costs can double or triple where only water access is available.

Sites where freshwater drainage is sufficient to produce reduced salinities in the created/restored wetland may be preferable, if the goal is to produce oligohaline estuarine nursery habitat.

Site Characteristics

Exposure to Waves--

As discussed in the section on reasons for success/failure, excessive wave energy is a common problem with survival of planted mangroves. Savage (1972) suggested that black mangroves may be more suitable than other species for controlling erosion, but no experimental evidence exists to support this hypothesis. If mangroves are the desired species, the construction of linear breakwaters or planters (Figure 4) can reduce the wave energy enough to allow plant survival. There are no published maximum fetch values for successful unprotected mangrove plantings, although Goforth and Williams (1984) describe three sites with varying degrees of exposure, and note greater success at a protected site than at an exposed one.

For tidal marsh plantings, the general guidelines of Knutson et al. (1981) and Broome (this volume) as to site selection for plantings of smooth cordgrass can be used in Florida until more specific information is available.

Tidal Range and Planned Elevation of Planting--

As described, studies have shown that the optimum planting range for both mangroves and tidal marsh plants is 1) similar to their natural range of elevations, and 2) generally falls between +0.3 m and +0.6 m NGVD in most of Florida. Local variations of tidal amplitude and type (Figure 7) are sufficiently significant to require confirmation of the range of elevation occupied by fully grown representatives of the plant species in question as close to the proposed creation/ restoration site as possible. Even then, it is best to be conservative in designing planting elevations. The lowest and highest points should be disregarded and only the middle range used. When any doubt exists, a test program similar to that of Mangrove Systems, Inc. (1987) should be instituted prior to specifying the target elevations.

Also as noted, the site should not be of uniform elevation. A design slope with drainage features (access channels) is a key to an ecologically functional project.

Salinity--

Interstitial salinities above 90 ppt are lethal to mangroves (Cintron et al. 1978). These conditions are likely to arise if proper drainage is not provided and standing pools of shallow tidal waters occur on site. Also, if the elevation of the site is such that only spring tides flood it once or twice a month, a salt barren may result due to high interstitial salinities. Based on the data of Detweiler et al. (1976), an elevation of $\pm 0.8 \pm 1.0$ m NGVD would probably result in such conditions. Beever's (1986) recommendations for black mangrove plantings at MHW ± 0.3 m and white mangroves at MHW ± 0.6 m (assuming MHW at ± 0.5 m NGVD) are thus too high.

Another important aspect of salinity is the ecological importance of lower salinity (oligonaline) wetlands, as previously discussed. If such a habitat is planned, careful review of salinity data is essential to ensure that target salinities result in the oligonaline wetland.

Shading--

Existing terrestrial vegetation that causes shading can create problems when attempting to stabilize shorelines by planting native vegetation. In much of Florida, the introduced exotics Brazilian pepper (<u>Schinus terebinthifolius</u> Raddi) and Australian pine (<u>Casuarina equisetifolia</u> Forst) occupy disturbed shorelines. These exotics can cut off the light needed by volunteer propagules, preventing their colonization of shoreline areas. Courser and Lewis (1981) describe a successful shoreline stabilization program involving removal of Brazilian pepper.

CRITICAL ASPECTS OF THE PROJECT

Timing of Construction

For all plant materials except mangrove propagules, the optimum installation period is April through mid-June. The availability of red mangrove propagules in the numbers needed typically limits the window of planting from mid-August to mid-October. Sites being prepared to accept volunteer mangrove propagules also need to be planned for completion around this time period. Red mangrove propagules cannot be successfully stored in a dormant condition and therefore must be planted immediately after collection.

These requirements dictate that creation/ restoration sites requiring construction need to be planned for completion prior to the planting window. In addition, orders for nursery-grown plants need to be placed far enough in advance to allow for proper growth (120 days in the winter, 60 days in the summer). A "glitch factor" of at least 30 days should be factored into any construction and planting plan. A routine problem with success in creation/restoration plans is the completion of site preparation outside the optimum planting window.

Pre-Construction Quality Control

Even when accurate plans are prepared, actual site construction may not achieve the required tolerances. It is important that an as-built survey be completed before construction equipment is moved off site, so that corrections can be made quickly and inexpensively. Returning equipment to the site often produces delays, if the equipment can be brought back at all. A quick inspection of the site to check for proper drainage can be accomplished by simply watching the tide rise and fall across the site.

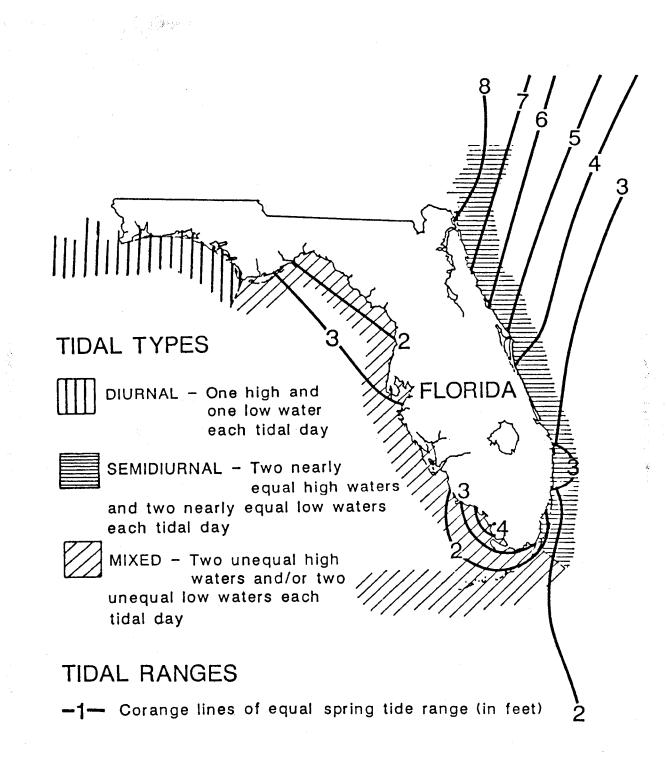


Figure 7. Tidal ranges and types in Florida. Modified from Fernald (1981).

Substrate

At a minimum, the substrate composition should be verified by simple soil auger checks. If rock or clay layers are encountered at the proposed excavation depth, the site may be unacceptable.

The need to add fertilizer to improve plant survival and growth has not been adequately tested in Florida. The general guidelines of Woodhouse and Knutson (1982) and Broome (this volume) should be used when deciding whether to use fertilizers in tidal marsh plantings. Fertilizers appear to be particularly useful in plantings on exposed shorelines where rapid growth is desirable to minimize vulnerability of new plants to wave action.

The value of adding fertilizer to mangrove plantings is not well documented. Zuberer (1977) documents the presence of nitrogen fixation activity in the roots of mangroves, while Reark (1983) argues that fertilizers were essential to the successful outcome of his project. Teas (1977) states that "Nursery mangroves of all three species were found to respond to fertilizer. Because open-water fertilization is ordinarily not practical, pre-transplanting fertilization may prove useful." (p. 56). Reark (1984) describes the addition of a soluble fertilizer to nursery-grown mangroves, but there were no controls. In fact, no controlled experimentation has been reported to demonstrate any value of added fertilizer, although Snedaker (University of Miami pers. comm.) describes experimental use of fertilizer (Agriform) on marginal sites with better survival rates.

Plant Material

Four types of mangrove plantings are available: propagules, 1-2 year old seedlings, 3-5 year old nursery-grown trees, and field-collected transplants. The 1-2 year old seedlings are most often recommended or required as plant material. They are grown from propagules harvested in the wild. In fact, Beever (1986) recommends using only one year old (one foot minimum height) nursery grown seedlings, with no reference to other plant materials.

The direct installation of red mangrove propagules (Figure 8) has been popular due to low cost and general success in protected sites. Goforth and Thomas (1980) compared red mangrove propagules and field-dug seedlings 12 to 18 months old. At the end of five years, "survival of transplanted seedlings was no more successful than that of propagules" while "the average vertical growth of seedlings ... was significantly (p<0.001) less than propagules" (p. 221). Stephen (1984) reports 97% survival of planted red mangrove propagules after 8 months at a large project in Naples, Florida. Direct installation of propagules of the other three species is not practical due to their need to shed a pericarp and rest on the surface of a damp substrate for several days prior to anchoring. Broadcasting of these propagules might be successful in some projects, but Lewis and Haines (1981) report low overall successful anchoring of broadcast propagules.

The use of larger plant materials greatly increases the cost of a project (Teas 1977, Lewis 1981) and should be used only where absolutely necessary. Goforth and Thomas (1980) note that in exposed sites, transplanted 2-3 year old trees are the only successful plant material. Teas (1977) reports that all attempts to transplant large (6 m tall) mangroves failed. However, Gill (1971) reported transplanting red mangroves up to 6.5 m in height that Carlton (1974) indicates had high survival. Pulver (1976) provides guidelines for the transplanting of mangroves up to 2 m tall and reports good success.

Finally, there may be instances in which no installation of mangrove plant materials is necessary if volunteer floating propagules are numerous. The largest (80 ha) mangrove restoration project in Florida was designed to require no installed mangroves at all, and preliminary testing appears to confirm the success of this technique where the natural floating propagules are sufficiently available (Figure 6; Mangrove Systems, Inc. 1987). Given the limited availability of funds for restoration, the elimination of planting could provide extra money for more excavation and restoration of larger areas. However, each site has unique characteristics that require pilot projects to confirm the utility of this alternative.

Tidal marsh plant materials available in Florida include field-dug bare root units and plugs, and cultivated 2" pots. Unlike the situation farther north, seeds of the most frequently used species, smooth cordgrass, have not been available in large numbers in Florida due to insect and fungal damage to seed heads (Lewis, pers. obs.). Future work may reveal a viable source but one does not now exist.

Woodhouse and Knutson (1982) and Broome (this volume) provide details of cultivation of nursery units and use of bare root and plug units of smooth cordgrass that are generally applicable in Florida. Hoffman et al. (1985) describe specific projects in the Tampa Bay area in more detail.

Lewis (1983) describes one of the few projects attempting to restore a black needlerush marsh. In areas where the elevations were correct, transplanted 15 cm plugs of needlerush were generally successful. Where elevations were too low, competition from white mangrove volunteers resulted. Where elevations were too high, transplants died and more salt-tolerant (salt



Figure 8. Red mangrove (<u>Rhizophora mangle</u>) propagule.

barren) types of vegetation appeared. Needlerush is slower to expand than smooth cordgrass and when installed on one meter centers, appears to require 3-5 years to produce a closed stand.

Other species often transplanted in specific projects include leather fern and sawgrass. These are used in oligohaline situations. Leather fern can be transplanted well as plugs, but not as cut stems, as described by Beever (1986, p. 7). Sawgrass is available from some nurseries as cultivated units but is most often dug from the wild. Bare root units have exhibited poor survival in oligohaline environments, and plugs of 3-5 intact shoots with soil cores are recommended.

Introduction of Fauna

The establishment of a new faunal community in a created/restored system connected to tidal waters has historically been left to incidental movement of individual organisms with plant material, the natural settlement of planktonic life forms that become sessile, epibenthic or infaunal after metamorphosis (meroplankton), and the immigration of fauna, particularly fish, from adjacent wetlands. There is no evidence that active introduction of fauna would accelerate the colonization process, but controlled experimentation to answer this question has not been carried out. Based only on personal observations, the author sees no obvious need to introduce fauna because natural colonization of created/restored systems appears to be quite rapid. Nonetheless, good experimental evidence should be generated to confirm this conclusion.

Buffers. Protective Structures

Beever (1986) recommends that a buffer zone equivalent to the width of the planted area be cleared of exotic species. The author's experience has been that rapid invasion by these species will occur and that such a buffer zone, if not maintained free of exotics, will cease to be a buffer within five to ten years. In addition to clearing the leaves and stems of exotic plants, creation of a buffer zone should include destruction of the root systems with a systemic herbicide (e.g., Garlon IV) and the planting of native vegetation such as wax myrtle (Myrica cerifera L.) and marsh elder (Iva frutescens L. and Iva imbricata Walt.) to outcompete invading exotics. It is not the width of the buffer zone but the intensity of maintenance that will prevent invasion of exotics.

Foot traffic and vehicle access problems have been previously noted as problems. If a site is in an urban area where public access can be expected, the site should be fenced and legally posted.

Long Term Management

Control of exotics over the long term will require implementation of a control program as outlined above. Ownership changes are common over the long term. Future threats to restored/created sites from such changes are addressed in Florida by the routine requirement of conservation easements. The property owner retains title to the land but restricts the future use of the property by a county recorded easement. Fee simple transfer of ownership to the state is also possible for that portion of the property not needed for development.

MONITORING

What to Monitor and How

Prior to implementing a monitoring program, it is essential that measurable goals be defined. The goals should be reasonable and based on published literature values of parameters or on values reported in monitoring reports readily available to all parties. Because of the haphazard nature of the methods of obtaining and reporting data on wetlands in Florida, it is virtually impossible to utilize criteria for determining success much beyond percent survival, growth measurements, and areal cover measurements. This should improve as more data are obtained and centralized for review.

Problems with efforts to apply more specific criteria are illustrated by a target goal of specific numbers of invertebrate species and their density in a created/restored wetland. Baseline data from tidal wetlands in Florida is minimal and thus defining a criterion such as 30,000 organisms/m² as "successful" is impossible. An alternative is the comparison of a control wetland to the created/restored one. However, due to natural variations in wetlands that appear identical to an observer, variances in faunal densities as great as 50% are not uncommon. The Florida Department of Environmental Regulation's new mitigation rule establishes the use of "reference" wetlands for comparison with wetlands created/restored to meet mitigation needs. Numerical criteria of similarity have deliberately been omitted from the rule after attempts to include them received strong criticism in public hearings. Only by careful study of existing created/restored wetlands in comparison with adjacent control areas can any general criteria be established. Because this has not been done in Florida, we must work with what we have until such data is available.

What do you monitor and how? First, it is important to describe in detail, using maps and photographs, what was done at the site. How big was it? What were the slopes and elevations? What tidal benchmark was used? What types and numbers of plants were installed, and where and when? As a result of normal construction problems, the as built specifications are frequently not the same as specified in the permit. Thus, a "time zero" report detailing exactly what was done when and where is essential.

Second, some sampling regime needs to be established that will be repeated over a period of time. The typical standard for tidal marsh systems is quarterly sampling for two years. This results in reports issued at time zero (completion of construction and planting), 3, 6, 9, 12, 15, 18, 21 and 24 months for a total of nine reports. Longer times may be required for monitoring forested wetlands; a five-year minimum is recommended, and sampling intervals may lengthen as the monitoring period increases.

Third, a sampling program involving either pre-established plots or random plots determined at each monitoring inspection needs to be described and justified. Broome (this volume) supports stratified random sampling with sampling in each elevation zone. The sampling program should begin at the completion of construction and/or planting (time zero).

Fourth, each sampling should include photographs taken from the same position and angle during each monitoring episode to illustrate to the report reviewer what is happening at the site (Figure 9).

Finally, the last report should summarize all the results with appropriate graphs, and compare the results with 1) the previously established goals, and 2) literature values of parameters measured.

This monitoring program is most easily accomplished by making it a condition of the permit and requiring the permittee to pay for it. Few regulatory agencies have the staff or funds to conduct detailed compliance monitoring themselves. Simply inspecting the site once or twice during the life of the permit is an accomplishment for agency personnel, and the reports with photographs are an important compliance monitoring tool.

With regard to the parameters to be measured, percent survival of installed plant materials and/or volunteer recruitment within plots should be measured and extrapolated to describe the conditions across the surface of the created/restored area. Sample plots are important because, except in small planting areas, counting hundreds or thousands of units individually can be tedious, expensive, and error-prone. One meter square plots are typically sufficient for tidal marsh plantings. Four meter square (2 m x 2 m) plots may be better for tree species. The absolute number of plots will depend on site size; Broome (this volume) suggests fifteen as a minimum.

Each planting unit or volunteer in the plot should be measured for height and the percent cover in the plot estimated. If random units are chosen each time for measurement, a quadrat can be centered over them for measurement. For herbaceous species like smooth cordgrass, culm (stem) density can be measured using 10 cm x 10 cm quadrats. For mangroves, plant height and prop root or pneumatophore number can be noted.

Above-ground and below-ground biomass of herbaceous species can be measured by clipping at ground level, taking core samples, and separating out plant material for drying and weighing (see Broome, this volume). It is not practical to measure biomass of mangroves because this involves destructive sampling and loss of planting units.

Percent survival alone should not be the sole criterion of success. Low percent survival of rapidly expanding smooth cordgrass units may still provide 100% cover of the desired area. With mangroves, mortality of young plants is normal with competition. Pulver (1976) measured the density of mangroves in natural forests and found that as the stand height (and age) increased, the number of

A В **T** 64 2

Figure 9. Time sequence photographs of a planted smooth cordgrass marsh on a dredged material island (Sunken Island Extension) in Tampa Bay, Florida. A - time zero; B - 12 months.

A States of the second second




Figure 9. C - 24 months; D - 84 months, showing mangrove invasion of marsh.

trees decreased. For example, the mean density of red mangroves decreased from 26.8 trees/m² for 1.2 m tall trees to 8.3 trees/m² for 1.9 m tall trees. This represents a survival rate of only 31%. Would that be called "successful" in a created/restored system?

Percent cover should supplement percent survival as a measurement of expansion of leaf area. Combined with growth and stem density measurements, it provides a good indication of whether a system is healthy and expanding in plant height and cover. Data are generally absent on good rates of growth and coverage, but Lewis and Crewz (in prep.) will provide some typical target values.

Faunal sampling in created/restored systems is more of an art than a science at present. A number of studies are underway in created/restored tidal wetland systems in Florida, under the auspices of the National Marine Fisheries Service (Beaufort, North Carolina), U.S. Army Corps of Engineers Waterways Experiment Station (Vicksbug, Mississispi) and Florida Department of Natural Resources (St. Petersburg). None of the results have been published at this time. Readers are encouraged to contact these agencies directly for updated publications on the subject.

Mid-Course Corrections

If, during the course of monitoring, it becomes

obvious that project goals will not be met, there are two choices. One is to determine the cause of the problem and to correct it. It may be elevation, drainage, source of plant materials, etc. The other choice is to evaluate the habitat value of the system as it exists, and determine if that is sufficient to satisfy regulatory agencies. It is possible that the wetland was a failure but the project was otherwise successful. Dial and Deis (1986) describe a mitigation site on Tampa Bay where plant survival was less than 10%, yet the authors state that "the combination of mangrove, S. alterniflora, shallow subtidal and intertidal habitats ... supported the most diverse assemblages of birds observed during this study" (p. 34). In this case, the state regulatory agency decided not to require any modification of the site to improve plant survival. But when a mitigation project fails to meet specified goals, an agency may require additional creation/ restoration at another site to compensate for the lost habitat values.

If the first course of action is taken, the cost of the modifications may cause the permittee to challenge the regulatory agency's right to ask for changes in a plan it originally approved. Such questions have been raised in the case of unsuccessful creation/restoration attempts in Florida and usually, the agency has acquiesced. Careful preparation of permit conditions to provide for mid-course corrections is essential.

INFORMATION GAPS AND RESEARCH NEEDS

Centralized Data Bank

As has been stated, Lewis and Crewz (in prep.) note that the lack of a centralized database concerning historical as well as current creation/restoration projects usually hamper data analyses, and prevents comparisons of projects.

Although the Florida Department of Environmental Regulation has maintained a computerized permit tracking system for a number of years, the system has not historically recorded data on creation/restoration projects. Changes in the data entry format are now being implemented that will include a description of permit This will help provide a requirements. creation/restoration database over time, but compliance monitoring data and monitoring reports by the permit applicant will still be filed as before, at regional offices. Retrieval of this data may still be a significant problem. Equally important is the lack of data concerning previously permitted creation/restoration projects. No plans are underway to add this information to the new system, thus limiting retrieval of information about

older projects, some now ten years old.

<u>Natural Propagule Recruitment versus</u> <u>Planting or Transplanting</u>

The natural recruitment rates, survival and growth of volunteer propagules needs to be tested against various sizes and densities of installed plant materials to determine the optimum densities needed for certain target coverage rates and habitat utilization. For example, it has been assumed that volunteer mangrove propagule recruitment could not match the growth or success rates of planted nursery-grown mangroves. With costs of \$1,000 to \$200,000 per hectare for planted mangroves (Teas 1977, Lewis 1981), significant savings could occur if natural recruitment proved effective. With limited public funds available for habitat restoration, the cost-effectiveness of particular plant materials needs to be documented.

Transplanting Larger Mangroves

As noted, the success of transplanting larger (>2 m tall) mangroves has generally not been good. The

salvage of larger mangroves destined for destruction might prove valuable if larger trees could be moved successfully.

<u>Comparable Growth Rates of Mangrove</u> <u>Propagules and Seedlings</u>

Is it necessary to plant 1-2 year old nursery-grown seedlings in order to achieve more rapid cover, or will natural propagule recruitment, or planted or broadcast propagules, achieve equivalent growth? The previously described data of Goforth and Thomas (1980) needs amplification.

Rate of Faunal Recruitment

A comparison of sites of different ages in a synoptic manner is needed to determine how rapidly faunal recruitment takes place, and whether supplementing the process is necessary.

Functional Equivalency

A multi-parameter comparison of created/

restored systems with several natural areas is needed to determine which functional values (habitat, water quality, primary production, etc.) can be re-established, and over what time frame.

Regional Creation/Restoration Plans

Wetland creation and/or restoration need to be examined in the context of the regional ecosystem, with the possible outcome that out-of-kind or off-site creation/restoration may be deemed acceptable due to the regional loss and scarcity of a distinct habitat type such as oligohaline marshes. A regional approach would also be useful in designing mitigation banks.

ACKNOWLEDGEMENTS

Portions of this chapter were developed under the auspices of the Florida Sea Grant Program with support from the National Oceanic and Atmospheric Administration, Office of Sea Grant, U.S. Department of Commerce, Grant No. R/C-E-24.

LITERATURE CITED

- Alleman, R.W. 1982. Biscayne Bay: A Survey of Past Mitigation/Restoration Efforts. Department of Environmental Resources Management, Dade County, Florida.
- Anonymous. 1984. Now you see it ... Fla. Naturalist, Fall 1984:16-17.
- Autry, A.S., V. Stewart, M. Fox, and W. Hamilton. 1973. Progress report: mangrove planting for stabilization of developing shorelines. <u>Q. J. Fla. Acad. Sci</u>. 36 (Suppl. to No. 1):17 (abst).
- Bailey, R.G. 1978. Ecoregions of the United States. U.S. Forest Service, Ogden, Utah.
- Banner, A. 1983. Florida Keys environmental mitigation trust fund, p. 155-165. In F.J. Webb, Jr. (Ed.), Proc. 9th Ann. Conf. Wetlands Restoration and Creation. Hillsborough Community College, Tampa, Florida.
- Beever, J.W. 1986. Mitigative Creation and Restoration of Wetland Systems--A Technical Manual for Florida. Draft Report. Florida Dept. of Environmental Regulation, Tallahassee, Florida.
- Cammen, L.M. 1976. Microinvertebrate colonization of <u>Spartina</u> marsh artificially established on dredge spoil. <u>Est. Coast. Mar. Sci</u>, 4(4):357.
- Cammen, L.M., E.D. Seneca, and B.J. Copeland. 1976. Animal Colonization of Salt Marshes Artificially Established on Dredge Spoil. U.S. Army Corps of Engineers TP 76-7. U.S. Army Coastal Engineering Research Center, Fort Belvoir, Virginia.
- Carlton, J. 1974. Land building and stabilization by mangroves. <u>Environ. Conserv</u>, 1(4):285-294.

- Cintron, G., A.E. Lugo, D.J. Pool, and G. Morris. 1978. Mangroves of arid environments in Puerto Rico and adjacent islands. <u>Biotropics</u> 10:110-121.
- Courser, W.K. and R.R. Lewis. 1981. The use of marine revegetation for erosion control on the Palm River, Tampa, Florida, p. 125-136. In D.P. Cole (Ed.), Proc. 7th Ann. Conf. Restoration and Creation of Wetlands. Hillsborough Community College, Tampa, Florida.
- Cowardin, L.M., V. Carter, F.G. Golet, and E.T. LaRoe. 1979. Classification of Wetlands and Deepwater Habitats of the United States. U.S. Fish Wildl. Serv., FWS/OBS-79/31.
- Davis, J.H. 1940. The Ecology and Geologic Role of Mangroves in Florida. Pps. from the Tortugas Lab., Vol. 32. Carnegie Inst. Wash. Pub. NN517.
- Department of Environmental Resources Management. 1985. Biscayne Bay Today--A Summary of its Physical and Biological Characteristics. Metro-Dade County, Miami, Florida.
- Detweiler, T.E., F.M. Dunstan, R.R. Lewis, and W.K. Fehring. 1976. Patterns of secondary succession in a mangrove community, Tampa Bay, Florida, p. 52-81. In R.R. Lewis (Ed.), Proc. 2nd Ann. Conf. Restoration of Coastal Vegetation in Florida. Hillsborough Community College, Tampa, Florida.
- Dial, R.S. and D.R. Deis. 1986. Mitigation Options for Fish and Wildlife Resources Affected by Port and Other Water Dependent Developments in Tampa Bay, Florida. U.S. Fish Wildl. Serv. Biol Rep. 86(6).
- Drew, R.D. and N.S. Schomer. 1984. An Ecological Characterization of the Caloosahatchee River/Big

Cypress Watershed. U.S. Fish Wildl. Serv., FWS/OBS-82/58.2.

- Durako, M.J., J.A. Browder, W. L. Kruczynski, C.B. Subrahmanyam, and R.E. Turner. 1985. Salt marsh habitat and fishery resources of Florida, p. 189-280. In W. Seaman, Jr. (Ed.), Florida Aquatic Habitat and Fishery Resources. Fla. Chapter, American Fisheries Society, Kissimmee, Florida.
- Fernald, E.A. (Ed.). 1981. Atlas of Florida. Florida State University Foundation, Inc. Tallahassee, Florida.
- Fernald, E.A. and D.J. Patton (Eds.). 1984. Water Resources Atlas of Florida. Florida State University Foundation, Inc. Tallahassee, Florida.
- Garbisch, E.W., Jr., P.B. Woller, and R.J. McCallum. 1975. Salt Marsh Establishment and Development. U.S. Army Engineer Coastal Engineering Research Center Tech. Mem. no. 52. Fort Belvoir, Virginia.
- Gill, A.M. 1971. Mangroves--is the tide of public opinion turning? <u>Fairchild Trop. Gard</u>. Bull. 26(2):5-9.
- Gill, A.M. and P.B. Tomlinson. 1969. Studies on the growth of red mangrove (<u>Rhizophora mangle</u> L.): 1. Habitat and general morphology. <u>Biotropica</u> 1(1)1-9.
- Gilmore, R.G., C.J. Donohoe, and D.W. Cooke. 1983. Observations on the distribution and biology of east-central Florida populations of the common snock, <u>Centropomus undecimalis</u> (Bloch). <u>Fla. Scientist</u> 46:313-336.
- Goforth, H.W. and J.R. Thomas. 1980. Planting of red mangroves (<u>Rhizophora mangle</u> L.) for stabilization of marl shorelines in the Florida Keys, p. 207-230. In D.P. Cole (Ed.), Proc. 6th Ann. Conf. Restoration and Creation of Wetlands. Hillsborough Community College, Tampa, Florida.
- Goforth, H.W. and M. Williams. 1984. Survival and growth of red mangroves (<u>Rhizophora mangle</u> L.) planted upon marl shorelines in the Florida Keys (a five year study), p. 130-148. In F.J. Webb, Jr. (Ed.), Proc. 10th Ann. Conf. Wetlands Restoration and Creation. Hillsborough Community College, Tampa, Florida.
- Hannan, J. 1976. Aspects of red mangrove reforestation in Florida, p. 112-121. In R.R. Lewis (Ed.), Proc. 2nd Ann. Conf. Restoration of Coastal Vegetation in Florida. Hillsborough Community College, Tampa, Florida.
- Hoffman, W.E., M.J. Durako, and R.R. Lewis. 1985.
 Habitat restoration in Tampa Bay, p. 636-647. In S.F. Treat, J.L. Simon, R.R. Lewis, and R.L. Whitman, Jr. (Eds.), Proc. Tampa Bay Area Scientific Information Symposium [May 1982]. Burgess Publishing Co., Minneapolis, Minnesota.
- Hoffman, W.E. and J.A. Rodgers. 1981a. A cost/benefit analysis of two large coastal plantings in Tampa Bay, p. 265-278. In D.P. Cole (Ed.), Proc. 7th Ann. Conf. Wetlands Restoration and Creation. Hillsborough Community College, Tampa, Florida.
- Hoffman, W.E. and J.A. Rodgers. 1981b. Cost-benefit aspects of coastal vegetation establishment in Tampa Bay, Florida. <u>Env. Conserv.</u> 8(1):39-43.

- Kinch, J.C. 1976. Efforts in marine revegetation in artificial habitats, p. 102-111. In R.R. Lewis (Ed.), Proc. 2nd Ann. Conf. Restoration of Coastal Vegetation in Florida. Hillsborough Community College, Tampa, Florida.
- Knutson, P.L., R.A. Brochu, W.N. Seelig, and M. Innskeep. 1982. Wave damping in <u>Spartina alterniflora</u> marshes. <u>Wetlands</u> 2:87-104.
- Knutson, P.L., J.C. Ford, M.R. Innskeep, and J. Oyler. 1981. National survey of planted salt marshes (vegetative stabilization and wave stress). <u>Wetlands</u> 1:129-157.
- Kruczynski, W.L. 1982. Salt marshes of northeastern Gulf of Mexico, p. 71-87. In R.R. Lewis (Ed.), Creation and Restoration of Coastal Plant Communities. CRC Press, Boca Raton, Florida.
- Lewis, R.R. 1981. Economics and feasibility of mangrove restoration, p. 88-94. In P.S. Markpouts (Ed.), Proc. U.S. Fish Wildl. Serv. Workshop on Coastal Ecosystems of the Southeastern United States. Washington, D.C.
- Lewis, R.R. 1982a. Low Marshes, Peninsular Florida, Ch. 7, p. 147-152. In R.R. Lewis (Ed.), Creation and Restoration of Coastal Plant Communities. CRC Press, Boca Raton, Florida.
- Lewis, R.R. 1982b. Mangrove forests, Ch. 8, p. 154-171. In R. R. Lewis (Ed.), Creation and Restoration of Coastal Plant Communities. CRC Press, Boca Raton, Florida.
- Lewis, R.R. 1983. Restoration of a needlerush (Juncus <u>memerianus</u> Scheele) marsh following interstate highway construction. II. Results after 22 months, p. 69-83. In F.J. Webb, Jr. (Ed.), Proc. 9th Ann. Conf. Restoration and Creation of Wetlands. Hillsborough Community College, Tampa, Florida.
- Lewis, R.R. and D. Crewz. In preparation. An Analysis of the Reasons for Success and Failure of Attempts to Create or Restore Tidal Marshes and Mangrove Forests in Florida. Florida Sea Grant, Univ. of Florida, Gainesville, Florida.
- Lewis, R.R. and F.M. Dunstan. 1976. Possible role of <u>Spartina alterniflora</u> Loisel. in establishment of mangroves in Florida, p. 81-100. In R.R. Lewis (Ed.), Proc. 2nd Ann. Conf. Restoration of Coastal Vegetation in Florida. Hillsborough Community College, Tampa, Florida.
- Lewis, R.R., R.G. Gilmore, D.W. Crewz, and W.E. Odum. 1985. Mangrove habitat and fishery resources of Florida, p. 281-336. In W. Seaman, Jr. (Ed.), Florida Aquatic Habitat and Fishery Resources. Fla. Chapter, American Fisheries Society. Kissimmee, Florida.
- Lewis, R.R. and K.C. Haines. 1981. Large scale mangrove planting on St. Croix, U.S. Virgin Islands: second year, p. 137-148. In D.P. Cole (Ed.), Proc. 7th Ann. Conf. on Restoration and Creation of Wetlands. Hillsborough Community College, Tampa, Florida.
- Lewis, R.R., C.S. Lewis, W.K. Fehring, and J.R. Rodgers. 1979. Coastal habitat mitigation in Tampa Bay, Florida, p. 136-149. In W.C. Melander and G.A. Swanson (Eds.), Proc. of the Mitigation Symposium.

General technical report RM-65. U.S. Dept. of Agriculture, Fort Collins, Colorado.

- Lot-Hergueras, A., C. Vazques-Yanes, and F. Menendez L. 1975. Physiognomic and floristic changes near the northern limit of mangroves in the Gulf coast of Mexico, p. 52-61. In G. Walsh, S. Snedaker, and H. Teas (Eds.), Proc. Int. Symp. Biol. Management of Mangroves. Inst. Food. Agr. Sci., Univ. of Florida, Gainesville.
- Lugo, A.E. and C. Patterson-Zucca. 1977. The impact of low temperature stress on mangrove structure and growth. <u>Trop. Ecol</u>, 18:149-161.
- MacNae, W. 1968. A general account of the fauna and flora of mangrove swamps and forests in the Indo-Western Pacific region. <u>Adv. Mar. Biol.</u> 6:74-270.
- Mangrove Systems, Inc. 1987. Test Area Monitoring Report no. 3. Quarter III. [West Lake Mitigation Project]. Report to Broward County Parks and Recreation Department, Ft. Lauderdale, Florida.
- McMillan, C. 1975. Adaptive differences to chilling in mangrove populations, p. 62-68. In G. Walsh, S. Snedaker, and H. Teas (Eds.), Proc. Int. Symp. Biol. Management of Mangroves. Inst. Food Agr. Sci., Univ. of Florida, Gainesville.
- McMillan, C. and C.L. Sherrod. 1986. The chilling tolerance of black mangrove, <u>Avicennia germinans</u>, from the Gulf of Mexico coast of Texas, Louisiana and Florida. <u>Contr. Mar. Sci</u>, 29:9-16.
- Minello, T.J., R.J. Zimmerman, and E.F. Klima. 1987. Creation of fishery habitat in estuaries, p. 106-120. In M. C. Landin and H.K. Smith (Eds.), Beneficial Uses of Dredged Material. Tech. Rep. D-87-1, U.S. Army Engineer Waterways Experiment Station, Vicksburg, Mississippi.
- Odum, W. E., C.C. McIvor, and T.J. Smith III. 1982. The Ecology of the Mangroves of South Florida: A Community Profile. U.S. Fish Wildl. Serv., Office of Biol. Services. FWS/OBS-81/24. Washington, D.C.
- National Wetlands Newsletter, 8(5), 1986. Environmental Law Institute, Washington D.C.
- Powell, G.V.N. 1987. Habitat use by wading birds in a subtropical estuary: implications of hydrography. <u>The</u> <u>Auk</u> 104:740-749.
- Provost, M.W. 1973. Mean high water mark and use of tidelands in Florida. Fla. Scientist 36(1):50-66.
- Provost, M.W. 1976. Tidal datum planes circumscribing salt marshes. <u>Bull. Mar. Sci</u>. 26(4):558-563.
- Pulver, T.R. 1976. Transplant Techniques for Sapling Mangrove Trees, <u>Rhizophora mangle</u>, <u>Laguncularia</u> <u>racemosa</u>, and <u>Avicennia germinans</u>, in Florida. Fla. Dept. Nat. Resources Mar. Res. Publ. 22.
- Rabinowitz, D. 1978. Dispersal properties of mangrove propagules. <u>Biotropica</u> 10:47-57.
- Reark, J.B. 1983. An in situ fertilizer experiment using young <u>Rhizophora</u>, p. 166-180. In F.J. Webb, Jr. (Ed.), Proc. 9th Ann. Conf. Wetlands Restoration and Creation. Hillsborough Community College, Tampa,

Florida.

- Reark, J.B. 1984. Comparisons of nursery practices for growing of Rhizophora seedlings, p. 187-195. In F.J. Webb, Jr. (Ed.), Proc. 10th Ann. Conf. on Wetlands Restoration and Creation. Hillsborough Community College, Tampa, Florida.
- Reimold, R.J. and S.A. Cobler. 1986. Wetland Mitigation Effectiveness. U.S. Environmental Protection Agency, Region I, Boston, Massachusetts.
- Rozas, L.P. and C.T. Hackney. 1983. The importance of oligohaline wetland habitats to fisheries resources. <u>Wetlands</u> 3:77-89.
- Savage, T. 1972. Florida Mangroves as Shoreline Stabilizers. Fla. Dept. Natural Resources Prof. Pap. Ser. No. 19.
- Savage, T. 1979. The 1972 experimental mangrove planting--an update with comments on continued research needs, p. 43-71. In R.R. Lewis and D.P. Cole (Eds.), Proc. 5th Ann. Conf. Restoration of Coastal Vegetation in Florida. Hillsborough Community College, Tampa, Florida.
- Seaman, W., Jr. (Ed.). 1985. Florida Aquatic Habitat and Fishery Resources. Florida Chapter, American Fisheries Society. Kissimmee, Florida.
- Smith, D.C. 1982. Shore erosion control demonstrations in Florida, p. 87-98. In R.H. Stovall (Ed.), Proc. 8th Ann. Conf. Wetlands Restoration and Creation. Hillsborough Community College, Tampa, Florida.
- Snedaker, S.C. 1982. Mangrove species zonation: why? In D.N. Sen and K. Rajpuorhit (Eds.), Contributions to the Ecology of Halophytes. Dr. Junk Publishers, The Hague.
- Stephen, M.F. 1984. Mangrove restoration in Naples, Florida, p. 201-216. In F.J. Webb, Jr. (Ed.), Proc. 10th Ann. Conf. Wetlands Restoration and Creation. Hillsborough Community College, Tampa, Florida.
- Teas, H.J. 1977. Ecology and restoration of mangrove shorelines in Florida. <u>Environ. Conserv.</u> 4(1):51-58.
- Teas, H.J. 1981. Restoration of mangrove ecosystems, p. 95-102. In Proc. Coastal Ecosystems Workshop, U.S. Fish Wildl. Serv. FWS/OBS-80/59.
- Teas, H.J., W. Jurgens, and M.C. Kimball. 1976. Plantings of red mangroves (<u>Rhizophora mangle L</u>) in Charlotte and St. Lucie counties, Florida, p. 132-162. In R.R. Lewis (Ed.), Proc. 2nd Ann. Conf. Restoration of Coastal Vegetation in Florida. Hillsborough Community College, Tampa, Florida.
- Woodhouse, W.W., Jr. 1979. Building Saltmarshes Along the Coasts of the Continental United States. Special Report No. 4, U.S. Army Coastal Engineering Research Center, Fort Belvoir, Virginia.
- Woodhouse, W.E., Jr., and P.L. Knutson. 1982. Atlantic coastal marshes, p. 45-109. In R.R. Lewis (Ed.), Creation and Restoration of Coastal Plant Communities. CRC Press, Boca Raton, Florida.
- Woodhouse, W.W., Jr., E.D. Seneca, and S.W. Broome. 1974. Propagation of <u>Spartina alterniflora</u> for

Substrate Stabilization and Salt Marsh Development. U.S. Army Coastal Engineering Research Center, Fort Belvoir, Virginia.

- Woodhouse, W.W., Jr., E.D. Seneca, and S.W. Broome. 1976. Propagation and Use of <u>Spartina alterniflora</u> for Shoreline Erosion Abatement. U.S. Army Coastal Engineering Research Center, Fort Belvoir, Virginia.
- Zuberer, D. 1977. Biological nitrogen fixation: a factor in the establishment of mangrove vegetation, p. 37-56. In R.R. Lewis and D.P. Cole (Eds.), Proc. 3rd Ann. Conf. Restoration of Coastal Vegetation in Florida. Hillsborough Community College, Tampa, Florida.

APPENDIX I: RECOMMENDED READING

Carlton, J. 1974. Land building and stabilization by mangroves. <u>Environ. Conserv.</u> 1(4):285-294.

One of the earliest comprehensive papers discussing both the new questions about mangrove land-building capabilities and planting of mangroves for shoreline stabilization.

- Chapman, U.J. 1976. Mangrove Vegetation. J. Cramer, Vaduz, Germany.
- Davis, J.H. 1940. The Ecology and Geologic Role of Mangroves in Florida. Carnegie Inst., Washington, Pap. Tortugas Laboratory 32(16):303-412.

The "bible" on early ecological theories about mangroves, coupled with many on-site observations and experiments, including early planting experiments and discussion of smooth cordgrass/mangrove interactions.

- Detweiler, T., F.M. Dunstan, R.R. Lewis, and W.K. Fehring. 1976. Patterns of secondary succession in a mangrove community, Tampa Bay, Florida, p. 51-81. In R.R. Lewis (Ed.), Proc. 2nd Ann. Conf. Restoration of Coastal Vegetation in Florida. Hillsborough Community College, Tampa, Florida.
- Durako, M.J., J.A. Browder, W.L. Kruczynski, C.B Subrahmanyam, and R.E. Turner. 1985. Salt marsh habitat and fishery resources of Florida, p. 189-280. In W. Seaman, Jr. (Ed.), Florida Aquatic Habitat and Fishery Resources. Fla. Chapter, American Fisheries Society, Kissimmee, Florida.
- Getter, C.D., G. Cintron, B. Dicks, R.R. Lewis, and E.D. Seneca. 1984. The recovery and restoration of salt marshes following an oil spill, Ch. 3, p. 65-113. In J. Cairns, Jr. and A. Bulkema, Jr. (Eds.), Restoration of Habitats Impacted by Oil Spills. Butterworth Publishers, Boston, Massachusetts.
- Gill, A.M. and P.B. Tomlinson. 1969. Studies on the growth of red mangrove (<u>Rhizophora mangle L.</u>). I. Habit and general morphology. <u>Biotropica</u> 1(1):1-9.
- Goforth, H.W. and J.R. Thomas. 1980. Plantings of red mangroves (<u>Rhizophora mangle</u> L.) for stabilization of marl shorelines in the Florida Keys, p. 207-230. In D.P. Cole (Ed.), Proc. 6th Ann. Conf. Wetlands Restoration and Creation. Hillsborough Community College, Tampa, Florida.
- Hamilton, L.S. and S.C. Snedaker. 1984. Handbook for Mangrove Area Management. United Nations Env. Program and East-West Center, Environment and Policy Institute. Honolulu, Hawaii.

Hoffman, W.E., M.J. Durako, and R.R. Lewis. 1985.
Habitat restoration in Tampa Bay, p. 636-657. In S.F. Treat, J.L. Simon, R.R. Lewis and R.L. Whitman, Jr. (Eds.), Proc. Tampa Bay Area Scientific Information Symposium [May 1982]. Burgess Publishing Co., Minneapolis, Minnesota.

A localized listing and discussion of marine wetland restoration/creation projects on Tampa Bay with many recommendations for improving future projects and looking at restoration as a management as well as mitigation tool.

Lewis, R.R. 1981. Economics and feasibility of mangrove restoration, p. 88-94. In Proc. Coastal Ecosystems Workshop. U.S. Fish Wildl. Serv. FWS/OBS-80/59.

A summary of work through 1980 on the role of smooth cordgrass in mangrove succession and including cost estimates of planting mangroves of various sizes.

Lewis, R.R. 1982. Creation and Restoration of Coastal Plant Communities. CRC Press, Boca Raton, Florida.

A comprehensive treatment of methods of plant establishment for nine plant community types, including Gulf of Mexico marshes, peninsular Florida marshes, Atlantic coast marshes, and mangroves.

- Lewis, R.R. and F.M. Dunstan. 1976. Possible role of <u>Spartina alterniflora</u> Loisel in establishment of mangroves in Florida, p. 82-100. In R.R. Lewis (Ed.), Proc. 2nd Ann. Conf. Restoration of Coastal Vegetation in Florida. Hillsborough Community College, Tampa, Florida.
- Lewis, R.R. and F.M. Dunstan. 1975. Use of spoil islands in re-establishing mangrove communities in Tampa Bay, Florida, p. 766-775. In G. Walsh, S. Snedaker, and H.Teas (Eds.), Proc. International Symp. Biol. and Management of Mangroves, Vol. II. Gainesville, Florida.
- Lewis, R.R., R.G. Gilmore, Jr., D.W. Crewz, and W.E. Odum. 1985. Mangrove habitat and fishery resources of Florida, p. 281-336. In W. Seaman, Jr. (Ed.), Florida Aquatic Habitat and Fishery Resources. Fla. Chapter, American Fisheries Society, Kissimmee, Florida.
- Lewis, R.R. and C.S. Lewis. 1978. Colonial bird use and plant succession on dredged material islands in Florida. Vol. II, Patterns of Vegetation Succession. Environmental Effects Laboratory, U.S. Army Engineer Waterways Experiment Station, Vicksburg, Mississippi.

- Lewis, R.R., C.S. Lewis, W.K. Fehring, and J.R. Rodgers. 1979. Coastal habitat mitigation in Tampa Bay, Florida, p. 136-149. In W.C. Melander and G.A. Swanson (Eds.), Proc. Mitigation Symp. General tech. rep. RM-65. U.D. Dept. of Agriculture, Ft. Collins, Colorado.
- Lugo, A.E. and S.C. Snedaker. 1977. The ecology of mangroves. <u>Ann. Rev. Ecol. Syst.</u> 5:39-64.
- Odum, W.E., C.C. McIvor, and T.J. Smith III. 1982. The Ecology of the Mangroves of South Florida: a Community Profile. U.S. Fish Wildl. Serv., Office of Biological Services, Washington, D.C. FWS/ OBS-81/24.

Detailed review of the literature with emphasis on and understanding of the basic biology of mangrove ecosystems in order to manage them properly.

Pulver, T.R. 1976. Transplant Techniques for Sapling Mangrove Trees, <u>Rhizophora mangle</u>, <u>Laguncularia</u> <u>racemosa</u> and <u>Avicennia germinans</u>, in Florida. Fla. Dept. Natural Resources Mar. Research Publ. No. 22.

The only detailed description of transplant procedures for mangroves to 2 m in size.

- Savage, T. 1972. Florida Mangroves: a Review. Fla. Dept. Natural Resources Mar. Research Leafl. Ser. Vol VII, Part 2 (Vascular Plants), No. 1.
- Savage, T. 1972. Florida Mangroves as Shoreline Stabilizers. Fla. Dept. Natural Resources Prof. Pap. Ser. No. 19.

A classic early work describing many experimental installations of mangroves and recommending greater emphasis on planting black mangroves (<u>Avicennia</u> <u>germinans</u>) due to their cold tolerance and elaborate cable root network.

Stephen, M.F. 1984. Mangrove restoration in Naples, Florida, p. 201-216. In F.J. Webb, Jr. (Ed.), Proc. 10th Ann. Conf. Wetlands Restoration and Creation. Hillsborough Community College, Tampa, Florida.

One of the few papers establishing optimum planting elevations through observation of survival of planted red mangroves and volunteer propagules of black mangroves.

Teas, H.J. 1977. Ecology and restoration of mangrove shorelines in Florida. <u>Environ. Conserv.</u> 4:51-58.

The first comprehensive treatment of the work through 1976 on mangrove restoration; includes a description of the basic biological traits of Florida mangroves and the problem of historical losses due to dredge and fill.

- Walsh, G.E. 1974. Mangroves: a review, p. 51-174. In R. J. Reimold and W.H. Queen (Eds.), Ecology of Halophytes. Academic Press, New York.
- Woodhouse, W.W., E.D. Seneca, Jr., and S.W. Broome. 1974. Propagation of <u>Spartina alterniflora</u> for Substrate Stabilization and Saltmarsh Development. TM-46, U.S. Army Coastal Engineering Research Center, Fort Belvoir, Virginia.

APPENDIX II: PROJECT PROFILES

SEAGROVE

Locale: Indian River Lagoon, Indian River County.

Latitude/longitude: 27°37'10"N / 80°21'20"W.

Permit numbers: FDER 057-760-4; USCOE (none).

Age: one year.

Size: 0.2 ha (0.5 ac).

Species present:

Avicennia germinans, Baccharis halimifolia, Bacopa monnieri, Flaveria floridana, Fimbristylis spatheca, Limonium carolinianum, Laguncularia racemosa, Paspalum distichum, Rhizophora mangle, Spartina alterniflora, Sporobolus virginicus, Salicornia virginiana.

Site description:

The Seagrove site is part of a scrapedown mitigation project along the Indian River Lagoon. Part of the mitigation was a narrow fringe behind large mangroves and was not surveyed. The main site is drained by a U-shaped ditch which connects at both ends to the Indian River Lagoon; as a result, flushing is excellent. The higher portions of the marsh are completely drained at low tide. The center lower portion is not covered with smooth cordgrass as densely as the higher perimeter. Mangroves are beginning to colonize the center area.

Goals of project:

Re-establish marsh behind a mangrove fringe as mitigation.

Attainment of goals:

The project achieved its goals and is successful.

Contact: David Crewz

Florida Dept. of Natural Resources

100 8th Ave. SE

St. Petersburg, FL 33701

813/896-8626

MELBOURNE HARBOUR, LTD.

Locale: Indian River Lagoon, Brevard County.

Latitude/longitude: 28°04'36"N / 80°35'52"W.

Permit numbers: FDER 050924-4; USCOE SAJ-44.

Age: 4-5 years.

Size: approximately 0.2 ha (0.5 ac).

Species present: <u>Sesuvium portulacastrum</u>, <u>Spartina</u> alterniflora.

Site description:

The Melbourne Harbour site was designed to curtail erosion and to mitigate for development damage. Part of the site was a long fringe of smooth cordgrass fronted by coquina rock to break boat wakes and waves; construction had obliterated most of the fringe. The part surveyed was a broad area behind a berm away from ongoing construction. Apparently, the berm had accumulated after the mitigation had been completed. The elevations behind the berm were relatively constant and the vegetation evenly distributed. The site had a broad outlet to the Indian River Lagoon and flushed well and completely. Peripheral areas were planted with coastal dropseed, marsh hay, saltgrass, and red mangrove; the mangrove areas could not be located.

Goals of project: Erosion control and mitigation.

Attainment of goals: Successful.

Contact: Steve Beeman Ecoshores, Inc. 3881 South Nova Road Port Orange, FL 32019 904/767-6232

COSTA DEL SOL

Locale: Banana River Lagoon, Brevard County.

Latitude/longitude: 28°22'15"N / 80°36'18"W.

Permit numbers: FDER 050770284; USCOE (none).

Age: 4 years (replanted).

Size: approximately 0.4 ha (1.0 ac).

Species present:

Amaranthus sp., Ammania latifolia, Bacopa monnieri, Cyperus ligularis, Cyperus odoratus, Eleocharis albida, Eustoma exaltatum, Echinochloa walteri, Jva frutescens, Pluchea odorata, Paspalum distichum, Ruppia maritima, Spartina alterniflora, Salicornia bigelowii, Suaeda linearis, Scirpus robustus, Typha domingensis.

Site description:

The Costa del Sol site was a scrapedown mitigation to offset wetland encroachment related to nearby construction. The site was located next to a condominium development and associated stormwater runoff depressions. A large pile of soil (10 m) was located next to the site as well. The exterior of the site outside the narrow entrance had a higher elevation than the interior which had been scraped lower, ostensibly to prevent rapid filling in of the site. Apparently, the plants were installed around the margin of the site. The species found at this site indicate considerable freshwater input, and selection against saline vegetation was probably inevitable. Cattails have invaded and are aggressively replacing the saline species. Goals of project: To provide mitigation for lost mangroves.

Attainment of goals:

Successful; salinity is lower than expected but plant diversity is high.

Contact: Lewis Environmental Services, Inc.

P.O. Box 20005 Tampa, FL 33622-0005 813/889-9684

FLORIDA KEYS WATER MAIN

Locale: Key Largo, Monroe County.

Latitude/longitude: 25°06'39"N / 80°24'52"W.

Permit numbers: FDER 13 and 44-28299; USCOE 80M-0276.

Age: 5-6 years.

Size: 3.5 ha (8.7 ac).

Species present:

Avicennia germinans. Conocarpus erecta. Fimbristylis castanea, Laguncularia racemosa, Rhizophora mangle, Spartina alterniflora.

Site description:

The Florida Keys Water Main restoration was an attempt to partially revegetate backfill following installation of a large water supply line. The disturbed mangrove area is approximately ten meters wide and parallels U.S. Highway A1A for a number of miles. An unknown number and arrangement of mangrove and smooth cordgrass units were planted along an unknown extent of the site. Therefore, we surveyed the first accessible area from the north along A1A for a predetermined distance of ten sample points at standard interplot distances (total length approximately one kilometer). The substrate ranged from muddy to an occasional rocky outcrop. The cable roots of black mangroves had trouble penetrating the substrate and remaining subterranean, indicating a hard surface just under the mud; this gave the black mangroves the appearance of having prop roots. Standing water was present along much of the length of the surveyed area and frequently was very warm. Undisturbed adjacent mangroves were approximately three meters tall, and the surface elevation under them was even, unlike the restored area where vegetation was found only on the higher elevations.

Goals of project:

To revegetate water main installation impact area with mangroves.

Attainment of goals:

Poor elevation control resulting in lack of adequate drainage from some areas (possibly due to heterogeneous fill material, leading to differential settling of substrate); did not achieve goals, although bird use is extensive. Contact: Lewis Environmental Services, Inc. P.O. Box 20005 Tampa, PL 33622-0005 813/889-9684

HAMMER POINT

Locale: Key Largo, Monroe County.

Latitude/longitude: 25°01'24"N / 80°30'45"W.

Permit numbers: FDER (none); USCOE 71-1176 (enforcement case).

Age: 2 years.

Size: 1.0 ha (2.5 ac).

Species present: Halodule wrightii, Rhizophora mangle.

Site description:

The Hammer Point site is a scrapedown of illegal fill along the front of a housing project situated on finger canals. The canals divide the restoration into four separate areas. The coral rock substrate was of even elevation, and at low tide the lowest elevation was under approximately 0.3 m of water; the highest elevations had some standing water but were probably exposed at the lowest of tides. The substrate was so hard that the plants had to be hosed in. Most of the red mangroves were in the sapling class (>0.3 m) because at installation they were over 1.5' tall. The low elevations designed for this restoration resulted in the herb stratum being dominated by a green alga, <u>Batophora</u> sp.; the presence of shoal grass also indicates that the site remains inundated permanently. Survival of red mangrove planting units at this site can be attributed, in part, to good flushing and water quality which keep the plants from being affected by increased water temperature. However, the rate of plant growth is slow because of the poor substrate.

Goals of project: Restoration of illegally filled mangrove area.

Attainment of goals:

High survival to date indicates success; long term survival is questionable.

Contact: Steve Beeman Ecoshores, Inc. 3881 South Nova Rd. Port Orange, FL 32018 904/767-6232

SUNKEN ISLAND

Locale: Mouth of Alafia River, Hillsborough Bay, Hillsborough County.

Latitude/longitude: 27°48'25"N / 82°26'01"W.

Permit numbers: none.

Age: 7 years.

Size: 1.7 ha (4.2 ac).

Species present:

Avicennia germinans, Blutaparon vermiculare, Laguncularia racemosa, Paspalum distichum, Rhizophora mangle, Spartina alterniflora, Suaeda linearis, Sesuvium portulacastrum.

Site description:

The Sunken Island site was an attempt to stabilize dredge spoil, and create nesting and foraging habitat for bird species utilizing this island managed by the National Audubon Society. Smooth cordgrass completely covered the planting area within three years, followed by mangrove colonization (principally black and white mangroves) which are beginning to dominate the area. The site's insular characteristics moderated freeze damage as suffered by mainland mangroves. Also, foot traffic was minimal due to protection by the Audubon Society. This project was an actual enhancement without mitigation requirements.

Goals of project:

Enhancement of open water with spoil and marsh creation.

Attainment of goals:

Marsh created for bird nesting and foraging has changed to mostly mangrove, thereby lessening habitat value for some bird species but improving it for others. Generally a success.

Contact: Lewis Environmental Services, Inc. P.O. Box 20005 Tampa, FL 33622-0005 813/889-9684

Publications: Hoffman et al. 1985

GARDINIER MITIGATION

Locale: Archie Creek, Hillsborough County.

Latitude/longitude: 27°51'49"N / 82°23'40"W.

Permit numbers: FDER 29-42-3949; USCOE 76-074.

Age: 8 years.

Size: 1.8 ha (4.5 ac).

Species present: <u>Spartina_alterniflora</u>, <u>Sporobolus</u> virginicus.

Site description:

The Gardinier site was a mitigation for offsite damage to a saltmarsh on another part of the phosphate plant's property. The center scrapedown area adjacent to the planted portion contained mostly dead smooth cordgrass, probably as a result of excessive settling or erosion of surface fines. Apparently, finer sediment from this area washed into the lower, natural area. The substrate at the perimeter was much firmer than the extremely gooey substrate in the low center area; the difference in texture may have been caused by erosion of sandy upland slopes into the planted area. The installed plants were smaller than those in the natural area "downstream" from it.

Goals of project: Mitigation for 0.6 ha of fill in marsh.

Attainment of goals: Successful.

Contact: Lewis Environmental Services, Inc. P.O. Box 20005 Tampa, FL 33622-0005 813/889-9684

Publications: Lewis 1982a

FEATHER SOUND

Locale: Old Tampa Bay, Pinellas County.

Latitude/longitude: 27°54'15"N / 82°39'35"W.

Permit numbers: FDER 528301016; USCOE 83T-0476.

Age: 3 years.

Size: 3.1 ha (7.7 ac).

Species present:

Avicennia germinans, Laguncularia racemosa, Spartina alterniflora.

Site description:

The Feather Sound site was a restoration resulting from construction of a stormwater catchment basin. A freshwater creek runs parallel to the site. Smooth cordgrass cover was homogeneous except where mangroves were beginning to invade. The elevation range specified was 0.15-0.46 m (0.5-1.5 ft) NGVD; generally, the elevations were higher than specified. Following cordgrass establishment, the actual elevations seem more appropriate for mangrove colonization if propagules are available. Possibly, these types of areas could be hastened to mangrove status by importing propagules and distributing them over the site. Eventually, this site can be expected to be mostly mangroves, with a minor smooth cordgrass component along the creek. Another section was excavated too low and has minimal plant cover, although bird use is extensive.

Goals of project: Restoration of 3.1 ha of mangrove.

Attainment of goals:

Only 0.6 ha is now vegetated; balance has high ecological value and may revegetate on its own.

Contact: Lewis Environmental Services, Inc.

P.O. Box 2005 Tampa, FL 33622-0005 813/889-9684

CONNIE MACK ISLAND

Locale: Punta Rassa Cove, Lee County.

Latitude/longitude: 26°29'45"N / 81°59'40"W.

Permit numbers: FDER 36-24-3832; USCOE 76E-0892.

Age: 3 years.

Size: 0.3 ha (0.7 ac).

Species present:

<u>Avicennia germinans</u>, <u>Laguncularia racemosa</u>, Rhizophora mangle, Ruppia maritima.

Site description:

The Connie Mack Island site is a partial restoration of an illegal scrapedown of mature mangroves. The entire restoration was not surveyed; the unsurveyed portion was a 15° wide strip behind drastically pruned mangroves. The main part of the restoration is surrounded by a berm approximately three meters high on all sides except that facing the water. The air and water temperatures inside this pit were very intense. Many of the planted red mangroves appeared to have suffered heat stress resulting from high temperatures of standing water at low tide. The presence of widgeon grass indicates that the standing water was a permanent condition. The substrate was extremely mucky, especially in the center area closest to the water.

Goals of project: Restoration of 0.3 ha of mangroves.

Attainment of goals:

Elevations too low for good red mangrove seedling growth and survival; high temperatures of standing water may have killed many propagules; substrate density too low to give adequate support to propagules; propagule density too low to provide adequate cover in a reasonable time; berm traps heat, causing temperature stress; adjacent slopes too steep to allow habitat migration and adjustment.

Contact: David Crewz

Florida Dept. of Natural Resources 100 8th Ave. SE St. Petersburg, FL 33701 813/896-8626

BAYPORT

Locale: Old Tampa Bay, Hillsborough County.

Latitude/longitude: 27°57'52"N / 82°33'08"W.

Permit numbers: FDER 290821843; USCOE 84W-0514.

Age: 3 years.

Size: 3.2 ha (8.0 ac).

Species present: <u>Avicennia germinans</u>, <u>Spartina</u> <u>alterniflora</u>.

Site description:

The five sites in the Bayport mitigation complex

include a combination of successes and failures. This site is a scrapedown surrounded by a low berm with mangroves growing on and around the margins. The mitigation area is lower in places than the surrounding mangroves. A 2.4 ha (6-acre) tidal pond with channel access has been very successful. The required 1:1 mitigation ratio was far exceeded since 3.0 ha were successful.

Goals of project:

Mitigation for 0.8 ha of fill, and pond restoration.

Attainment of goals: Successful.

Contact: Lewis Environmental Service, Inc. P.O. Box 20005 Tampa, FL 33622-0005 813/889-9684

WEST LAKE

Locale: City of Hollywood, Broward County.

Latitude/longitude: 26°2.17'N / 80°7.45'W.

Permit numbers: FDER 060942909; USCOE 84J-2528.

Age: Portions one year; balance to be done 1987-1990.

Size: Total, 80 ha (197 ac).

Species present:

Avicennia germinans, Laguncularia racemosa, Rhizophora mangle.

Site description: 600-hectare park in the City of Hollywood.

Goals of project:

To restore 80 ha of mangrove forest as mitigation for 80 ha of fill in stressed mangroves. Experimental establishment of volunteer propagule recruitment rates is being tested.

Attainment of goals: Incomplete.

Contacts: Lewis Environmental Services, Inc. P.O. Box 20005 Tampa, FL 33622-0005 813/889-9684

> Gilbert MacAdam Broward County Parks Department 950 NW 38th St. Oakland Park, FL 33309 305/357-8122

Publications: Mangrove Systems, Inc. 1987

APPENDIX III

404 PERMIT REVIEW CHECK LIST (FLORIDA COASTAL WETLANDS)

APPLICATION FORM	YES	NO
Is the area of fill or excavation in wetlands clearly indicated?	<u> </u>	
Is the type and function of the wetland to be filled or excavated described?		
Is the type and function of the created or restored wetland intended for mitagation clearly indicated?		_
APPLICATION DRAWINGS		
Are the fill or excavation areas clearly indicated by type and acreage on a plan view?	_	_
Do the cross-sections show elevations relative to NGVD?		
Are the elevations appropriate? Are they justified in a separate narrative?	—	
Is a particular tidal benchmark referenced as having been used to establish site elevations?	_	
Is the restoration creation area shown as being flat? (It shouldn't be).		
Is drainage of the restoration/creation area provided with a distinct tidal swale or ditch?		
Are there provisions for excluding access?		
Is the upland edge stabilized?		
Are the source(s), spacing and number of plants per unit area specified?		—
APPLICATION NARRATIVE		
Is there a separate application narrative describing the project and the proposed wetlands mitagation? If not, inquire as to whether it was provided in the application but not forwarded to you.	<u> </u>	_
Does the narrative adequately describe the mitigation and include justification for elevations, slope, planting and monitoring reports, including reference to previous work of the consultant or published literature?		
Are you to receive copies of the monitoring reports directly from the consultant or applicant?		_
Are clear success criteria stated?	_	_
Do the methods of measuring success follow standard protocol?	_	_
Are clear mid-course correction plans outlined with a decision date (i.e., three months post-construction)?	_	
Is the mitigation plan preparer's name provided? Does he have a track record? Is it satisfactory?		_

CREATION AND RESTORATION OF COASTAL WETLANDS IN PUERTO RICO AND THE U.S. VIRGIN ISLANDS

Roy R. Lewis III Lewis Environmental Service, Inc.

ABSTRACT. Major losses of coastal wetland habitat in Puerto Rico and the U.S. Virgin Islands have stimulated interest in restoring damaged areas, and in requiring mitigation in the form of wetlands creation or restoration for any future permitted losses. Unlike efforts on the mainland, documentation of efforts to date is sparse. The major emphasis to date has been on mangrove forests, but other wetland types are equally important. Our observations indicate that the opening of impounded mangrove areas works well as restoration, but creation of mangrove areas is more difficult because of the need to very carefully control the final graded elevations. The optimum target elevation for mangrove establishment appears to be +12 cm National Geodetic Vertical Datum.

Wetland restoration projects in the U.S. Virgin Islands and Puerto Rico need more centralized documentation in order to capitalize on the advances in understanding that come with each project. Some additional experimental work is also essential to determine the restoration potential of plant communities in which research has not yet been undertaken.

OVERVIEW OF THE REGION

CHARACTERISTICS OF THE REGION

Geology

Puerto Rico and the U.S. and British Virgin Islands are located east of the island of Hispaniola and north of the South American continent in the eastern Caribbean Sea (Figure 1). Geologically the islands are volcanic in origin, with Puerto Rico and the northern U.S. Virgin Islands (St. Thomas and St. John) lying on the Puerto Rican Plateau and St. Croix (the southern U.S. Virgin Island) lying to the south, separated by the Virgin Islands Basin from the Plateau. The islands are surrounded by deep water with the Puerto Rican Trench reaching 9,000 meters and the Virgin Island Basin reaching 4,400 meters.

Puerto Rico has a total land area of 886,039 hectares with three inhabited offshore islands, Viegues, Culebra, and Mona (Figure 2). The island is approximately 100 million years old. Nearly two-thirds of the land area is steep mountains. The remaining one-third contains 80% of all the level land and includes coastal lowlands produced by erosion of the mountains and deposition of alluvium at the mouths of rivers. It is in these coastal lowlands that the bulk of all fresh and saltwater wetlands in Puerto Rico are located.

The U.S. Virgin Islands consist of three islands (Figure 3), St. Croix, St. Thomas, and St. John. Their physiography is similar to that of Puerto Rico with predominant mountainous features surrounded by coastal lowlands, but they are significantly smaller. Total land area is only 34,447 hectares.

<u>Climate</u>

The climate of Puerto Rico and the U. S. Virgin Islands is marine subtropical with little temperature variation between summer $(28^{\circ}C)$ and winter $(25^{\circ}C)$. Rainfall varies with location, with as much as 500 cm falling in the mountain forests of Puerto Rico. Average annual rainfall for both areas is 100-125 cm with distinct dry and wet seasons. Evaporation is often greater than rainfall, and flowing streams are uncommon, except in areas downstream of the higher rainfall areas of some of the mountain ranges. Hurricanes are a prominent feature of the islands' weather patterns: 24 have passed within 80 km of the islands since 1900 (Island Resources Foundation 1977).

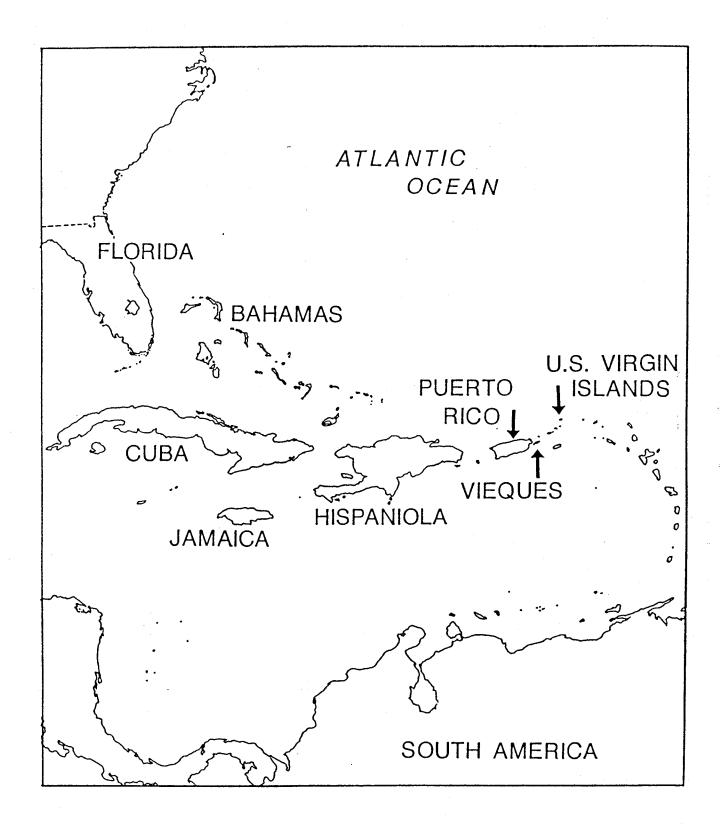


Figure 1. Puerto Rico and the Caribbean Basin.

Ecoregions

Holdridge (1947, 1967) and Ewel and Whitmore (1973) describe six life zones for the islands, two of which, the subtropical moist and subtropical dry zones, cover all the coastal areas. The subtropical moist zones have annual rainfall greater than 110 cm; the subtropical dry have less than 110 cm with minimums of approximately 50 cm, and evaporation typically exceeds rainfall.

NOAA (1977) defines seven coastal sectors of Puerto Rico (Figure 4). The south and southwest sections are subtropical dry zones, while the remaining five sectors are subtropical moist. In each of the three U.S. Virgin Islands, the eastern and southern lowlands are generally subtropical dry, while the central to western higher elevations are subtropical moist.

WETLAND TYPES

The wetland types listed here are those indicated by del Llano (1985) as being either estuarine or marine according to his revision of Cowardin et al. (1979) to fit the wetland types of Puerto Rico. They do not coincide exactly with the three marine emergent subdivisions defined by Environmental Laboratory (1978), but are felt to be more accurate by the author.

Mangrove Forest

The mangrove forests of Puerto Rico and the U.S. Virgin Islands are similar to those of Florida and are composed of the same four species: red mangrove (<u>Rhizophora mangle</u> L.), black mangrove (<u>Avicennia germinans</u> [L.] L.), white mangrove (<u>Laguncularia racemosa</u> Gaertn. f.) and buttonwood (<u>Conocarpus erectus</u> L.). Due to the lack of freezes, the canopy height is generally greater (up to 20 m), but periodic hurricanes keep maximum development from occurring (Martinez et al. 1979). In addition to serving as habitat for fish and wildlife and exporting organic matter in the form of detritus for offshore fisheries, mangroves are also important sources of wood and charcoal, particularly in Puerto Rico.

Lugo and Cintron (1975) divided the mangrove forests of Puerto Rico into two type formations, depending on whether they occurred in the subtropical moist life zone (north coast) or in the subtropical dry life zone (south coast). The basin and riverine forest types of Lugo and Snedaker (1974) are predominant on the north coast, while the fringe and overwash types are dominant on the south coast. The dwarf mangrove type has only been reported from the island of Vieques (Lewis, in press). No good structural descriptions of the mangroves of the U.S. Virgin Islands exists, nor is an accurate acreage figure available. Mangroves in Puerto Rico presently cover 641 hectares representing only 26.4% of the original 2,431 hectares estimated to have been present (Martinez et al. 1979).

Swamp Forest

The dominant species in this community is bloodwood (<u>Pterocarpus officinalis</u> Jacq.) (Figure 5). This community typically occurs just landward of the mangrove forest, but is only present in the north coast type formation due to the low salt tolerance of these trees in tidal waters. The wood of these trees is prized for furniture construction and much of the original forests of this type have been eliminated due to overcutting. A subdominant species in some forests is the Puerto Rican royal palm (<u>Roystonea boringuena</u> Cook).

Herbaceous Swamp

A community further separated from the mangroves by the above described swamp forest community, these brackish to freshwater marshes include some typical marine plants such as leather fern (<u>Acrostichum aureum</u> L.), but are composed predominantly of oligohaline to freshwater plant species such as cattail (<u>Typha</u> <u>domingensis</u> Pers.), sedge (<u>Cyperus giganteus</u> Vahl), sawgrass (<u>Cladium jamaicensis</u> Crantz), and arrowhead (<u>Sagittaria lancifolia</u> L.) (Figure 6).

Swamp Thicket

Swamp thickets are composed of low shrubs and small trees along brackish to freshwater streams. The characteristic species are pond apple (<u>Annona glabra L.</u>), mahoe (<u>Hibiscus</u> <u>tiliaceus</u> L.), and leather fern.

Salt Barrens or Salinas

Salinas are areas of hyperhaline soil conditions typically found landward of a fringe of mangroves in the more arid south coast wetlands. Like similar areas in Florida, the areas have characteristic barren unvegetated areas interspersed with low ground cover species tolerant of high interstitial salinities including saltwort (<u>Batis maritima</u> L.), sea purselane (<u>Sesuvium portulacastrum</u> L. L.), and smut grass (<u>Sporobolus virginicus</u> L. Kunth). When flooded by rains, these are referred to as "hypersaline lagoons" (Cintron et al. 1978). Cintron et al. (1978) describe the cyclic patterns of rainfall and expansion of mangrove areas, followed by droughts, the death of mangroves, and the expansion of salt barrens.




Figure 2. Puerto Rico and adjacent waters.

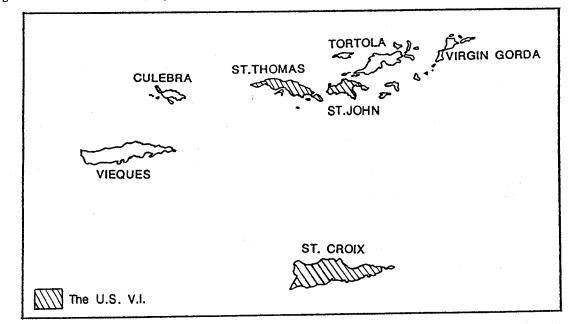


Figure 3. The U.S. Virgin Islands.

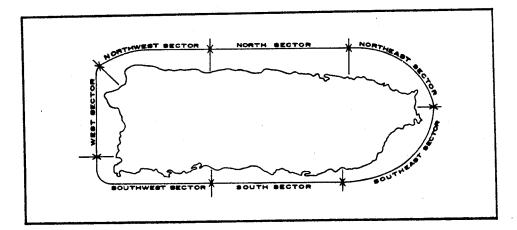


Figure 4. The seven coastal sectors of Puerto Rico (from NOAA 1977).

106




Figure 5 Swamp forest community dominated by bloodwood (<u>Pterocarpus officinalis</u>), Sabana Seca, Puerto Rico (January 1986).



Figure 6. Herbaceous marsh community dominated by cattail (<u>Typha domingensis</u>) and giant sedge (<u>Cyperus giganteus</u>), Sabana Seca, Puerto Rico (January 1986).



Figure 7. A salt pond (Great Salt Pond) on the southeast coast of St. Croix, U.S. Virgin Islands.

Salt Ponds

Salt ponds are former mangrove lagoons that have temporarily or permanently lost their free tidal connection to the ocean (Figure 7). In Puerto Rico and the U.S. Virgin Islands where the tidal range is small (24 cm, NOAA 1986, p. 233), minor blockages can dramatically change the hydrology of these lagoons. Island Resources Foundation (1977) describes the formation of salt ponds, the cycle of lowering salinities with rainfall and the increase in salinities with drought, which leads eventually to the formation of a salt barren due to evaporation. Ponds may also reopen during heavy rain storms or hurricanes, and these events may be critical to their use by estuarine species of fish and crustaceans seeking nursery habitat. They are also important wading bird and seabird feeding and nesting areas. The black mangrove is often a dominant species due to its tolerance of high interstitial salinities (Cintron et al. 1978).

Lewis (in press) describes a unique salt pond type dominated by white mangroves or buttonwood found on the island of Vieques. These ponds have apparently been isolated from tidal flow for extended periods of time; the large scale water level fluctuations due to rainfall have gradually eliminated the other mangroves which cannot adapt to prolonged flooding of their pneumatophores or prop roots.

EXTENT TO WHICH CREATION/RESTORATION HAS OCCURRED

PROBLEM OF MINIMAL DOCUMENTATION

Unlike efforts in the mainland United States, restoration and creation of wetlands in Puerto Rico and the U.S. Virgin Islands has received little interest in the past and very little published literature is available describing any such projects. The pressures of population growth and the demand for infrastructure (roads, schools, etc.) to support the population have meant that the prime efforts have been directed towards protecting what is left of the wetlands in these areas (Norton 1986, del Llano et al. 1986). For this reason, the remainder of this chapter focuses on the lessons from the few projects that are familiar to the author; these are primarily associated with mangroves. Within the last few years, a number of projects have been designed, and some permitted, that will greatly expand the information base, assuming some documentation of the projects occurs. These projects are noted at the end of this chapter; those interested should follow their progress carefully.

TYPICAL GOALS OF PROJECTS

Offset Adverse Environmental Impact Through Mitigation

Lewis (1979) and Lewis and Haines (1981) describe the planting of red and black mangrove propagules over a 3.8 hectare area on the south shore of the island of St. Croix as mitigation for the impoundment of 7.4 hectares of mangroves as part of a cooling pond. Forty percent of the red mangrove propagules are reported to have survived through the second year of planting, while survival of the black mangrove propagules is reported to be only 1-2%. Figure 8 shows the planting area and plant cover after five years.

Mangrove Systems, Inc. (unpublished) developed a mitigation plan for the Federal Aviation Administration to offset the filling of mangroves adjacent to the airport in San Juan, Puerto Rico. Two sites totalling 0.25 hectares were identified along the Suarez Canal and excavated to an elevation of +12 cm NGVD [National Geodetic Vertical Datum]. These were planted with 4,840 red mangrove propagules in October 1983. Recent inspections indicate that white mangroves have volunteered in large numbers and currently dominate the sites. Canopy height of the volunteer mangroves is now approximately 3 meters after four years. No estimate of the survival of planted propagules has been made.

No other published or unpublished reports of mitigation projects were available to the author. Several successful mangrove restoration projects have been undertaken within artificially closed salt ponds on the island of Vieques (Lewis et al. 1981, Mangrove Systems, Inc. 1985, Lewis, in press). Normal tidal circulation was restored by removing blockages and volunteer propagules have revegetated two ponds. Similar recommendations have been made for lagoons on the Roosevelt Roads Naval Station at Ceiba (Lewis 1986).

ž.

Restore Damaged Areas

There has been a great deal of interest in the possibility of restoring mangroves damaged by oil spills (Figure 9; Lewis 1983, Getter et al. 1984), by impoundment (Figure 10; Lewis et al. 1981, Birkitt 1984), or by cattle grazing (Lewis, in press). The above-described project on St. Croix was, in fact, an oil-damaged site used as mitigation for the impoundment of other






Figure 9. Mangrove forest on the south coast of St. Croix, U.S. Virgin Islands, seven years after damage by an oil spill (photographed March 1978).




Figure 10. Mangroves dead as the result of impoundment at Laguna Boca Quebrada, Vieques, Puerto Rico (December 1985).

mangroves. Lewis (in press) describes the reopening of two lagoons closed due to road construction on the island of Vieques. Both resulted in successful re-establishment of mangroves in the previously stressed areas of the lagoons. Damage due to cattle grazing on Vieques (Lewis et al. 1981) and mainland Puerto Rico (Lewis 1986) also has been reported.

SUCCESS IN ACHIEVING GOALS

The limited number of projects reviewed here restricts the general assumption that all projects to date in the islands have been successful. What projects have failed? None are known, but it is human nature to publicize successes and forget failures. A thorough search of agency files to identify additional projects that have been attempted should be undertaken and any monitoring reports located and analyzed.

REASONS FOR SUCCESS/FAILURE

Lewis (1979) and Lewis and Haines (1981) list several problems with projects: 1) physical removal due to erosion, accumulation of seagrass wrack, and floating debris; 2) eating of the planted seeds by unknown biological agents, possibly crabs; 3) death of seedlings by natural causes; and 4) planting at apparently too high an elevation.

Detailed surveys were performed prior to the planting at St. Croix in order to keep planting elevation errors to a minimum. Because the tidal range is only 24 cm (NOAA 1986) and mangroves occupy only the upper half of that range, accurate surveys and propagule placement were important. This tidal range is much narrower than in most of Florida where 60-90 cm tidal ranges are common (NOAA 1986, pp. 226-229). Based upon the success of these projects, a +12 cm NGVD elevation is recommended as the optimum for mangroves in general. As has been recommended for Florida plantings (Lewis, this volume), any excavated sites should be designed with a positive slope towards the open water to provide drainage and to eliminate pockets of standing water. Also, if possible, a tidal stream connection for fish movement into and out of the areas would enhance the fishery value of the restored system.

No projects have been reported that attempt to restore or create the other five types of coastal wetlands listed previously. Any attempts to do so should depend heavily on understanding the characteristics of the natural plant community, including ranges of elevation, interstitial salinity tolerances, and succession patterns.

DESIGN OF CREATION/RESTORATION PROJECTS

PRECONSTRUCTION CONSIDERATIONS

Location Of Project

Depending on the type of plant community to be restored/created, the location of the site should provide the appropriate hydrology for that specific plant community. If the plant community normally requires salinities of 1-5 ppt, a routine source of freshwater must be available. Therefore, attempting to establish such a community (i.e., herbaceous swamp) along the south coast of Puerto Rico might prove difficult.

Site Characteristics

In order to design a project, the following minimum information is essential:

- 1. What is the existing site topography related to a tidal datum?
- 2. What is the existing wave climate: how exposed is the site to storms?
- 3. What are the proposed elevations? Will they remain the same? If so, the reasons behind

the absence of volunteer plants need to be analyzed. If the elevations are to be changed, what is the justification for the proposed elevations?

- 4. What are the sediment characteristics below the surface if excavation is to take place? Sand may be suitable, but rock is not.
- 5. What are the proposed plant materials? Are they routinely available? Will volunteer propagules invade the area?
- 6. Are any exotic plants (Australian pines) present? Will they shade the planting area? Can they be removed?
- 7. How is public access to be controlled?

CRITICAL ASPECTS OF THE PROJECT PLAN

Timing of Construction

The timing of construction is dependent on the type of plant materials to be used. If natural revegetation is to be allowed, excavation should be timed for completion just prior to the release of propagules; if it is a mangrove site, maximum seed availability will occur in the fall, and excavation should be completed prior to August. If planting is to occur, then spring installation is recommended. Site preparation should be completed to meet this time frame.

PRE-CONSTRUCTION QUALITY CONTROL

Even when accurate plans are prepared, actual construction may not achieve the required tolerances. It is important that an as-built survey be completed before construction equipment is moved off site, so that corrections can be made quickly and inexpensively. Requiring equipment to return to the site often produces delays, if the equipment can be brought back at all. Another quick check of the site to check for proper drainage can be accomplished by simply watching the tide rise and fall across the site.

SUBSTRATE

The design substrate composition should be verified by simple soil auger checks as a minimum. If rock or clay layers are encountered at the proposed excavation depth, the site may be unacceptable.

Detailed examination of the need to add fertilizer to improve plant survival and growth has not been tested in Puerto Rico or the U.S. Virgin Islands. The general guidelines of Woodhouse and Knutson (1982) and Broome (this volume) should be used when deciding whether to use fertilizers in herbaceous marsh plantings. Fertilizers may be useful in plantings on exposed shorelines where rapid growth is desirable to avoid extended exposure of new plants to wave action.

The response of mangrove plantings to fertilization is not well documented. Zuberer (1977) documents the presence of nitrogen fixation activity in the roots of mangroves in Florida, while Reark (1983) argues that fertilizers were essential to the successful outcome of his project. Teas (1977) states that "Nursery mangroves of all three species were found to respond to fertilizer. Because open-water fertilization ordinarily is not practical, pretransplanting fertilization may prove useful." (p. 56). Reark (1984) describes the addition of a soluble fertilizer to nursery-grown mangroves, but there were no controls. In fact, no controlled experimentation has been conducted to demonstrate any value of added fertilizer. Such work needs to be done, but in the interim, added fertilizer does not appear essential to mangrove

establishment.

PLANT MATERIAL

Mangroves are available for planting in four forms: propagules, 1-2 year old seedlings, 3-5 year old nursery-grown trees, and field-collected transplants. The 1-2 year old seedlings are the most often recommended or required plant material. They are grown from propagules harvested in the wild. In fact, Beever (1986) recommends using only "one year old (one foot minimum height) nursery grown seedlings" with no reference to the other plant materials.

The direct installation of red mangrove propagules (Figure 8) has been popular due to low cost and general success in protected sites. Goforth and Thomas (1980) compared red mangrove propagules and field-dug seedlings 12 to 18 months old. At the end of five years, "survival of transplanted seedlings was no more successful than that of propagules" while "the average vertical growth of seedlings ... was significantly (p<0.001) less than propagules" (p. 221). Stephen (1984) reports 97% survival of planted red mangrove propagules after 8 months at a large project in Naples, Florida while Lewis and Haines (1981) report 40% survival after one year in St. Croix.

Direct installation of propagules of the other three species is not practical due to their requirement to shed a pericarp and rest on the surface of a damp substrate for several days prior to anchoring. Broadcasting of these propagules might be successful in some projects, but Lewis and Haines (1981) report low overall successful anchoring of broadcast propagules.

The use of larger plant materials greatly increases the cost of a project (Teas 1977, Lewis 1981) and should only be used where absolutely necessary. Goforth and Thomas (1980) note that in exposed sites, transplanted 2-3 year old trees are the only successful plant material. Teas (1977) reports that all attempts to transplant large (6 m tall) mangroves in Florida failed. Gill (1971), however, reported transplanting red mangroves up to 6.5 m in height that Carlton (1974) indicates had high survival. Pulver (1976) provides guidelines to the transplanting of mangroves up to 2 m tall, and reports good success with trees to this height.

Finally, there may be instances in which no installation of mangrove plant materials is necessary. The largest (80 ha) mangrove restoration in Florida is designed to require no installed mangroves at all, and preliminary testing appears to confirm the success of this technique where natural propagule availability is sufficient (Lewis, this volume). The Suarez canal planting site previously discussed has become dominated by volunteer white mangroves. Given the limited availability of funds for restoration, the elimination of planting could provide extra money to move more soil and restore larger areas. However, each site has unique characteristics that require pilot projects to confirm the utility of this technique.

Other species often transplanted in oligohaline situations in Florida include leather fern and sawgrass. Plugs of leather fern transplant well, but not cut stems as described by Beever (1986, p. 7). Sawgrass is available from some nurseries in Florida as cultivated units but is most often dug from the wild. Bare root units have exhibited poor survival in oligohaline environments, and plugs of 3-5 intact shoots with soil core are recommended. No nurseries are known to provide these plant materials in Puerto Rico or the U.S. Virgin Islands.

REINTRODUCTION OF FAUNA

The establishment of a new faunal community in a created/restored system connected to tidal waters has historically been left to incidental moving of individual organisms with plant material, the natural settlement of planktonic life forms that become sessile, epibenthic or infaunal after metamorphosis (meroplankton), and the immigration of fauna, particularly fish, from adjacent wetlands.

There is no evidence that active reintroduction of fauna would accelerate the colonization process, but controlled experimentation to answer the question has not been done. Based only on personal observations, the author sees no obvious need to introduce fauna, because colonization of created/restored systems by fauna appears to be quite rapid. Nonetheless, good experimental evidence should be generated to answer the question.

BUFFERS, PROTECTIVE STRUCTURES

Beever (1986) recommends, for Florida, that a buffer zone equivalent to the width of the planted area be cleared of exotic species. The author's experience has been that rapid invasion by these species will occur and that such a buffer zone, if not maintained free of exotics, will cease to be a buffer within five to ten years. In addition to removing exotic plants, creation of a buffer zone should include destroying root systems with a systemic herbicide and planting native vegetation such as <u>Thespesia populnea</u> and mahoe to outcompete the exotics. It is not the width but the intensity of maintenance that will ensure that no invasion of exotics occurs in a buffer zone.

Foot traffic and vehicle access problems have been noted previously. If a site is in an urban area where public access can be expected, the site should be fenced and legally posted.

LONG TERM MANAGEMENT

Control of exotics over the long term will require implementation of a control program as outlined above. The problem of ownership change and future threats to restored/created sites is addressed in Florida by the routine requirement of a conservation easement in which the property owner retains fee simple title but restricts the future use of the property by a county recorded easement. No similar protective mechanism is known to be routinely applied in Puerto Rico or the U.S. Virgin Islands. Fee simple transfer of ownership to the state is also possible for that portion of the property not needed for development.

MONITORING

WHAT TO MONITOR AND HOW

Prior to implementing a monitoring program, it is essential that measurable goals be defined. The goals should be reasonable and based on published literature values of parameters in natural systems or on values reported in monitoring reports readily available to all parties. Due to the haphazard nature of the methods of obtaining and reporting data on wetlands in Puerto Rico and the U.S. Virgin Islands, it is virtually impossible to go much beyond percent survival, growth measurements, and areal cover measurements as reasonable criteria for determining success. This should improve as more data are obtained and centralized for review.

An example of the problem is establishing a target goal for the number of invertebrate species and their density in a created/restored wetland. Baseline data from tidal wetlands in Puerto Rico and the U.S. Virgin Islands are minimal and thus establishing a criterion such as 30,000 organisms/m² as "successful" is impossible. An alternative is the comparison of a control

wetland to the created/restored one. Due to natural variations in wetlands that may appear identical to an observer, variances in faunal densities as great as 50% are not uncommon. of Only by careful study existing created/restored wetlands in comparison with adjacent control areas can any general criteria be established. Because this has not been done in Puerto Rico or the U.S. Virgin Islands, we must work with what we have until such data is available.

What do you monitor and how? First, it is important to describe in detail, using maps and photographs, what was done at the site. How big was it? What were the slopes and elevations? What tidal benchmark was used? What types and numbers of plants were installed, and where and when?

Second, some sampling regime needs to be established that will be repeated over a period of time. The typical standard is quarterly sampling for two years. This results in reports issued at time zero (completion of construction and planting), 3, 6, 9, 12, 15, 18, 21 and 24 months for a total of nine reports. Longer times may be required for monitoring forested wetlands and monitoring intervals may lengthen as the monitoring period increases.

Third, a sampling program involving either pre-established plots or random plots determined at each monitoring inspection needs to be described and justified. Broome (this volume) supports stratified random sampling with sampling in each elevation zone. The sampling program should begin at the completion of construction and/or planting (time zero).

Fourth, each sampling should include photographs taken from the same position and angle during each monitoring episode to illustrate to the report reviewer what is happening at the site (Figure 8).

Finally, the last report should summarize all the results with appropriate graphs, and compare the results with 1) the previously established goals, and 2) literature values for parameters measured.

This monitoring program is most easily accomplished by making it a condition of the permit and requiring the permittee to pay for it. Few federal or state regulatory agencies have the staff or funds to conduct detailed compliance monitoring themselves. Simply inspecting the site once or twice during the course of the permit is an accomplishment for agency personnel, and the reports with photographs are an important compliance monitoring tool.

With regard to the parameters to be

measured, percent survival of installed plant materials and/or volunteer recruitment within plots should be measured and extrapolated to conditions describe the across the created/restored area. Plots are important because, except for small planting areas, counting hundreds or thousands of units individually can be tedious, expensive, and errorprone. One meter square plots are typically sufficient for tidal marsh plantings. Four meter square (2 m x 2 m) plots may be better for tree species. The absolute number of plots will depend on site size; Broome (this volume) suggests fifteen as a minimum.

Each planting unit or volunteer in the plot should be measured for height and the percent cover in the plot estimated. If random units are chosen each time for measurement, a quadrat can be centered over them for measurements. For herbaceous species like giant sedge, culm (stem) density can be measured using 10 cm x 10 cm quadrats. For mangroves, plant height and prop root or pneumatophore number can be noted.

Above-ground and below-ground biomass of herbaceous species can be measured by clipping at ground level, taking core samples, and separating plant material out for drying and weighing (see Broome, this volume). It is not practical to measure biomass of mangroves because this involves destructive sampling and loss of planting units.

Percent survival alone should not be the sole criterion of success. Low percent survival of rapidly expanding herbaceous marsh species may still provide 100% cover of the area desired. With mangroves, mortality of young mangroves is normal with competition. Pulver (1976) measured the density of mangroves in natural forests in Florida and found that as the stand height (and age) increased, the number of trees decreased. For example, densities of red mangroves decreased from 26.8 trees/m² for 1.2 m tall trees to 8.3 trees/m² for 1.9 m tall trees (p. 13). That represents a survival rate of only 31%; would that be called "successful" in a created/restored system?

Percent cover supplements percent survival as a measurement of expansion of leaf area. Combined with growth and stem density measurements, it provides a good indication of whether a system is healthy and expanding in plant height and cover. What are good rates of growth and coverage to look for? Data are generally absent. Lewis and Crewz (in prep.) will provide some typical target values.

Faunal sampling in created/restored systems is more of an art than a science at present. A number of studies are underway in the continental United States, under the auspices of the National Marine Fisheries Service (Beaufort, North Carolina), U.S. Army Engineer Waterways Experiment Station (Vicksburg, Mississippi) and Florida Department of Natural Resources (St. Petersburg), in created/restored tidal wetland systems in Florida. No similar studies are known to be underway in Puerto Rico or the U.S. Virgin Islands. None of the results have been published at this time. Readers are encouraged to contact these agencies directly for updated publications on the subject.

How long to monitor? Two years is normal for marsh systems. Five years should be the minimum for forested systems. If faunal monitoring is included, eight to ten years are probably necessary to document changes.

MID-COURSE CORRECTIONS

If, during the course of monitoring, it

becomes obvious that the goals will not be met, there are two choices. One is to determine the cause of the problem and correct it. It may be elevation, drainage, source of plant materials, etc. The other choice is to evaluate the habitat value of the system as it exists, and determine if that is sufficient to satisfy regulatory agencies. It is possible that the wetland was a failure (no plant survival) but the project worked from other perspectives--for example, if there is intense use of shallow unvegetated areas by wading birds.

If the first course of action is taken, the cost of the modifications may cause the permittee to challenge the regulatory agency's right to ask for changes in a plan it originally approved. Such questions have been raised in the case of unsuccessful creation/restoration attempts in Florida and usually, the agency has backed down. Careful preparation of permit conditions to provide for mid-course corrections are essential.

INFORMATION GAPS AND RESEARCH NEEDS

CENTRALIZED DATA BANK

As has been stated, Lewis and Crewz (in prep.) note that the lack of a centralized database concerning historical as well as current creation/restoration projects usually hampers any data analyses, and prevents comparisons of projects. Such a condition presently exists in Puerto Rico and the U.S. Virgin Islands. If such a system is developed, it is equally important that the data concerning historical permitted creation/restoration projects be catalogued. No known plans are underway to document this information.

NATURAL PROPAGULE RECRUITMENT VERSUS PLANTING OR TRANSPLANTING

The natural recruitment, survival, and growth rates of volunteer propagules need to be tested for various sizes and densities of installed plant materials to determine the optimum densities needed for certain target coverage rates and habitat utilization. For example, it has been assumed that volunteer mangrove propagule recruitment could not match the success or growth rates of planted nursery-grown mangroves. With costs of \$1,000 to \$200,000 per hectare for planted mangroves (Teas 1977, Lewis 1981), significant savings could occur if natural recruitment proved effective. Particularly with limited public funds available for habitat restoration, the cost-effectiveness of particular plant materials needs to be documented.

TRANSPLANTING LARGER MANGROVES

As noted, the success of transplanting larger (>2 m tall) mangroves has generally not been good. The salvage of larger mangroves destined for destruction might prove valuable if larger trees could be moved successfully.

COMPARABLE GROWTH RATES OF MANGROVE PROPAGULES AND SEEDLINGS

Is it necessary to plant 1-2 year old nurserygrown seedlings in order to achieve more rapid cover, or will natural propagule recruitment, or planted or broadcast propagules achieve equivalent growth? The previously described data of Goforth and Thomas (1980) needs amplification.

RATE OF FAUNAL RECRUITMENT

A comparison of sites of different ages in a synoptic manner is needed to determine how rapidly faunal recruitment takes place, and whether supplementing the process is necessary.

FUNCTIONAL EQUIVALENCY

A multi-parameter comparison of created/ restored systems with several natural areas is needed to determine which functional values (habitat, water quality, primary production, etc.) can be re-established, and over what time frame.

REGIONAL CREATION/RESTORATION PLANS

Wetland creation and/or restoration needs to be examined as a need of the regional ecosystem, with the possible outcome that out-of-kind creation/restoration is deemed acceptable in some instances to compensate for the loss at another site of a distinct habitat type such as swamp forest.

LITERATURE CITED

- Beever, J.W. 1986. Mitigative Creation and Restoration of Wetland Systems--A Technical Manual for Florida. Draft Report. Fla. Dept. of Environmental Regulation, Tallahassee, Florida.
- Birkitt, B.F. 1984. Considerations for the functional restoration of impounded wetlands, p. 44-59. In F.J.
 Webb, Jr. (Ed.), Proc. 10th Ann. Conf. Wetlands Restoration and Creation. Hillsborough Community College, Tampa, Florida.
- Carlton, J. 1974. Land building and stabilization by mangroves. <u>Environ. Conserv.</u> 1:285-294.
- Cintron, G., A.E. Lugo, D.J. Pool, and G. Morris. 1978. Mangroves of arid environments in Puerto Rico and adjacent islands. <u>Biotropica</u> 10(2):110-121.
- Cowardin, L.M., V. Carter, F.C. Golet, and E.T. La Roe. 1979. Classification of Wetlands and Deepwater Habitats of the United States. U.S. Fish & Wildlife Service, Office of Biological Services 79/31.
- del Llano, M. 1985. Inventario de terrenos anegadizos y habitats de aguas profundas de Puerto Rico, p. 93-111. In D.A. Scott, M. Smart, and M. Carbonell (Eds.), Report XXXI Ann. Meeting International Waterfowl Research Bureau. IWRD Slimbridge, Glos. GL27BX, England.
- del Llano, M., J.A. Colon, and J.L. Chabert. 1986. Puerto Rico, p. 559-571. In D.A. Scott and M. Carbonell (compilers), A Directory of Neotropical Wetlands. IUCN Cambridge and IWRB Slimbridge, U.K.
- Environmental Laboratory. 1978. Preliminary Guide to Wetlands of Puerto Rico. Technical Rep. Y-78-3. U.S. Army Engineer Waterways Experiment Station, Vicksburg, Mississippi.
- Ewel, J.J. and J.L. Whitmore. 1973. The Ecological Life Zones of Puerto Rico and the U.S. Virgin Islands. Forest Service Research paper ITF-18. Rio Piedras, Puerto Rico.
- Getter, C.D., G. Cintron, B. Dicks, R.R. Lewis, and E.D. Seneca. 1984. The recovery and restoration of salt marshes and mangroves following an oil spill, Ch. 3, p. 65-113. In J. Cairns, Jr. and A. Bulkema, Jr. (Eds.), Restoration of Habitats Impacted by Oil Spills. Butterworth Publishers, Boston, Massachusetts.

- Gill, A.M. 1971. Mangroves--is the tide of public opinion turning? Fairchild Trop. Gard. Bull. 26:5-9.
- Goforth, H.W. and J.R. Thomas. 1980. Planting of red mangroves (<u>Rhizophora mangle</u> L.) for stabilization of marl shorelines in the Florida Keys, p. 207-230. In D. P. Cole (Ed.), Proc. 6th Ann. Conf. Wetlands Restoration and Creation. Hillsborough Community College, Tampa, Florida.
- Holdridge, L.R. 1947. Determination of world plant formations from simple climatic data. <u>Science</u> 105:367-368.
- Holdridge, L.R. 1967. Life Zone Ecology. Provisional edition. Tropical Science Center, San Jose, Costa Rica.
- Island Resources Foundation. 1977. Marine Environments of the Virgin Islands. Tech. Suppl. No. 1. Virgin Islands Planning Office, Coastal Zone Management Program.
- Lewis, R.R. 1979. Large scale mangrove planting on St. Croix, U.S. Virgin Islands, p. 231-242. In D.P. Cole (Ed.), Proc. 6th Ann. Conf. Wetlands Restoration and Creation. Hillsborough Community College, Tampa, Florida.
- Lewis, R.R. 1981. Economics and feasibility of mangrove restoration, p. 88-94. In P.S. Markouts (Ed.), Proc. U.S. Fish Wildl. Serv. Workshop on Coastal Ecosystems of the Southeastern United States. Washington, D.C.
- Lewis, R.R. 1983. Impact of oil spills on mangrove forests, p. 171-183. In H.J. Teas (Ed.), Biology and Ecology of Mangroves. Tasks for Vegetation Science 8. Dr. W. Junk, The Hague.
- Lewis, R.R. 1986. Status of Mangrove Forests, Roosevelt Roads Naval Station, Puerto Rico. Report to Ecology & Environment, Inc.
- Lewis, R.R. In press. Management and restoration of mangrove forests in Puerto Rico, U.S. Virgin Islands and Florida, U.S.A. Proc. International Symp. Ecology and Conservation of the Usumacinta-Grijalva Delta, Mexico; 1987 February 2-6; Villahermosa, Tabasco, Mexico.
- Lewis, R.R. and D.W. Crewz. In prep. An Analysis of the Reasons for Success or Failure of Attempts to Create or Restore Tidal marshes and Mangrove

Forests in Florida. Florida Sea Grant Project R/C-E-24, University of Florida, Gainesville, Florida.

- Lewis, R.R. and K.C. Haines. 1981. Large scale mangrove planting on St. Croix, U.S. Virgin Islands: second year, p. 137-148. In D.P. Cole (Ed.), Proc. 7th Ann. Conf. Restoration and Creation of Wetlands. Hillsborough Community College, Tampa, Florida.
- Lewis, R.R., R. Lombardo, B. Sorrie, G. D'Aluisio-Guerrieri, and R. Callahan. 1981. Mangrove Forests of Vieques, Puerto Rico. Vol. I, Management Report, 42 pp. Vol. II, Data Report.
- Lugo, A.E. and G. Cintron. 1975. The mangrove forests of Puerto Rico and their management, p. 825-846. In G.E. Walsh, S.C. Snedaker, and H.J. Teas (Eds.), Proc. International Symp. Biology and Management of Mangroves. East-West Center, Honolulu, Hawaii.
- Lugo, A.E. and S.C. Snedaker. 1974. The Ecology of Mangroves. <u>Ann. Rev. Ecology & Systematics</u> 5:39-64.
- Mangrove Systems, Inc. 1985. Status of Mangroves on Vieques, Puerto Rico. Report to the U.S. Navy.
- Martinez, R., G. Cintron, and L.A. Encarnacion. 1979. Mangroves in Puerto Rico: A Structural Inventory. Final report to the Office of Coastal Zone Management, NOAA. Dept. of Natural Resources, Area of Scientific Research, Government of Puerto Rico.
- NOAA. 1977. Puerto Rico Coastal Management Program and Draft Environmental Impact Statement. U.S. Dept. of Commerce, National Oceanic & Atmospheric Admin., Office of Coastal Zone Management, Washington, D.C.

- NOAA. 1986. Tide Tables 1987, East Coast of North America and South America Including Greenland. NOAA, Washington, D.C.
- Norton, R.L. 1986. United States Virgin Islands, p. 585-596. In D. A. Scott and M. Carbonell (compilers), A Directory of Neotropical Wetlands. IUCN Cambridge and IWRB Slimbridge, U.K.
- Pulver, T.R. 1976. Transplant Techniques for Sapling Mangrove Trees, <u>Rhizophora</u> mangle, <u>Laguncularia racemosa</u>, and <u>Avicennia</u> <u>germinans</u>, in Florida. Fla. Dept. Nat. Resources Mar. Res. Publ. 22.
- Reark, J.B. 1983. An <u>in situ</u> fertilizer experiment using young <u>Rhizophora</u>, p. 166-180. In F.J. Webb, Jr. (Ed.), Proc. 9th Ann. Conf. on Wetlands Restoration and Creation. Hillsborough Community College, Tampa, Florida.
- Reark, J.B. 1984. Comparisons of nursery practices for growing of <u>Rhizophora</u> seedlings, p. 187-195. In F.J. Webb, Jr. (Ed.), Proc. 10th Ann. Conf. on Wetlands Restoration and Creation. Hillsborough Community College, Tampa, Florida.
- Stephen, M.F. 1984. Mangrove restoration in Naples, Florida, p. 201-216. In F.J. Webb, Jr. (Ed.), Proc. 10th Ann. Conf. Wetlands Restoration and Creation. Hillsborough Community College, Tampa, Florida.
- Teas, H.J. 1977. Ecology and restoration of mangrove shorelines in Florida. <u>Environ. Conserv.</u> 4:51-58.
- Woodhouse, W.E., Jr. and P.L. Knutson. 1982. Atlantic coastal marshes, Ch. 2, p. 45-109. In R.R. Lewis (Ed.), Creation and Restoration of Coastal Plant Communities. CRC Press, Boca Raton, Florida.
- Zuberer, D. 1977. Biological nitrogen fixation: a factor in the establishment of mangrove vegetation, p. 37-56. In R.R. Lewis and D.P. Cole (Eds.), Proc. 3rd Ann. Conf. Restoration of Coastal Vegetation in Florida. Hillsborough Community College, Tampa, Florida.

APPENDIX I: RECOMMENDED READING

- del Llano, M., J.A. Colon, and J.L. Chabert. 1986. Puerto Rico, p. 559-571. In D.A. Scott and M. Carbonell (compilers), A Directory of Neotropical Wetlands. IUCN Cambridge and IWRB Slimbridge, U.K.
- Hamilton, L.S. and S.C. Snedaker. 1984. Handbook for Mangrove Area Management. United Nations International Union for the Conservation of Nature and Natural Resources, Environment and Policy Institute, East-West Center, Honolulu, Hawaii.
- Island Resources Foundation. 1977. Marine Environments of the Virgin Islands. Tech. Suppl. No. 1. Virgin Islands Planning Office, Coastal Zone Management Program.
- Lewis, R.R. 1981. Economics and feasibility of mangrove restoration, p. 88-94. In P.S. Markouts (Ed.), Proc. U.S. Fish Wildl. Serv. Workshop on Coastal Ecosystems of the Southeastern United States. Washington, D.C.
- Lewis, R.R. (Ed.). 1982. Creation and Restoration of Coastal Plant Communities. CRC Press, Boca Raton, Florida.
- Lewis, R.R. 1983. Impact of oil spills on mangroves. Proc. 2nd Ann. International Symp. on Biology and Management of Mangroves, Papua, New Guinea.

- Lewis, R.R. In press. Management and restoration of mangrove forests in Puerto Rico, U.S. Virgin Islands, and Florida, U.S.A. Proc. International Symp. Ecology and Conservation of the Usumacinta-Grijalva Delta, Mexico; 1987 February 2-6; Villahermosa, Tabasco, Mexico.
- Lugo, A.E. and G. Cintron. 1975. The mangrove forests of Puerto Rico and their management, p. 825-846. In G.E. Walsh, S.C. Snedaker, and H.J. Teas (Eds.), Proc. International Symposium on Biology and Management of Mangroves. East-West Center, Honolulu, Hawaii.
- Martinez, R., G. Cintron, and L.A. Encarnacion. 1979. Mangroves in Puerto Rico: A Structural Inventory. Final Report to the Office of Coastal Zone Management. NOAA, Dept. of Natural Resources, Area of Scientific Research, Government of Puerto Rico.
- Norton, R.L. 1986. United States Virgin Islands, p. 585-596. In D.A. Scott and M. Carbonell (compilers), A Directory of Neotropical Wetlands. IUCN Cambridge and IWRB Slimbridge, U.K.
- Yanez-Aranciba, A. 1978. Taxonomy, Ecology and Structure of Fish Communities in Coastal Lagoons with Ephemeral Inlets on the Pacific Coast of Mexico. Centro. Cienc. del Mar. y Limnol., Univ. Nal. Auton. Mexico, Publ. Exp. 2:1-306.

APPENDIX II: PROJECT PROFILES

ALUCROIX CHANNEL

Locale: Port Alucroix Channel, south shore of St. Croix, U.S. Virgin Islands.

Latitude/Longitude: 17°42.00'N / 64°46.00'W.

Permit Numbers: None.

Age: Ten years.

Size: 3.8 ha.

Species Present: Rhizophora mangle, Avicennia germinans.

Site Description:

Former oil spill site used as mitigation for impoundment of 7.4 ha of mangroves by Martin Marietta Alumina. Planted with red mangroves in 1978-79.

Goals of Project: Re-establish mangrove forest as mitigation.

Judgement of Success: Successful.

Contact: Roy R. Lewis III Lewis Environmental Services, Inc. P.O. Box 20005 Tampa, FL 33622-0005 813/889-9684

Reports: Lewis 1979. Lewis and Haines 1981.

SUAREZ CANAL

Locale: Suarez Canal, east of San Juan, Puerto Rico.

Latitude/Longitude: 18°26.06'N / 65°59.20'W.

Permit Numbers: None.

Age: Four years.

Size: 0.25 ha.

Species Present: <u>Rhizophora mangle</u>, <u>Laguncularia</u> racemosa.

Site Description:

Mitigation areas (two) scraped down from uplands and planted with red mangrove propagules, for the Federal Aviation Administration which had filled mangroves adjacent to San Juan Airport without permits.

Goals of Project: Create mangrove area from uplands.

Judgement of Success: Successful.

Contact: Roy R. Lewis III Lewis Environmental Services, Inc. P.O. Box 20005 Tampa, FL 33622-0005 813/889-9684

BAHIA TAPON

Locale: South coast of Vieques, Puerto Rico.

Latitude/Longitude: 18°06.66'N / 65°24.54'W.

Permit Numbers: None.

Age: Six years.

Size: One ha.

Species Present: <u>Rhizophora mangle</u>, <u>Avicennia</u> germinans, Laguncularia racemosa, <u>Conocarpus</u> erectus.

Site Description:

Former fringe forest isolated by pipeline and road. Re-opened in June 1981 by excavating to establish former tidal connection.

Goals of Project: Allow return of tidal connection and natural revegetation.

Judgement of Success: Successful.

Contact: Roy R. Lewis III Lewis Environmental Services, Inc. P.O. Box 20005 Tampa, FL 33622-0005 81 3/889-9684

Reports: Lewis et al. 1981. Lewis in press. Mangrove Systems, Inc. 1985.

BAHIA DE LA CHIVA

Locale: South coast of Vieques, Puerto Rico.

Latitude/Longitude: 18°06.90'N / 65°23.50'W.

Permit Numbers: None.

Age: Four years.

Size: Three ha.

Species Present: <u>Rhizophora mangle</u>, <u>Avicennia</u> germinans, <u>Laguncularia racemosa</u>.

Site Description:

Salt pond partially impounded due to causeway; causeway replaced by a bridge in 1983.

Goals of Project: Allow free exchange of tidal waters and drainage waters through an ephemeral opening to the ocean.

Judgement of Success: Successful.

Contact Roy R. Lewis III Lewis Environmental Services, Inc. P.O. Box 20005 Tampa, FL 33622-0005 813/889-9684

Reports: Lewis et al. 1981. Lewis in press. Mangrove Systems, Inc. 1985.

LAGUNA BOCA QUEBRADA

Locale: Western end of Vieques, Puerto Rico.

Latitude/Longitude: 18°06.33'N / 65°34.59'W.

Permit Numbers: None.

Age: Two years.

Size: Fifteen ha.

Species Present: Rhizophora mangle, Avicennia germinans, Laguncularia racemosa.

Site Description:

Salt pond artificially isolated by road construction, causing death of 15 ha of mangroves. Road use was stopped by U.S. Navy and area was reopened in 1985.

Goals of Project: Allow free exchange of tidal waters and drainage waters through an ephemeral opening to the ocean.

Judgement of Success: Successful.

Contact Roy R. Lewis III Lewis Environmental Services, Inc. P.O. Box 20005 Tampa, FL 33622-0005 813/889-9684

Reports Lewis et al. 1981. Lewis in press. Mangrove Systems, Inc. 1985.

The following project descriptions are taken from U.S. Army Corps of Engineers' Public Notices. The status of these projects is unknown but all involve some proposed wetland restoration, creation or enhancement. They deserve further investigation.

EL TUQUE LAGOON

Locale: Ponce, Puerto Rico.

Latitude/Longitude: Not provided in permit application.

Permit Numbers: 83F-5032, 85IPD-20524, 87IPM-20069.

Age: Unknown.

Size: Unknown.

Species Present: Unknown.

Site Description:

Multiple permits for fill in mangroves with some involving mangrove restoration or creation as mitigation.

Goals of Project: Unknown.

Judgement of Success: Unknown.

Contact Juan Molina U.S. Army Corps of Engineers 400 Fernandez Juncos Avenue San Juan, PR 00901 809/753-4996 or 809/753-4974

SUAREZ CANAL II

Locale: Suarez Canal, near Carolina, Puerto Rico.

Latitude/Longitude: Not provided in permit application.

Permit Numbers: 87IPM-20759.

Age: Unknown.

Size: Unknown.

Species Present: Unknown.

Site Description:

After-the-fact permit for unauthorized filling of 0.12 ha of mangroves.

Goals of Project: Unknown.

Judgement of Success: Unknown.

Contact: Juan Molina

U.S. Army Corps of Engineers 400 Fernandez Juncos Avenue San Juan, PR 00901 809/753-4996 or 809/753-4974

SOUTHGATE POND

Locale: Southgate Pond, St. Croix, U.S. Virgin Islands.

Latitude/Longitude: 17°45'30"N / 64°31'30"W.

Permit Numbers: Unknown.

Age: Unknown.

Size: Unknown.

Species Present: Unknown.

Site Description:

Proposed development with filling of 2.7 ha of wetlands in a salt pond, and pond enhancement plan as mitigation.

Goals of Project: Unknown.

Judgement of Success: Unknown.

Contact Juan Molina U.S. Army Corps of Engineers 400 Fernandez Juncos Avenue San Juan, PR 00901 809/753-4996 or 809/753-4974

BACARDI CORPORATION

Locale: Catano, Puerto Rico.

Latitude/Longitude: Unknown.

Permit Numbers: 87IPM-20656.

Age: Unknown.

Size: Unknown.

Species Present: Avicennia germinans.

Site Description:

Proposed fill in 0.5 ha of wetlands; mitigation not described.

Goals of Project: Unknown.

Judgement of Success: Unknown.

Contact: Juan Molina U.S. Army Corps of Engineers 400 Fernandez Juncos Avenue San Juan, PR 00901 809/753-4996 or 809/753-4974

SUGAR BAY

Locale: Salt River, St. Croix, U.S. Virgin Islands.

Latitude/Longitude: 17°6.5'N /64°4.5'W.

Permit Numbers: 86IPB-20899.

Age: Unknown.

Size: Unknown.

Species Present: Unknown.

Site Description:

Planting of approximately 250 m of shoreline with red, black and white mangroves as mitigation for work related to a marine development.

Goals of Project: Unknown.

Judgement of Success: Unknown.

Contact Juan Molina U.S. Army Corps of Engineers 400 Fernandez Juncos Avenue San Juan, PR 00901 809/753-4996 or 809/753-4974

TRES MONJITAS CANAL

Locale: Tres Monjitas Canal, San Juan, Puerto Rico.

Latitude/Longitude: Unknown.

Permit Numbers: 84F-1156,

Age: Unknown.

Size: Approximately seven ha.

Species Present: Unknown.

Site Description:

Mitigation associated with the Martin Pena navigation channel, Agua-Guagua project.

Goals of Project: Unknown.

Judgement of Success: Unknown.

Contacts Juan Molina U.S. Army Corps of Engineers 400 Fernandez Juncos Avenue San Juan, PR 00901 809/753-4996 or 809/753-4974

> Ricardo Corominas, P.E. Redondo Construction Corp. G.P.O. Box 4185 San Juan, PR 00936

APPENDIX III

. •

404 PERMIT REVIEW CHECKLIST (COASTAL WETLANDS IN PUERTO RICO AND THE U.S. VIRGIN ISLANDS)

APPI	LICATION FORM	YES	NO
A.	Is the area of fill or excavation in wetlands clearly indicated?		
B.	Is the type and function of the wetland to be filled or excavated described?		
C.	Is the type and function of the created or restored wetland intended for mitigation clearly indicated?		······ ·
APPI	LICATION DRAWINGS		
A.	Are the fill or excavation areas clearly indicated by type and acreage on a plan view?		_
B.	Do the cross-sections show elevations relative to NGVD?		
C.	Are the elevations appropriate? Are they justified in a separate narrative?	_	_
D.	Is a particular tidal benchmark referenced as having been used to establish site elevations?	_	
E.	Is the restoration/creation area shown as being flat? (It shouldn't be).		
F.	Is drainage of the restoration/creation area provided with a distinct tidal swale or ditch?		
G.	Are there provisions for excluding access by humans and grazing animals?	<u> </u>	
H.	Is the upland edge stabilized?		
I.	Are the source(s), spacing and number of plants per unit area specified?	<u></u>	
APPI	LICATION NARRATIVE		-
A.	Is there a separate application narrative describing the project and the proposed wetlands mitigation? If not, inquire as to whether it was provided in the application but not forwarded to you.	_	
B.	Does the narrative adequately describe the mitigation and include justification for elevations, slope, planting and monitoring reports, including reference to previous work of the consultant or published litera- ture?	· .	-
C.	Are you to receive copies of the monitoring reports directly from the consultant or applicant? If not, request direct submittal.		
D.	Are clear success criteria stated?		_
E.	Do the methods of measuring success follow standard protocol?		
F.	Are clear mid-course correction plans outlined with a decision date (i.e., three months post-construction)?	_	
G.	Is the mitigation plan preparer's name provided? Does he have a track record? Is it satisfactory?		<u> </u>

CREATION, RESTORATION, AND ENHANCEMENT OF MARSHES OF THE NORTHCENTRAL GULF COAST

Robert H. Chabreck Louisiana State University Agricultural Center School of Forestry, Wildlife, and Fisheries

ABSTRACT. Coastal marshes of the Northcentral Gulf Coast encompass over 1.2 million ha and comprise almost 50% of the coastal marshes of the United States, excluding Alaska. The region includes portions of Alabama, Mississippi, Louisiana, and Texas. Over 80% of the marshes in this region occur in Louisiana because of the influence of the Mississippi River. Salt, brackish, intermediate, and fresh marshes are well represented within the region.

Marshes have been created from dredged material deposited in shallow waters and by controlled diversion of river flow to direct sedimentation to specific sites. Plantings are seldom made on dredged material in Louisiana because of the large area to be planted and the fact that natural colonization is rapid. In fresher marshes, dredged material is left as levees after canals are dug that connect to salt water sources. Levees reduce salt water contamination and drainage of the marsh. Dredge material is usually planted in Texas, Mississippi, and Alabama to stabilize the material and hasten marsh development.

In tidal marshes, construction of weirs is the most widely used enhancement practice. Impoundments provide a mechanism for controlling water depth and salinity and regulating plant growth. But impoundments can only be constructed in marshes that will support a continuous levee system. Freshwater diversion from the Mississippi River has been used on a small scale for marsh restoration and enhancement but could be used to improve vast areas of the rapidly deteriorating marshes of southeastern Louisiana.

Precise information is needed on subsidence rates of individual localities for planning marsh creation and restoration projects. Methods for maximizing subdelta development and determining best use of dredged material are needed.

OVERVIEW OF REGION

CHARACTERISTICS OF REGION

Physiography

The Gulf Coastal Plain gently slopes toward the Gulf of Mexico and forms the coastal region of the Northcentral Gulf Coast in Alabama, Mississippi, Louisiana, and Texas. The coastal region is bordered by a broad continental shelf in the Gulf of Mexico, which contains relatively shallow water near shore. These conditions have enhanced development of marshes and barrier islands. Many rivers empty into the Gulf in this region and contain embayments that contribute to estuarine environments.

<u>Climate</u>

Climate of the region is temperate, with hot summers and mild winters, although several freezes occur each winter. The growing season averages about 300 days. Most of the region ishumid, and rainfall in the eastern portion averages between 140 and 150 cm (Stout 1984). Rainfall rates decrease westward along the Texas coast and range from 140 cm at the Sabine River to less than 75 cm at the Rio Grande River (Diener 1975). The Gulf coast is characterized by southerly to southeasterly prevailing winds that are an important source of atmospheric moisture. Hurricanes are common in the region and have had a detrimental effect on marshes, beaches, and barrier islands of the area.

<u>Tides</u>

Normal tidal range is between 30 and 60 cm, but the level of individual tides varies with the phase of the moon, direction and velocity of the wind, and other factors. Lowest tides occur during winter when strong northerly winds are present. Highest tides are associated with hurricanes, and tide levels of 1 to 2 m above normal occur in some portion of the region almost.every year (Marmer 1954).

Water Salinity

Water salinity varies within the region and is largely governed for a particular site by its proximity to the Gulf of Mexico, tide water access to the site, recent rainfall rates, and river discharge. Water salinity in the adjacent Gulf of Mexico usually ranges from 20 to 25 ppt and is less than normal sea water (36 ppt). However, in the Laguna Madre of Texas or in high marsh ponds where Gulf water may be trapped, water salinity may be concentrated through evaporation and exceed that of sea water (Diener 1975).

Salinity levels are usually quite high where water from the Gulf of Mexico enters adjacent marshes. As Gulf water moves inland by tidal action, it mixes with fresher water draining from interior regions toward the Gulf. Consequently, water salinity gradually declines from the coastline to the interior reaches of the coastal marshes. Marsh vegetation varies in its tolerance to water salinity, and plants are grouped into communities having similar tolerances and are referred to as vegetation or marsh types.

Water salinity is the primary factor affecting plant distribution. Four distinct marsh types have been identified in the region (Penfound and Hathaway 1938, Chabreck 1972): salt, brackish, intermediate, and fresh. Since water salinity declines on a gradient moving inland from the Gulf of Mexico, the marsh types generally occur in bands parallel to the shoreline.

MARSH TYPES

Geographical Distribution

Coastal marshes of the Northcentral Gulf Coast encompass slightly over 1.2 million ha and comprise almost 50% of the coastal marshes in the United States, excluding Alaska (Alexander et al. 1986). Louisiana contains the largest area of marshes and comprises 81.2% of the region (Table 1). The marshes of Louisiana extend inland from the Gulf for distances ranging from 24 to 80 km and consist of the deltaic plain and the chenier plain. The deltaic plain lies in the southeastern portion of the state and makes up three-fourths of its coastal region (Chabreck 1970). Marshes of the deltaic plain were formed from deposition by the Mississippi River and are unstable and in various stages of degradation (Coleman 1966). The marsh is rapidly subsiding and eroding and being lost at a rate of over 100 km per year (Gagliano et al. 1981). An irregular shoreline with numerous large embayments characterize the area. The deltaic plain has several chains of barrier islands, which represent the outer rim of former deltas of the Mississippi River. Active land building is currently taking place in deltas of the Mississippi River and the Atchafalaya River, which is a distributory of the Mississippi River.

The chenier plain occupies the coasts of southwestern Louisiana and southeastern Texas. Marshes of the chenier plain were formed from Mississippi River sediment that was discharged into the Gulf of Mexico, carried westward by currents, and deposited against the shoreline to form marshland. Interruptions in the depositional process resulted in beach formation, and resumption of deposition caused new marshland to form seaward from the beach. This process caused several beach deposits to be stranded in the marshes. The stranded beaches are locally termed cheniers and represent a major relief feature of the area. Marshes of the chenier plain are underlain by firm clay deposits and will support the weight of levees and dredged material deposits, quite unlike the unstable subsoils of most of the deltaic plain. The chenier plain is bordered by a well developed beach, which has few openings into the Gulf of Mexico (Russell and Howe 1935).

Texas contains 15.6% of the marshes of the Northcentral Gulf Coast. The greatest area of marshland in the state lies between the Sabine River and Galveston Bay and is part of the chenier plain. Westward along the Texas coast, a well developed series of barrier islands are present, and marshes occur along the shores of bays enclosed by the offshore bars (West 1977). An extensive band of tidal flats also borders the shorelines of the bays (Diener 1975).

Mississippi contains 2.3% of the coastal marshes of the region. The greatest area of marshland is in the southwestern portion of the state and comprises a portion of the deltaic plain (Eleuterius 1973). Marshes along the Alabama coast comprise less than 1% of the Northcentral Gulf Coast marshes. In Alabama and adjacent areas of the Mississippi coast, marshes are small, disjunct, and limited to low alluvial deposits along protected bay shores and rivers (West 1977). A series of barrier islands occur offshore of both states (Crance 1971, Eleuterius 1973).

Description of Types

Since the major area of marshland in the region is in Louisiana and adjacent portions of Texas and Mississippi, most descriptions of marsh types relate to that area. The marsh types (salt, brackish, intermediate, and fresh) not only contain characteristic associations of plant species but also vary in hydrological patterns, soils, fish and wildlife values, and ecological functions performed.

Salt Marsh--

Salt marsh makes up 28.2% of the coastal marshes of the region (Table 1). This type generally occupies a narrow zone adjacent to the shoreline of the Gulf of Mexico and embayments. It is quite extensive in the deltaic plain because the broken shoreline allows tide water to move far inland.

Salt marsh has the greatest tidal fluctuation of all marsh types and contains a well developed drainage system. Water salinity averages 18.0 ppt (range: 8.1 to 29.4 ppt), and soils have a lower organic content (mean: 17.5%) than fresher types located further inland (Chabreck 1972). Vegetation within this type is salt-tolerant and is dominated by smooth cordgrass (Spartina <u>alterniflora</u>), salt grass (Distichlis spicata), and black rush (Juncus roemerianus).

Brackish Marsh--

Brackish marsh comprises 30% of the total marsh area of the region. This type lies inland from the salt marsh type, is further removed from the influence of saline Gulf waters, but is still subject to daily tidal action. Normal water depth exceeds that of salt marsh, and soils contain higher organic content (mean: 31.2%). Water salinity averages 8.2 ppt (range: 1.0-18.4 ppt). This marsh type characteristically contains numerous small bayous and lakes.

Brackish marsh contains greater plant diversity than salt marsh and is dominated by two perennial grasses, marshhay cordgrass (<u>Spartina patens</u>) and <u>D. spicata</u>. An important wildlife food plant of brackish marsh, Olney bulrush (<u>Scirpus olneyi</u>), grows best in tidal marsh free from excessive flooding, prolonged drought, and drastic salinity changes. <u>S. olnevi</u> is, however, crowded out by <u>S. patens</u> unless stands of <u>S. olneyi</u> are periodically burned. Wigeongrass (<u>Ruppia maritima</u>), the dominant submerged aquatic plant of brackish marsh, is a preferred food of ducks and coots (<u>Fulica</u> <u>americana</u>).

Intermediate Marsh--

The intermediate marsh type lies inland from the brackish type and comprises 14.7% of the marsh area of the region. Intermediate marsh receives some influence from tides, and water salinity averages 3.3 ppt (range: 0.5 to 8.3 ppt). Water levels are slightly higher than in brackish marsh, and soil organic content averages 33.9%. Plant species diversity is high, and the type contains both halophytes and freshwater species used as food by a wide variety of herbivores. <u>S. patens</u> dominates intermediate marsh as it does brackish marsh, but to a lesser degree. Some of the common marsh plants in intermediate zones are giant reed (<u>Phragmites australis</u>), narrowleaf arrowhead (<u>Sagittaria</u> <u>lancifolia</u>), and waterhyssop (<u>Bacopa monnieri</u>). This type also contains an abundance of submerged aquatic plants that are important foods for ducks and coots.

Fresh Marsh--

Fresh marsh makes up 27.1% of the marshes of the Northcentral Gulf Coast. It occupies the zone between the intermediate marsh and the Prairie formation or the forested wetlands in the alluvial plain of major river systems. Fresh marsh is normally free from tidal influence, and water salinity averages only 1.0 ppt (range: 0.1 to 3.4 ppt). Because of slow drainage, water depth and soil organic content (mean: 52.0%) are greatest in fresh marsh. In some fresh marshes, soil organic matter content exceeds 80%, and the substrate for plant growth is a floating organic mat referred to as "flotant" by Russell (1942). Fresh marsh supports the greatest diversity of plants and contains many species that are preferred foods of wildlife. Dominant plants include maidencane (<u>Panicum hemitomon</u>), spikerrush (<u>Eleocharis</u> spp.), <u>S. lancifolia</u>, and alligatorweed (Alternanthera philoxeroides). The type also contains many submerged and floatingleafed aquatic plants of value as wildlife foods. Some floating aquatics, such as water hyacinth (Eichhornia crassipes), form dense stands that block waterways and are considered pest plants.

FUNCTIONS PERFORMED

Fish and Wildlife Habitat

Coastal marshes and their associated water bodies provide valuable habitat for fish and wildlife. Salt and brackish marshes and the adjacent estuaries are important nursery grounds for many species of marine fish and crustaceans that spawn in the Gulf of Mexico (Gunter 1967). Also, some species complete their entire life cycle in estuarine waters (Chapman 1973). Water bodies associated with fresh and intermediate marshes also support abundant fisheries resources.

Coastal marshes provide important habitat for birds, mammals, reptiles, and amphibians. The number of species in each group generally decreases as the water salinity of the marsh type increases (Table 2). Groups with greatest sporting or commercial value include waterfowl, fur bearing animals, and alligators (<u>Alligator</u>

State		Size of mar	sh types (hectares x	100)	
	Salt	Brackish	Intermediate	Fresh	Total
Alabama	28	31	15	28	102
Mississippi	75	83	42	· 78	278
Louisiana	2,663	2,959	1,480	2,762	9,864
Texas	665	569	247	418	1,899
Total	3,431	3,642	1,784	3,286	12,143

 1 The total area of marsh by state is from Alexander et al. (1986). Distribution of marsh types by state is from Chabreck (1972), Diener (1975), and Crance (1971).

		Marsh ty	pes	
Wildlife groups	Salt	Brackish	Intermediate	Fresh
Birds	100	89	91	88
Mammals	8	11	11	14
	4	16	16	24
Reptiles Amphibians	0	5	6	18

 Table 2.
 Number of species of wildlife groups by marsh types along the Northcentral Gulf Coast.¹

¹Source: Gosselink et al. 1979.

mississippiensis). Individuals in these groups utilize all marsh types but greatest densities are usually found in marshes with lower water salinity (Palmisano 1973, McNease and Joanen 1978, Linscombe and Kinler 1985).

Hurricane Protection

A band of marshes and barrier islands along the coast provide a buffer against hurricanes and reduces flooding of interior areas. The marshes absorb the energy of storm waves and provide a drag on the inland rush of storm waters. Coastal facilities separated from the Gulf by a wide band of marshes suffer less damage than those without protective marshes (Craig et al. 1979).

Water Quality Improvement

Coastal marshes improve water quality in estuaries by retaining pollutants or delaying their movement into estuaries. The pollutants include excess nutrients, toxic chemicals, and disease-causing micro-organisms. Some pollutants may settle out in the marsh and be converted by biochemical processes to less harmful forms. Some may remain trapped in the sediments or be taken up by plants and recycled or transported from the marsh (U.S. Congress, Office of Technology Assessment 1984).

EXTENT TO WHICH CREATION/RESTORATION/ ENHANCEMENT HAS OCCURRED

TYPES OF PROJECTS

Marsh Creation

Two types of marsh creation have traditionally been used along the Northcentral Gulf Coast. One type involves creation of marsh from dredged material deposited in shallow water during dredging operations. The other type of marsh creation involved controlled diversion of river flow to direct sedimentation to specific areas.

Much marsh has been created in the region from dredged material placement in shallow However, in almost all cases in water. Louisiana, no special treatments were applied nor attempts made to establish vegetation by planting. In Texas, Mississippi, and Alabama marsh plantings usually accompanied the material placement (Landin 1986), although many plantings were done as part of special investigations. Controlled diversion of river flow to create marsh by sedimentation has been carried out at certain locations on the lower Mississippi River. Expansion of this type of marsh creation has been recommended as a procedure for creating vast areas of new marshland. In fact, an important aspect of diverting one-third of the Mississippi River flow down the Atchafalaya River is creation of additional marsh in the recently emerged delta of the Atchafalaya River (Cunningham 1981).

Marsh Restoration

Marsh restoration primarily involves reestablishment of plants to normal conditions in a deteriorating marsh. Means by which this can be accomplished include diversion of freshwater or sediment into the marsh to offset the factors causing the deterioration. In some situations, the factors causing the deterioration can be regulated or offset by impoundment or by constructing weirs in drainage systems of the marsh. In many instances, such projects may be classified as marsh enhancement.

Diversion of freshwater into marshes is currently used, to a limited extent, at several locations along the lower Mississippi River to restore deteriorating marshes and is being considered in other areas where feasible. Weir construction has been widespread across the Louisiana coast, but marsh impoundment construction in the region has been largely restricted to southwestern Louisiana and southeastern Texas, where soil conditions permit construction of continuous levee systems.

TYPICAL GOALS FOR PROJECTS

Marsh Creation

The goals of projects to create marsh on dredged material are to optimize use of the material, expand the acreage of wetlands, and help slow the erosion process. This activity generally has been successful, but the degree of success varies throughout the region. In marshes with firm foundations, success is greater than in areas were the substrate is poorly consolidated. Without a firm base for support of deposits, the dredged material rapidly subsides and soon sinks below the surface of the water.

Plantings are rarely made on dredged

material in Louisiana, which may partially account for the poor success of marsh creation in some areas. The mason more plantings are not made is because of the large area to be planted and the fact that natural colonization is very rapid. In Texas, Mississippi, and Alabama, dredged material is usually planted to stabilize the material and hasten marsh development.

In fresh and intermediate marshes where salt water intrusion is a problem, dredged material is left as levees after canals are dug. Even where canals cross ponds or small lakes, maintenance of a levee is important. Without a protective levee, salt water may enter through the canal and kill marsh vegetation, or on low tides, the canal will excessively drain the marsh.

The goal of marsh creation by controlled diversion of river flow is to establish new marshland in an area where marsh is rapidly disappearing because of subsidence and erosion. This type of marsh creation has been used on a small scale on the Mississippi River delta. Openings made in banks of distributaries permit river water to flow during flood stages into adjacent shallow water areas. River water deposits its silt load as it spreads out into the quiet shallow waters and its velocity decreases, thus creating small subdeltas.

Success of controlled diversion depends upon proper placement of bank openings so that an adequate flow of water occurs. Also, proper water control structures are essential to prevent excessive flow and channel development. South of New Orleans where the mainline levee is not in place, marsh nourishment is occurring with visible results. A factor that may reduce the effectiveness of this type of marsh creation in the future is a reduction in sediment load carried by the Mississippi River.

Marsh Restoration

Restoring a Gulf coast marsh to its original condition is a costly and, in most cases, an impossible task. Coastal marshes are dynamic systems, and, if it were possible to completely restore a marsh, it could be restored to only one stage in its frequently changing past. Therefore, the goal of restoration should be to maximize productivity and enhance the quality and diversity of the environment within the limits of available resources and technology.

Construction of weirs in drainage systems is the most widely used restoration practice in tidal marshes. The elevation of a weir is established approximately 15 cm below that of surrounding marsh so that water will freely flow over the structure. However, the weir holds a permanent basin of water that functions as a mixing bowl with incoming tides to stabilize water salinity. Weirs greatly increase production of submerged aquatics in marsh ponds (Chabreck 1968, Larrick and Chabreck 1976) and attract ducks to the ponds (Spiller and Chabreck 1975); however, weirs do not change the plant species composition of affected marsh. Also, the weirs reduce ingress and delay egress of aquatic organisms in a marsh (Herke 1979); however, Rogers et al. (1987) found that this problem could be largely mitigated by placing a vertical slot in the weir to allow passage of aquatic organisms.

Impoundments have been constructed in coastal marshes to form wildlife management units but are restricted to marshes, such as thechenier plain, with firm soil that will support continuous levee systems. Impoundment construction requires establishment of adequate water control structures such as weirs, gated culverts, or pumps. Impoundment provides a mechanism for regulating water levels and salinities and controlling plant distribution and species composition. In many marshes that are deteriorating because of excessive salt water intrusion or drainage, impoundment offers the best and, in most cases, the only solution to marsh restoration.

Impoundments have been constructed mainly to improve habitat for ducks, but other forms of wildlife and fisheries also benefit (Chabreck 1980). However, levees that form a barrier to tidal flow also block normal movement of marine organisms and may prevent their access to the enclosed marsh and water bodies. Studies in Louisiana have disclosed that this problem can be partially corrected by opening water control structures at the proper time to allow passage of marine organisms (Davidson and Chabreck 1983).

Freshwater diversion from the Mississippi River has been used on a small scale for marsh restoration but could be used to restore vast portions of the rapidly deteriorating marshes of the deltaic plain. Culverts and siphons are used to move river water during flood stages through or over the flood protection levees. The water is allowed to flow through the marsh, thus adding sediment and nutrients and lowering water salinity in the marsh. The added sediment raises the elevation of the marsh and helps offset land loss. Reducing water salinity and adding nutrients promotes plant growth, increases plant species diversity, and improves the marsh and adjacent water bodies for fish and wildlife. A major handicap of this type of restoration is that it can only be used in marshes in drainage basins adjacent to the freshwater source. Also, areas on the landward side of flood protection levees are usually developed, and diverting river water for marsh nourishment raises not only an environmental but also socioeconomic and political issues.

DREDGE SPOIL

Location and Site Characteristics

Marsh has been created with dredged material at Mobile Bay, Mississippi Sound, Southwest Pass of the Mississippi River, Atchafalaya Bay, Calcasieu Lake, Galveston Bay, Chocolate Bay, Aransas Bay, East Matagorda Bay, and various other sites along the Northcentral Gulf Coast. Project sites included areas along shorelines and in open water away from land. Dredged material was confined within dikes in some areas, but in others, only a temporary breakwater was used to protect planted material. At sites along Southwest Pass of the Mississippi River and in Atchafalaya Bay, spoil was deposited in open water without confinement levees and allowed to revegetate naturally. Most plantings on dredged material have been done on an experimental basis but have yielded valuable information for marsh creation and restoration (Landin and Webb 1986, U.S. Army Corps of Engineers 1986).

Critical Aspects of Project Plans

Construction Considerations-

Site selection for marsh creation projects along the Northcentral Gulf Coast requires field investigations and laboratory tests to evaluate location, bottom topography, wave and water characteristics substrate energy, and including consolidation and sedimentation. If dredging is involved, material may be placed in the disposal site using either hydraulic or mechanical methods. The hydraulic pipeline dredge is the type most commonly used for projects involving marsh creation or restoration. Disposal sites should be as near the excavation site as possible; however, at substantially greater cost, material can be moved through the pipeline for several kilometers with intermediate booster pumps. Other marsh development projects such as impoundments require equal care in site selection, construction design, and other critical factors.

Hydrology-

Important hydrological factors in marsh design are water salinity, tidal range, flood stages, and wave and wind action. Characteristics of wind waves such as height, fetch, period, direction, and probability of occurrence can be obtained from locally collected data. At locations where wind waves are a major consideration, early recognition of the problem may allow either relocation to alternate sites where open-water fetch in the predominant wind direction is minimized, or incorporation of protection structures into project design. Locating sites in low energy environments greatly increases the chances of project success. Tidal range and flood stages are factors that regulate elevation of sites. Water salinity is an important consideration in the selection of species for planting (U.S. Army Corps of Engineers 1986).

Substrate-

Design of substrate at sites for marsh creation requires information regarding desired elevation, slope, shape, orientation, and size of the sites. The design must allow for placement of dredge material within desired limits of required elevations, allowing for consolidation of dredged material and compaction of foundation soils. The design must include predictions of expected settlement. Substrate composed of fine clays and silts may remain in a slurry state for a significant period after placement and require a retaining structure for containment. The final elevation when such substrates dry is much more difficult to predict than when substrates are composed of sandy material, which lose water and dry quickly (U.S. Army Corps of Engineers 1986). Dredged material used as substrate for marsh creation in Galveston Bay was placed on a 0.7% slope from mean low water to over 1 m above mean high water to achieve successful elevation (Webb et al. 1986).

Producing Desired Plant Communities-

Establishment of marsh plants on dredged material can be attained by natural invasion or artificial propagation. In freshwater areas, natural invasion by marsh plants will occur within one growing season. Dredge spoil on the Mississippi and Atchafalaya River deltas that is placed several inches below mean high tide is soon colonized by delta duckpotato (<u>Sagittaria</u> <u>platyphylla</u>).

In other marsh types, several years may be required for natural invasion of marsh plants, and artificial propagation by sprigging of desired species is recommended if establishment of plant cover is desired. Along the Northcentral Gulf Coast, sprigging of <u>S. patens</u> is recommended for sites in intermediate and brackish marshes (Eleuterius 1974). In saltwater areas, <u>S.</u> <u>alterniflora</u> should be sprigged at elevations below mean high tide, and <u>S. patens</u> should be sprigged at elevations above mean high tide (Allen et al. 1978, Landin 1986). Planting material is often collected near the planting site; however, Eleuterius (1974) reported that best success was obtained when cuttings of <u>S. patens</u> and <u>D. spicata</u> were rooted in peat pellets before field planting.

Plantings in the intertidal zone on sandy dredged material along the shoreline of Bolivar Peninsula in Galveston Bay successfully established stands of <u>S. alterniflora</u> and <u>S. patens</u>. A sandbag dike was placed in the intertidal zone and along the flanks to protect a portion of the planting site from wave energy. Also, a fence was erected to exclude goats and rabbits from the site (Allen et al. 1978).

Plantings were first made in 1976, and the size and vigor of the plant community increased each year. The site withstood direct hits of hurricanes in 1983 and 1986 with no noticeable effects (Landin 1986). The density and vigor of plants inside the diked area was considerably greater than that of plants in an adjacent control area. Allen et al. (1978) believed that much of the success in establishment of the plants was related to protection provided by the sandbag dike. They also concluded that, in areas with excessively high wave energies, success is unlikely unless wave energy is dissipated.

Attempts to create marsh in Mobile Bay on a dredged material island where substrate consisted largely of clay was less successful than those in Galveston Bay. Wave energy was moderately high, and a floating tire breakwater and a fixed breakwater were installed to protect plantings of <u>S. alterniflora</u>. The fixed breakwater consisted of a wooden fence onto which automobile tires were mounted in a single row. Plantings were made in the intertidal zone behind both types of breakwaters and in a control area but were successful only behind the floating tire breakwater. Plant spacings of 45 cm and 90 cm were tested (the 45-cm spacing required four times more plants). The 45-cm spacing had lower plant survival but produced stands with greater density. Fertilization of plantings did not increase survival (Allen and Webb 1983).

CONTROLLED DIVERSION OF RIVER FLOW

Preconstruction Considerations

The Mississippi River has historically overflowed its banks, spread out through its many distributaries, and added vast amounts of freshwater and sediment to the Northcentral Gulf Coast. This process was essential not only for developing the spacious marshes of the region but also for their maintenance. During the early 20th century, the Mississippi River was enclosed with levees for flood protection, a process that

terminated the over bank flooding. Most freshwater and sediment is now channeled down one river and deposited in the Gulf of Mexico. One-third of the flow is diverted into the Atchafalaya River where it is actively building new land in a growing delta (Cunningham 1981, Roberts and van Heerden 1982). Diversion of a portion of the flow of the Mississippi River into adjacent marshes and estuaries has been recommended as a procedure for marsh creation and restoration (Gagliano et al. 1973). Freshwater from the river would help offset encroachment of salt water into the deltaic plain marshes, enhance plant growth, and possibly facilitate a seaward advancement of marsh type boundaries. Diversion of sediment would promote subdelta development and facilitate vertical accretion of the marshes.

Critical Aspects of Project Plans

Construction Considerations-

Small-scale freshwater diversion structures have been installed at Bayou Lamoque and Violet Canal. Even though the structures are small and divert only 7 m³/sec., improvements have been noted in wetlands in the immediate area (Chatry and Chew 1985). Opening of the Bonnet Carre Spillway for flood control on the Mississippi River in 1973 and 1975 diverted tremendous amounts of freshwater into Lake Pontchartrain, Lake Borgne, and Mississippi Sound. Changes of marsh types to less saline conditions in marshes east and south of Lake Borgne was attributed to that action (Chabreck and Linscombe 1982). Operation of the Bonnet Carre Spillway on a routine basis has been recommended for improvement of fish and wildlife habitat in the region (Fruge and Ruelle 1980). The U.S. Army Corps of Engineers, New Orleans District, is conducting studies to determine the feasibility of large-scale controlled diversion of freshwater from the Mississippi River into nearby estuarine areas. The studies have indicated that recommended fish and wildlife habitat changes could be met 9 out of 10 years with strategically placed structures. This would include a 300 m³/sec. diversion structure in the vicinity of Davis Pond in the Barataria Basin (west of the river) and a 187 m^{3}/sec . structure at Caernarvon in the Breton Sound Basin (east of the river) (Chatry and Chew 1985).

Hydrology-

Freshwater diversion into an estuarine basin will cause changes in salinity regimes and enhance vegetation growth; however, some concern has been expressed regarding other impacts associated with water salinity changes. Certain harvestable resources such as oysters and brown shrimp become more accessible as salt water encroaches into formerly freshwater or low salinity habitats closer to urban areas. Unfortunately, industrial and domestic pollution are also more severe in such areas and may affect these resources (Chatry and Chew 1985).

Some concern has also been expressed about the quality of Mississippi River water introduced into estuarine systems and increased pollution that may result. However, previous introductions of Mississippi River water through the Bonnet Carre Spillway have not resulted in increased levels of contaminants (Fruge and Ruelle 1980).

Substrate-

Diversion of river flow can provide substrate for marsh creation and restoration. Marshland can be created by diverting river flow into shallow embayments favorable to the development of subdeltas. The effectiveness of sediment in building new marshland by subdelta formation is dependent upon water depth, subsidence, compaction, sea-level rise, flow regime, tidal currents, and wind. The amount of water and sediment diverted is important also, because there is a minimum diversion below which sediment will not accumulate but will be carried away by longshore currents (Gagliano et al. 1973).

Important information regarding subdelta development on the Mississippi River delta was provided by studies of four major modern subdeltas: Baptiste Collette, Cubits Gap, West Bay, and Garden Island Bay. The growth rate during active buildout ranged from 0.5 km²/yr (Baptiste Collette) to 2.6 km²/yr (West Bay). The average buildout rate for the four subdeltas was 1.8 km^2/yr . The efficiency of sediment retention ranged from about 50% to over 90% (average: 70%) (Gagliano et al. 1973). Marshes undergoing deterioration because of salt water intrusion, erosion, subsidence, and rising sea levels can be restored by introducing freshwater and sediment. Ponds in deteriorating coastal wetlands gradually enlarge, and the marsh occurs as islands of emergent vegetation. Sedimentation gradually fills the ponds until the substrate reaches an elevation suitable for growth of emergent plants.

Establishment of Plant Communities-

Marshes created or restored by diversion of river flow along the Northcentral Gulf Coast are naturally colonized by plants. The species that frequently become established on subdeltas are those best suited for prevailing freshwater conditions, such as <u>S. platyphylla</u>, common arrowhead (<u>Sagittaria latifolia</u>), American bulrush (<u>Scirpus americana</u>), common cattail (<u>Typha latifolia</u>), and <u>P. australis</u>. Marshes restored by introduced river sediment are likely to be colonized by brackish marsh plants such as <u>S. patens, S. olneyi</u>, and narrowleaf cattail (<u>Typha angustifolia</u>).

MONITORING

Monitoring of marsh creation and restoration projects should include site characteristics, dredged material placement, protective measures, plant establishment and growth, wildlife use, and other site attributes. Physical features of a site include climate, geographical location and size, topography and configuration, physical and chemical properties of the supporting subsoil, hydrology, physical and chemical properties of material to be dredged, and land use. Biological features of a site include plant communities in the area and aquatic and terrestrial animals that use the site or the surrounding area. Effective monitoring requires a multi-disciplinary team, which should include a wildlife biologist, fishery biologist, botanist, soil scientist, engineer, and land-use planner (U.S. Army Corps of Engineers 1986).

Plant establishment should be given careful consideration in the monitoring process because the success of a marsh creation and restoration project can be best measured by the plant communities that the site ultimately supports. Newling and Landin (1985) recommended two levels of monitoring to evaluate the success of plant establishment and the factors that affect plant growth. The first level of monitoring involves an annual, general reconnaissance of all sites to provide qualitative information on changes at sites that may require closer evaluation such as excessive erosion or plant mortality. Information for a general reconnaissance of sites may be determined by analysis of aerial photographs of the site.

The second level of monitoring should be intensive sampling of sites to provide quantitative data needed for research projects or for analysis of sites presenting special problems. Such monitoring requires sampling of plants and soils and should be conducted on a random basis along elevational gradients. Newling and Landin (1985) sampled 0.5-m^2 quadrats along transects in elevational strata. Information collected on individual plant species in plots included number of stems, mean height, number flowering, aboveground biomass, and total belowground biomass. Soil samples were taken in each quadrat to a depth of 25 cm and sectioned at 5-cm intervals. Each interval was tested for particle size, volatile solids, percent moisture, bulk density, pH, total Kjeldahl nitrogen, total phosphorus, and total organic carbon.

Survival data alone failed to provide complete insight into the final results of transplanting and subsequent plant growth. In

. .

ideal marsh sites, transplants often produced rapid growth and closed stands. However, the rate of growth varied among species and plots, and determining growth within and among species was difficult. Photographing plots at different time intervals was the best means of conveying growth patterns without destroying plots (Eleuterius 1974).

INFORMATION NEEDS

The Northcentral Gulf Coast has the greatest subsidence rates in the United States. Projected subsidence for the next century in Louisiana is from 60 to 90 cm and at Galveston, Texas, is 55 cm (Titus 1985). Subsidence rates for local areas in the region will vary; consequently, more precise information on individual localities is needed when planning marsh creation and restoration projects.

Diversion of vast amounts of Mississippi River water is needed to restore existing marsh that is rapidly deteriorating and being lost. Much concern is expressed regarding the quality of Mississippi River water and its impact in areas receiving the flow. During river diversion in recent years into Lake Pontchartrain and Lake Borgne via the Bonnet Carre Spillway no problems with water quality were reported. However, information is needed regarding possible impacts on water quality if vast amounts of Mississippi River water were diverted into Barataria Bay and Breton Sound. Small subdelta lobes can be created on the active delta of the Mississippi River by diverting river flow through openings in pass banks into shallow ponds and embayments. However, information is needed on the width and depth of openings and the characteristics of receiving water bodies that would maximize sediment accumulation and subdelta development. Openings that are too small may not carry enough material to be effective, and openings too large may cause erosion and channel formation in receiving water bodies.

Although dredged material has been used effectively for marsh creation, in some situations it may serve a better purpose by forming levees along canals to prevent salt water intrusion into adjacent marshes and excessive drainage of marshes. The best use of dredged material will vary with the location of the project and the amount of material available. Also, maintenance dredging will continue to produce additional material in the future for marsh creation. Information is needed on the best use of dredged material under various salinity regimes and with different project sizes.

Sprigging of marsh plants on dredged material to establish stands of vegetation is a costly and time-consuming project. Direct seeding is less costly and could be applied to some sites rather than sprigging. Additional research is needed on seeding characteristics of marsh plants and procedures for establishment of stands by direct seeding.

LITERATURE CITED

- Alexander, C.E., M.A. Broutman, and D.W. Field. 1986. An Inventory of Coastal Wetlands of the USA. National Oceanic and Atmospheric Admin., Washington, D.C.
- Allen, H.H. and J.W. Webb. 1983. Erosion control with salt marsh vegetation. Proc. Symp. on Coastal and Ocean Manage. 3:735-748.
- Allen, H.A., E.J. Clairain, Jr., R.J. Diaz, A.W. Ford, J.L. Hunt, and B.R. Wells. 1978. Habitat Development Field Investigations Bolivar Peninsula, Marsh and Upland Habitat Development Site, Galveston Bay, Texas (Summary Report). U.S. Army Engineers, Waterways Exp. Sta. Tech. Rep. D-78-15.
- Chabreck, R.H. 1968. Weirs, plugs, and artificial potholes for management of wildlife in coastal marshes, p. 178-192. In J.D. Newsom (Ed.), Proceeding of the Marsh and Estuary Management Symposium, Louisiana State University, Baton Rouge.
- Chabreck, R.H. 1970. Marsh Zones and Vegetative Types in the Louisiana Coastal Marshes. Ph.D. dissertation, Louisiana State University, Baton Rouge.
- Chabreck, R.H. 1972. Vegetation, Water and Soil Characteristics of the Louisiana Coastal Region. Louisiana Agric. Exp. Sta. Bull. 664. Baton Rouge.

- Chabreck, R.H. 1980. Effects of marsh impoundments on coastal fish and wildlife resources, p. 1-16. In P.L. Fore and R.D. Peterson (Ed.), Proceedings of the Gulf of Mexico Coastal Ecosystems Workshop. U.S. Fish and Wildl. Serv. FWS/OBS-80/30.
- Chabreck, R.H. and R.G. Linscombe. 1982. Changes in vegetative types in the Louisiana coastal marshes over a 10-year period. <u>Proc. Louisiana Acad. Sci.</u> 45:98-102.
- Chapman, C.R. 1973. The impact of estuaries and marshes on modifying tributary runoff, p. 235-258. In R.H. Chabreck (Ed.), Proceedings of the 2nd Coastal Marsh and Estuary Management Symposium, Louisiana State University, Baton Rouge.
- Chatry, M. and D. Chew. 1985. Freshwater diversion in coastal Louisiana: recommendations for development of management criteria, p. 71-84. In C.F. Bryan, P.J. Zwank, and R.H. Chabreck (Eds.), Proceedings of the 4th Coastal Marsh and Estuary Management Symposium. Louisiana State University, Baton Rouge.
- Coleman, J.M. 1966. Recent coastal sedimentation: Central Louisiana Coast. Coastal Studies Series No. 17, Louisiana State University Press. Baton Rouge.
- Craig, N.J., R.E. Turner, and J.W. Day, Jr. 1979. Land loss in coastal Louisiana (U.S.A.). <u>Environ.</u> <u>Manage</u>, 3:132-144.
- Crance, J.H. 1971. Description of Alabama Estuarine Areas - Cooperative Gulf of Mexico Estuarine Inventory. Alabama Dept. of Cons., Dauphin Island, Alabama.
- Cunningham, R. 1981. Atchafalaya delta: subaerial development environmental implications and resource potential, p. 349-365. In R.D. Cross and D.L. Williams (Eds.), Proceedings of the National Symposium on Freshwater Inflow to Estuaries, Vol. 1. U.S. Fish and Wildl. Serv. FWS/OBS-81-04.
- Davidson, R.B. and R.H. Chabreck. 1983. Fish, wildlife, and recreational values of brackish marsh impoundments, p. 89-114. In R. J. Varnell (Ed.), Proceedings of the Water Quality and Wetlands Management Conference. Louisiana Environmental Prof. Assoc., New Orleans.
- Diener, R.A. 1975. Cooperative Gulf of Mexico Estuarine Inventory and Study--Texas: Area Description. National Oceanic and Atmospheric Admin. Tech. Rep. NMFS, Circ. 393.
- Eleuterius, L.N. 1973. The marshes of Mississippi, p. 147-190. In J.Y. Christmas (Ed.), Cooperative Gulf of Mexico Estuarine Inventory and Study, Mississippi. Gulf Coast Res. Lab., Ocean Springs, Mississippi.
- Eleuterius, L.N. 1974. A Study of Plant Establishment on Dredge Spoil in Mississippi Sound and Adjacent Waters. Gulf Coast Research Lab., Ocean Springs, Mississippi.
- Fruge, D.W. and R. Ruelle. 1980. A Planning-Aid Report on the Mississippi and Louisiana Estuarine Study. U.S. Fish and Wildl. Service, Lafayette, Louisiana.

- Gagliano, S.W., P. Light, and R.E. Becker. 1973. Controlled Diversion in the Mississippi River Delta System: An Approach to Environmental Management. Louisiana State University Center for Wetland Resources Rep. No. 8.
- Gagliano, S.W., K.J. Meyer-Arendt, and K.M. Wicker. 1981. Land loss in the Mississippi deltaic plain. <u>Trans. Annu. Meeting Gulf Coast Geol. Soc.</u> 31:295-300.
- Gosselink, J.G., C.L. Cordes, and J.W. Parsons. 1979. An Ecological Characterization Study of the Chenier Plain Ecosystem of Louisiana and Texas. U.S. Fish and Wildl. Serv. FWS/OBS-78-9. Washington, D.C.
- Gunter, G. 1967. Some relationships of estuaries to the fisheries of the Gulf of Mexico, p. 621-638. In G.H. Lauff (Ed.), Estuaries. Am. Assoc. for the Advancement of Sci. Publ. No. 83, Washington, D.C.
- Herke, W.H. 1979. Some effects of semi-impoundment on coastal Louisiana fish and crustacean nursery usage, p. 325-346. In J.W. Day, Jr., D.D. Culley, Jr., R.E. Turner, and A.J. Mumphrey, Jr. (Eds.), Proceedings of the 3rd Coastal Marsh and Estuary Management Symposium. Louisiana State University. Baton Rouge.
- Landin, M.C. 1986. Wetland beneficial use applications of dredged material disposal sites. Proceedings of the Annual Conference on Wetlands Restoration and Creation, Hillsborough Community College, Tampa, Florida 13:118-129.
- Landin, M.C. and J.W. Webb. 1988. Wetland development and restoration as part of Corps of Engineers programs: case studies, p. 388. In J.A. Kusler, M.L. Quammen and G. Brooks (Eds.), Proceedings of the Wetlands Mitigation Symposium, Mitigation of Impacts and Losses. Assoc. of State Wetland Mgrs., Berne, New York.
- Larrick, W.J., Jr. and R.H. Chabreck. 1976. The effects of weirs on aquatic vegetation along the Louisiana coast. Proc. Annu. Conf. Southeast. Assoc. Game and Fish Comm. 30:581-589.
- Linscombe, G. and N. Kinler. 1985. Fur harvest distribution in coastal Louisiana, p. 187-199. In C.F. Bryan, P.J. Zwank, and R.H. Chabreck (Eds.), Proceedings of the 4th Coastal Marsh and Estuary Management Symposium, Louisiana State University, Baton Rouge.
- McNease, L. and T. Joanen. 1978. Distribution and relative abundance of the alligator in Louisiana coastal marshes. <u>Proc. Annu. Conf. Southeast.</u> <u>Assoc. Game and Fish Comm.</u> 32:182-186.
- Marmer, H.A. 1954. Tides and sea level in the Gulf of Mexico, p. 101-118. In P.S. Galtsoff (Ed.), Gulf of Mexico: Its Origin, Waters, and Marine Life. U.S. Fish and Wildl. Serv. Fishery Bull. 89. Washington, D.C.
- Newling, C.J. and M.C. Landin. 1985. Long-term Monitoring of Habitat Development at Upland and Wetland Dredged Material Disposal Sites, 1974-1982. U.S. Army Engineer Waterways Experiment Station Tech. Rep. D-85-5.

- Palmisano, A.W. 1973. Habitat preferences of waterfowl and fur animals in the northern Gulf coast marshes, p. 163-190. In R.H. Chabreck (Ed.), Proceedings of the 2nd Coastal Marsh and Estuary Management Symposium. Louisiana State University, Baton Rouge.
- Penfound, W.T. and E.S. Hathaway. 1938. Plant communities in the marshland of southeastern Louisiana. <u>Ecol. Monogr.</u> 8:1-56.
- Roberts, H.H. and I.L. van Heerden. 1982. Reversal of coastal erosion by rapid sedimentation: the Atchafalaya delta (south-central Louisiana), p. 214-231. In D.F. Boesch (Ed.), Proceedings of the Conference on Coastal Erosion and Modification in Louisiana: Causes, Consequences, and Options. U.S. Fish and Wildl. Serv. FWS/OBS-82-59.
- Rogers, B.D., W.H. Herke, and E.E. Knudsen. 1987. Investigation of a Weir-Design Alternative for Coastal Fisheries Benefit. Louisiana State University Agric. Center, Baton Rouge.

Russell, R.J. 1942. Flotant. Geogr. Rev. 32:74-98.

- Russell, R.J. and H.V. Howe. 1935. Cheniers of southwestern Louisiana. <u>Geogr. Rev.</u> 25:449-461.
- Spiller, S.F. and R.H. Chabreck. 1975. Wildlife populations in coastal marshes influenced by weirs. <u>Proc. Annu. Conf. Southeast. Assoc. Game and Fish</u> <u>Comm.</u> 29:518-525.

- Staut. J.P. 1984. The Ecology of Irregularly Flooded Salt Marshes of the Northeastern Gulf of Mexico: A Community Profile. U.S. Fish and Wildl. Serv. Biol. Rep. 85(7.1).
- Titus, J.G. 1985. How to Estimate Future Sea Level Rise in Particular Communities. Environmental Protection Agency, Washington, D.C.
- U.S. Army Corps of Engineers. 1986. Beneficial Uses of Dredged Material. EM1110-2-5026, Office, Chief of Engineers. Washington, D.C.
- U.S. Congress, Office of Technology Assessment. 1984. Wetlands: Their Use and Regulation. U.S. Gov. Printing Off., Washington, D.C.
- Webb, J.W., M.C. Landin, and H.H. Allen. 1988.
 Approaches and techniques for wetland development and restoration of dredged material disposal sites, p. 132. In J.A. Kusler, M.L. Quammen, and G. Brooks (Eds.), Proceedings of a National Wetland Symposium, Mitigation of Impacts and Losses, Assoc. of State Wetland Mgrs., Berne, New York.
- West, R.C. 1977. Tidal salt marsh and mangal formations of Middle and South America, p. 193-213.
 In V.J. Chapman (Ed.), Ecosystems of the World, I: Wet Coastal Ecosystems. Elsevier Scientific Publ. Co., New York.

APPENDIX I: RECOMMENDED READINGS

Allen, H.H., E.J. Clairain, Jr., R.J. Diaz, A.W. Ford, J.L. Hunt, and B.R. Wells. 1978. Habitat Development Field Investigations Bolivar Peninsula, Marsh and Upland Habitat Development Site, Galveston Bay, Texas (Summary Report). U.S. Army Engineers, Waterways Exp. Sta. Tech. Rep. D-78-15.

Field investigations were conducted at Bolivar Peninsula, Galveston Bay, Texas, to test the feasibility and impact of developing marsh on dredged material. The investigation provided baseline information before habitat development and evaluated postdevelopment operations. <u>S. alterniflora</u> and <u>S. patens</u> were used to evaluate fertilizer treatments and planting methods. Wildlife use of habitat developed was compared with adjacent control areas.

Allen, H.H., S.O. Shirley, and J.W. Webb. 1986. Vegetative stabilization of dredged material in moderate to high wave-energy environments for created wetlands, p. 19-35. In Proc. Annu. Conf. on Wetland Restoration and Creation. Hillsborough Community College, Tampa, Florida.

Tests were conducted for protecting plantings of <u>S</u>. <u>alterniflora</u> by using four protection techniques including large sandbags, tire breakwaters with plants wrapped in long burlap rolls, and plants sprigged into a woven mat and then laid and anchored to the substrate. Tests were conducted at dredge disposal sites in Mobile Bay and Mississippi Sound in Alabama, Southwest Pass on the Mississippi River Delta in Louisiana, and Galveston Bay in Texas.

Allen, H.H., J.W. Webb, and S.O. Shirley. 1984.
Wetlands development in moderate wave-energy climates, p. 943-955. In Proc. of the Conf. Dredging '84. Waterway, Port, Coastal and Ocean Division ASCE. Clearwater Beach, Florida.

S. alterniflora was planted on Theodore Island in Mobile Bay, Alabama, to provide shoreline stabilization. Establishment of plantings was more successful along shorelines where protection techniques involving breakwaters were used.

Chatry, M. and D. Chew. 1985. Freshwater diversion in coastal Louisiana: recommendations for development of management criteria, p. 71-84. In C.F. Bryan, P.J. Zwank, and R.H. Chabreck (Eds.), Proceedings of the 4th Coastal Marsh and Estuary Management Symposium. Louisiana State University, Baton Rouge.

Controlled diversion of Mississippi River water into estuarine areas of southeastern Louisiana is planned to enhance vegetative growth, reduce land loss, and increase production of fish and wildlife by establishing favorable salinity conditions. Priorities must be established for estuarine basins to be affected and resources to be managed by the program. Pre- and post-operational monitoring of environmental conditions will be necessary to identify optimum salinities and develop operational plans for achieving optimum salinities.

Cunningham, R. 1981. Atchafalaya delta: subaerial development environment implications and resource potential, p. 349-365. In R.D. Cross and D.L. Williams (Eds.), Proceedings of the National Symposium on Freshwater Inflow to Estuaries, Vol. 1. U.S. Fish and Wildl. Serv. FWS/OBS-81-04.

Approximately 30% of the Mississippi River flow has been diverted down the Atchafalaya River since 1963. Sedimentation has filled many lakes in the Atchafalaya Basin, and record flooding from 1973 to 1975 created 32 km² of new land by sedimentation in Atchafalaya Bay.

Eleuterius, L.N. 1974. A Study of Plant Establishment on Dredge Spoil in Mississippi Sound and Adjacent Waters. Gulf Coast Research Lab., Ocean Springs, Mississippi.

Species characteristics and transplanting techniques were evaluated for establishment of submerged aquatics on dredge spoil and barren sea bottoms and emergent vascular plants on dredge spoil and dunes. Successful establishment of plant cover was largely affected by conditions at the planting site.

Fruge, D.W. and R. Ruelle. 1980. A Planning Aid Report on the Mississippi and Louisiana Estuarine Area Study. U.S. Fish and Wildl. Serv., Lafayette, Louisiana.

The value of fish and wildlife resources and factors affecting their abundance in coastal areas of southeastern Louisiana and Mississippi are discussed. The impacts of freshwater introduction from the Mississippi River into estuarine systems and procedures for minimizing adverse impacts are described.

Gagliano, S.M., P. Light, and R.E. Becker. 1973. Controlled diversion in the Mississippi River Delta System: An Approach to Environmental Management. Louisiana State University Center for Wetland Resources Rep. No. 8.

Diversion of Mississippi River water along lower reaches for subdelta deposition would be capable of creating 32 km² of new marshland per year. Freshwater introduced at the upper end of interdistributary estuarine systems could be used to offset salt water intrusion and introduce nutrients.

 Kruczynski, W.L. 1982. Salt marshes of the northeastern Gulf of Mexico, p. 71-87. In R.R. Lewis, III (Ed.), Creation and Restoration of Coastal Plant Communities. CRC Press, Inc., Boca Raton, Florida. The characteristics of marsh along the coastal regions of Alabama and Mississippi are discussed, and studies on establishment of marsh communities on dredge spoil in the area are summarized.

Landin, M.C. 1986. The success story of Gaillard Island, a Corps confined disposal facility. Proc. of the Dredging Seminar and Western Dredging Assoc. Conf., Baltimore, Maryland. 19:41-54.

Gaillard Island, a 526-ha confined disposal facility in Mobile Bay, was monitored to determine plant colonization and wildlife use. The island is an important nesting site for seabirds. Aquatic habitat in the island's interior is used by waterfowl and shorebirds. Shorelines were stabilized by planting <u>S</u>. <u>alterniflora</u> and using erosion control fabrics.

Landin, M.C. and J.W. Webb. 1988. Wetland development and restoration as part of Corps of Engineers programs: case studies, p. 388. In J.A. Kusler, M.L. Quammen and G. Brooks (Eds.), Proceedings of the Wetlands Mitigation Symposium, Mitigation of Impacts and Losses. Assoc. of State Wetland Mgrs., Berne, New York.

Marsh creation programs at selected dredged material disposal sites were described including Bolivar Peninsula, Chocolate Bay, Stedman Island, and East Matagorda Bay in Texas.

Morton, R.A. 1982. Effects of coastal structures on shoreline stabilization and land loss-the Texas experience, p. 177-186. In D.F. Boesch (Ed.), Proceedings of the Conference of Coastal Erosion and Wetland Modification in Louisiana: Causes, consequences, and Options. U.S. Fish and Wildl. Serv. FWS/OBS-82-59.

Seawalls and bulkheads constructed for shoreline protection may not always be successful and in some instances. may introduce prosent of adjacent property. Costs for structures may exceed the value of land being protected.

Newling, C.J. and M.C. Landin. 1985. Long-term Monitoring of Habitat Development at Upland and Wetland Dredged Material Disposal Sites 1974-1982. U.S. Army Engineers Waterway Exp. Sta. Tech. Rep. D-85-5.

Wetland habitat development projects were monitored at six dredged material disposal sites. After 8 years, all sites have developed and stabilized and are considered highly successful. No maintenance has been performed, and wildlife use exceeds that occurring in nearby control areas.

U.S. Army Corps of Engineers. 1986. Beneficial Uses of Dredged Material. EM1110-2-5026. Washington, D.C.

Techniques and engineering procedures for creation and restoration of marsh and aquatic habitat on dredged material disposal sites are described, plus other beneficial uses of dredged material. Includes information on species propagation and planting, site selection, site design, soil problems, monitoring, contaminants, and legal and other considerations.

Webb, J.W., Jr. 1982. Salt marshes of the western Gulf of Mexico, p. 89-109. In R.R. Lewis (Ed.), Creation and Restoration of Coastal Plant Communities. CRC Press, Inc., Boca Raton, Florida.

The characteristics of marsh along the Louisiana and Texas coasts are described. Specific projects involving marsh creation and restoration are reviewed, and recommended techniques for planting dredged material disposal sites are discussed.

GAILLARD ISLAND, ALABAMA

Wetland Type: Diked, confined dredged material disposal facility.

Location: Lower Mobile Bay.

Size: 526 ha.

Goals of Project:

The site was built in 1981 and is used for disposal of material from maintenance dredging. Salt marsh habitat has been developed in a portion of the area. A 324-ha containment pond is used by local crabbers and fishermen. The entire site provides diverse habitat for fish and wildlife, and over 25,000 sea and wading birds nest on the island.

Significance:

Dike erosion and subsidence problems have necessitated stabilization efforts. Because of severe wave erosion, various techniques such as floating-tire breakwaters, plant rolls, and erosion control mats were employed to facilitate plant establishment for erosion control. A long-term management plan incorporating environmental and engineering strategies is being developed for the island.

Contact: Mary C. Landin U.S. Army Engineer Waterways Experiment Station Vicksburg, MS 39180

BOLIVAR PENINSULA, TEXAS

Wetland Type: Salt marsh.

Location: Bolivar Peninsula in lower Galveston Bay, Texas.

Size: 8 ha.

Goals of Project:

Sandy dredged material was hydraulically placed along the shoreline to create salt marsh habitat in 1974 and 1981. The project site in 1974 was graded and fenced, and a sandbag dike was constructed in the intertidal zone to provide protection from wave energy. The site was planted with <u>S. alterniflora</u> and <u>S.</u> <u>patens</u>. The 1981 site was stabilized with erosion control biostabilization techniques.

Significance:

Plantings became well established in the intertidal zone and at higher elevations and demonstrated that vegetation could be used to stabilize sandy dredged material. The site withstood a direct hit from Hurricane Alicia in 1983. Research will continue through 1990.

Contact: Hollis H. Allen, Mary C. Landin, or James W. Webb U.S. Army Engineer Waterways Experiment Station Vicksburg, MS 39180

SOUTHWEST PASS, LOUISIANA

Wetland Type: Delta marsh.

Location: Active delta of the Mississippi River.

Size: 445 ha when completed (depends upon channel sediments to be removed; area created may actually be larger).

Goals of Project:

Dredged material from the Southwest Pass shipping channel is being pumped over the west levee and allowed to colonize naturally with marsh and aquatic plants. Along the east bank, a floating-tire breakwater and a fixed breakwater were constructed and dredged material was planted with <u>S. alterniflora</u>. The east bank has direct exposure to the Gulf of Mexico.

Significance:

The east bank site was monitored after planting in May 1985. Sediment accumulated rapidly behind each breakwater and unprotected shores eroded. Sediment accumulation was so rapid that plantings were covered and had to be replanted in July. Three separate hurricanes struck the site in late summer and fall of 1985 and completely destroyed all breakwaters. Vegetation colonization is rapidly occurring on the west bank and is still being monitored. Large quantities of material is placed there on a nearly continuous basis, and the head of the discharge pipe is moved as needed to keep the material at an intertidal elevation.

Contact Mary C. Landin or Hollis H. Allen U.S. Army Engineer Waterways Experiment Station Vicksburg, MS 39180

COFFEE ISLAND, ALABAMA

Wetland Type: Salt marsh.

Location: Mississippi Sound about 16 km south of Bayou La Batre, Alabama.

Size: Unknown but relatively small.

Goals of Project:

Dredged material was placed along the east face of Coffee Island to protect an existing salt marsh from wave energy. The dredged material was planted with <u>S. alterniflora</u> for stabilization.

Significance:

Plant rolls were placed end to end and seaward of

transplants and stabilized the exposed dredged material face. After 2 years, the site was accreting sediment and protecting the island and salt marsh from further erosion.

Contact: Hollis H. Allen

U.S. Army Engineer Waterways Experiment Station Vicksburg, MS 39180

STEDMAN ISLAND, TEXAS

Wetland Type: Salt marsh.

Location: Stedman Island in Aransas Bay, Texas.

Size: 5 ha.

Goals of Project:

A dredged material spillover adjacent to a disposal site was planted with <u>S. alterniflora</u> to create salt marsh habitat.

Significance:

After 2 years, 95% of the site was covered with vegetation. However, after 39 months, plants began to die at lower elevations, and no growth was noted the following year. At higher sites, all plants appeared healthy. Possible causes for death of plants were high salinity, sulfide concentrations, inadequate aeration, nitrogen limitations, chemical pollution, or combinations of these factors.

Contact James W. Webb or Mary C. Landin U.S. Army Engineer Waterways Experiment Station Vicksburg, MS 39180

TENNECO MANAGEMENT UNIT, LOUISIANA

Wetland Type: Fresh to brackish marsh.

Location: Terrebonne Parish, Louisiana.

Size: 2,800 ha.

Goal of Project:

The project will reintroduce freshwater and sediment flow, improve water circulation, and reduce saltwater intrusion through a structural water management plan.

Significance:

This project is part of a mitigation bank designed to enhance fish and wildlife habitat in an area of coastal marsh that is rapidly deteriorating because of salt water intrusion.

Contact: David M. Soileau

U.S. Fish and Wildlife Service Lafayette, LA 70502

LAKE BORGNE CANAL FRESHWATER DIVERSION, LOUISIANA

Wetland Type: Brackish marsh.

Location: Lake Borgne Canal and Mississippi River at Violet, Louisiana.

Size: 8,000 ha.

Goals of Project:

To introduce freshwater from the Mississippi River through two 125-cm pipes that will siphon water over the protection levee of the river and discharge it into the Lake Borgne Canal.

Significance:

Flood protection levees along the Mississippi River prevent traditional flow of river water into adjacent marshes. As a result, salt water intrusion is causing a gradual deterioration of the marshes and increasing erosion rates. Introduction of freshwater from the river will help offset this process.

Contact Sherwood M. Gagliano Coastal Environments, Inc. Baton Rouge, LA

CALCASIEU LAKE SHORELINE EROSION CONTROL, LOUISIANA

Wetland Type: Brackish marsh.

Location: Southeastern shore of Calcasieu Lake, Louisiana.

Size: Test plantings were made along the shoreline.

Goals of Project:

Experimental plantings of <u>S. alterniflora</u> were made along the shoreline of Calcasieu Lake in an attempt to find a vegetative means of reducing shoreline erosion. The shoreline of the lake is currently eroding at a rate of 3 m/yr.

Significance:

<u>S. alterniflora</u> will protect shorelines where the species can be successfully transplanted. Test plantings should be made to determine site suitability. Where the site is suitable, single-stemmed plants should be placed 60 cm apart in rows and fertilized with a time-release fertilizer tablet.

Contact: Jack R. Cutshall Soil Conservation Service Alexandria, LA

BACKFILLING AND PLUGGING OF CANALS, LOUISIANA

Wetland Type: Brackish marsh.

Location: Vermilion Parish, Louisiana about 13 km south of Delcambre.

Size: Canal about 180 m long and 12 m wide.

Goals of Project:

To partially restore marsh sites where access canals have been dredged to reach oil and gas drilling locations. Abandoned sites are partially restored by returning the spoil to the canal and placing a plug or dam across the canal entrance.

Significance:

Success of restoration depends upon maintenance of a well constructed dam across the entrance to the canal. Also, extreme care must be used in replacing the spoil so that excessive amounts of material are not removed from the shoreline, thus forming a depression or basin. Spoil deposits are insufficient to refill the canal, but aquatic plants often invade the site because of reduced depth. Emergent plants will revegetate the former spoil disposal site.

Contact Donald Moore National Marine Fisheries Service Galveston, TX

REVEGETATION OF PIPELINE SITE, LOUISIANA AND TEXAS

Wetland Type: Brackish and salt marsh.

Location: East (Louisiana) and west (Texas) of Sabine Pass near the mouth of the Sabine River.

Size: Pipeline about 13 km long.

Goals of Project:

To evaluate revegetation rate of pipeline construction site where single ditching and double ditching were employed and to determine if transplanting facilitated recovery of the site.

Significance:

Double ditching involved refilling the pipeline ditch with spoil in the order removed so that the topsoil was replaced last. Double ditched sites became revegetated faster than sites single ditched where spoil was mixed. Transplanting <u>S. alterniflora</u>, <u>S. patens</u>, and <u>D. spicata</u> did not increase revegetation rates.

Contact: Robert H. Chabreck Louisiana State University Baton Rouge, LA 70803

MILLER LAKE WEIR, LOUISIANA

Wetland Type: Brackish marsh.

Location: Rockefeller Wildlife Refuge, Cameron Parish, Louisiana.

Size: Weirs provide water management in an area of about 1,200 ha of marsh.

Goals of Project:

Two weirs were constructed in drainage outlets of the marsh to stabilize water levels, prevent drastic water salinity changes, and improve the area as habitat for waterfowl.

Significance:

Weirs prevent excessive drainage of marshes during low tides and maintain a basin of water which functions to dilute highly saline tidewater that enters the area. During certain low tides in winter, as much as 80% of the marsh ponds are drained.

Contact: Ted Joanen

Louisiana Department of Wildlife and Fisheries Grand Chenier, LA 70643

BIRD ISLAND WEIR, LOUISIANA

Wetland Type: Brackish marsh.

Location: Marsh Island Wildlife Refuge, Iberia Parish, Louisiana.

Size: This weir provides water management on an area of about 1,600 ha of marsh.

Goals of Project:

The weir stabilizes water levels and salinities in the marsh and aquatic habitats affected and improves the area as winter habitat for migratory waterfowl.

Significance:

The weir reduces the rate of tidal exchange in the marsh and stabilizes water levels. Production of aquatic vegetation in marsh ponds and lakes controlled by the weir was three times greater than in nearby free-flowing systems. Aquatic plants are an important food source for wintering ducks, and duck use was significantly greater in areas affected by weirs.

Contact: Greg Linscombe Louisiana Department of Wildlife and Fisheries New Iberia, LA

FRESHWATER DIVERSION FROM MISSISSIPPI RIVER, LOUISIANA

Wetland Types: Coastal marshes and estuaries of the Deltaic Plain.

Location: Freshwater diversion sites are proposed for the Barataria Bay and Breton Sound basins. Size: The area to be affected by the proposed project includes the vast basins on both sides of the Mississippi River south of New Orleans.

Goals of Project:

The project is described by the U.S. Army Corps of Engineers, New Orleans District, as the Louisiana Coastal Area Study and is designed primarily as a salinity management program. The project would restore and enhance vast areas of coastal marshland that is rapidly deteriorating because of salt water intrusion.

Significance:

Land loss in the Louisiana coastal marshes is estimated to be 100 km²/yr, and the proposed project area is undergoing greatest losses. Freshwater introduction into the basins would be designed to reestablish historical zonations of salinity patterns to maximize plant growth and enhance fish and wildlife productivity.

Contact: Dennis Chew

U.S. Army Corps of Engineers, New Orleans District New Orleans, LA 70160

ROCKEFELLER REFUGE IMPOUNDMENTS, LOUISIANA

Wetland Types: Intermediate and brackish marsh.

Location: Rockefeller Wildlife Refuge, Cameron Parish, Louisiana.

Size: Includes 10 separate impoundments ranging in size from 160 to 1,600 ha.

Goals of Project:

The impoundments provide water management systems for regulating water depths and salinity to produce desired plant communities and improve habitat for waterfowl. Impoundments are managed as fresh- and brackish-water units. Some units are permanently flooded, and in others water levels are manipulated to produce annual grasses and sedges.

Significance:

Impoundments provide the most effective means of enhancing wildlife habitat in coastal marshes. Approximately one-half of the refuge is under impoundment management, and approximately 80% of the waterfowl on the refuge occur within the impoundments.

Contact: Ted Joanen

Louisiana Department of Wildlife and Fisheries Grand Chenier, LA 70643

LACASSINE NATIONAL WILDLIFE REFUGE IMPOUNDMENT, LOUISIANA

Wetland Type: Freshwater marsh.

Location: Lacassine National Wildlife Refuge, Cameron Parish, Louisiana.

Size: Approximately 8,000 ha.

Goals of Project:

To provide resting and feeding habitat and a sanctuary for migratory waterfowl in a vast agricultural region heavily utilized by the birds.

Significance:

The impoundment is managed as a permanently flooded freshwater basin with water depth ranging from 30 to 90 cm. Waterfowl habitat within the impoundment is greatly superior to that of adjacent natural marsh. The impoundment also produces an abundance of freshwater fishes and alligators and attracts various types of birds in addition to waterfowl.

Contact: Bobby Brown

U.S. Fish and Wildlife Service Lacassine National Wildlife Refuge Lake Arthur, LA

SHORELINE AND BARRIER ISLAND RESTORATION, LOUISIANA

Wetland Type: Beaches and barrier islands.

Location: Southeastern Louisiana.

Size: Barrier islands that have been or will be included are Grand Isle, East Timbalier Island, Timbalier Island, and Isles Dernieres.

Goals of Project:

Restoration planned is to raise the average barrier island elevation by sand dredging, rebuild backbarrier marshes, and revegetate the sites. These projects will reduce erosion of barrier islands and reduce destruction by hurricanes.

Significance:

Beach restoration at Grand Isle was successful in reducing the erosion experienced by other beaches and barrier islands in the vicinity when struck by 3 hurricanes during 1985. Barrier islands offer the first line of defense in protecting coastal marshes and communities from the destructive forces of hurricanes.

Contact: Shea Penland Louisiana Geological Survey Baton Rouge, LA

CREATION AND RESTORATION OF COASTAL WETLANDS OF THE NORTHEASTERN UNITED STATES

Joseph K. Shisler Environmental Connection, Inc.

ABSTRACT. The wetlands of the coastal zone of the northeast have been managed since the colonization of the United States. Restoration work associated with mitigation of impacts has been going on in the region for over twenty years. Despite this history, there has not been an extensive evaluation of these projects to determine their success and how they function.

The mitigation process should be directed towards a management approach that is concerned with the total system instead of just the "vegetated" wetland. Goals should be based upon a wetland system's requirements within a watershed or region. The use of adjacent wetlands as models is critical in this process. Monitoring the created or restored wetlands can provide an important database which can be used in planning future projects. Goals, clearly defined in the design process, will promote meaningful evaluations.

REGIONAL CHARACTERISTICS

The geographical area discussed in this chapter covers Maine to northeastern Virginia and includes the Acadian and Virginian provinces defined by Cowardin et al. (1979). The Acadian Province extends from Avalon Peninsula to Cape Cod and is dominated by boreal biota. This province contains a heavily indented and frequently rocky shoreline influenced by a large tide range. The Virginian Province is the transition zone between the Acadian and Carolinian provinces and is dominated by temporal species and moderate tide ranges. The coastal region exhibits pronounced seasonal temperature fluctuations. Extreme variations in seawater temperature, which is warmest in August through September and coolest in December to March, are among the greatest in the world (Sanders 1968).

Cooper (1974) defined two of the major wetland groups associated with the region, the New England and Atlantic coastal wetlands. The Atlantic coastal wetlands are built upon sands of the outer coastal plain, while the substrate of New England wetlands is glacial till with rocks. Coastal wetland systems become smaller and isolated north of Boston compared to the more expansive wetland systems of the Chesapeake and Delaware estuaries. Annual climatic changes, a major factor of the north, have impacted the wetlands in the form of ice (Teal 1986). Alexander et al. (1986) have indicated that there are over 17 million acres of coastal wetlands in this region (Table 1).

TYPES OF WETLANDS

A number of factors determine the types of wetlands and their locations. Penfound (1952) identifies the most important physical factors as: (1) water depth; (2) fluctuation of water levels; (3) soil moisture; and (4) salinity. Frey and Basan (1978) present a detailed list of reasons for the differences in coastal marshes, including: (1) character and diversity of the indigenous flora; (2) effects of climatic, hydrographic, and edaphic factors upon this flora; (3) availability, composition, mode of deposition, and compaction of sediments, both organic and inorganic; (4) organism-substrate interrelationships, including burrowing animals and their prowess plant in affecting marsh growth; (5) topography and aerial extent of the depositional surface; (6) range of tides; (7) wave and current energy; and (8) tectonic and eustatic stability of the coastal area. Tiner (1985a, 1985b) also summarizes the role of all these factors affecting coastal wetlands. These and other factors (e.g., location, size, vegetation sources, problem species, maintenance, and economics) are major considerations in the development of functioning wetland systems.

Recent publications have addressed the various types of northeastern coastal wetlands and their functions (e.g., Hill and Shearin 1979, Nixon and Oviatt 1973, Niering and Warren 1980, McCormick and Somes 1982, Simpson et al. 1983a, Nixon 1982, Daiber 1982, 1986, Odum et al. 1984, Mitsch and Gosselink 1986, Teal 1986, Tiner 1985a, 1985b). These wetlands have been some of the most intensively studied systems in the United States, but many of their complex functions and the impacts of human encroachment still have not been fully explored. Less research associated with wetland creation and restoration has been conducted in the northeast as compared to the mid-Atlantic, Florida, Gulf, and Pacific coasts. How-

	Wetland Acres (x 1000 acres)				
State	Salt Marsh	Fresh Water	Tidal Flats	Swamp	Total Acreage
Maine	166	257	583	250	1,256
New Hampshire	75	N/A	N/A	N/A	75
Massachusetts	481	151	415	249	1,296
Rhode Island	79	0	0	571	650
Connecticut	166	N/A	N/A	N/A	166
New York	267	34	N/A	N/A	301
New Jersey	2,174	217	486	4,723	7,600
Delaware	781	71	113	1,234	2,199
Maryland	1,636	256	18	194	2,104
Virginia	1,523	200	N/A	N/A	1,723
Totals	7,348	1.194	1,615	7,221	· 17,378

Source: Alexander et al. 1986

ever, the northeast possibly has the greatest concentration of restoration and creation sites in the United States.

ESTUARINE WETLANDS

Coastal wetlands are primarily limited by the influences of tide and salinity. In relation to salinity, they can be subdivided into: (1) polyhaline--strongly saline areas [18-30 parts per thousand (ppt)], (2) mesohaline--moderate salinity areas (5-18 ppt), and (3) oligohaline--slightly brackish areas (0.5-5 ppt) (Figure 1) (Cowardin et al. 1979). The diversity of vegetation species increases with a decrease in salinity. Major estuarine wetland types are: (1) intertidal flats, (2) emergent wetlands, and (3) scrub-shrub wetlands (Tiner 1985a, 1985b).

SALT MARSHES

Salt marshes are emergent wetlands located in the polyhaline zone of the estuary. Tidal inundation results in the formation of two major vegetation zonations, high and low marsh. The low marsh area is located between mean low water (MLW) and mean high water (MHW) and is dominated by tall form Spartina alterniflora throughout the region (Figure 2). McCormick and Somes (1982) describe a short growth form of S. alterniflora as a saline low marsh type in Maryland. Recently, Kennard et al. (1983) has shown that the tall form <u>S. alterniflora</u> is an accurate indicator for the landward extent of mean high tide. There is an increase in the number of species associated with the salt marsh systems towards the southern limits of the region. Species such as Spartina cynosuroides, Juncus roemerianus and Scirpus robustus often become dominant species associated with the wetland systems south of Delaware.

In the northern section of the region, the high marsh is dominated by short form <u>S. alterniflora</u> and <u>S. patens</u>, but other species associated with the high marsh area include Distichlis spicata and Juncus gerardii. There is an increase in the number of vegetation species towards the ecotonal edge (Nixon 1982). Miller and Egler (1950) identified some 150 species in the Wequetequock-Pawcatuck marshes in Connecticut. In many marshes, these vegetation species form a complex mosaic, rather than distinct zones, as a result of minor elevational changes. In the southern section of the region, McCormick and Somes (1982) identify three major dominants in saline high marshes in Maryland as, <u>Spartina patens/Distichlis spicata</u>, <u>Iva</u> frutescens/Baccharis halimifolia, and Juncus roemerianus.

The alteration of marshes for mosquito control and other reasons increases the diversity of the marsh. <u>Iva frutescens, Panicum virgatum,</u> <u>Baccharis halimifolia, and Phragmites australis,</u> have colonized dredged material associated with alterations of the marsh (Miller and Egler 1950). The development of the open marsh water management technique has minimized changes in vegetation associations and increased standing crops of certain species (Shisler and Jobbins 1977, Meredith and Saveikis 1987).

Pools and pannes are associated with the high marsh areas (Figure 2). Pools vary in depth and may be devoid of vegetation or vegetated by <u>Ruppia</u> <u>maritima</u>. Pannes are slight depressions in the high marsh that may or may not be vegetated as a result of extreme temperatures and/or salinity. Plant species, such as <u>Salicornia bigelovii</u> or <u>S.</u> <u>virginica</u>, may be associated with these depressions.

Tidal range affects the percentage of high and low marsh (Provost 1973) and the growth of <u>S</u>. <u>alterniflora</u> (Odum 1974, Shisler and Charette 1984a). Tides in the region range from shallow wind blown tides in Barnegat Bay, New Jersey to tidal ranges of over 8 meters along the coast of Maine.

BRACKISH WATER WETLANDS

Brackish wetlands are located in the mesohaline zone (5 to 18 ppt) associated with estuarine systems that are seasonally exposed to a wide range of salinities. The increased run-off in the spring decreases salinity, while low flow in the late summer increases the salinity. Salinity oscillation creates the transitional zone between the fresh water and estuarine systems. Larger wetland systems are found in the southern sections of the region due to the more gentle topography. Tiner (1985a) identifies four major plant communities in New Jersey brackish marshes: (1) Typha angustifolia; (2) Spartina cynosuroides; (3) Phragmites australis; and (4) Scirpus americanus. In Maryland, McCormick and Somes (1982) define ten types of emergent wetland vegetation associations: (1) Spartina alterniflora; (2) S. patens/Distichlis spicata; (3) l v a frutescens/Baccharis halimifolia; (4) Juncus roemerianus; (5) <u>Typha spp.;</u> (6) <u>Hibiscus spp.;</u> (7) Panicum virgatum; (8) Scirpus spp.; (9) Spartina cvnosuroides; and (10) Phragmites australis. Brackish water marshes comprise 58% of the tidal wetlands in Maryland (McCormick and Somes 1982).

OLIGOHALINE WETLANDS

The zone between mesohaline and oligohaline is exposed to a minimum amount of salt (5.0 to 0.5 ppt). These systems contain the highest diversity of all the estuarine wetlands as a result of their location on the upper periphery of the salinity continuum (Tiner 1985a, 1985b).

ESTUARINE SCRUB-SHRUB WETLANDS

Scrub-shrub wetlands are located along the ecotonal edge of the uplands. They are not

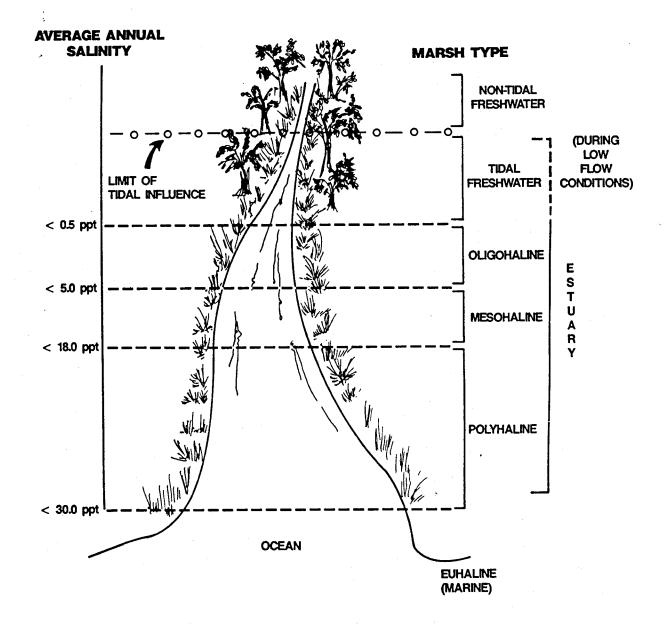


Figure 1. The average annual salinity within the major tidal wetland types (from Odum et al. 1984, based on terminology from Cowardin et al. 1979).

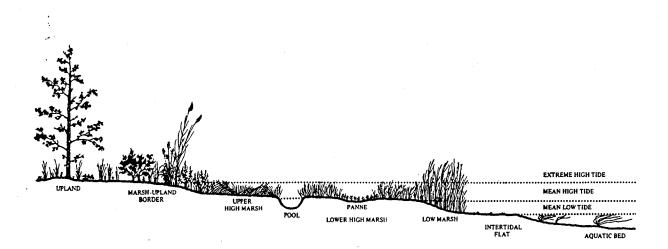




Figure 2. Generalized distribution of vegetation in a salt marsh (from Tiner 1985a).

extensive systems throughout the region, but become more extensive towards the southern areas of the region where they are dominated by <u>I.</u> <u>frutescens</u> and <u>B. halimifolia</u>. In oligohaline areas of Delaware and Maryland, <u>Myrica cerifera</u> may form a shrub thicket at the transition zone between oligohaline tidal marshes and the freshwater tidal swamps (Tiner pers. comm.).

TIDAL FRESH WATER WETLANDS

Odum et al. (1984) characterize tidal freshwater wetlands as: (1) near freshwater conditions (average annual salinity is less than 0.5 ppt); (2) plant and animal communities dominated by freshwater species; and (3) a daily, lunar tidal fluctuation. These wetlands are located in large coastal rivers (Figure 3). The wetlands are vegetated by a diverse group of: (1) broad-leaved plants (Nuphar advena, Pontederia cordata, Peltandra virginica); (2) herbaceous annuals (Polygonum spp., Bidens laevis, Impatiens capensis, Ambrosia trifida, Amaranthus cannabinus); (3) annual and perennial sedges, rushes and grasses (Zizania aquatica, Spartina cynosuroides, Scirpus spp., Eleocharis spp., Cyperus spp., Carex spp.); and (4) grasslike plants or shrub-form herbs (Acorus calamus, Typha spp., Hibiscus moscheutos, Sium suave); and (5) hydrophytic shrubs (Cephalanthus occidentalis, Myrica cerifera, Rosa palustris, Salix spp., Cornus amonum) (Figure 4) (Odum et al. 1984, Tiner 1987). As with estuarine systems, two vegetation zones may be recognizable. These high and low marshes are defined by elevation and frequency of flooding. There is also an increase in the number of species towards the southern limits of the region where these wetlands become more extensive.

Odum et al. (1984) summarize data associated with mid-Atlantic tidal freshwater marshes and indicate that these marshes may be categorized as follows: (1) eutrophic or hyper-eutrophic; (2) contain high levels of suspended sediments; and (3) may have depressed oxygen concentrations during the summer.

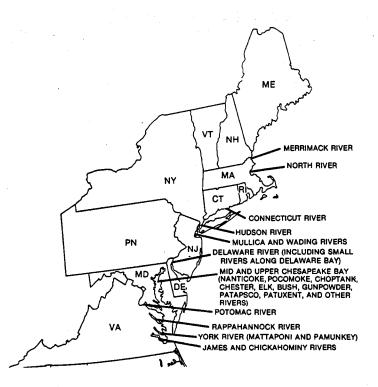
EXTENT OF TIDAL WETLAND CREATION AND RESTORATION

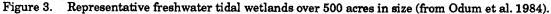
Wetlands associated with the coastal zone have been managed since the colonization of the United States, especially in the northeast. Beeftink (1977) presents seven pressures associated with human activities: (1) animal husbandry; (2) strip or open cast mining; (3) land reclamation and improvement for agriculture; (4) pollution; (5) recreation; (6) establishment of industrial and urban sites; and (7) scientific and field studies. Daiber (1986) adds another four activities: (1) insect control; (2) wildlife management; (3) waste disposal; and (4) marsh rehabilitation. Another major impact has been associated with port and harbor development and maintenance. These various activities and their history provide a database that can be utilized in developing methods of creating and restoring wetland ecosystems. Many of these activities have had definite goals that can be evaluated as to their effectiveness. In the past, mitigation projects have not had specific goals or objectives, therefore the evaluation of their effectiveness is questionable (Quammen 1986, Shisler and Charette 1984a). A recommendation for future mitigation projects by a number of researchers has been that they contain definite goals so that they can be properly evaluated (Charette et al. 1985).

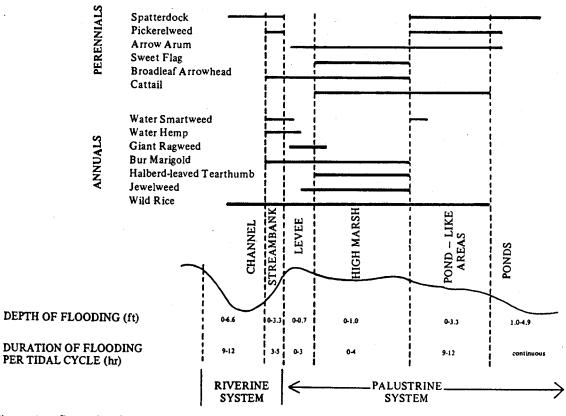
The management of wetland systems is a complex issue that has to be based on a number of parameters to determine the goals and objectives of the plan. For example, natural salt marshes are usually low in avian diversity and biomass, while impoundments (both low and high level) can often produce high biomass and diversity values (Burger et al. 1982, Daiber 1982, 1986). The alteration of a <u>Phragmites australis</u> or salt hay (a mixture of high marsh plants species) impounded wetland into a <u>Spartina alterniflora</u> marsh is also an objective that creates major changes in its use by a number of species. Once the purpose(s) of a project has been identified, the management strategy can be directed towards that goal. Goals should be based upon a wetland system's requirements within a watershed or region.

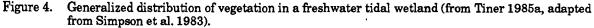
Historically, a major focus of the U.S. Fish and Wildlife Service and many state wildlife programs has been the purchase and management of coastal wetlands for waterfowl habitat. To accomplish this, the major method of wetland management has been the construction of impoundments. Research has documented increases in waterfowl utilization through the interspersion of open water and vegetative cover which produces maximum quantity and quality of food supply (Daiber 1986). Water management through water level manipulation has been shown to be the most effective method of maintaining required vegetation associations for waterfowl (Weller 1978, Daiber 1986). Whiteman and Cole (1987) identified habitat changes with impoundments over time due to non-management in Delaware. Impoundments created in fresh water and brackish water areas undergo a series of changes in soil and water chemistry, vegetation, and invertebrates, which cause waterfowl populations to stabilize within a few years and eventually decline (Whitman and Cole 1987). It also is important to note that management of impoundments for waterfowl occurred at the expense of other avian species (Andrews 1987) as well as certain fish, shellfish, and other animals.

Impoundments were also constructed for









muskrats, salt hay production, and other agricultural products (Daiber 1982, 1986, Mitsch and Gosselink 1986). Over 11,690 acres of salt hay impoundments have been constructed in the Delaware Bay region of New Jersey. Salt hay is a mixture of S. patens, D. spicata, and Juncus gerardii that serves as livestock feed and a variety of other uses (Daiber 1986, Ferrigno et al. 1987). Salt hay impoundments have a history of creating mosquito problems that required routine pesticide applications for their control (Slavin and Shisler 1983, Daiber 1986, Ferrigno et al. 1987). Tidal restoration of salt hay impoundments in New Jersey is the major method for controlling mosquitoes (Figure 5). Over 6,900 acres have been restored to tidal inundation since 1970, with documented increases in wildlife and recreational utilization (Ferrigno et al. 1987). In Connecticut a 25-acre impounded wetland previously dominated by dense stands of P. australis has been restored to tide changing the vegetation to a Spartina alterniflora and S. patens marsh with D. spicata and Salicornia spp. (Bongiorno et al. 1984).

Since 1965, Ducks Unlimited Canada has constructed or restored approximately 45,000 acres of Canadian wetlands, including over 12,000 acres in the coastal regions (Barkhouse 1987). Most of the restoration involved diked abandoned agricultural areas which had no tidal inundation. Water control structure installation was the method utilized to control water levels and vegetation growth. These restored wetlands provide valuable wildlife habitat, but ecological processes proceed rapidly, and management is required to maintain this productivity. These conclusions are based upon the study of 34 wetlands over a period of 6 years (Barkhouse 1987).

The management of mosquito populations associated with coastal wetlands has occurred since the turn of the century (Daiber 1982, 1986). Drainage and impoundment of coastal wetlands was the major engineering method employed in the early 1900's (Bourn and Cottam 1950). The development of the open marsh water management method in the 1960's has met with approval by certain regulatory agencies, e.g., U.S. Fish and Wildlife Service, U.S. Army Corps of Engineers, and New Jersey Department of Environmental Protection (Ferrigno and Jobbins 1968, Ferrigno et al. 1969). The method has definite objectives with documented beneficial impacts upon the salt marsh/estuarine systems (Daiber 1986, Meredith and Saveikis 1987, Shisler and Ferrigno 1987).

Restoration work associated with mitigation of impacts in coastal wetlands has been going on for over twenty years (Garbisch 1977, Charette et al. 1985). An informal survey of the Environmental Protection Agency's regional offices and the U.S. Army Corps of Engineer's district offices in the northeast by the author estimated that there had been 2000 permitted mitigation projects. Most of these mitigation projects are less than a few acres in size. There has not been an extensive evaluation of these projects to determine their success and how they function (Shisler and Charette 1984a, Reimold and Cobler 1986). However, mitigation projects continue to be undertaken without an understanding of their effectiveness. A detailed evaluation of northeastern mitigated wetland projects in various environmental conditions could provide the needed data base to design an effective management strategy.

The information associated with the evaluation of mitigated wetland systems in the northeast is limited. In two published reports, wetland mitigation directed towards creation and restoration has not received a favorable review based on an evaluation of the selected existing projects (Shisler and Charette 1984a, Reimold and Cobler 1986). If this activity is to receive acceptance, information has to be generated to document its effectiveness.

DESIGN OF CREATION/RESTORATION PROJECTS

The mitigation process should be directed towards an approach that is concerned with the total system instead of just the "vegetated" wetland. Wetlands within individual watersheds should be evaluated to determine the most effective system to be created or restored. Snyder and Clark (1985) propose segregating wetlands into two categories, wilderness and economic, and developing separate strategies for their regulatory evaluation. Wilderness wetlands are defined as those in the public sector that meet specific criteria relating to size, location, importance (or potential importance) to consequential species, and scarcity on a regional or national basis. Economic wetlands are impounded, impacted, and/or privately owned wetlands that are in the final throes of corruption and that will be

used commercially, such as waterfowl impoundments or aquaculture.

U.S. Army Corps of Engineers research addresses wetlands, but, until recently, only those wetlands most commonly subjected to the mitigation process. The engineering manual (U.S. Army Corps of Engineers 1986) offers detailed information regarding the construction and use of various vegetation species in wetland development management. A majority of the information is associated with southern, interior, and western systems and larger wetland creation projects (over 5 acres or more in size).

Knowledge of the usual wetland development

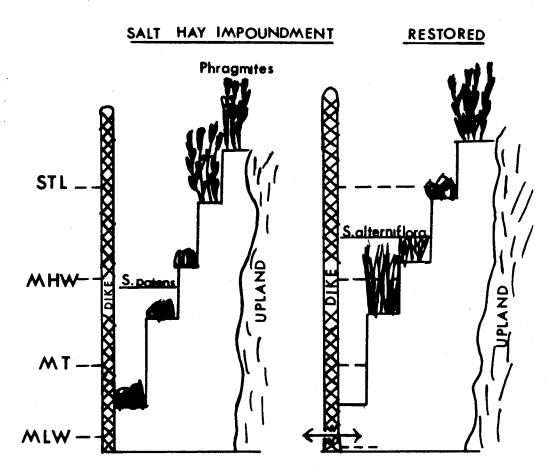


Figure 5. Salt hay impoundment before and after tidal restoration (STL = storm tide level, MHW = mean high water, MT = mean tide level, MLW = mean low water).

process is important for an understanding of wetland restoration and creation (Odum 1988). Research associated with the development of coastal wetlands in the northeast is important for establishing a data base to be used in restoration/creation projects for the region. Northeast coastal marshes developed as the result of coastal submergence and sedimentation (Bloom and Stuiver 1963, Bloom and Ellis 1965, Redfield 1972, Orson et al. 1987). Natural coastal wetland development is in shallow areas usually associated with low energy environments, often behind barrier islands and along river systems. Sediments begin to drop out of the water column in the estuarine systems where they form deltas and intertidal flats. Frey and Basan (1978) present three physiographic stages in marsh maturation: (1) youthful marsh,

where low-marsh environments constitute most of the total area; (2) mature marsh, where areas of high and low marsh are approximately equal; and (3) old marsh, where high marsh comprises most of the area. Odum (1988) characterizes the early development stages as being dominated by opportunistic species with soils composed of mineral material and the subsurface hydrology and chemistry similar to early stages of soil development. As the wetland ages the plant community becomes diversified on soils with higher organic content and the subsurface hydrology and chemistry changes in response to the wetlands soils.

Coastal wetlands are advancing into low-lying ecotonal areas as a result of sea-level rise (Psuty 1986a, 1986b, Kana et al. 1988). During the invasion of the ecotonal edge, areas of palustrine forest are replaced by scrub-shrub and eventually high marsh habitats. In some areas of eastern Maine, salt marshes are palustrine scrub-shrub wetlands (e.g., <u>Chamaedaphne calvculata</u> bogs), while further south, salt marshes are advancing upon <u>Chamaeecyparis thyoides</u> swamps, <u>Acer</u> <u>rubrum</u> swamps and even low-lying <u>Pinus taeda</u> forest such as along the Eastern Shore of the Chesapeake Bay (Tiner pers. comm.).

PRECONSTRUCTION CONSIDERATIONS

The process of constructing a wetland system has to take into consideration a number of existing environmental factors. The use of adjacent wetlands as models becomes critical in the assessment process. If wetlands are not present in an area that is normally inundated by tides, there has to be a reason. If the reason can not be determined and addressed in the design, the project is destined to fail.

Location of Project

The location of the site is one of the most important factors. Reimold and Cobler (1986) state that more time and effort should be spent in determining an optimum site to increase the chances of success. Garbisch (1986) identifies two principal criteria that are important for the selection of lands for conversion to wetland habitats: (1) the land should have low fish and wildlife resource value in its present state; and (2) an adequate water supply (river, stream, tidal source, ground water) should be available. Unfortunately, the most suitable areas for wetland creation are usually those that already have high biological productivity (e.g., shallow water habitats). Shisler and Charette (1984a) determined that location explained the greatest amount of variability in their study of mitigated marshes in New Jersey.

Restoration/creation adjacent to functioning wetland systems offers the greatest chance of success and is recommended. The created wetland system should, ideally, be in the same watershed as the system that is being altered so that there is not a net loss of wetlands within the watershed. The creation of wetlands from upland sites will increase or maintain the total acreage of wetlands within a given watershed. Increased wetland acreage will create changes in the hydrological regimes of the watershed and, therefore, the watershed should be evaluated for impacts.

The use of equipment and the transportation of materials for the construction and possible maintenance of the restored/created wetland should be addressed in some detail in each project.

Site Characteristics

The selection of a suitable wetland creation site will depend upon the existing site characteristics and the ability to modify these characteristics to produce a functioning wetland system. An evaluation for restoration is different from that for creation, since a wetland is or was present at the restoration site. Snyder and Landrum (1987) reported the major areas of concern that must be incorporated into project design are: (1) evaluation of current conditions; (2) determination of desired results; and (3) construction management. Within these areas of concern are a multitude of questions that must be addressed.

Restoration--

Reconstruction of wetland habitats has to consider existing site conditions as they relate to the functions of both the present system and the restored system. The principal issues are: what is the cause of the degradation of a system, and what is the probability that a wetland system can be altered to produce and maintain the desired wetland habitat? The alteration of existing hydroperiods may be all that is required for restoration. An example of this would be the removal of impoundment dikes to allow resumption of normal tidal inundation, resulting in changes in vegetation associations (Bongiorno et al. 1984, Ferrigno et al. 1987).

Creation--

Creation of wetland habitats differs considerably from restoration and, in most cases, is more difficult. If wetlands are or were not present at a given site, then major limitations may exist which have to be overcome to create suitable conditions. These alterations may or may not be economically or environmentally acceptable. The advisability of destroying mature upland forest habitats or other critical habitats in an area to create small and questionably functionable wetlands has to be seriously considered.

CRITICAL ASPECTS OF THE PROJECT PLAN

The recent U.S. Army Corps of Engineers engineer manual (U.S. Army Corps of Engineers 1986) separates the design of a wetland habitat utilizing dredge material into four parts: (1) location; (2) elevation; (3) orientation and shape; and (4) size. These criteria can also be applied to the construction of any wetland habitat.

Timing of Construction

Certain times of the year are more conducive for the successful construction and/or restoration of wetland systems, especially in the northeastern region. Climatic conditions limit access, use of equipment, revegetation procedures, and the success of these procedures. The effects of the construction activities on the habitats of amphibians, fish, and mammals have to be considered.

<u>Construction Considerations</u>

Construction considerations vary with individual site conditions. A given set of designs will not be applicable to every site and wetland type. The use of experienced personnel and the knowledge of how adjacent wetland systems are functioning will provide an understanding of what should be included in the new wetland system. Techniques, methods, and recommendations may be totally different between marsh restoration and creation projects within a given area because of site conditions. Garbisch (1986) stated that the single important factor in wetland creation is elevation. For this reason, a topographic and/or bathymetric survey of the site at 0.5 foot contours should be undertaken and the location of proposed plantings should be recorded with relation to prospective water levels. After a detailed survey of the site is prepared, the plan can be designed. There has to be enough flexibility in the design so that as the existing system reacts, modifications can be included in the project without total redesign. An "as built" plan submitted after the system is complete and functioning can be more important than the construction plans.

Site conditions should be continually monitored by knowledgeable personnel during the construction phase. This monitoring ensures that construction personnel are building the project as designed or conceptually planned. Small deviations from the design plan may result in drastic change in vegetation associations and possible project failure. Also, the adherence to a plan that will not function within given site conditions is destined to fail. Elevations should be periodically checked with adjacent reference wetland systems to ensure stability of the wetland.

Slopes

Slopes are another major consideration in the development of wetland habitats. Wetland plant species must be able to stabilize the slopes and maintain coverage over a period of time to control erosion. Of the four projects evaluated by Reimold and Cobler (1986) in New England, three had problems because the slopes were too steep. They recommended slopes ranging from 1:5 to 1:15 for increasing wetland vegetation diversity and decreasing erosion potential.

Elevations

The elevations of the restored/created wetland are one of the most critical considerations in project design and construction. Final elevations of the site will be affected by settlement and consolidation of the substrate, therefore these factors must be considered in project design. Shisler and Charette (1984a) reported that relative elevations of constructed marshes in New Jersey were too low to support adequate growth of planted vegetation when compared to adjacent wetlands. Determination of the final elevation is critical and should be based upon the elevational requirements of the desired habitat. Shisler and Charette (1984b) identified consolidation of sand around sewage pipes buried in wetland habitats as causing standing water problems and loss of emergent vegetation cover (Figure 6).

The zonation of the marsh plant species is related to elevations with respect to tidal ranges and water levels. A number of studies have addressed the impacts of elevation and hydrology associated with wetland systems (U.S. Army Corps of Engineers 1986). An annotated bibliography and review of publications dealing with vegetation and elevation data in the northeast region would be useful for preparing and reviewing of permit applications.

Size

Size of the created/restored wetland will affect the use of the wetland by certain species. Wetlands created adjacent to functioning systems will more easily develop wetland functions and assimilate associated fauna. Snyder (1987) presented an overview in the holistic approach to wetland creation and restoration that should be considered in assessing the size of the system. A productive wetland system in most cases requires a combination of open water and ecotonal and upland habitats. The construction of only the emergent wetland vegetation component will not result in a viable system and will not be comparable to the natural system in many cases. Garbisch (1986) recommends construction of tidal channels in a created wetland system for the control of litter and for their value in the exchange of nutrients, increased habitat diversity, and elimination of mosquito breeding. U.S. Army Corps of Engineers (1986) recommends tidal channels to increase tidal circulation and to increase marsh productivity. Tidal channels in high salt marsh habitats have been used for over 20 years in New Jersey for mosquito control with increases in diversity of wetland species and productivity (Shisler and Jobbins 1977, Daiber 1986, Meredith and Saveikis 1987). The extension of a functional system by the use of tidal creeks into the created system will create higher rates of success. These systems can be relatively small, since they are extensions of functioning systems, e.g., fringe wetlands.

Small isolated wetlands may have limited use because of the size requirements of various wetland species. Therefore, it is important to determine the

SEDIMENT COMPACTION IMMEDIATELY AFTER CONSTRUCTION **Planted Vegetation** MARSH PEAT SEVERAL YEARS LATER Standing Water MARSH PEAT

ø

Figure 6. Sediment compaction over time from the use of sand as a replacement for marsh peat (from Shisler and Charette 1984b).

size limitation of certain wetland faunal species which potentially use the created wetland. Other factors associated with size are maintenance, economics, and availability of the site.

The concept that vegetation is the most important component in the development of wetland systems is questionable. Natural wetland systems are far more complex. For example, the water in the system has its origin from areas outside the hydric vegetation zone. The use of the wetlands by fish, avian, and mammal populations has to be evaluated in the created and restored systems. The evaluation of the success of a created wetland is usually determined by the success of the planted species, for example an 85 percent survival. The creation of the habitat is, however, more critical. For example, a created, emergent wetland may consist of many indigenous species that were associated with the sediment or brought into the system during construction or with the tides than were planted.

Waterfowl biologists consider 50% open water a guideline in determining suitable waterfowl habitat (Weller 1978, Daiber 1986). The open water component contributes to spatial heterogeneity and is important to wetland functions. The aquatic habitat provides the medium for exchange of nutrients and populations between the wetland system and adjacent areas. The creation of extensive wetland systems without allowing for water circulation may allow standing water on the surface. Standing water on the surface may change vegetation composition and create mosquito breeding habitat. These areas will retain water long enough, in some cases 7 days, for the mosquito to complete the aquatic stage of its life cycle.

Ice

Ice has had an impact upon northeastern coastal wetland systems. Ice can impact large sections of the marsh by rafting and erosion. It can also cause changes in the elevation of the marsh which affects vegetation associations (Teal 1986). The movement of ice by tidal action results in geomorphological effects upon sediment through erosion, transport, and accretion. Boulders weighing several tons have been transported considerable distances by ice in Barnstable Harbor (Redfield 1972). The destruction of sections of gobi mats used in a New Jersey marsh creation project was attributed to ice (Shisler and Charette 1984a, b).

Wetland creation and restoration projects should not be constructed where ice floes are possible due to wind and currents. The ice accumulation and movement during winter periods would likely eliminate newly constructed wetlands (Reimold and Cobler 1986).

Animal Populations

Animal populations can affect the success of a wetland project by their presence and feeding behavior. Both <u>Branta canadensis</u> and <u>Chen</u> <u>hyperborea</u> (Canada and Snow Geese) affect the growth of a created/restored wetland (Smith and Odum 1981). <u>Branta canadensis</u> has become a major nuisance species in New Jersey suburban areas where it heavily utilizes stormwater facilities and feeds on adjacent lawns.

Geese will usually not alight in tall vegetation. They prefer to land in open water and then proceed towards the emergent wetland and upland areas. Garbisch (1986) suggests the construction of a fence along the open water edge of the wetland consisting of posts connected by nylon line (ca. 1/8 inch diameter) rails spaced every 6 inches, from 6 inches above low water and high water levels. The design of wetland systems with a shrub border will limit geese utilization of the upland edge.

<u>Toxic Materials</u>

Recent publications have addressed the recycling of heavy metals by wetland vegetation (Breteler et al. 1981, Sanders and Osman 1985, Kraus et al. 1986). The impacts of recycling toxic materials has to be addressed through additional research, especially if wetlands are to be considered as stormwater management facilities for water quality control. In any event, the presence of toxins at potential restoration and creation sites must be examined prior to site selection and construction activities.

Hvdrology

The driving force in the development of any wetland system is the hydrology. If the correct hydrology is not present or is insufficient, the desired project will fail. The determination of the hydrological regime for the site then becomes the most critical consideration. The use of adjacent tidal wetlands as models becomes important in the assessment of the project design.

Two hydrological differences are associated with coastal wetlands, namely the regularly flooded zone and irregularly flooded zone. The regularly flooded zone is flooded at least once a day by tides and is known as the low marsh. The higher elevations, or high marsh, are flooded for brief periods, during storms and spring tides. The irregularly flooded zone may be termed seasonally flooded-tidal or temporarily flooded-tidal in freshwater tidal areas (Tiner 1985a, b). Odum et al. (1984) concludes that the hydrology of tidal freshwater marshes and associated streams and rivers has been poorly studied. The factor of tide range is critical, especially when there is a small tide range (less than a foot), which makes construction and grading of the substrate to control unwanted species more difficult.

The impacts of hydro-period on various wetland species associated with tidal freshwater systems have not been well documented in the northeast.

<u>Substrate</u>

Garbisch (1986) provides the following specifications for acceptable wetland substrate: the substrate shall consist of a minimum of one foot in depth of clean inorganic/organic materials of which 80-90% by weight will pass through a No. 10 sieve. From their field inspection of a number of created wetland projects in New Jersey and a literature review, Shisler and Charette (1984a) proposed the ranking of substrate as: (1) natural marsh peat; (2) clay and silty clay; (3) estuarine sediments (dredge material); and (4) sand. They also reported some problems with stability and the colonization of sand by certain wetland vegetation species and recommended that sand not be placed on existing marsh peat. Wetland substrates may present problems with handling and application in areas subjected to tides, but usually the benefit of the seed bank and its supplement to the planted vegetation outweighs these problems. Research should address procedures of handling natural wetland substrates to ensure viability of the seed bank.

Revegetation

The success of site revegetation is determined by a number of conditions, but primarily by salinity, elevation, and hydrological factors. Most of the research in the northeast has been directed towards salt marsh species, with limited research concerning the brackish and freshwater wetland systems. The documentation of revegetation in other wetland systems is an important research topic.

The time of year to revegetate an area is critical in the northeast. If seed bank material is to be used it should be in place before the beginning of the growing season. The use of transplants can occur throughout the growing season, ideally in the spring, but should be in place at least one month before the first frost to allow root establishment. Planting in the summer months may expose vegetation to extreme temperatures, salinity, and dryness due to lack of tidal inundation. Most of the research has been directed towards the mid-Atlantic states and south, where transplanting can occur at any time of the year that the ground is not frozen (Garbisch 1986). In the northeastern region, seasonal conditions make transplanting ineffective except during the growing season.

The most successful and expensive method of wetland revegetation is the use of peat-potted plants, plugs, sprigs, and dormant underground plant parts (tubers, bulbs, rhizomes) (Garbisch 1986). The selection of species for revegetation is important, but a source of the material must be availableeither commercially or naturally. Major considerations in vegetation selection are: (1) availability and cost of material; (2) collection and handling ease; (3) storage ease; (4) planting ease; (5) disease; (6) urgency of need for vegetative cover; and (7) site elevation (U.S. Army Corps of Engineers 1986).

New Jersey Department of Environmental Protection recommends the replacement of <u>P.</u> <u>australis</u> dominated wetlands with <u>S. alterniflora</u>, and new freshwater emergent wetlands planted with <u>P. virginica</u> and <u>Sagittaria</u> spp. (Kantor and Charette 1986). The restoration/creation of high marsh habitats is not recommended due to the number of failures in the State (Shisler and Charette 1984a, Charette et al. 1985).

The use of adjacent wetland areas as donor sites for certain plant species may limit possible impacts of site selection on vegetation populations. The use of these wetland resources in existing wetland creation projects has to be undertaken with an understanding of the donor wetlands. The removal of material should be done in a manner that does not effect the existing wetland and its function. Garbisch (1986) recommends a checkerboard technique to avoid the disruption of single large areas of wetlands. Care has to be taken to not create locations ideal for attack by faunal populations, such as Branta canadensis. Openings in the surface may create sites for root predation by avian and mammal populations that would alter the existing wetland habitat.

Natural colonization of vegetation has been shown in certain cases to be more productive than a planted site (Shisler and Charette 1984b). The importance of natural revegetation is that existing gene stock is utilized. Natural revegetation can occur in freshwater tidal wetlands within several months, while in more saline conditions, several years may be required for total revegetation (U.S. Army Corps of Engineers 1986).

Garbisch (1986) lists commercial sources for plant materials for the United States. Of the sixteen sources listed, only four are in the northeast region. The use of plant material grown outside the region will create problems of adaptation of the material. Additional commercial plant material sources are needed since there will be increased pressure upon existing sources to supply plant material. The use of adjacent wetlands as sources for plant material may become a more viable option.

Fertilization

Fertilization is important in establishing certain planted species. A number of experiments

have been carried out on the impacts of fertilizers on various species in the mid-Atlantic region and south. Garbisch (1986) recommends a side-dressing (placed below the surface) with a controlled release fertilizer at the time of planting. Osmocote is a controlled release fertilizer that performs well in saline waters and under saturated soil conditions. Very small burlap sacks containing the fertilizer are placed beneath the transplant for underwater planting (Garbisch 1986).

Faunal Populations

No data on the placement of faunal populations into restored/created areas has been documented in coastal areas. Natural colonization in the northeastern wetlands has been documented in altered systems in a number of publications (Ferrigno 1970, Shisler and Jobbins 1977, Shisler and Charette 1984a, Daiber 1982, 1986). Bontje (1988) documented a 100 percent increase in avian species and 700 percent increase in numbers associated with a partially completed 63-acre restored marsh in comparison with an adjacent unrestored marsh.

Buffers

Limited research in the northeast has been directed to the establishment of buffers zones for the protection of wetland habitats, especially in created/restored wetlands (ASWM 1988). Limited data are available as to the type and size of buffer zones and their value. Individual states and various commissions have instituted width regulations with regard to the type of wetlands and the presence of endangered species. The New Jersey Pinelands model (Roman et al. 1985, Roman and Good 1983) is the only real model in the northeast, but it is based on limited data.

Long-Term Management

The objective of restoration/creation projects is to build wetland systems without causing negative impacts upon other ecosystems. Constructed systems should meet the objectives of the project without the need for extensive maintenance programs.

Coastal wetland systems are destined to change over time because of their dynamic nature. These pulsed systems are characterized by oscillating water levels and, under such conditions, a single self-perpetuating ecosystem is often unrealistic (Niering 1987). Design plans for the restoration and creation of wetland systems have to consider this dynamic environment. Areas subjected to daily tidal inundation are the easiest to maintain in vegetation homeostasis, while those constructed above regular tidal inundation create habitats that will change with minor alterations ofenvironmental conditions. Niering et al. (1977) document five vegetation changes within a period of 500-1000 years.

Phragmites australis is considered the dominant vegetation species associated with disturbed wetlands. The species dominates about one-third of Delaware's coastal marshes (Jones and Lehman 1987) and the wetlands along the Delaware and Hudson Rivers. The importance of the species in the overall function of the wetland systems of the United States has not been identified. Phragmites australis has one of the highest standing crops associated with wetland systems. In dense homogeneous stands, the plant will militate against waterfowl, waterbird, and furbearer populations by replacing desirable food plants and reducing habitat heterogeneity, and open water space (Buttery and Lambert 1965, Ward 1968, Vogl 1973, Jones and Lehman 1986). This species also causes fire hazards, impedes water flow, penetrates and clogs underground pipelines, restricts access, and provides roosts for destructive blackbirds (Beck 1971, Riemer 1976, Ricciuti 1982). Phragmites australis, however, is effective in erosion and water quality control and is commercially harvested outside the United States.

<u>Phragmites australis</u> should not be recommended as a revegetation species in coastal areas and should be strictly controlled in recently constructed wetland projects. The use of physical control methods (mowing, plowing, disking) and burning are ineffective, and actually facilitate the plant's spread and propagation (Garbisch 1986). Both Dowpon and Rodeo have been shown to be an effective means of control (Garbisch 1986, Jones and Lehman 1987).

Both <u>Typha latifolia</u>, <u>T. angustifolia</u>, and <u>Lythrum salicaria</u>, also produce monotypic stands that limit utilization of wetland systems by certain other wetland species. These species are usually associated with disturbed wetlands and many restored and created wetland projects with such species can behave like disturbed wetlands (Odum 1988). Wetland vegetation species that naturally colonize wetlands (i.e., pioneer species) are not recommended, since they will naturally occur over time and usually dominate the wetland in a relatively short period.

MONITORING

Monitoring of restored/created wetlands can provide an important database upon which recommendations can be made for future projects. These evaluations should include a combination of detailed analysis of the habitat parameters and general field observations for several years. The use of photographs from fixed locations to document changes in wetland habitats is an inexpensive method that provides an important database for comparison. Detailed analysis of various habitat components becomes cumbersome for the uninitiated in wetland science and can lead to ineffective results.

Parameters to Monitor

The monitoring of habitat characteristics distinguishing low intertidal marsh, high marsh, emergent wetlands, scrub-shrub, etc. may be better for general evaluation than detailed biological survey information. Standard accepted habitat sampling procedures, species composition, and growth measurements should be used.

Evaluations should be performed by experienced personnel with an understanding of the various types of wetlands and their functions. The use of detailed evaluation instruments for before and after assessments are not recommended by Golet (1986). Conclusions from these assessments will present a variety of results which may be difficult to interpret and present erroneous conclusions. If designed habitats are present and functioning, the system may be considered as having reached its objective. If these systems are not present, then a project may be considered as not meeting its objective.

How to do it?

Periodic sampling by either the regional representatives or consultants could provide indications of mitigation effectiveness. The importance of follow-up evaluations are that they supply detailed information as to the success rate of certain types of management methods within individual regions. The evaluation should be directed towards assessing the presence of a wetland habitats that were to be created. Presently, in the northeast, exists the greatest concentration of wetland mitigation projects, yet evaluations are limited (Shisler and Charette 1984a, Reimold and Cobler 1986).

How to Interpret the Results?

Goals and objectives must be clearly defined during design of the mitigation projects, if the created or restored system is going to be evaluated in a meaningful way. Historically, the major problem with the evaluation of mitigation projects has been the absence of goals associated with the evaluated projects (Quammen 1986).

RESEARCH NEEDS

The coastal wetlands of the northeast have been heavily impacted by man and the restoration of these systems should become a major goal of the mitigation process. The continual use of mitigation as a component of federal and state permitting programs must be based on an effective process to be successful. To implement this process, there should be a detailed evaluation of the individual systems to determine the critical wetland habitats within the regions and watersheds. The need for data associated with wetland systems and their functions is imperative considering the increasing number of neophyte marsh builders and wetland management programs. Shisler and Charette (1984a) recommend that an ecological management approach be used in future New Jersey mitigation projects. This approach would include the use of experimental projects to test methods and techniques and record study results. The evaluation of past projects offers ideal starting points, but future projects will have to be innovative in design and application. The use of these future projects as experiments will allow the private sector

and permit applicants to become involved. The costs of these experiments can be minimized and to a large extent, borne or shared by the private sector. If it does not work, the contractor could be held totally responsible.

INFORMATION GAPS

Major information gaps are present in the current knowledge of the restoration and creation of northeastern coastal wetlands. Some of the gaps can be filled through detailed review of existing wetland projects and the supplementation of these data with additional research. Others will require research projects specifically designed to address specific questions.

Most of the restoration and creation research has been conducted outside of the northeast region and has been associated with large projects. The northeastern region is unique. Its history, development pressures, and climatic conditions regions of limited value.

Research needs include, but are not limited to the following:

- Tidal range impacts on the vegetation 1. associations. Detailed information concerning the distribution of major wetland species associated with tidal wetland habitats of the northeast is not available in a single publication. Tiner (1987) has addressed the geographic range and preliminary habitat data of 150 plus coastal wetland plant species, but additional data are needed as to the hydrological requirements and success of these species. The work of several researchers (McCormick and Somes 1982, Nixon 1982, Odum et al. 1984, Tiner 1985a, b, Teal 1986), has documented state and regional wetland systems. It should be expanded. A manual addressing the species and their location in reference to the tidal range and major environmental conditions may help correct some of the problems of misidentification of species by habitat by consultants and approval by regulators.
- 2. Transplants vs. natural succession. A major consideration with wetland creation and restoration is natural succession of vegetation associations within the systems. Natural revegetation and succession may be a feasible alternative to transplanting. Transplanting may be an effective method of controlling certain vegetation pest species, if planting takes place at the appropriate time. The timing of transplanting versus natural succession requires additional research.
- 3. Potted transplants vs. natural (donor) transplants. A major requirement of many mitigation projects has been the use of potted transplants. However, the use of adjacent wetlands as donor sources allows for the transfer of indigenous bacterial communities associated with the root zones of the transplants. These local transplants are acclimated to the local environmental conditions. Other seed sources may also be transplanted in the process. Research comparing these methods could be conducted.
- 4. Transplanting time of year. Some publications (U.S. Army Corps of Engineers 1986, Garbisch 1986) state that transplanting can occur any time during the year when the ground is not frozen, but in the northeast there are seasonal limitations. Research associated with the seasonal impacts of transplanting and the success of individual species would be beneficial. Most of the research to date is associated with salt marsh systems (predominantly <u>S. alterniflora</u>), with limited

information available concerning the other wetland species found in coastal wetland types.

- 5. Individual species requirements. There is a need for basic ecological research associated with common coastal wetland species. Salt marsh species (<u>S. alterniflora</u> and <u>S. patens</u>) have received the bulk of emphasis in the literature, particularly as they relate to wetland creation. The restoration of wetland systems will have to address other species, since many of the degraded wetland systems are located along major estuarine systems with a variety of environmental conditions. The northeast region contains extensive degraded wetlands in the brackish to freshwater zones that offer numerous restoration opportunities.
- 6. Habitat requirements of endangered and threatened species. A large percentage of the endangered and threatened species of an area are associated with wetland habitats. Sixtyfour percent of the 249 vegetative species identified by New Jersey as endangered and threatened grow in wetland or aquatic habitats (Tiner 1985a). At the federal level, 17 of 20 Delaware and 23 of 25 New Jersey plant species considered endangered or threatened are associated with wetlands (Tiner 1985a, b). How can wetland habitats be restored/created and maintained for these species? Basic research associated with these species and their ecological requirements may assist with the creation and restoration of habitats needed for their survival.
- 7. Toxic materials and their movements. Recent research has documented biological transfer and amplification of toxic material by certain wetland plant species. Research is needed to determine which wetland plant species and/or wetland systems amplify toxic materials. The use of wetlands as stormwater management facilities may increase toxic loading associated with run-off and ultimately the biological amplification of toxic materials. Are there design criteria that could be implemented in the construction and restoration of wetlands that would trap toxic materials before entering the biological system?
- 8. Wetlands as stormwater management facilities. Wetlands are being created as a major component in stormwater management programs. These wetlands are being used for water quality maintenance. Research determining the impacts of stormwater run-off on the various components of wetlands is needed. Do these stormwater run-off wetlands function as biological amplifiers of heavy metals?
- 9. Forested wetlands. The major wetland type in the northeast is palustrine forested wetland, for which there is a very limited scientific data

base. A small percentage of these are tidally influenced, with even less available data. Basic research concerning the functioning of the palustrine systems is needed.

- 10. Maintenance of wetlands systems. Restoration and creation of wetland habitats without detailed maintenance plans may create problems for local governments in keeping these systems functioning. Research addressing wetland habitats and maintenance requirements would be useful.
- 11. Pest and nuisance species. Certain wetland habitats become ideal locations for the production of mosquito populations and other nuisance species. Usually, restored/created wetlands juxtapose human populations and can provide breeding areas and refuges for nuisance species populations, such as mosquitoes, rats and raccoons. Research associated with the design of restored and created wetlands which minimize the production of nuisance species should be addressed.
- 12. Stockpiling of wetland material. Many restoration/creation projects make use of the organic soils of the wetland filled by the development activity. The stockpiling of the wetland materials on site and their eventual use in mitigation would provide an important seed bank, gene stock, nutrients, etc. required by the created system. A major problem with stockpiling is the creation of cat clays, acid conditions, and oxygenation of the previously saturated soil. Research associated with the methods and consequences of stockpiling various wetland sediments is needed.

- 13. Size of a wetland system. The size of a wetland is important and usually not considered in mitigation. The construction of isolated small systems may not be effective. What are the requirements of the wetland species and system as a unit? Does an individual species require an acre or several acres as its habitat? What are the functioning units (vegetation, open water, buffer) of various species or groups?
- 14. Wetland inventories. The development of individual wetlands within a watershed without an understanding of the total system may not be effective. The total system should be inventoried to determine the most suitable wetland rehabilitation and creation projects.

LIMITATIONS OF KNOWLEDGE

The limitations of our knowledge of wetland management creates complex issues. There is a need to combine the various data sources from both the "gray" and "published" scientific literature to provide a better understanding of wetland management. Wetland management is nothing new (Daiber 1986, Maltby 1988), although some organizations think so. Wetland management has been carried out for thousands of years. A major problem is the application of old methods by the new group of wetland management personnel. Wetland management does not have to be reinvented, just fine-tuned and applied with definite objectives and goals. Detailed evaluation of sites that have been restored or created would provide a database that could be applied to future mitigation projects. The data would also suggest the direction of future research project endeavors.

LITERATURE CITED

- Alexander, C.E., M.A. Broutman, and D.W. Field. 1986. An Inventory of Coastal Wetlands of the USA. National Oceanic and Atmospheric Administration. U.S. Dept. of Commerce, Washington, D.C.
- Andrews, R. 1987. Other waterbirds and their use of coastal wetlands in the northeastern United States, p. 71-80. In W.R. Whitman and W.H. Meredith (Eds.), Waterfowl and Wetlands Symposium: Proceedings of a Symposium on Waterfowl and Wetlands Management in the Coastal Zone of the Atlantic Flyway. Delaware Coastal Management Program, Delaware Dept. of Natural Resources and Environmental Control, Dover, Delaware.
- ASWM Proceedings: National Wetlands Symposium. Mitigation of Impacts and Losses, p. 433-435.
- Barkhouse, H.P. 1987. Management related study of manmade wetlands located in coastal regions of the

- maritime provinces, Canada, p. 82-97. In W.R. Whitman and W.H. Meredith (Eds.), Waterfowl and Wetlands Symposium: Proceedings of a Symposium on Waterfowl and Wetlands Management in the Coastal Zone of the Atlantic Flyway. Delaware Coastal Management Program, Delaware Dept. of Natural Resources and Environmental Control, Dover, Delaware.
- Beck, R.A. 1971. Phragmites control for urban, industrial, and wildlife needs. <u>Proc. Northeast Weed Control</u> <u>Conf.</u> 25:89-90.
- Beeftink, W.G. 1977. Salt marshes, p. 93-121. In R.S.K. Barnes (Ed.), The Coastline. John Wiley & Sons, London.
- Bloom, A.L. and M. Stuiver. 1963. Submergence of the Connecticut coast. <u>Science</u> 139:332-334.

- Bloom, A.L. and C.W. Ellis, Jr. 1965. Postglacial Stratigraphy and Morphology of Coastal Connecticut. Conn. Geol. Nat. Hist. Survey Guidebook No. 1. Hartford, Connecticut.
- Bongiorno, S.F., J.R. Krautman, T.J. Steinke, S. Kawa-Raymond, and D. Warner. 1984. A study of the restoration in Pine Creek salt marsh, Fairfield, Connecticut, p. 10-23. In F.J. Webb (Ed.), Proceedings of the Eleventh Annual Conference on Wetlands Restoration and Creation. Hillsborough Community College, Tampa, Florida.
- Bontje, M.P. 1988. The application of science and engineering to restore a salt marsh, 1987, p. 267-273. In J. Zelazny and J.S. Feierabend (Eds.), Proceedings of a Conference: Increasing Our Resources. National Wildlife Federation, Washington, D.C.
- Bourn, W.S. and C. Cottam. 1950. Some Biological Effects of Ditching Tidewater Marshes. U.S. Fish and Wildlife Service. Res. Rept. 19.
- Breteler, R.J., I. Valiela, and J.M. Teal. 1981. Bioavailability of mercury in several north-eastern U.S. <u>Spartina</u> ecosystems. <u>Estuar. Coast. Shelf Sci.</u> 12:155-166.
- Burger, J., J. Shisler, and F.H. Lesser. 1982. Avian utilization on six salt marshes in New Jersey. <u>Biol.</u> <u>Conserv.</u> 223:187-212.
- Buttery, B.R. and J.M. Lambert. 1965. Competition between <u>Glyceria maxima</u> and <u>Phragmites</u> <u>communis</u> in the region of Surlingham Broad. I. The competition mechanism. <u>J. Ecol</u>. 53:163-181.
- Candeletti, T.M. and F.H. Lesser. 1977. Mosquito control techniques on Island Beach State Park. <u>Proc. NJ</u> <u>Mosq. Control Assoc. 64:39-42.</u>
- Charette, D.J., J.K. Shisler, and R. Kantor. 1985. Guidelines for the mitigation of tidal salt marshes in New Jersey, p. 941-960. In O.T. Magoon, H. Converse, D. Miner, D. Clark, and L.T. Thomas (Eds.), Coastal Zone 85. Am. Soc. Of Civil Eng. New York, New York.
- Copper, A.W. 1974. Salt marshes, p. 55-99. In H.T. Odum, B.J. Copeland, E.A. McMahan (Eds.), Coastal Ecological Systems on the United States. Vol. II. Conservation Foundation, Washington, D.C.
- Cowardin, L.M., V. Carter, F.C. Golet, and E.T. LaRoe. 1979. Classification of Wetlands and Deepwater Habitats of the United States. U.S. Fish and Wildlife Service. FWS/OBS-79/31.
- Daiber, F.C. 1982. Animals of the Tidal Marsh. Van Nostrand Reinhold Company. New York, New York.
- Daiber, F. 1986. Conservation of Tidal Marshes. Van Nostrand Reinhold Company. New York, New York.
- Ferrigno, F. and D.M. Jobbins. 1968. Open Marsh Water Management. <u>Proc. of NJ Mosg. Exterm. Assoc.</u> 55:104-115.
- Ferrigno, F., L.G. McNamara, and D.M. Jobbins. 1969. Ecological approach for improved management of coastal meadowlands. <u>Proc. NJ Mosq. Exterm. Assoc.</u> 56:188-203.

- Ferrigno, F. 1970. Preliminary effects of open marsh water management on the vegetation and organisms of the salt marsh. <u>Proc. of NJ Mosq. Exterm. Assoc.</u> 57:79-94.
- Ferrigno, F., J.K. Shisler, J. Hansen, and P. Slavin. 1987. Tidal restoration of salt hay impoundments, p. 284-297. In W.R. Whitman and W.H. Meredith (Eds.), Waterfowl and Wetlands Symposium: Proceedings of a Symposium on Waterfowl and Wetlands Management in the Coastal Zone of the Atlantic Flyway. Delaware Coastal Management Program, Delaware Dept. of Natural Resources and Environmental Control, Dover, Delaware.
- Frey, R.W. and P.B. Basan. 1978. Coastal Salt Marshes, p. 101-169. In R.A. Davis, Jr. (Ed.), Coastal Sedimentary Environments. Springer-Verlag, New York, New York.
- Garbisch, E.W. 1977. Recent and Planned Marsh Establishment Work Throughout The Contiguous United States A Survey and Basic Guidelines. U.S. Army Engineers Waterways Exp. Sta. Rept. D-77-3.
- Garbisch, E.W. 1986. Highway and Wetlands: Compensating Wetland Losses. U.S. Dept. of Transportation, Federal Highway Administration Report No. FHWA-IP-86-22.
- Golet, F.C. 1986. Critical issues in wetland mitigation: a scientific perspective. <u>National Wetlands Newsletter</u> 8(5):3-6.
- Hill, D.E. and A.E. Shearin. 1979. Tidal Marshes of Connecticut and Rhode Island. Connecticut Agricultural Experiment Station, New Haven, Connecticut. Bulletin 709.
- Jones, W.L. and W.C. Lehman. 1986. <u>Phragmites</u> control with aerial applications of glyphosate in Delaware. <u>Trans. Northeast Fish Wildl. Conf</u>. 43:15-24.
- Jones, W.L. and W.C. Lehman. 1987. <u>Phragmites</u> control and revegetation following aerial applications of glyphosate in Delaware, p. 185-199. In W.R. Whitman and W.H. Meredith (Eds.), Waterfowl and Wetlands Symposium: Proceedings of a Symposium on Waterfowl and Wetlands Management in the Coastal Zone of the Atlantic Flyway. Delaware Coastal Management Program, Delaware Dept. of Natural Resources and Environmental Control, Dover, Delaware.
- Kana, T.W., W.C. Eiser, B.J. Baca, and M.L. Williams. 1988. New Jersey Case Study, p. 61-86. In J.G. Titus (Ed.), Greenhouse effect, sea level rise and coastal wetlands. U.S.Environmental Protection Agency. Office of Policy Analysis. Washington, D.C. EPA-230-05-86-013.
- Kantor, R.A. and D.J. Charette. 1986. Wetland mitigation in New Jersey's coastal management program. <u>National Wetlands Newsletter</u> 8(5):14-15.
- Kennard, W.C., M.W. Lefor, and D.L. Civco. 1983. Analysis of Coastal Marsh Ecosystems: Effects of Tides on Vegetational Changes. Univ. of Connecticut, Institute of Water Resources, Storrs, Connecticut. Res. Proj. Tech. Completion Rept. B-014 CONN.

- Kraus, M.L., P. Weiss, and J.H. Crow. 1986. The excretion of heavy metals by the salt marsh cord grass, <u>Spartina alterniflora</u> and <u>Spartina's</u> role in mercury cycling. <u>Mar. Envirn. Res</u>. 20:307-316.
- Maltby, E. 1988. Wetland resources and future prospectsan international perspective, p. 3-14. In J. Zelazny and J.S. Feierabend (Eds.), Proceedings of a Conference: Increasing Our Resources. National Wildlife Federation, Washington, D.C.
- McCormick, J. and H.A. Somes. 1982. The Coastal , Wetlands of Maryland. Maryland Department of Natural Resources.
- McNeil, P. 1979. Island Beach State Park mosquito control project: a progress report. <u>Proc. NJ Mosq.</u> <u>Control Assoc. 66:123-127.</u>
- Meredith, W.H. and D.E. Saveikis. 1987. Effects of open marsh water management (OMWM) on bird populations of a Delaware tidal marsh, and OMWM's use in waterbird habitat restoration and enhancement, p. 299-321. In W.R. Whitman and W.H. Meredith (Eds.), Waterfowl and Wetlands Symposium: Proceedings of a Symposium on Waterfowl and Wetlands Management in the Coastal Zone of the Atlantic Flyway. Delaware Coastal Management Program, Delaware Dept. of Natural Resources and Environmental Control, Dover, Delaware.
- Mitsch, W.J. and J.G. Gosselink. 1986. Wetlands. Van Nostrand Reinhold Company. New York, New York.
- Miller, W.R. and R.E. Egler. 1950. Vegetation of the Wequetequork-Pawcatuck tidal marshes, Connecticut. <u>Ecol. Monogr</u>. 20:143-172.
- Niering, W.A., R.S. Warren, and C.G. Weymouth. 1977. Our dynamic tidal marshes; vegetation changes as revealed by peat analysis. <u>Conn. Arboretum Bull</u>. 22.
- Niering, W.A. 1987. Wetlands hydrology and vegetation dynamics. <u>National Wetlands Newsletter</u> 9(2):9-11.
- Niering, W. and R.S. Warren. 1980. Vegetation patterns and process in New England salt marshes. <u>BioScience</u> 30:301-307.
- Nixon, S.W. and C.A. Oviatt. 1973. Ecology of a New England salt marsh. <u>Ecol. Monogr</u>. 43:464-498.
- Nixon, S.W. 1982. The Ecology of New England High Salt Marshes: A Community Profile. U.S. Fish and Wildlife Service. FWS/OBS-81/55.
- Odum, E.P. 1974. Halophytes, energetics and ecosystems, p. 599-602. In Reimold, R.J. and W.H. Queen (Eds.), Halophytes. Academic Press, Inc. New York, New York.
- Odum, W.E. 1988. Predicting ecosystem development following creation and restoration of wetlands, p. 67-70. In J. Zelazny and J.S. Feierabend (Eds.), Proceedings of a Conference: Increasing Our Resources. National Wildlife Federation, Washington, D.C.
- Odum, W.E., T.J. Smith III, J.K. Hoover, and C.C. McIvor. 1984. The Ecology of Tidal Freshwater Marshes of the United States East Coast: A Community Profile. U.S. Fish and Wildlife Service FWS/OBS-83/17.

- Orson, R.A., R.S. Warren, and W.A. Niering. 1987. Development of tidal marsh in a New England river valley. Estuaries 10:20-27.
- Quammen, M.L. 1986. Measuring the success of wetlands mitigation. <u>National Wetlands Newsletter</u> 8(5):6-8.
- Penfound, W.T. 1952. Southern swamps and marshes. Bot. Rev. 18:413-446.
- Provost, M.W. 1973. Mean high water mark and use of tidelands in Florida. Florida Scientist 36:50-66.
- Psuty, N.P. 1986a. Impacts of impending sea-level rise scenarios: the New Jersey barrier island responses. <u>Bull. NJ Acad. Sci.</u> 31:29-36.
- Psuty, N.P. 1986b. Holocene sea level in New Jersey. Physical Geography 7:156-167.
- Redfield, A.C. 1972. Development of a New England salt marsh. <u>Ecol. Monogr.</u> 42:201-237.
- Reimold, R.J., and S.A. Cobler. 1986. Wetlands Mitigation Effectiveness. U.S. Environmental Protection Agency Contract No. 68-04--0015. Boston, Massachusetts.
- Ricciuti, E.R. 1982. The all too common, common reed. Audubon 85:65-66.
- Riemer, D.N. 1976. Long-term effects of glyphosate applications to phragmites. <u>J. Aquat. Plant Manage</u>. 14:39-43.
- Roman, C.T., R.A. Zampella, and A.Z. Jaworski. 1985. Wetland boundaries in the New Jersey Pinelands: Ecological relationships and delineations. <u>Water</u> <u>Resources Bulletin</u> 21:1005-1012.
- Roman, C.T. and R.E. Good. 1983. Wetlands of the New Jersey Pinelands: Values, Functions, Impacts and a Proposed Buffer Delineation Model. Division of Pinelands Research, Center for Coastal and Environmental Studies, Rutgers University, New Brunswick, New Jersey.
- Sanders, H.L. 1968. Marine benthic diversity: a comparative study. <u>Am. Nat</u>. 102:243-282.
- Sanders, J.G. and R.W. Osman. 1985. Arsenic incorporation in a salt marsh ecosystem. <u>Estuar</u>. <u>Coastal Shelf Sci</u>. 20:387-392.
- Shisler, J.K. and D.M. Jobbins. 1977. Salt marsh productivity as effected by the selected ditching technique, open marsh water management. <u>Mosquito</u> <u>News</u> 37:631-636.
- Shisler, J.K. and D. Charette. 1984a. Evaluation of Artificial Salt Marshes in New Jersey. New Jersey Agricultural Experiment Station Publication Number P-40502-01-84.
- Shisler, J.K. and D. Charette. 1984b. Mitigated marshes and the creation of potential mosquito habitats. <u>Proc.</u> <u>NJ Mosg. Control Assoc</u>. 71:78-87.
- Shisler, J.K. and F. Ferrigno. 1987. The impacts of water management for mosquito control on waterfowl populations in New Jersey, p. 269-282. In W.R. Whitman and W.H. Meredith (Eds.), Waterfowl and Wetlands Symposium: Proceedings of a Symposium

on Waterfowl and Wetlands Management in the Coastal Zone of the Atlantic Flyway. Delaware Coastal Management Program, Delaware Dept. of Natural Resources and Environmental Control, Dover, Delaware.

- Simpson, R.L., R.E. Good, M.A. Leck, and D.F. Whigham. 1983a. The ecology of freshwater tidal wetlands. <u>BioScience</u> 33:255-259.
- Simpson, R.L., R.E. Good, R. Walker, and B.R. Frasco. 1983b. The role of Delaware River freshwater tidal wetlands in the retention of nutrients and heavy metals. J. Environ. Quality 12:42-48.
- Slavin, P. and J.K. Shisler. 1983. Avian utilization of a tidally restored salt hay farm. <u>Biol. Conserv.</u> 26:271-285.
- Smith, T.J. and W.E. Odum. 1981. The effects of grazing by Snow Geese on coastal salt marshes. <u>Ecology</u> 62:98-106.
- Snyder, R.M. and J.R. Clark. 1985. Coastal wetland restoration developers challenge. Proceedings of the Coastal and Ocean Management <u>Coastal Zone</u> <u>85</u> 4:339-350.
- Snyder, R.M. and F.R. Landrum. 1987. Estuarine rehabitiation - a management perspective. <u>Coastal</u> <u>Zone Management</u> (In press).
- Snyder, R.M. 1987. Wetland rehabilitation the holistic approach. p. 10-18. In J.A. Kusler, M.L. Quammen, and G. Brooks (Eds.), Proceeding of the National Wetland Symposium: Mitigation of Impacts and Losses. Assoc. State Wetland Managers, Chester, Vermont.
- Teal, J.M. 1986. The Ecology of Regularly Flooded Salt Marshes of New England: A Community Profile. U.S. Fish Wildl. Serv. Biol. Rep. 85(7.4).

- Tiner, R.W., Jr. 1985a. Wetlands of New Jersey. U.S. Fish and Wildlife Service, National Wetlands Inventory, Newton Corner, Massachusetts.
- Tiner, R.W., Jr. 1985b. Wetlands of Delaware. U.S. Fish and Wildlife Service, National Wetlands Inventory, Newton Corner, Massachusetts and Delaware Department of Natural Resources and Environmental Control, Wetlands Section, Dover, Delaware Cooperative Publication.
- Tiner, R.W. 1987. A Field Guide to Coastal Wetland Plants of the Northeastern United States. University of Massachusetts Press, Amherst, Massachusetts.
- U.S. Army Corps of Engineers. 1986. Beneficial Uses of Dredged Material. Engineers Manual 1110-2-5026. Office, Chief of Engineers, Washington, D.C.
- Vogl, R.J. 1973. Effects of fire on the plants and animals of a Florida wetland. <u>Am. Midl. Nat</u>. 89:334-347.
- Ward, P. 1968. Fire in relation to waterfowl habitat of the Delta marshes. <u>Proc. Tall Timbers Fire Ecol. Conf</u>. 8:254-267.
- Weller, M.W. 1978. Management of freshwater marshes for wildlife, p. 267-284. In R.E. Good, D.E. Whigham, and P.L. Simpson (Eds.), Freshwater Wetlands: Ecological Processes and Management Potential. Academic Press, New York.
- Whitman, W.R. and R.V. Cole. 1987. Ecological conditions and implications for waterfowl management in selected coastal impoundments of Delaware, p. 99-119. In W.R. Whitman and W.H. Meredith (Eds.), Waterfowl and Wetlands Symposium: Proceedings of a Symposium on Waterfowl and Wetlands Management in the Coastal Zone of the Atlantic Flyway. Delaware Coastal Management Program, Delaware Dept. of Natural Resources and Environmental Control, Dover, Delaware.

APPENDIX I: RECOMMENDED READING

A number of individual articles could be recommended as reading material, but only actual texts were included. These texts and reports provide an ideal sources for additional reading and references concerning wetland management in the northeast.

Daiber, F. 1982. Animals of the Tidal Marsh. Van Nostrand Reinhold Company. New York.

A comprehensive textbook summarizing the literature as it pertains to the biology and natural history of those animals characteristic of tidal marshes. The text covers from protozoa through mammals as they relate the major factors of the tidal marsh. An extensive reference section is provided that is very useful.

Daiber, F. 1986. Conservation of Tidal Marshes. Van Nostrand Reinhold Company. New York.

The text is the best summary of literature from various sources associated with management of tidal wetland ecosystems. The text includes a section "Dredged material for wetland restoration" which summarizes wetland creation literature from the U.S. Army Corps of Engineers dredging and wetlands research programs and several other sources. Other sections deal with vegetation management, water management, and the future wetland management concept. An extensive reference section, over 40 pages, is provided.

Duncan, W.H. and M.B. Duncan. 1987. The Smithsonian Guide to Seaside Plants of the Gulf and Atlantic Coasts. Smithsonian Institution Press. Washington, DC.

An important field guide to the vegetation of the Atlantic and Gulf coasts of the United States. Color photographs of 588 species along with another 361 species are described in detailed.

Garbisch, E.W. 1986. Highway and Wetlands: Compensating Wetland Losses. U.S. Dept. of Transportation, Federal Highway Administration Report No. FHWA-IP-86-22.

An important practical guide for wetland creation and restoration. Concepts, methods, and general specifications for restoration and/or creation of wetland habitats are presented. The publication includes a number of photographs and detailed drawings showing the fundamental methods. A number of wetland plants are shown in line drawings along with pertinent information concerning habitats, geographical range, commercial sources, recommended propagules, and site seeding potential. A small bibliography is provided that addresses major literature sources related to the various subjects. A list of commercial plant sources is also provided.

Lewis, R.R. 1982. Creation and Restoration of Coastal Plant Communities. CRC Press Inc. Boca Raton, Florida. One of the first text that addresses the restoration/ creation of coastal systems. A number of papers are presented that address management programs from the mid-Atlantic southward and in China. A list of world wide commercial plant sources is provided along with list of professional societies and journals.

McCormick, J. and H.A. Somes. 1982. The Coastal Wetlands of Maryland. Maryland Department of Natural Resources.

A detailed evaluation of the coastal tidal wetlands of Maryland that was performed as a major task for the Department of Natural Resources in implementing Maryland's Wetlands Act. It provides detailed information on the types of wetland vegetation and their functions. Detailed data are presented on the distribution, composition (by county and watershed), values and research needs of the wetland types in Maryland. A method evaluation of wetland sites is present. A very good publication to understand the various coastal wetland systems and method of statewide evaluation.

Mitsch, W.J. and J.G. Gosselink. 1986. Wetlands. Van Nostrand Reinhold Company. New York.

A comprehensive text concerned with both freshwater and coastal wetlands of the United States. The text formulates wetland information into a number of chapters that addresses the various components associated with the individual systems. An extensive reference section with over 40 pages of citations. A very useful wetland reference text.

Niering, W.A. 1985. National Audubon Society Nature Guides. Wetlands. Alfred A. Knopf, Inc. New York, New York.

A general field guide of the wetlands of the United States that contains a lot of information that can be use by everyone. It includes color photographs of trees, wildflowers, fishes, insects, birds and mammals associated with the wetlands and their distribution. An introduction addresses the major wetlands and there functions.

Nixon, S.W. 1982. The Ecology of New England High Salt Marshes: A Community Profile. U.S. Fish and Wildlife Service. FWS/OBS-81/55.

A community profile report which summarizes the literature of the New England high marsh habitat. The report is broken down into several chapters that provide basic information concerning the development, zonation, functions and human impacts. A reference section lists major citations associated with high marshes in northeast.

Odum. W.E., T.J. Smith III, J.K. Hoover, and C.C. McIvor. 1984. The Ecology of Tidal Freshwater Marshes of the United States East Coast: A Community Profile. U.S. Fish and Wildlife Service. FWS/OBS-83/17. A community profile report addressing freshwater tidal marshes on the east coast, from Maine to northern Florida. Chapters discuss geographical location, development, community components (plants, invertebrates, fishes, amphibians and reptiles, birds, mammals), ecosystem process, management practices. An important chapter compares the tidal freshwater marshes with salt marshes and non-tidal wetlands. An extensive reference section, 17 pages, with additional appendices listing the major components of the freshwater tidal wetlands with references. A very useful text.

Reimold, R.J. and S.A. Cobler. 1985. Wetlands Mitigation Effectiveness. U.S. Environmental Protection Agency Contract No. 68-04-0015. Boston, Massachusetts.

The report provides a detailed evaluation of the five mitigation sites in the U.S. Environmental Protection Agency Region I, of which only two are associated with tidal coastal wetlands. Provides information concerning problems with the mitigation process with possible solutions.

Shisler, J.K. and D.J. Charette. 1984. Evaluation of Artificial Salt Marshes in New Jersey. New Jersey Agricultural Experiment Station Publication Number P-40502-01-84.

The report evaluates wetland mitigation sites in New Jersey associated with the Division of Coastal Resource program. A total 30 projects were located and field survey. Eight were selected for quantitative sampling and comparison. A number parameters are measured and analyzed between mitigated sites and natural wetlands. Recommendations and possible guidelines are presented.

Teal, J.M. 1986. The Ecology of Regularly Flooded Salt Marshes of New England: A Community Profile. U.S. Fish Wildl. Serv. Biol. Rep. 85(7.4).

Another community profile report that summarizes and synthesizes information on the ecology of intertidal, regularly flooded <u>Spartina alterniflora</u> marshes of New England. The research at the Great Sippewissett Salt Marsh in Falmouth, Massachusetts is focus of the report.

Tiner, R.W., Jr. 1985a. Wetlands of New Jersey. U.S. Fish and Wildlife Service, National Wetlands Inventory, Newton Corner, Massachusetts.

A detail summary of the wetlands of New Jersey. The reasons and methods of wetland inventory and classification system are discussed detailed. Other chapters discuss in detailed the formation and hydrology, soils, plant communities, values, trends and wetland protection in New Jersey. Extensive reference sections are at the end of each chapter. An important source of information concerning the wetlands of New Jersey.

Tiner, R.W., Jr. 1985b. Wetlands of Delaware. U.S. Fish and Wildlife Service, National Wetlands Inventory, Newton Corner, Massachusetts and Delaware Department of Natural Resources and Environmental Control, Wetlands Section, Dover, Delaware. Cooperative Publication.

A detail summary of the literature of wetlands of Delaware as compared to available information. The text is similar to the New Jersey publication in format and information. An important source of information concerning Delaware wetlands.

Tiner, R.W. 1987. A Field Guide to Coastal Wetland plants of the Northeastern United States. University of Massachusetts Press, Amherst, Massachusetts.

The publication is a field guide to northeastern coastal wetlands vegetation, designed for nonspecialists. More than 150 plants are fully described and illustrated with line drawing, and over 130 additional plants are referenced as similar species with distinguishing characteristics. An overview of wetland ecology in the northeast is provided along with a series of maps that identifying major wetland systems in the states. An appendix lists state and federal agencies and private environmental groups that deal with wetland protection.

U.S. Army Corps of Engineers. 1986. Beneficial Uses of Dredged Material. Engineer Manual No. 1110-2-5026. Office, Chief of Engineers, Washington, DC.

A comprehensive report summarizing the beneficial uses of dredged material in the United States. The report contains chapters on habitat development, wetland habitats, island habitats, aquatic habitats, beaches and beach nourishment, and monitoring studies that are useful in coastal wetland restoration and creation aspects. A detailed list of recommended propagules and techniques for selected marsh species is presented in the appendix. The appendix also includes the notes on the general collection, handling, and planting techniques with additional remarks concerning habitat, water level and food value.

Wolf, R.B., L.C. Lee, and R.R. Sharitz. 1986. Wetland creation and restoration in the United States from 1970 to 1985: an annotated bibliography. <u>Wetlands</u> 6:1-88.

The bibliography provides information concerning the engineering, preparation and plant propagation.

APPENDIX II: PROJECT PROFILES

Wetland Type: Salt marsh, S. alterniflora.

Location: Atlantis Cove Rd., Lagoon Blvd., and Harbor Beach Blvd. (Half Moon Cove), Brigantine, Atlantic County, NJ.

Size: 0.8 acres.

Goals of Project:

Creation of salt marsh for destruction of 0.95 acres of State regulated wetlands.

Judgement of Success:

Shisler and Charette (1984a) in 1983 field inspection identified that vegetation growth has been successful on most of the site. Peat potted <u>S. alterniflora</u> plants were planted in June-July 1981 on 18-inch centers. Dredged material was placed on fabric cloth at an elevation (plateau) determined from adjacent wetland. Gobi bricks were used to anchor the cloth. Problems have developed with the use of the Gobi brick from wave energy, ice, and vandalism. There has been an accumulation of litter, killing the vegetation in sections. Increased diversity associated with the gobi bricks act as rocky substrate.

Significance:

The use of Gobi bricks and the creation of a fringe marsh on a plateau.

Reports: NJ Division of Coastal Resources Permit No.77-0034-2.

Shisler and Charette (1984a).

Wetland Type: High marsh, S. patens.

Location: Section 1: between Route 72 and Bay Ave., Manahawkin, NJ. Section 2: between Railroad Ave. and Bay Ave., Manahawkin, NJ.

Size: combined 1 acre.

Goals of Project:

The creation of a high marsh habitat. Sand was used as a backfill material and leveled to the elevation of the congruent marsh. Peat-potted <u>S. patens</u> transplants were used on a 2-ft. grid in 1977.

Judgement of Success:

<u>Spartina alterniflora</u> was identified as the major vegetation species in a 1983 survey of the site (Shisler and Charette 1984a). Problems associated with the site were relative elevations and poor sediment characteristics.

Significance:

Pipeline alterations are major disturbances associated with wetland habitats.

Reports: NJ Division of Coastal Resources Permit No. w74-10-073.

Shisler and Charette (1984a).

Wetland Type: Brackish marsh.

Location: Stratford Land Improvement Corporation (SLIC) Site, Stratford, CT.

Size: approximately 20 acres.

Goals of Project:

An after-the-fact application for Section 404 permit. Mitigation included the construction of a 1.5 acre fresh to brackish pond and dike alterations to increase tidal circulation for wetland enhancement.

Judgement of Success:

Metcalf & Eddy biologists visited the site in 1984, and concluded that the area was dominated by salt-stressed <u>P</u>. <u>australis</u>, and that the fresh to brackish pond was inappropriate mitigation for the habitat destroyed. Recommendations were to plant <u>S. patens</u>, remove <u>P</u>. <u>australis</u> debris, and increase the tidal circulation.

Significance:

A New England wetland project of enhancement and restoration that was completed as an after-the-fact permit.

Reports: U.S. Army Corps of Engineers Permit No. CT-ANSO-83-013.

Reimold and Cobler (1986).

Wetland Type: Salt to brackish marsh (high low).

Location: Taylors Point in Bourne, Barnstable County, Massachusetts.

Size: 1.8 acres.

Goals of Project:

The mitigation project would create 1/7 acre of high marsh and 1/5 acre of low marsh.

Judgement of Success:

The site was field inspected by Metcalf & Eddy biologists in 1984 and 1985. They documented that the site was basically devoid of vegetation except is some areas that supported isolated stands of <u>S. alterniflora</u>, <u>S.</u> patens, and <u>D. spicata</u>. Their conclusion was that the lack of success was the result of: (1) the planting of the marsh too early in the season when environmental conditions were still harsh; (2) the intertidal elevation at which the plants were planted; (3) the large year-round Canada goose population feeding on the root and rhizomes; (4) the occurrence of icing during the winter months; (5) the small size of the transplants and the possibility that they were not planted with sufficient root/rhizome material to assure complete anchoring of the plants at the time of transplant; and (6) the absence of a temporary protective offshore bar to decrease wave action.

Significance:

The use of stocked piled material and transplanting of wetland species.

Reports: U.S. Army Corps of Engineers Permit No. MA -POCA-81-384.

Reimold and Cobler (1986).

Wetland Type: Restoration of coastal wetland.

Location: Island Beach State Park, New Jersey.

Size: Two systems, 1 and 5 acres.

Goals of Project:

To create open water systems with a fringe marsh in a <u>Phragmites australis</u> dominated wetlands. The open water would serve as a reservoir for indigenous fish populations for the control of mosquito populations. Work was done in 1977 using an amphibious dragline.

Judgement of Success:

The area is routinely inspected by the Ocean County Mosquito Control Commission for mosquito breeding. No pesticides have been utilized for the control of mosquito populations since the project was completed in the 1977. Increases in waterfowl, vegetation diversity, and fish populations have been observed (Figures 7 & 8).

Significance:

The restoration of <u>P. australis</u> dominated wetland system in a sandy substrate.

Reports: Ocean County Mosquito Control Commission, Barnegat, New Jersey.

Candeletti, T.H. and F.H. Lesser. 1977.

McNeil, P. 1979.

Wetland Type: Impoundment of <u>P. australis</u> to tidal marsh.

Location: Fairfield, Connecticut.

Size: 10 hectares.

Goals of Project:

Restoration of a <u>Phragmites australis</u> impoundment into a <u>S. alterniflora</u>. <u>S. patens</u>, <u>D. spicata</u> marsh by the opening of the dike.

Judgement of Success:

In 1983 the impoundment vegetation composition of the impoundment was evaluated by researchers (Bongiorno et al 1984). They recorded that after 3 years of tidal inundation the marsh was quickly colonized by <u>S</u>. <u>alterniflora</u>, <u>S</u>. patens, <u>D</u>. spicata, and <u>Salicornia</u> spp.

Significance:

The documentation of a tidally restored wetland

system in New England. Data demonstrates natural succession of vegetation species in an impoundment area.

Reports: Bongiorno et al. 1984.

Wetland Type: Salt hay impoundments to tidal wetlands.

Location: Delaware Bay, New Jersey.

Size: 6900 acres.

Goals of Project:

Tidal restoration of salt hay impoundments has three objectives: (1) control mosquito populations; (2) elimination of insecticides for mosquito control on the impoundments; and (3) enhancement of estuarine food chain organisms. It involves the state purchase of salt hay impoundments from willing sellers. Once purchased, the county mosquito commission removes the ditch plugs, and/or dikes subjecting the previously enclosed area to tidal inundation.

Judgement of Success:

A number of publications have addressed the success of the method in restoring previously impounded wetlands into salt marsh systems.

Significance:

A large scale program that has met its objectives with beneficial results. The program has been in operation since the late 1960's.

Reports: Slavin and Shisler. 1983.

Ferrigno et al. 1987.

Wetland Type: Salt marsh management.

Location: Coastal marshes.

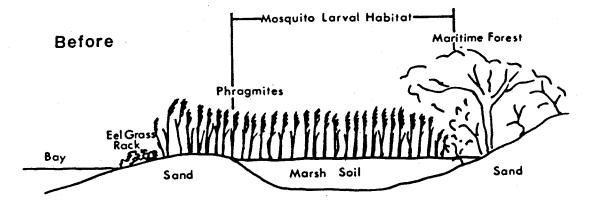
Size: Various.

Goals of Project:

Open Marsh Water Management was a method developed on coastal marshes for the control of mosquito populations without harmful effects on the salt marshesestuarine system. The method had three objectives: (1) control mosquito populations; (2) elimination of insecticides for mosquito control; and (3) enhancement of estuarine food chain organisms. The method included the duplication of those habitats of the salt marsh that did not produce mosquitoes.

Judgement of Success:

A number of publications have addressed the success of the method in various states along the east and west coast.



After

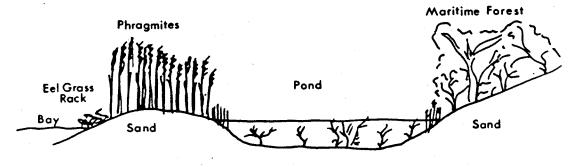


Figure 7. Cross section of a barrier island before and after habitat restoration of the <u>Phragmites</u> <u>australis</u> area on Island Beach State Park, New Jersey.

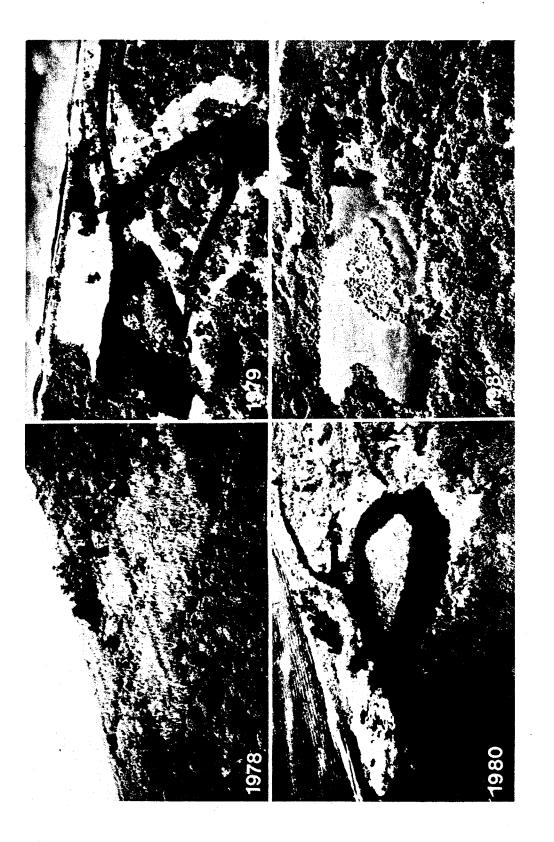


Figure 8. The changes in vegetation over five growing seasons on the two experimental areas on Island Beach State Park, New Jersey.

Significance:

A large-scale program that has met its objectives with beneficial results associated with coastal wetlands. The program has been in operation late 1960's.

Reports: Daiber. 1982, 1986.

Ferrigno and Jobbins. 1968.

Ferrigno et al. 1969.

Ferrigno. 1970.

Meredith and Saveikis. 1987.

Shisler and Jobbins. 1977.

Shisler and Ferrigno. 1987.

Wetland Type: Salt marsh, S. alterniflora.

Location: Adjacent to the New Jersey Turnpike, Hackensack, New Jersey.

Size: 63 acres.

Goals of Project:

The restoration a 63-acres monoculture <u>Phragmites</u> <u>australis</u> marsh into a <u>Spartina alterniflora</u> marsh. The site is located along the New Jersey Turnpike where the Cromakill Creek and Hackensack River meet. The plan was to restore the site with tidal creeks and flats.

Judgement of Success:

The site consists of three habitats: 10-15 percent is open water/mud flats; 10 percent dry berms; and 75 percent cordgrass meadows. There has been a documented increase in bird species (32 vs. 16) and numbers (1592 vs. 204). Benthic invertebrates tripled in numbers and doubled in species. No noticeable changes on mammalian, herptilian, and fish populations were observed.

Significance:

A large private restoration project with positive results.

Reports: Bontje 1988.

REGIONAL ANALYSIS OF THE CREATION AND RESTORATION OF SEAGRASS SYSTEMS

Mark S. Fonseca¹ National Marine Fisheries Service National Oceanic and Atmospheric Administration Beaufort Laboratory

ABSTRACT. Seagrasses occur in most coastal, marine regions and are highly productive habitats. They are not a traditional wetland type but do meet the criteria for protection of aquatic habitat under Section 404 of the Clean Water Act. Including seagrass acreage would increase national wetland acreage approximately 17 percent. Seagrasses are described under six Ecoregions for management. Adequate water clarity for light transmission is required for restoration and survival of seagrass meadows.

Goals and performance guidelines for seagrass restoration and creation projects have historically been inappropriate. Consequently, seagrass restoration has never prevented a net loss in habitat. Suggested goals to prevent such losses include: development of persistent cover, generation of equivalent acreage or increased acreage, replacement with the same seagrass species, and restoration of secondary (faunal) production. These goals are to be differentiated from measures of density and percent survival. Monitoring for cover and persistence should continue for 3 years.

Site selection is a complex problem. The primary choice for restoration sites should be areas previously impacted or lost. The secondary choices should be perturbed aquatic areas irrespective of their previous plant community or uplands which can be excavated and converted to seagrass habitat. Population growth rate determines the species chosen for the restoration. Inclusion of specific conditions in the permit will enhance the probability of project success.

Research needs include: defining functional restoration, compiling population growth and coverage rates by Ecoregion, examining the resource role of mixed species plantings, determining the impact of substituting pioneer for climax species on faunal composition and abundance, evaluating the substitution of other species (e.g., mangroves, salt marshes) on cumulative damage to habitat resources when suitable sites cannot be found for seagrass planting, developing culture techniques for propagule development, exploring transplant optimization techniques such as the use of fertilizers, and delineating seagrass habitat boundaries. Most important would be the implementation of a consistent policy on seagrass restoration and management among resource agencies wherein restoration technique, monitoring, and performance and compliance guidelines would be standardized.

OVERVIEW OF REGION OR WETLAND TYPE DISCUSSED

This chapter will discuss a single habitat type--seagrass. Seagrass is a submerged meadow composed of one or more seagrass species. It occurs in most coastal, marine regions of the United States. Seagrasses have been shown to be highly productive and serve as important spawning, nursery, feeding, and refuge habitat for numerous estuarine and marine fauna (Thayer et al. 1984, Phillips 1984, Zieman 1982, Kenworthy et al. 1988). Many seagrass bed fauna are economically valuable.

Seagrasses have not traditionally been considered a wetland type, but rather have been defined as vegetated shallows. However, they meet most of the criteria applied to other wetland species such as saturated soil, and inundation, and are a vegetation type adapted for life in

¹The views expressed in this chapter are the author's own and do not necessarily reflect the views or policies of the National Marine Fisheries Service or the National Oceanic and Atmospheric Administration.

saturated soil conditions.

Some wetland managers feel that seagrasses must be separated from traditional wetland species. The Environmental Protection Agency's "Guidelines for specification of disposal sites for dredged or fill material" (Federal Register 1980) describes the discrepancy between wetland definitions and recognizes that other Federal and State laws include vegetated shallows as wetlands. At the very least, seagrasses fall under the definition of shellfish beds and fishery areas established in Section 404(c) of the Clean Water Act. The technical definition of seagrass as a traditional wetland species is beyond the scope of this chapter. However, given their proximity and known biological linkage to other wetland systems (e.g., saltmarshes, mangroves), it is critical that seagrasses be considered in wetland management.

There are approximately 60 species of seagrass in the world. Of these at least 12 occur in the United States and adjacent waters (Table 1). Seagrasses are angiosperms; flowering plants which have evolved to a marine environment from a terrestrial existence. Similar to other flowering plants, seagrasses are characterized by vascularized leaf, root, and rhizome (tiller or runner) systems which set them apart from nonvascular algae or seaweeds (especially rhizophytic algae) for which they are often mistaken.

Some of the different growth forms of various seagrass species are shown in Figure 1. These plants differ from most other wetland plants in that they lead an almost exclusively subtidal existence (even down to 100 meters in clear, tropical waters), carry on both sexual and asexual reproduction in the water, reside in either brackish or, for the most part, marine salinities, and utilize the water column for support.

The subtidal existence of these plants sets them apart from other coastal vegetation in that they are completely dependent on water clarity for adequate light for photosynthesis and, thus, survival. Water clarity (low turbidity) is critical for the restoration and management of this ecosystem as has been seen in Chesapeake Bay (Orth and Moore 1981), San Francisco Bay (pers. obs.), and Tampa Bay (Lewis et al. 1985). Without adequate water clarity at a restoration site, or the preservation of water clarity over existing seagrass meadows, the entire concept of seagrass restoration and management becomes academic.

Seagrass ecosystems, intricately linked to the maintenance of living marine resources, have generally been disregarded in coastal management programs including coastal wetland inventories and protection efforts. However, recent but rather incomplete surveys have shown that there are at least 6.2 million acres of seagrass habitat in the southeast U.S. alone (Continental Shelf Associates, Inc. and Martel Laboratories, Inc. 1985, J.C. Zieman, pers. comm., R.L. Ferguson, pers. comm.). This acreage is not included in current estimates of wetland abundance by any agency despite the classification of seagrass as a wetland under the Cowardin system (Cowardin et al. 1979). This exclusion ignores the role of seagrass as a critical habitat type (Thayer et al. 1984, Phillips 1984, and Zieman 1982). If this acreage were included, it would constitute an approximate 19 percent increase in the wetland acreage of the southeast U.S. Since a majority of the nation's coastal wetlands occur in the southeast, seagrass acreage constitutes an increase of nearly 17 percent in our total national wetland area (for the lower 48 states). A lack of aerial photography with sufficient water depth penetration to map seagrass beds is generally acknowledged as the historic reason for not including seagrasses in wetland inventories.

CHARACTERISTICS OF REGIONS

As stated earlier, this overview of seagrasses is of national scope, encompassing several ecologically defined regions, or Ecoregions. Common to all these Ecoregions is the subtidal or nominally intertidal nature of seagrasses. Different tidal amplitudes, predictable by latitude and varied by local basin geomorphologies, have helped generate characteristic seagrass distributions. Tidal amplitudes, taken together with differing temperature, salinity, light tolerance, and life histories of the various seagrass species may be described as forming characteristic seagrass Ecoregions. The six definition of these Ecoregions is based on seagrass population growth and abundance data presented in Phillips (1984), Thayer et al. (1984), Fonseca (1987), and Fonseca et al. (1987a, b, c, 1988). The Ecoregions are 1) the northeast coast, north of Chesapeake Bay; 2) southeastern Temperate coast, Chesapeake Bay and south through Georgia (although there is no seagrass reported in South Carolina and Georgia; the only two coastal marine States without seagrass); 3) portions of Florida and the Gulf coast north of 28° latitude; 4) portions of Florida and U.S. Caribbean territories south of 28° N latitude; 5) the west coast, including Alaska (until more is known about restoration of seagrass beds in Alaska, they are grouped with the west coast general, it is likely they will warrant in assignation of new ecoregional definitions as data are acquired); and 6) the Hawaiian islands and Pacific territories.

Table 1. List of seagrass species by family, genus and species, and common names (if given) that are found in the United States and adjacent waters.

Family and Species	Common Name	
Hydrocharitaceae		
Enhalus acoroides Royle*		
<u>Halophila decipiens</u> Ostenfeld	paddle grass	
<u>Halophila engelmanni</u> Ascherson	star grass	
<u>Halophila johnsonii</u> Eiseman	Johnson's seagrass	
<u>Thalassia testudinum</u> Konig	turtlegrass	
Potamogetonaceae		
<u>Halodule wrightii</u> Ascherson	shoalgrass	
<u>Phyllospadix scouleri</u> Hook	surf grass	
Phyllospadix torreyi S. Watson	surf grass	
<u>Ruppia maritima</u> L.	widgeongrass	
Syringodium filiforme Kutz	manatee grass	
Zostera japonica Aschers. et Graebner		
Zostera marina L.	eelgrass	

* One verbal report from Hawaii.

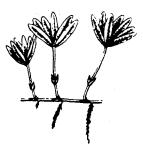
These Ecoregions do not necessarily match the distribution of an individual seagrass species. Rather, the seasonal growth characteristics of a given species may be generalized within these regional definitions. This is a critical factor in predicting seagrass restoration performance, planting season, and thus, conservation of resource values.

A further subdivision of an Ecoregion may be made when we consider the settings in which seagrasses are found. These settings are important because they can define the vulnerability of a given seagrass bed to different anthropogenic impacts. To illustrate this point, consider that there are five basic settings in which seagrass occurs: intertidal, rocky intertidal, subtidal estuarine, subtidal coastal or near shore (<10 meters), and deepwater (>10 meters) (Table 2). Intertidal and rocky intertidal beds are particularly sensitive to oil fouling. Intertidal, subtidal estuarine, and subtidal coastal beds are all particularly sensitive to dredging impacts where rocky intertidal beds (<u>Phyllospadix</u> sp. in particular) are not. All of these beds are extremely sensitive to degradation in water quality, particularly increased turbidity. Therefore, many non-permit associated pollution sources such as storm water runoff may have substantial and lasting effects on seagrass productivity and coverage (Fonseca et al. 1987c).

WETLAND TYPES TO BE DISCUSSED

Geographical Range

It is important to distinguish between the geographical range of different seagrass species



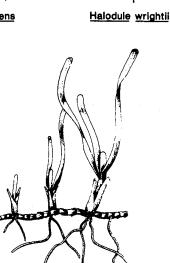




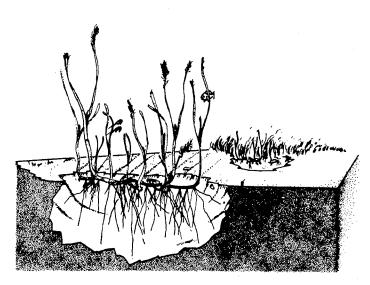
Halophila engelmanni

Syringodium filiforme

Halophila decipiens



Thalassia testudinum



Zostera marina

Figure 1. An illustration of the many growth forms that seagrasses of the United States exhibit. Redrawn from originals by R. Zieman and M. Fonseca. Courtesy of NMFS/NOAA, Beaufort, NC.

ECOREGION	SETTINGS
) Northeast coast, north of Chesapeake Bay	Intertidal subtidal estuarine coastal/nearshore (< 10 m)
Southeast temperate coast, Chesapeake Bay through Georgia	intertidal subtidal estuarine
) Florida and Gulf Coast, north of 28° N latitude	subtidal estuarine coastal/nearshore deepwater (> 10 m)
) Florida and Caribbean south of 28° N latitude	subtidal estuarine coastal/nearshore deepwater
) West coast, including Alaska	intertidal rocky intertidal subtidal estuarine coastal/nearshore
) Hawaiian Islands and Pacific jurisdiction	subtidal estuarine coastal/nearshore deepwater

Table 2. Seagrass Ecoregions of the United States with known habitat settings within those regions.

and the Ecoregional definitions set forth above. Such a distinction is necessary where, for example, with eelgrass (Zostera marina) the geographical range extends from near the Arctic. circle on both coasts of the U.S. south to North Carolina on the east coast and to the Gulf of California on the west coast. Across this extraordinary latitudinal range, this species exhibits both annual and perennial growth, with growth peaks either in the summer or in the fall and spring (Thayer et al. 1984, Phillips 1984). This variation in growth season and life history points out the need for different planting times, projected coverage rates, and thus very different performance and compliance criteria (Fonseca et al. 1982, 1984, 1985, 1987c, 1988).

This type of geographical versus Ecoregional distinction in planning and implementation of seagrass restorations has been utilized for the seagrasses of Florida (Fonseca et al. 1987c). In that paper the population growth and coverage rate of transplanted turtlegrass (<u>Thalassia testudinum</u>), manatee grass (<u>Syringodium filiforme</u>), and shoalgrass (<u>Halodule wrightii</u>) were compared between north and south Florida. In the case of shoalgrass, a comparison was made with North Carolina sites as well. Although the comparisons were made within the geographical range of each species, the conclusions were that south Florida seagrasses fell not only under a different model of growth, but could be planted year-round. Northern Florida and North Carolina plantings of shoalgrass (the one species common to both States) were similar in their performance. Therefore, common generalizations as to the timing of their restoration were appropriate.

Another equally important factor regarding the geographic distribution of seagrass may be found where seagrasses exhibit different tolerance ranges for such environmental conditions as temperature and salinity across their geographic range. Eelgrass is suspected to have developed races (genetically defined adaptation) in response to those conditions (Backman 1984). The existence of these races in eelgrass has been used as the basis for selecting transplanting stock to match the conditions at a planting site (Backman 1984).

On a smaller scale, the geographical distribution of seagrasses among areas of different currents and wave exposures pose problems in site selection, performance and compliance evaluation (Fonseca and Fisher 1986, Fonseca et al. 1988). The synecology of seagrass beds in high current and/or wave areas is such that along channel banks and shoals, typically form in discrete, mounded beds patches, or "leopard skin" distribution (den Hartog 1971). In quiescent areas, seagrasses form a more continuous cover, resembling what one generally conceives of as a meadow. The exception to this is when there is insufficient unconsolidated sediment on top of underlying bedrock for the plants to root. In these instances, even though the area may be a quiet backwater, seagrasses will only be able to grow in depressions in the bedrock where sufficient sediments exist (a minimum of about 5 cm for some genus such as <u>Halophila</u> or +20 cm for <u>Thalassia</u>).

These unvegetated areas are typically but erroneously selected as areas to receive seagrass transplants. Areas that either have patchy beds or do not have any existing seagrass cover at all are also selected for transplanting. The problem of using such sites for transplanting was addressed by Fredette et al. (1985),

"One of the first needs for a successful seagrass transplant is selection of a suitable site. To the nonspecialist, it may not be intuitively obvious that not all shallow-water sites barren of seagrass will suffice. On the other hand, people familiar with a need to have some type of proper environmental conditions might ask, 'If seagrass does not currently exist at the site, what makes you believe it can be successfully established?' This valid question demands an answer based on thorough investigations of the physical attributes of a site.

If, after examination the site appears suitable, the question that still remains is 'Why does it not support seagrass?' One answer might be that the site historically had supported seagrass, but an environmental (e.g., hurricane, extreme temperatures) or human-induced (e.g., pollution, hydraulic changes) disturbance resulted in loss."

Therefore, if there are no adequate site history records, and environmental surveys of appropriate parameters and duration are lacking, there is no scientific justification that would recommend a site for planting.

On an autecological scale, there exists a further consideration for a planting operation regarding the life history of the different seagrass species within an Ecoregion. Not all seagrasses have the same growth habit. den Hartog (1970) described most of the known seagrasses in the world and their different forms, while Tomlinson (1974) described the relation between the asexual (branching) reproduction of seagrasses and their high per shoot productivity (see next section). The usefulness of this seemingly esoteric information to practical management problems is, in fact. profound. Although all seagrasses produce new leaf material from existing shoots at astonishing rates (Zieman and Wetzel 1980), not all seagrasses add new shoots (via vegetative reproduction) at an equally astonishing rate. In fact, many seagrasses do not add new shoots for weeks at a time, whereas other species of seagrass add new shoots daily. Those species that add new shoots rapidly have a concomitantly high bottom coverage rate, a factor of paramount importance to seagrass restoration. Those species that are slow in their addition of shoots are too slow in coverage of the bottom for effective habitat restoration on their own.

In much of the temperate and boreal United States, there is often only one or two seagrass species from which to choose for restoration operations (Ecoregions 1 and 5, Table 2). In other Ecoregions, there are often several species from which to choose. In order to quickly stabilize the sediment at a site, the fastest-covering species suitable to that Ecoregion should be chosen (Fonseca et al. 1987c). If the species that was lost was one of the slow-covering species, plantings of this seagrass may be interspersed among the faster-growing species (e.g., planting <u>Halodule</u> interspersed with <u>Thalassia</u>) (Derrenbacker and Lewis 1982).

Slower-covering genera such as Thalassia,

<u>Enhalus</u>, <u>Phyllospadix</u>, and all species at the edge of their geographic range present a particularly difficult problem in restoration attempts. As development occurs in the coastal zone, the older, climax meadows are more often the ones damaged. Because they are slow-growing, those meadows represent decades of development. Even artificially-assisted restoration of these systems, such as transplanting, will take many years.

In summary, the concept of Ecoregions describing seagrass growth crosses the geographic ranges of the species themselves. Generalizations regarding planting unit performance and compliance with permit standards may be more accurate if made within the Ecoregion as opposed to the geographic ranges of the species themselves. Another basis for the Ecoregional assessment is the suspected existence of races of seagrass that are specifically adapted to certain environmental conditions. If these races could be identified, then selection of planting stock could be matched with the conditions at a planting site, potentially improving restoration performance. The potential for making such identifications should be enhanced by working within Ecoregions. Even applying the Ecoregion and race concepts requires operational consideration of synecological and autecological aspects of seagrass responses under transplantation. These factors control the degree of cover and the rate at which that cover may be achieved. All these factors together contribute to our ability to set realistic performance and compliance standards.

Kev Functions Performed

Wood et al. (1969) described seven basic functional roles for tropical seagrasses. Thayer et al. (1984) added three additional functions for temperate systems based on research findings between 1969 and 1984. The functions described in these two papers are universally applicable to all seagrasses. In an abbreviated format, the functions are:

1) a high rate of leaf growth,

- 2) the support of large numbers of epiphytic organisms (which are grazed extensively and may be of comparable biomass to the leaves themselves),
- 3) the leaf production of large quantities of organic material which decomposes in the meadow or is transported to adjacent

systems. Since few organisms graze directly on the living seagrasses, and the detritus formed from leaves supports a complex food web,

- shoots, by retarding or slowing currents, enhance sediment stability and increase the accumulation of organic and inorganic material,
- 5) roots, by binding sediments, reduce erosion and preserve sediment microflora,
- 6) plants and detritus production influence nutrient cycling between sediments and overlying waters,
- decomposition of roots and rhizomes provides a significant and long-term source of nutrients for sediment microheterotrophs,
- 8) roots and leaves provide horizontal and vertical complexity which, coupled with abundant and varied food resources, leads to densities of fauna generally exceeding those in unvegetated habitats, and
- 9) movement of water and fauna transports living and dead organic matter (particulate and dissolved) out of seagrass systems to adjacent habitats.

Much of the knowledge of seagrass systems centers around their function as a primary producer. Less is known about how the different meadow formations (or the mosaic of different seagrass species) act to support the secondary (faunal) production of the system (Heck 1979). The role of restored seagrass meadows in providing similar resource value is, unfortunately, unknown.

A typical question that is posed by those charged with managing seagrass systems is "how much can we afford to lose?". Such a question often cannot be answered scientifically on a regional scale until it is too late to preserve the resource value of the system. In order to avoid such a result, efforts may be made to require replanting wherever seagrasses are destroyed. These seagrass beds are created under the assumption that the created meadow provides the same resource value as the natural meadow for which it was intended to compensate. This may be true. However, the questions of relative resource value and the rate of development of created vs. natural seagrass meadows are only now being addressed scientifically and the answers are not yet clear.

EXTENT TO WHICH CREATION/RESTORATION HAS OCCURRED

TYPICAL GOALS FOR PROJECTS

Goals for seagrass restoration vary widely, depending on the perspective of the project proponents. Permit applicants under Section 404 of the Clean Water Act often find themselves dealing with a subject about which they know little (seagrass restoration), and for which there is no clear guidance. This is largely due to the lack of consistent policy on the subject between, or indeed, even within local, State and Federal resource agencies.

There have been few quantitative goals established for individual seagrass restoration projects. Goals have been of a highly qualitative nature, such as "successful restoration of the seagrass community". Although one usually has a visual image of a "successful" seagrass restoration as a thick, lush meadow, success criteria typically fall wide of defining a seagrass meadow with functional habitat recovery. With this lack of functional guidance, goals provided by the private sector have, for the most part, been biologically unsound.

A measurement of percent survival, blade density, biomass, or percent survival are too frequently adopted as a single project goal (refer to Appendix II). Consequently, post-project data have usually been collected on percent survival, blade density, and percent success. However, this group of parameters do not provide useful, functional definitions of success. For example, there is typically a loss of plants and whole planting units immediately after planting. Sixty to 90 days after planting, the loss of plants and planting units should cease, indicating that the remaining plantings have become rooted. At this point, the plantings are also less prone to erosion. For slow-growing species, however. measurements of planting unit survival may do little to convey how the meadow is developing. For example, if turtlegrass plantings on one-meter centers have 100 percent survival, but take years to begin to coalesce. The high survival count will not reflect the extremely slow rate of habitat development.

Blade density too may increase after restoration simply by individual shoots doubling or tripling the number of standing leaves without any additional coverage of the bottom. Blade and shoot density, along with biomass estimates vary widely within and between natural beds, both spatially and temporally. Blade density and biomass are products of local gradients of environmental conditions, a complex relationship that is not a readily predictable or controllable process, and therefore, a poor basis on which to define success. Also, the term

"percent success" is a dimensionless parameter with "success" still undefined, making an extremely nebulous definition for habitat restoration. Use of such vague terminology invites non-compliance with permit conditions.

There are other less obvious problems with using these measures of planting success. One of the prime goals of restoring seagrass beds is to enhance and restore faunal diversity and abundance. Unfortunately, faunal development of created seagrass beds is only now being evaluated.

Goals for seagrass restorations or seagrass mitigation plans need rigorous definition. Goals may be generically defined and are applicable across Ecoregional boundaries. Suggested goals are:

- 1) development of <u>persistent</u> vegetative cover (cover being defined as the area where rhizomes overlap),
- 2) equivalent acreage of vegetative cover gained for cover acreage lost (where with naturally patchy distributions, such as in wave-exposed areas, more planting area may be required to accommodate the sum total of vegetative cover),
- 3) increase in acreage where possible,
- 4) eventual replacement of same seagrass species as were lost, and
- 5) development of faunal population structure and abundance in the new bed equivalent to natural, reference beds.

These goals may only be met through a careful consideration of several project design criteria. These are discussed below. As it turns out, creation and restoration of seagrass systems is not at all a trivial exercise.

SUCCESS IN ACHIEVING GOALS

With reference to the goals defined above (1-5), goal 1 has frequently been achieved. But major failures such as the attempted 200 acre plantings in Biscayne Bay have overshadowed the relatively small numbers of successes. Goals 2 and 3 have, to the author's knowledge, never been met. There has never been a seagrass restoration that has prevented a net loss of habitat (Fonseca et al. 1988). Goal 4 is generally only applicable to subtropical and tropical areas where there occur several sympatric species of seagrass. When climax species such as

turtlegrass have been lost, there have been only rare instances of recovery. In most instances it was not possible to prove that transplanted seagrasses effected the recovery as opposed to natural colonization of the site. It should be noted that success in recovering climax species is so rare that out-of-kind replacement with another seagrass species is encouraged (Derrenbacker and Lewis 1982, Fonseca et al. 1987c). For this reason it has been recommended that impacts to these climax species should be avoided at all costs (Fonseca et al 1987c). There is no evidence that Goal 5 has ever occurred. Recovery of seagrass-associated fauna on a per unit area of bed may be occurring (Homziak et al. 1982, McLaughlin et al 1983, Fonseca 1987). However, since there has been virtually no net recovery of seagrass acreage on local or regional bases, it is highly unlikely that system-level recovery of faunal structure, abundance, and function has occurred to any degree.

REASONS FOR SUCCESS/FAILURES

Where successes have occurred (defined by meeting the above-stated goals), they have been the result of appropriate design criteria. Conversely, failures have been masked by improper success criteria, site selection, technique, and monitoring. As a result, mitigation of seagrass losses is sometimes viewed in the same manner as salt marsh creation, which is technically less difficult and has a good track record of success.

On a larger scale, the major reason for failure may stem from the lack of consistent terminology (and in some instances, policy) by resource agencies on the subject of seagrass restoration. Without enforcement of ecologically sound and biologically relevant success criteria, seagrass restoration will not become a predictable management tool. Enforcement of these success criteria have been achieved through strictly written permit conditions (Thayer et al. 1985).

DESIGN OF CREATION/RESTORATION PROJECTS

PRECONSTRUCTION CONSIDERATIONS

Location of Project

If the area has returned to conditions that will support seagrasses, planting sites should be located on the impacted area. Examples of such sites include backfilled access canals, pipelines, and power line crossings. If a site has been altered to the point where it will no longer support seagrass, then the restoration site should be located in the same water body, and as near to the impacted site as possible. If such a site cannot be found, then anthropogenically impacted areas in communicating water bodies should be selected. This selection should be made with the realization that compensation has not been provided for local system losses.

Site Characteristics

A basic requirement in selecting a restoration site is knowing its environmental history. This addresses the point raised earlier in a quote from Fredette et al. (1985): "If seagrass does not currently exist at the (chosen) site, what makes you believe it can be successfully established?". If this information is not immediately available, it should be obtained or determined that it does, indeed, not exist. The only alternative to this approach that may be reliably employed is a commitment to a scientifically valid environmental monitoring project to evaluate temperature, salinity, currents, sediments, and especially light penetration to the bottom. Since this is not a technical guide to seagrass meadow creation, description of environmental monitoring is beyond the scope of discussion. However, when environmental monitoring is required, the accurate measure of photosynthetically active radiation reaching the bottom in both time and space over a planting site is pivotal in evaluating site suitability.Very small restorations (<1000 m²) do not require pre-planting environmental monitoring since it costs less to plant them than to monitor environmental conditions.

Sites should not be selected among existing, naturally patchy seagrass meadows (Fonseca et al. 1988). Some seagrass beds exist naturally in this configuration due to the existence of an annual population, their colonization of sedimentfilled pockets in surface bedrock, a hydrodynamically active setting, or some combination thereof. Although a seagrass may be transplanted in some of these areas and may temporarily proliferate, the environmental factors creating the patchiness will shortly revert the area to pre-planting levels of productivity would be achieved and no persistent increase in seagrass acreage would be generated.

An important point is that to maintain a

given level of seagrass coverage in say, wave-swept areas, there must be a given level of unvegetated area as well. The seagrass cover and its associated inter-patch spaces must be regarded in toto as seagrass habitat; one cannot be maintained without the other. This eventually leads to the question "at what level of patchiness does one perceive a seagrass habitat?". Empirical observations by the author of aerial photographs at a scale of 1:24,000 suggests that when the ratio of average patch diameter to interspace distance exceeds 50:1, seagrass habitat continuity is difficult to discern. At this point, patches could be dealt with as individual units, rather than as parts of a larger seagrass habitat. The 50:1 ratio will change with the scale of observation and the factors controlling habitat boundary recognition deserve further study.

Apart from between-patch spaces, sites should also not be selected on broader. naturally-occurring unvegetated areas. Such a selection would displace another habitat, and it is likely that a natural balance of vegetation and non-vegetated areas is required for maintenance of specific marine resource values. Recent research findings suggest that unvegetated areas are zones of significantly higher predation, which mobilizes energy up the food chain (McIvor 1987, Rozas 1987). Under this scenario, vegetated areas act as a reservoir of prey items that are less energetically costly for predators to obtain in unvegetated areas. Thus, transplanting into these areas in an attempt to reduce patchiness, or altering seagrass species composition is hypothesized to negatively affect trophic transfer of energy for some fauna. Without clear evidence as guidance, modifications of bed patchiness is essentially a form of unisectoral management, likely benefiting some species to the detriment of others. Such an approach should be conducted only as experimental research, not a management alternative.

The following choices for restoration sites are given in order of preference:

- restore areas previously impacted by poor water quality that once had seagrass, and the water quality has improved,
- convert filled or dredged areas that were once seagrass meadows back to original elevation and transplant onto them (some subtropical areas, such as the Florida Keys, may colonize on their own with pioneer seagrass species, e.g., shoalgrass),
- convert filled or dredged areas, irrespective of their previous plant community; to a suitable elevation for seagrass,
- 4) convert uplands to seagrass habitat.

The first two options are ecologically sound since they will act to restore the lost balance of plant communities in an area. The third option may not always perform that function and along with the fourth option creates conflicts with terrestrial habitat values. However, in some instances those uplands may be already zoned for development and will be lost as a natural resource, or, in many cases, what may appear to be original upland habitat is actually an older filled area. This is particularly true in urbanized estuaries.

There are cases where a "public interest", or "water dependent" project is approved and none of the above choices are available. As matters stand, the site selection conflict is emerging as the single most difficult aspect of seagrass mitigation projects. The only portion of the permit process that has changed, however, is that as permits for seagrass-conflicting projects are issued, resource agencies are realizing they are permitting another net loss of habitat. This issue of site selection is the most significant "red flag" that 404 administrators will encounter in seagrass mitigation projects.

CRITICAL ASPECTS OF THE PROJECT PLAN

Timing of Construction

Timing of restoration is key to determining the timing of any site construction or This is where the Ecoregions modification. concept discussed above is particularly useful. Timing is determined by the life history of the seagrasses in the area, which is, in turn, the basis for the Ecoregional definitions in Table 2. There are, however, several factors related to the life history of seagrasses that place constraints on a straightforward determination of planting dates. One factor is that after some seagrasses flower, the reproductive shoot dies. If a restoration operation uses many flowering shoots, then many shoots will die before giving rise to new, vegetative shoots. Seeds that may be set by transplanting the flowering shoots are an extremely tenuous means of revegetating an area because of low germination rates and the variability of seed set and retention. Unless otherwise demonstrated through field surveys, natural seeding or vegetative fragment recruitment should not be counted on to provide significant coverage. Planting should be done after the flowering shoots can be identified, or one should over-plant by increasing the number of shoots per planting unit by roughly 30 percent.

Knowledge of the flowering factor may be a valuable asset in planning a seagrass restoration, though such data are not always available. The existence of annual forms (plants growing from seed and flowering the same year, as opposed to the typically perennial form) within an Ecoregion may preclude seagrass restoration altogether. If a seagrass shoot has a one-year life history, then there will be little vegetative cover within a season, but much seed setting. Since no proven methods exist at this time to restore most seagrasses from seed, restoration or creation of recurring, annual populations remains technically unfeasible. Research on <u>Z. marina</u> in Chesapeake Bay is continuing to resolve this problem for this species (R.J. Orth and K.A. Moore, pers. comm.)

Timing of construction, which is based on the actual timing of planting, must consider utilization of the planting site by fauna. For example, setting of herring eggs on eelgrass in the Pacific northwest or shorebird nesting on dredge material islands are natural phenomena that may preclude the disruptive activity of site engineering, donor site harvest, or even human presence.

Timing of construction must consider the lead time needed to evaluate, create, and stabilize a site prior to recommended transplanting times. Construction timing may also be affected by the availability of planting stock, especially in the case of salvage operations (a case where destruction of a seagrass bed is permitted, such as bridge construction, and the seagrass may be salvaged and used as planting stock at a new site). These times vary on a case by case basis, but, construction timing should always consider the planting times given below. In Ecoregion 1 (northeast U.S.), planting should be performed in the spring. In Ecoregion 2 (southeast temperate coast), planting of shoalgrass should be done in the spring, while eelgrass should be planted in the fall. In Ecoregion 3 (north Florida and U.S. Gulf of Mexico), planting should be done in the spring. In Ecoregion 4 (south Florida and Caribbean) planting may be done any time of the year, although spring plantings may provide slightly faster coverage. In Ecoregion 5 (west coast) planting should be done in the spring, while in Ecoregion 6 (Hawaii and Pacific) there are no data on transplants to the author's knowledge, but a spring planting is the educated guess.

Construction Considerations

Very few sites have been constructed specifically for seagrass restoration. Most sites where construction (or some kind of terrain alteration) has taken place are the result of illegal fill removal or refilling dredged areas. In these cases, ownership of the planting site has not been an issue. In selecting off-site planting areas, bottom ownership has sometimes been a critical issue. From the relatively few sites that have been created for seagrass planting, adequate depth of unconsolidated sediment, and availability of chemically uncontaminated sediment has been of prime importance. Most seagrasses require 5-20 cm of sediment depth. The exceptions are the surf grasses which grow in crevices among rocks as well as in unconsolidated sediment.

If a site is specifically constructed for seagrasses, then considerations of wave energy, tidal currents, and flushing effects on temperature and salinity have to be considered. Since light is of utmost importance in seagrass growth and survival, a site should be constructed to minimize sediment resuspension (i.e., reduce wave energy) while maintaining appropriate temperature regimes. Environmental tolerance ranges for the various species are described in Phillips (1984), Thayer et al. (1984), and Zieman (1982). Contouring of a site should provide the natural, ambient tidal range elevations for the given seagrass species. Slopes should be gentle and the site devoid of angular unconformities that would refract waves and focus wave energy on the planting site.

One of the most commonly asked questions in planning a seagrass site, whether for construction of a new site or selection of an existing one, is "how deep should it be?". This relates to the above mentioned environmental tolerance ranges. Even if a site were constructed or selected that had perfect temperature, salinity, wave energy, sediment depth, etc., without sufficient light, the seagrass plantings would die.

Seagrass survival does not depend solely on maximum light intensity. Rather, it has been demonstrated that seagrass survival depends on the amount of time in a day that light levels are above a critical intensity, or the photosaturation period (Dennison 1987, Dennison and Alberte 1985, 1986). In other words, seagrasses can only use so much light per unit time, making it necessary for them to have sufficient light over a longer period of time (e.g., Z. marina: 12 hours at 200 microEinsteins/m²/sec) to balance their metabolism. It is not easy to obtain a reliable measure of this condition since it requires special equipment and relatively long-term monitoring to discern the light characteristics of a given site. Such a determination is difficult if the site has not yet been constructed and nearby areas must be monitored while plans are being made.

Fortunately, because of the low cost of the instrument, Secchi depth measurements may be correlated with the lower limit of seagrass growth (Kenworthy, pers. comm.). Secchi measurements require extensive field monitoring to average out conditions at a given site. In lieu of these data, plans should provide depths equivalent to adjacent seagrass beds. If no beds are adjacent to the site, then a statistically valid monitoring of the light conditions is prudent.

Hydrology

As mentioned above, the wave and current regime of a site influences the quantity of light reaching the plantings through sediment resuspension. A more immediate effect of these forces is to move the substrate, buffeting and sometimes eroding the planting units from the bottom (Fonseca et al. 1985). Erosion of 1-2 mm/day can cause a 50 percent loss in planting units during the first 60 days after planting (Fonseca et al. 1985) whereas burial of more than two-thirds of the photosynthetic tissue appears to be fatal (author, pers. obs.). Site hydrology also affects the form in which a meadow develops (Fonseca et al. 1983). In high current areas, patchy beds develop. While the patches and between-patch area may be correctly termed a seagrass habitat, performance of planting is measured by the actual area of seagrass cover (the area where the long shoots overlap). Therefore in high current or wave areas, a greater area will need to be planted to obtain the desired total area of bottom coverage. In quiescent areas, a relatively continuous meadow will often be attained, and planning of planting acreage is straightforward.

Prolonged freshwater inflow and lowering of salinities in seagrass beds is often fatal to the plants. Widgeongrass and shoalgrass are two euryhaline exceptions to this rule.

Substrate

Sediments within the sand size range and smaller have not been shown to limit seagrass growth per se. Other co-varying factors such as nutrient supply, currents, and in the case of fine-grained sediments, resuspension and light reduction, have been related to seagrass growth. Transplanting bare-root sprigs (Derrenbacker and Lewis 1982, Fonseca et al. 1982, 1984) has been criticized as being of limited use in highly organic sediments (Alberte, pers. comm.) although successful restorations have been performed in high organic sediments in North Carolina (Kenworthy et al. 1980). Concomitantly, low light conditions which do not allow the plant to generate and transport oxygen to the roots to fight sulfide intrusion may explain the poor performance of some restorations placed in sediments with high organic content (M. Josselyn, pers. comm.).

Fertilization of plantings may be useful in areas with little or no organic matter in the sediment. Depending on the sediment type, phosphorous (in carbonate sediments) or nitrogen (in siliceous sediments) may be limiting. This is set area of intense debate in seagrass research (Buithuis and Woelkering 1981, Short 1983 a,b, Short and McRoy 1984, Pulich 1985, Williams 1987). Some studies have been completed specifically on fertilizer effects on seagrass transplants (Orth and Moore 1982 a,b, Fonseca et al., 1987b) but the results are equivocal, based on inconsistent performance and assessment of the fertilizers used. At present, fertilization is considered to be acceptable in low (<2 percent) organic sediments, but no reduction in planting intensity is recommended (Fonseca et al. 1987b).

Revegetation

There is a large body of information on revegetation and transplanting projects in general. The reader is referred to Appendix I, particularly the review by Fonseca et al. (1988) for specifics regarding the subject. By way of a general summary, seagrass revegetation projects are conducted largely with wild-harvested, vegetative shoots. A timely paper by Lewis (1987) describes the hazards of damaging existing natural beds and the options available in the State of Florida for alternative planting stock. Previous work by Riner (1976) and more recently by Roberts et al. (1984) have pioneered research into the use of seeds for temperate species. Turtlegrass has been easily transplanted by seed for many years (Thorhaug 1974). Some work is being conducted on cultivation of turtlegrass seeds, but this process still is only a grow-out procedure, dependent on the harvest of wild seed.

Seagrass transplants are typically fragile and must be handled with care. The plants are extremely susceptible to desiccation and must be kept soaked, or preferably, in ambient temperature water during the whole planting process. Large plants also are prone to breakage. The technique of transplanting is well-documented and involves using bare-root shoots stapled into the bottom, or plugs (see review, Appendix I). While the technology is well-developed, its application is not.

Of the 12 species that occur in the United States, only 7 have been reported as being transplanted (<u>Halophila_decipiens</u>, <u>T.</u>, <u>testudinum</u>, <u>H. wrightii</u>, <u>Ruppia maritima</u>, <u>S.</u> filiforme, Zostera japonica, and Z. marina). Of these, only <u>T. testudinum</u>, <u>H. wrightii</u>, <u>S.</u> filiforme, and <u>Z. marina</u> have enough quantitative planting data to consider their use in revegetation projects. These four species probably constitute the majority of seagrass cover in the United States, but the others have not enjoyed similar scrutiny and managers are not in a position to declare their relative importance. For example, it is now known that there are at least one million acres of <u>Halophila</u> off the west coast of Florida (Continental Shelf Associates, Inc. and Martel Laboratories 1985). This species has been transplanted on one occasion at depths over 10 meters (author, unpubl. data).

Reintroduction of Fauna

Reintroduction of fauna is usually a passive process in seagrass revegetation projects. There have been some attempts to introduce scallops to restored Z. marina areas in Long Island, New York, but these have not been successful (Chris Smith, NY Sea Grant Extension Service, pers. comm.). In a wild, uncontained system, the relatively sedentary scallop is one of the few candidates for introduction to a created seagrass bed. There is no information known at this writing concerning the use of seagrass in contained systems for commercial animal production purposes.

There is little known about the rate at which created seagrass beds take on the faunal composition or abundance of their natural counterparts (Homziak et al. 1982, McLaughlin et al. 1983, Fonseca 1987). Studies are now underway that indicate that in monospecific, temperate seagrass communities, faunal composition and abundance comparable to natural beds may be reached in two years if the plantings persist and achieve cover similar to natural beds (Fonseca 1987).

Buffers, Protective Structures

Limiting impacts to revegetated areas is critical during the initial establishment period of seagrass restoration (first 60-90 days). Any upland sources of sediment should be contained as these may create persistent turbidity or actually bury the restoration. Offshore berms or sandbars have been employed to provide protection from waves, but these must be constructed so as to not impound water and raise in-meadow temperatures. Floating-tire wave breaks have promise in this regard. Artificial grass has been considered as a means of retarding water and sediment movement until plantings are established, but this method is untested. Previous models of plastic grasses have suffered from epiphytic fouling, causing them to fall to the sediment surface. Recent advances in epiphyte-sloughing forms of artificial grass for use in freshwater systems makes this concept worthy of further investigation.

Long Term Management

With long term management the ownership question comes into play. Unless the planting site is owned by the permitting agency, vis-a-vis the Federal or State agency, it is conceivable that long-term use conflicts could arise that would compromise the intent of the revegetation project and permit issuance. Because permits have a relatively short life span in comparison to the life span of a seagrass meadow, these conflicts have not yet emerged, although restored beds are susceptible to destruction.

A particularly vexing destructive process which can easily negate long-term management plans is propeller scarring. For the most part, this is the result of misjudgment of water depth and accidental grounding of small craft. However, with the advent of hydraulic trim controls on outboards, small craft frequently chance short cuts over shallow areas, many of The aboveground which contain seagrass. foliage can be removed by the propeller and in severe cases, cutting of the rhizome occurs. Zieman (1976) has demonstrated the persistence of these impacts for years in some seagrass beds, and large areas of the seagrass beds in the Florida Keys have been eliminated by prop scarring (C. Kruer, pers. comm.). Kruer has suggested that improved channel marking would eliminate much of this destruction. Without such aids to navigation around beds or restoration sites, long-term management for many of the shallower seagrass beds will be difficult.

Maintenance of seagrasses adjacent to dredged material islands is another problem. Maintenance dredging operations routinely require fresh deposition of material on existing disposal sites. If seagrass restorations have been established adjacent to these sites, careful engineering is required to prevent their subsequent destruction. Innovative placement of material can assure the persistence of the planted areas although recent thin-layer application are not promising. The concept of preventing subsequent impacts to created seagrass beds is new, and while of merit, has not been explored at a management level.

MONITORING

What to Monitor

A major shortcoming in seagrass planting as a management tool has been poor monitoring or the lack of monitoring. Without monitoring, there can be no objective assessment of restoration performance and permit compliance (assuming that the permit had appropriate conditions in the first place).

Monitoring specifications have been proposed in at least two publications (Fonseca et al. 1987c, 1988). These publications point out that no one data type can stand alone in a monitoring program.

Several factors must be considered to lead to

an ecologically valid characterization of seagrass restoration success. The number of planting units that survive should be recorded. This may be expressed as a percentage of the original number, but the actual whole number is critical as well. A <u>random</u> (as opposed to arbitrary) sample of the average number of shoots and area covered (m²) per planting unit should be recorded until coalescence (the point where individual planting units grow together and the planting unit origin of individual shoots cannot be readily observed). The number of surviving planting units may then be multiplied by the average area per planting unit to determine the area covered on the planting site. The data from pre-coalescence surveys may be compared with existing data to assess performance relative to other, local plantings by plotting the average number of shoots per planting unit (not area) over time. The comparison may be statistical or visual (which often suffices to detect grossly different population growth rates).

Shoot addition is recommended over area addition as a measure of transplant <u>performance</u> (contrasted with compliance). For example, in high current areas shoots grow more densely, and measuring shoot addition is a more accurate means of assessing the asexual reproductive vigor of the plantings. After coalescence, the area of bottom covered should be surveyed using randomized grid samples (Fonseca et al. 1985). These data may be collected over time to assess persistence of the planting as well as total seagrass coverage, both of which are the measurement of <u>compliance</u>.

Population growth and coverage data do not exist for all seagrass species in all Ecoregions at this time. Ecoregions 1, 5, and 6 are particularly lacking in these data. If collection of these data could be instituted, then regional offices would quickly develop the capability to objectively and efficiently deal with seagrass mitigation projects.

How To Do It

It is often desirable to secure funding for the planting from those responsible ahead of permit issuance. This is because experience has shown that after a permit is issued and a project completed, it is difficult, short of legal action, to get the planting done. Performance bonds or letters of credit from applicants to contractors have been used with success in this regard. In any event, points of finance, as well as the technical language of restoration technique, site selection and monitoring are critical elements of a 404 permit.

Random samples should be collected on survival, number of shoots, and area covered per

planting unit. If a planting site is sufficiently small, all planting units should be surveyed for presence or absence (survival survey). The existence of a single short shoot on a planting unit indicates survival. If a site is large, then randomly selected rows or subsections (area in m^2) should be sampled. Because each row or subsection is actually the level of replication, at least 10 replicates should be performed at the level at which one wishes to generalize one's findings (e.g., over the whole planting site). At the very least, stabilization of the running mean of survival or shoots and area per planting unit should be obtained as a measure of statistical adequacy.

Presence or absence, and number of short shoots per planting unit are straightforward measures, although they usually require snorkeling or SCUBA diving to assess (a factor that is surprisingly not considered, or equipped for, by many attempting these data collections). The area covered by a planting unit may be measured by recording the average of two perpendicular width measurements (in meters) of the planting unit over the bottom. These numbers are averaged, divided by 2, squared, and multiplied by pi to compute the area of a circle (pi r^2), and in this case, the planting unit. This procedure tends to give a higher value than use of a quadrat, criss-crossed with string on 5 cm centers, that is laid over the planting unit. In this case, the number of 5 X 5 cm grids (or half grids if there are only 1 or 2 shoots in the 5 X 5 cm grid) that have seagrass shoots are totaled and converted to square meters of cover for the planting unit. The quadrat method is more appropriate for seagrasses that propagate in long runners (e.g., shoalgrass), and do not form a clear radial growth pattern (e.g., eelgrass). An individual can be trained to perform these counts in a few hours, and can count individual planting units in 5-10 minutes or less at early stages of a restoration's development.

How Long To Do It

Monitoring of shoot numbers and area covered per planting unit should proceed quarterly for the first year after planting and biannually thereafter for two more years (a total of three years). After planting units begin to coalesce and the planting unit from which shoots originated can no longer be discerned, areal coverage data should be recorded and counts on a planting unit basis suspended.

How To Interpret The Results

The population growth and coverage data may be compared periodically with published values (dependent on species and Ecoregion) as a relative indicator of performance. More important, the computations described above allow a direct comparison on a unit area basis of planted versus lost acreage (average area/planting unit times number of surviving planting units). Success may then be based on whether the appropriate ratio of coverage (e.g., 1:1, or 2:1) has been generated; a quantitative measure commensurate with ecological function. If the restoration project is for mitigation, then compliance may thereby be interpreted as both acreage generated and the unassisted persistence of that acreage over time (the three year period). The persistence issue is also critical. If the planting does not persist, then resource values have experienced a net loss and the project has not been effective.

<u>Mid-course Corrections - What</u> Can Go Awry?

In a seagrass restoration, just about anything can go wrong. Typical problems are, in order of frequency: natural physical disruption (i.e., storms and associated waves and sediment movement), biogenic impacts (smothering by macroalgae, decapod excavations, and grazing, e.g., pinfish), and anthropogenic impacts (overzealous clammers and errant boat operators, i.e., motorboat prop scarring). These impacts are part of the risk in restoring seagrass systems.

A common problem is impact of a project upon adjacent beds. For example, a permit may be issued for laying of an underground pipeline with replanting of seagrass in the backfilled area over the pipe. But, during the operation, maneuvering of barges and other activities, cause erosion and burial of adjacent seagrass habitat not specifically identified in the permit. The permit should contain language identifying such potential impacts and develop contingency plans for the mitigation of adjacent habitat loss.

If losses are detected early enough in the planting season, additional planting units may be added as a mid-course correction. If there are fewer than 90 days left before the first major seasonal decline of local, natural grasses, replanting should be postponed until the next year. If replanting is performed, then the monitoring clock should be reset to zero. Otherwise, a site could experience chronic planting failures without any impetus to change procedures.

Another mid-course correction may be needed upon examination of the population growth and coverage data. If the population growth is within expected limits for the species and Ecoregion, then one may be assured that the observed coverage rate is the best that can be expected for that site. If the coverage rate is lower than expected while the shoot rate is as predicted, then the projected timetable for grow-out should be lengthened appropriately. Although this would not necessarily change the permit conditions or length of commitment of the applicant, it allows an objective evaluation that is fair to all parties. In other words, the restoration is performing as well as can be expected and the anticipated coverage should be reached, albeit at a later date. Low shoot generation and coverage rates, as well as large losses of whole planting units indicate that a restoration is in trouble. Timetables may again be altered, but replanting may be warranted or a new site sought if the rate of shoot addition to planting units was not significantly different from zero after the first year of growth.

Chronic failure of plantings need to be carefully examined. It is important to distinguish between acts of nature and acts of incompetence or non-compliance. For example, if a permit applicant does everything asked of him by resource agencies and still cannot, after three years, come up with the acreage required, is the applicant required to finance planting in perpetuity? There needs to be some measure of agency responsibility in the site selection and approval process that prevents this situation. At what point has the applicant fulfilled the permit requirements? In reality, seagrass restoration has been and will continue to be a risky management option. This point becomes more profound if one considers that a terrestrial crop cannot be guaranteed, despite millennia of collective practice. The agencies involved should proceed with a clear realization that they are taking a calculated risk in their ability to prevent a net loss in habitat. If chronic failure is due to chronic non-compliance with established (in the permit) procedures, then existing, formal methods of ensuring compliance should be instituted.

INFORMATION GAPS AND RESEARCH NEEDS: LIMITATIONS OF KNOWLEDGE

Throughout the text of this chapter, limitations in our knowledge of seagrass systems and their restoration has been implicitly and explicitly stated. The information for management purposes fits closely with the basic research needs identified by investigators relating to basic autecological and synecological functions of seagrass systems. There at least are nine information gaps that require immediate attention for effective management of these systems:

- A definition and evaluation of "functional restoration" of a seagrass bed must be made. Is it just a floristic survey? Will faunal abundance follow? Will ecologically and economically valuable functions be realized, and if so, how long will it take?
- 2) Population growth and coverage rates should be compiled for seagrasses in all regions so that Ecoregion boundaries may be better defined. Parent data sets on transplant performance should be centrally compiled on an Ecoregional basis as a measure of performance. Areas lacking in these data should have experimental plots initiated and monitored. Species lacking these data are Enhalus acoroides, all Halophila species, eelgrass on the west and northeast coasts, all seagrasses in the northern Gulf of Mexico (S. filiforme, T. testudinum, H. wrightii, Ruppia maritima, and all <u>Halophila</u> species), <u>Z. japonica</u>, and all <u>Phyllospadix</u> species.
- 3) The resource role of mixed species plantings should be evaluated.
- 4) The impact of substituting pioneer for climax species in "compressed successional" transplanting (Derrenbacker and Lewis 1982) on faunal composition and abundance should be investigated for resource maintenance.
- 5) The substitution of other species (e.g., mangroves, salt marshes) when suitable sites cannot be found for seagrass planting should be evaluated for their potential cumulative damage to habitat resources.

6) Culture techniques for propagule

development (seed and tissue culture) should be refined, bypassing the need to damage donor beds when salvage is not available.

- 7) Transplant optimization techniques should be explored, especially the use of fertilizers.
- 8) A consistent definition of seagrass habitat boundaries should be developed.
- 9) The development of a consistent national policy on seagrass management should be explored. Special consideration should be given to artificially-propagated seagrass meadows. Site evaluation methodologies, especially for light availability, should be standardized and adopted by all resource agencies. The cumulative impact of small-scale, piecemeal loss of seagrass by deliberate (e.g., dredging) and accidental (prop-scarring) impacts should be considered in local and Ecoregional assessments for the protection and maintenance of this valuable habitat.

ACKNOWLEDGMENTS

I would like to thank the many anonymous reviewers for their insightful and helpful comments. Thanks are given also to Jon Kusler and Mary Kentula for both their guidance and extraordinary effort in seeing this document to Thanks are extended to Jud completion. Kenworthy and Gordon Thayer whose stimulating discussion, debate, and research over the years on the subjects of seagrass ecology and restoration provided much of the impetus and citable works on the subject. Sandy Wyllie-Echeverria researched and wrote the original draft of Project Profile 3. Special thanks are given to Carolyn Currin for providing conclusive, critical evaluation at many points during the writing and final editing of the manuscript.

LITERATURE CITED

- Ashe, D.M. 1982. Fish and wildlife mitigation: description and analysis of estuarine applications. <u>Coastal Zone Manage, J.</u> 10:1-52.
- Backman, T.W.H. 1984. Phenotypic expressions of <u>Zostera marina</u> L. ecotypes in Puget Sound, Washington. Ph.D. Dissertation, Univ. Washington, Seattle.
- Bulthuis, D.A., and W.J. Woelkerling. 1981. Effects of in situ nitrogen and phosphorus enrichment of the sediments on the seagrass <u>Heterozostera tasmanica</u> in Western Port, Victoria, Australia: a decade of observations. <u>Ag. Bot.</u> 19:343-367.
- Churchill, A.C., A.E. Cok, and M.I. Riner. 1978. Stabilization of subtidal sediments by the transplantation of the seagrass <u>Zostera marina</u> L. N.Y. Sea Grant Rep. NYSSGP-RS-78-15.
- Clark, W. 1984. North Carolina's mitigation policy: a new challenge. <u>Natl. Wetlands Newsletter</u> Nov.-Dec.:13-16.
- Continental Shelf Associates, Inc. and Martel Laboratories, Inc. 1985. Florida Big Bend Seagrass Habitat Study Narrative Report. A Final Report by Continental Shelf Associates, Inc. submitted to the Mineral Management Service, Metairie, LA. Contract No. 14-12-0001-30188.

- Cowardin, L.M., V. Carter, F.C. Golet, and E.T. LaRoe. 1979. Classification of Wetland and Deepwater Habitats of the United States. U.S. Fish and Wildlife Service, Washington, D.C.
- den Hartog, C. 1970. The Seagrasses of the World. North-Holland Publishing Co., Amsterdam.
- den Hartog, C. 1971. The dynamic aspect in the ecology of sea-grass communities. <u>Thalassia jugosl</u>. 7:101-112.
- Dennison, W.C. 1987. Effects of light on seagrasses: photosynthesis, growth and depth distribution. <u>Aq.</u> <u>Bot</u>. 27:15-26.
- Dennison, W.C. and R.S. Alberte. 1985. Role of daily light period in the depth distribution of <u>Zostera</u> <u>marina</u> (eelgrass). <u>Mar. Ecol. Prog. Ser</u>. 25:51-61.
- Dennison, W.C. and R.S. Alberte. 1986. Growth and photosynthesis of <u>Zostera marina</u> (eelgrass) transplants along a depth gradient. <u>J. Exp. Mar.</u> <u>Biol. Ecol</u>. 101:257-282.
- Derrenbacker, J.A. and R.R. Lewis. 1982. Seagrass habitat restoration in Lake Surprise, Florida Keys, p. 132-154. In R.H. Stoval (Ed.), Proc. 9th Ann. Conf. on Wetlands Restoration and Creation. Hillsborough Comm. Coll., Tampa, Florida.
- Federal Register. 1980. Guidelines for specification of disposal sites for dredged or fill material. 45(249):85336-85357.
- Fonseca, M.S. 1987. Habitat development applications: use of seagrass transplanting for habitat development on dredged material, p. 145-150. In M.C. Landin and H.K. Smith (Eds.), Beneficial Uses of Dredged Material; Proc. of the 1st Inter-agency Workshop, 7-9 Oct., 1986, Pensacola, FL. USACE Tech. Rep. D-87-1.
- Fonseca, M.S., W.J. Kenworthy, and G.W. Thayer. 1982. A Low Cost Planting Technique for Eelgrass (Zostera marina L.). Coastal Engineering Technical Aid No. 82-6. U.S. Army Engineer Coastal Engineering Research Center, Ft. Belvoir, Virginia.
- Fonseca, M.S., J.C. Zieman, G.W. Thayer, and J.S. Fisher. 1983. The role of current velocity in structuring seagrass meadows. <u>Estuarine Coastal</u> <u>Shelf Sci.</u> 17:367-380.
- Fonseca, M.S., W.J. Kenworthy, K.M. Cheap, C.A. Currin, and G.W. Thayer. 1984. A Low Cost Transplanting Technique for Shoalgrass (<u>Halodule wrightii</u>) and Manatee Grass (<u>Svringodium filiforme</u>). Instruction Report EL-84-1. U.S. Army Engineer Waterways Experiment Station, Vicksburg, Mississippi.
- Fonseca, M.S., W.J. Kenworthy, G.W. Thayer, D.Y. Heller, and K.M. Cheap. 1985. Transplanting of the Seagrasses <u>Zostera marina</u> and <u>Halodule wrightii</u> for Sediment Stabilization and Habitat Development on the East Coast of the United States. Technical Report EL-85-9. U.S. Army Engineer Waterways Experiment Station, Vicksburg, Mississippi.
- Fonseca, M.S., and J.S. Fisher. 1986. A comparison of canopy friction and sediment movement between four species of seagrass with reference to their

ecology and distribution. <u>Mar. Ecol. Prog. Ser</u>. 29:15-22.

- Fonseca, M.S., W.J. Kenworthy, and G.W. Thayer. 1987a. Transplanting of the Seagrasses <u>Halodule</u> wrightii, <u>Syringodium</u> filiforme, and <u>Thalassia</u> <u>testudinum</u> for Habitat Development in the Southeast Region of the United States. Technical Report EL-87-8. U.S. Army Engineer Waterways Experiment Station, Vicksburg, Mississippi.
- Fonseca, M.S., W.J. Kenworthy, K.A. Rittmaster, and G.W. Thayer. 1987b. The Use of Fertilizer to Enhance Transplants of the Seagrasses <u>Zostera</u> <u>marina</u> and <u>Halodule wrightii</u>. Technical Report EL-87-12. U.S. Army Engineer Waterways Experiment Station, Vicksburg, Mississippi.
- Fonseca, M.S., G.W. Thayer, and W.J. Kenworthy. 1987c. The use of ecological data in the implementation and management of seagrass restorations, p. 175-187. In M.D. Durako, R.C. Phillips, and R.R. Lewis (Eds.), Proc. Symp. on Subtropical-Tropical Seagrasses of the Southeastern United States. Fl. Mar. Publ. Ser. No. 42.
- Fonseca, M.S., W.J. Kenworthy, and G.W. Thayer. 1988.
 Restoration and management of seagrass systems: a review, p. 353-368. In D.D. Hook, W.H. McKee, Jr., H.K. Smith, J. Gregory, V.G. Burrell, Jr., M.R. DeVoe, R.E. Sojka, S. Gilbert, R. Banks, L.H. Stolzy, C. Brooks, T.D. Matthews, and T.H. Shear (Eds.), The Ecology and Management of Wetlands. Vol. 2: Management, Use and Value of Wetlands. Timber Press, Portland, Oregon.
- Fredette, T.J., M.S. Fonseca, W.J. Kenworthy, and G.W. Thayer. 1985. Seagrass Transplanting: 10 Years of Army Corps of Engineers Research, p. 121-134. In F.J. Webb (Ed.), Proc. of the 12th Ann. Conf. on Wetlands Restoration and Creation. Hillsborough Comm. Coll., Tampa, Florida.
- Heck, K.L. 1979. Some determinants of the composition and abundance of motile macroinvertebrate species in tropical and temperate turtlegrass (<u>Thalassia</u> <u>testudinum</u>) meadows. J. Biogeography 6:183-200.
- Homziak, J., M.S. Fonseca, and W.J. Kenworthy. 1982. Macrobenthic community structure in a transplanted eelgrass (<u>Zostera marina</u>) meadow. <u>Mar. Ecol.</u> <u>Prog. Ser</u>. 9:211-221.
- Kenworthy, W.J., M.S. Fonseca, J. Homziak, and G.W. Thayer. 1980. Development of a transplanted seagrass (<u>Zostera marina</u>) meadow in Back Sound, Carteret County, North Carolina, p. 175-193. In D.P. Cole (Ed.), Proc. of the 7th Ann. Conf. on the Restoration and Creation of Wetlands. Hillsborough Comm. Coll., Tampa, Florida.
- Kenworthy, W.J., G.W. Thayer, and M.S. Fonseca. 1988. The utilization of seagrass meadows by fishery organisms, p. 548-560. In D. D. Hook, W.H. McKee, Jr., H.K. Smith, J. Gregory, V.G. Burrell, Jr., M.R. DeVoe, R.E. Sojka, S. Gilbert, R. Banks, L.H. Stolzy, C. Brooks, T.D. Matthews, and T.H. Shear (Eds.), The Ecology and Management of Wetlands. Vol. 1: Ecology of Wetlands. Timber Press, Portland, Oregon.

- Lewis, R.R. 1987. The restoration and creation of seagrass meadows in the southeast United States, p. 153-173. In M.J. Durako, R.C. Phillips, and R.R. Lewis (Eds.), Proc. Symp. on Subtropical-Tropical Seagrasses of the Southeastern United States. Fl. Mar. Res. Publ. Ser. No. 42.
- Lewis, R.R., M.D. Durako, M.J. Moffler, and R.C. Phillips. 1985. Seagrass meadows of Tampa Bay: a review, p. 210-246. In S.F. Treat, J.L. Simon, R.R. Lewis, and R.L. Whitman (Eds.), Proc. Tampa Bay Area Scientific Information Symp. (May 1982). Burgess Publ. Co., Minneapolis, Minnesota.
- Mangrove Systems, Inc. 1985. Combined Final Report, Florida Keys Restoration Project. Florida Department of Environmental Regulation, Tallahassee, Florida.
- McIvor, C.C. 1987. Marsh fish community structure: roles of geomorphology and salinity. Ph.D. Dissertation. Univ. Virginia, Charlottesville, Virginia.
- McLaughlin, P.A., S.A. Treat, A. Thorhaug, and R. Lemaitre. 1983. A restored seagrass (<u>Thalassia</u>) bed and its animal community. <u>Environ. Cons.</u> 10:247-254.
- Orth, R.J. and K.A. Moore. 1981. Submerged aquatic vegetation of the Chesapeake Bay: past, present, and future. Trans. N. Am. Wildl. Nat. Resour. Conf. 46:271-283.
- Orth, R.J. and K.A. Moore. 1982a. The biology and propagation of <u>Zostera marina</u>, eelgrass, in the Chesapeake Bay, Virginia. Va. Inst. Mar. Sci. Spec. Rep. Appl. Mar. Sci. Ocean Eng. 265.
- Orth, R.J. and K.A. Moore. 1982b. The effect of fertilizers on transplanted eelgrass <u>Zostera marina</u> in the Chesapeake Bay, p. 104-131. In F.J. Webb (Ed.), Proc. of the 9th Ann. Conf. on Wetlands Restoration and Creation. Hillsborough Community College, Tampa, Florida.
- Phillips, R.C. 1984. The Ecology of Eelgrass Meadows in the Pacific Northwest: A Community Profile. U.S. Fish Wildl. Serv. FWS/OBS-84/24.
- Pulich, W. 1985. Seasonal growth dynamics of <u>Ruppia</u> <u>maritima</u> Aschers in southern Texas and evaluation of sediment fertility types. <u>Aq. Bot.</u> 23:53-66.
- Riner, M.I. 1976. A study on methods, techniques and growth characteristics for transplanted portions of eelgrass (Zostera marina). M.S. Thesis, Adelphi Univ., Garden City, New York.
- Rozas, L.P. 1987. Submerged plant beds and tidal freshwater marshes: nekton community structure and interactions. Ph.D. Dissertation, Univ. Virginia, Charlottesville, Virginia.
- Roberts, M.H., R.J. Orth, and K.A. Moore. 1984. Growth of <u>Zostera marina</u> seedlings under laboratory conditions of nutrient enrichment. <u>Aq. Bot.</u> 20:321-328.

- Short, F.T. 1983a. The response of interstitial ammonium in eelgrass (Zostera marina L.) beds to environmental perturbations. J. Exp. Mar. Biol. Ecol. 68:195-208.
- Short, F.T. 1983b. The seagrass, <u>Zostera marina</u>: plant morphology and bed structure in relation to sediment ammonium in Izembek Lagoon, Alaska. <u>Aq. Bot.</u> 16:149-161.
- Short, F.T. and C.P. McRoy. 1984. Nitrogen uptake by leaves and roots of the seagrass <u>Zostera marina</u> L. <u>Bot. Mar.</u> 27:547-555.
- Thayer, G.W., W.J. Kenworthy, and M.S. Fonseca. 1984. The Ecology of Seagrass Meadows of the Atlantic Coast: A Community Profile. U.S. Fish. Wildl. Serv. FWS/OBS-84/02.
- Thayer, G.W., M.S. Fonseca, and W.J. Kenworthy. 1985. Restoration of seagrass meadows for enhancement of near shore productivity, p. 259-278. In N.L. Choa and W. Kirby-Smith (Eds.), Int'l Symp. on the Util. of the Coast. Zone. Planning, Pollution, and Productivity, Rio Grande, Brazil, 1982.
- Thayer, G.W., M.S. Fonseca, and W.J. Kenworthy. 1986. Wetland mitigation and restoration in the southeast United States and two lessons from seagrass mitigation, p. 95-118. In Estuarine Management Practices. Proc. 2nd Nat'l Est. Res. Symp., Baton Rouge, Louisiana, 1985.
- Thorhaug, A. 1974. Transplantation of the seagrass Thalassia testudinum Konig. Acuaculture 4:177-183.
- Tomlinson, P.B. 1974. Vegetative morphology and meristem dependence - the foundation of productivity in seagrasses. <u>Aquaculture</u> 4:107-130.
- Williams. S.L. 1987. Competition between the seagrasses <u>Thalassia testudinum</u> and <u>Syringodium</u> <u>filiforme</u> in a Caribbean lagoon. <u>Mar. Ecol. Prog.</u> <u>Ser.</u> 35:91-98.
- Wood, E.J.F., W.E. Odum, and J.C. Zieman. 1969. Influence of sea grasses on the productivity of coastal lagoons, p. 495-502. In A. Ayala Castanares and F.B. Phleger, (Eds.), Coastal Lagoons. Universidad Nacional Autonoma de Mexico, Ciudad Universitaria, Mexico, D.F.
- Zieman, J.C. 1976. The ecological effects of physical damage from motorboats on turtle grass beds in southern Florida. <u>Aq. Bot.</u> 2:127-139.
- Zieman, J.C. 1982. The Ecology of the Seagrasses of South Florida: A Community Profile. U.S. Fish. Wildl. Serv. FWS/OBS-82/25.
- Zieman, J.C. and R.G. Wetzel. 1980. Productivity in seagrasses: methods and rates, p. 87-116. In R.C. Phillips and C.P. McRoy (Eds.), Handbook of Seagrass Biology, An Ecosystem Perspective. Garland STPM Press, New York.

APPENDIX I: RECOMMENDED READING

The following community profiles on seagrass published by U.S. Fish and Wildlife Service:

- Phillips, R.C. 1984. The Ecology of Eelgrass Meadows in the Pacific Northwest: A Community Profile. U.S. Fish Wildl. Serv. FWS/OBS-84/24.
- Thayer, G.W., W.J. Kenworthy, and M.S. Fonseca. 1984. The Ecology of Eelgrass Meadows of the Atlantic Coast: A Community Profile. U.S. Fish Wildl. Serv. FWS\OBS-84\02. Reprinted 1985.

Zieman, J.C. 1982. The Ecology of the Seagrasses of South Florida: A Community Profile. U.S. Fish Wildl. Serv. FWS/OBS-82/25.

Specific readings on seagrass restoration and management:

Churchill, Cok, and Riner (1978).

Fonseca et al. (1982; 1984; 1985; 1987c; 1988).

Lewis, R.R. (1987).

Project profiles 1 and 2 are quoted in their entirety with minor editing from Thayer et al. (1986) with permission of the authors.

EAST COAST

In Thayer et al. (1986) p. 108; example 1.

In December 1983, the North Carolina Coastal Resources Commission (CRC) adopted a mitigation policy, which applies, in part, to seagrasses. This policy requires that adverse impacts to coastal lands and waters be mitigated or reduced through proper planning, careful site selection, compliance with local standards for development, and creation or restoration of coastal resources. Shortly after promulgation of this policy, a project was submitted to the North Carolina Office of Coastal Management (OCM) that requested the removal of salt marsh and seagrass for construction of a marina. This project eventually was granted mitigation status by CRC, meaning that there was sufficient public benefit and water dependency to consider mitigation alternatives to compensate for the wetland loss.

By April 1984, the authors had been asked to participate as representatives of the National Marine Fisheries Service in a review of the seagrass mitigation plan and to make recommendations not only on the plan but also on subsequent seagrass mitigation efforts. As part of this process, numerous meetings were held with state and federal agencies to apprise them of available data on seagrass restoration technology. These data were derived from a cooperative research program on the restoration of seagrasses between the National Marine Fisheries Service (Beaufort Laboratory) and the U.S. Army Corps of Engineers (Waterways Experiment Station, Environmental Laboratory).

At this point it became clear that though a policy had been adopted by CRC, no technical guidelines had been developed to implement it. In essence, CRC had stated that the concept of mitigation was acceptable, but no direction on specific and acceptable actions had been provided. The policy lacked specific directions concerning site selection criteria, acceptable resource trade-offs, performance and compliance standards, accepted methodology for monitoring, and reporting on the above. The lack of any such guidance on mitigation severely compromised the ability of state and federal agencies to enforce the Coastal Area Management Act, the Fisheries Conservation and Management Act, and the National Environmental Policy Act. This first mitigation proposal received by OCM had no guidelines by which to control the project. The agencies and the applicant were then forced to develop mitigation guidelines and a mitigation plan for the marina project at the same time.

The first problem encountered centered on the inadequacy of a resource inventory of the impact site. A cursory inspection by the applicant misidentified the seagrass species present (<u>Halodule wrightii</u> actually was present, but <u>Zostera marina</u> was reported). The spatial and temporal separation of these species in North Carolina strongly supports the argument that the meadows are not ecological equivalents. The restoration process for <u>H. wrightii</u> is also different than that for <u>Z. marina</u>. This point of ecological equivalency was contested by the applicant and, in one sense, rightfully so. Data simply do not exist on ecological equivalency among species of seagrasses.

The resource agencies, however, had to make a decision based on the best available information and ecological principles. The fact that two seagrasses are separate species--with each one having distinct environmental requirements for growth (different seasons), different life histories, and different depth ranges and morphologies -- supported the contention that unique ecological functions may be supported by each species in the estuarine system. The decision on the part of the agencies' to promulgate this more conservative view was a statement that we must make ecological decisions based on ecological data, and, lacking those data, any action that may compromise the integrity of habitat function must be denied. Such an approach is totally consistent with the North Carolina mitigation policy that emphasizes ecosystem protection and enhancement (Clark 1984) and is emphasized by other work (Ashe 1982).

Another aspect of the ecosystem function concept arose when off-site mitigation was proposed for this project. The initial proposal called for on-site mitigation using an adjacent area at that time devoid of seagrass. This site was rejected by the resource agencies after a time series of aerial photographs demonstrated a perpetual lack of seagrass cover. The applicant had claimed that the site was barren as a result of previous dredging of a channel, which was consistent with agency requirements for selecting a disturbed site for restoration. Because aerial photographs revealed that cover was absent prior to the channel dredging, it was concluded that the site was naturally and chronically without seagrass cover and any planting would run a high risk of failure. At best, the plantings at the proposed site would be a temporary pulse in system productivity since they would likely fail, providing inadequate compensation for the impact site meadows that had persisted through many years.

Once species, acceptable sites, and transplanting procedures were verified and approved, it was quickly realized that there were no provisions for monitoring the site to ascertain performance and compliance with mitigation standards. In fact, there were no standards. Fortunately, there was research on seagrass restoration in the area so that guidelines could be developed based on testable data.

GULF OF MEXICO

In Thayer et al. 1986. p. 110. example 2.

Examples of the use of research data on seagrass restoration to mitigate construction-related damage exist. One is the restoration of seagrass meadows (65.8 acres) that were damaged or destroyed during the construction of replacement bridges through the Florida Keys (Mangrove Systems, Inc., 1985). Regulatory agencies were provided with a thorough discussion of the value of the affected seagrass meadows. As a consequence, steps were taken to accurately determine the extent of damage and the technology available to restore these areas.

The project followed the four interrelated aspects that have been shown to be critical to the success of a mitigation effort: (1) site resource inventory; (2) transplanting technology, (3) site selection; and (4) monitoring and performance evaluation.

The site and resource inventory, which employed ground-truth methods to verify aerial photography, allowed the categorization of impact areas and non-restorable areas altered so as to no longer support seagrass. This categorization of restorable and non-restorable habitat was made based on environmental criteria important to the growth and development of the seagrasses used, particularly the criteria of sufficient sediment depth. Mitigation plans based on environmental requirements of the target species such as this one are rare and should be encouraged. Two areas of 30.5 and 35.3 acres were determined to be unrestorable and restorable, respectively. The inventory also identified additional disturbed areas as planting sites that were unrelated to bridge construction but were available for seagrass mitigation. The availability of these sites (17.0 acres) may have gone unnoticed had the inventory effort not been made. As a consequence, the restoration ratio reached 0.8:1 as opposed to the 0.54:1 that would have occurred had these areas not been identified.

Transplanting technology and site selection were related to the site inventory. Observations made during the inventory suggested the need for suitable anchoring devices for appropriate species. Available technology was employed to meet these criteria (Fonseca et al. 1982, Derrenbacker and Lewis 1982). Selection of sites started with all available on-site (affected by construction) plantable areas. After these areas were eliminated as choices, other disturbed areas in the immediate vicinity were considered.

In this mitigation, site selection was made much easier since even the unrelated impact sites had either previously supported seagrass, or were contiguous with existing meadows. More important, each site had a definable source of impact that had since been alleviated.

An important aspect was the establishment of a comprehensive monitoring of the seagrass growth in both planted and control (unplanted) areas. Data were collected not only on survival of transplant units, but also on the rate of coverage. The use of a coverage criteria rather than other non-repeatable methods (e.g., leaf length) allowed verification of performance over time that was mutually beneficial to the contractor as well as to the agency determining compliance. The contractor was able to accurately estimate performance and, thus, efficiently plan for replanting or selecting alternative sites where needed. The monitoring agency was able to have a quantifiable (and more importantly, verifiable) means of determining compliance. By the end of August 1984, 47.54 acres of seagrass had been planted with almost 73 percent at acceptable coverage levels. This overall success and coverage is, in large measure, the result of proper site evaluation and application of techniques appropriate both for the sites

and the plants used.

Finally the cohesive nature of these four actions (site survey, site selection, appropriate technology, and monitoring program) has provided an information set that has proved repeatable in other areas. The ability to apply this information elsewhere in other unrelated projects has enhanced the original value of the project significantly by adding to guidelines for planting on a wider geographical basis.

WEST COAST

In 1986, Wright-Schuchart Harbor Company submitted a proposal to the City of Eureka to construct an oil platform module assembly yard on the western shoreline of Humboldt Bay. Humboldt Bay and the City of Eureka are located on the Pacific coast of northwest California. Accordingly, the City of Eureka issued a coastal development permit for the upland portion of the project which fell within their jurisdiction. Final approval of the project, however, rested with the California Coastal Commission whose jurisdiction applied to the portion of the project located in the waters of Humboldt Bay. The California Coastal Initiative Act of 1972 led to the creation of the California Coastal Commission in 1976. The responsibilities of the Commission include managing the resources of the coastal zone and ensuring coastal access.

In the review of Wright-Schuchart's application and the City of Eureka's coastal development permit, the Commission staff noted that the construction and dredging associated with the project would result in a net loss of 0.43 acres of eelgrass (Zostera marina) habitat. The staff identified this habitat as a valuable coastal resource, and therefore, project approval was granted with the condition that the applicant submit a plan to mitigate the loss prior to project construction. Final review and approval of this plan would be conducted by the California Department of Fish and Game.

In accordance with the condition of the permit, the applicants sought the services of an environmental consulting firm and requested that the firm develop a transplant plan. What follows is the Coastal Commission's response to the Eelgrass Transplanting Plan that was prepared.

"In consultation with the California Department of Fish and Game, the applicant has submitted an Eelgrass Transplanting Plan prepared by a local firm, April 1986. This preliminary plan proposed to transplant the eelgrass from the project site to three recipient sites nearby. The total acreage for these three sites is 0.93 acres. This represents a mitigation replacement of 2.17 to 1. All three sites are located on the edges of sub-tidal channels on either side of Woodley Island in currently unvegetated areas. All sites also have adjacent eelgrass beds. While it is not known why the recipient sites do not have eelgrass, past studies have shown that eelgrass can be successfully transplanted. The plan. contains a transplanting and monitoring program, however specifics are still being developed. Department of Fish and Game staff have reviewed this plan and believe that it has a reasonable chance of success. Given a final plan which details the transplanting program,

including timing, monitoring and performance standards, that is reviewed and approved by the California Department of Fish and Game, the project is consistent with Section 30233(a) of the Coastal Act and with the City's LCP (Local Costal Program) policies. The project is the least environmentally damaging alternative which has been mitigated, as conditioned, to the maximum extent feasible."

Before moving to a critical analysis of the Commission's report, some background statements are in order. First, Section 30233(a) of the Coastal Act states in part that:

"(a) The diking, filling, or dredging of open coastal waters, wetlands, estuaries, and lakes shall be permitted in accordance with other applicable provisions of this division, where there is no feasible less environmentally damaging alternative, and where feasible mitigation measures have been provided to minimize adverse environmental effects, and shall be limited to the following:

(1) New or expanded port, energy, and coastal-dependent industrial facilities, including commercial fishing facilities."

Second, a Local Coastal Program (LCP) is developed by the local decision making body (City, County, etc.) and is approved by the Coastal Commission. The area of jurisdiction covered by an LCP is restricted to the upland area surrounding the coastal waters, and estuaries in question. The Commission, however, has jurisdiction over the area below the mean high tide line. Third, the Commission is required to use the expertise of The California Department of Fish and Game to evaluate projects regarding resources where mitigation is required. This is mandated by the Coastal Act.

At first glance, the mitigation required by the Coastal Commission appeared adequate. For example, the replacement ratio of 2.17 to 1 indicates that there could possibly be a net habitat gain. Also, the fact that "currently unvegetated areas" would be planted, suggests that valuable habitat might be created in areaswhere none had existed. This also suggests that soft bottom habitat is not valuable. Finally, the requirement that California Fish and Game both review and approve the project also seemed adequate. On close examination, however, there were some significant problems. These problems include site selection, monitoring and performance standards, and "up front mitigation". The mitigation is described as "up front" because the transplant took place before the construction began.

The site selection process bears further review. The Commission states that the sites suggested by the applicant in "consultation with The California Department of Fish and Game" are "in currently unvegetated areas". The Commission did not consider this site selection as a conflict with other habitat types. They further state that "While it is not known why the recipient sites do not have eelgrass, past studies have shown that eelgrass can be successfully transplanted". No other criteria regarding site selection is mentioned. Therefore, the only criteria for site selection was the absence of vegetation.

Although it was not entirely clear how the criteria for site selection was developed, the six-month report, following the transplant, states:

> "While looking for suitable planting sites in Humboldt Bay, it was noted that there were very few areas available. Areas which would support eelgrass growth already had growth on them. After discussions withthe Department of Fish and Game it was decided to plant in areas between or just above existing eelgrass beds or in areas where vegetation was sparse."

Ironically, the consulting firm explains the contradiction not stated by the Coastal Commission. Namely that "Areas which would support eelgrass already had growth on them". Even after noting this fact, however, the transplant was conducted under the Coastal Commission's criteria of site selection.

It is also important to note that The Coastal Commission does not give a reference for the statement that "past studies have shown that eelgrass can be successfully transplanted". Although several seagrass meadows in the southeastern region of the United States have been transplanted with relative success (Fonseca et al. 1985), the success rate of similar transplants in Northern California has been relatively low (author's personal observation).

The discussion involving monitoring and performance standards for the project indicated that no monitoring or performance standard guidelines are presented by the Commission. It would appear that the environmental consulting firm in consultation with the Department of Fish and Game had been given the responsibility of designing as well as implementing the monitoring program. Although it made sense for the consultants to design the monitoring program, it was inappropriate for them to establish the performance standards. This becomes apparent upon examination of the company's recommendations.

"Typically, (the consulting firm) uses a survival rate of 80% for terrestrial revegetation and land restoration project (sic). Due to the seasonal variation in density and the extreme variation in survival rates for past projects, any set percentage of survival would be suspect. Based on past projects, the best estimate of a realistic survival rate over the two year monitoring period would be 50%.

Density is also typically used as a measure of success in terrestrial vegetation restoration projects. Densities vary markedly in the eelgrass beds of Humboldt Bay, however, making comparison difficult. To be consistent with the above standard of a 50% survival rate over two years, we recommend a density standard of 50% that of the control (donor) sites."

Since there are no references given, we cannot report on the past projects. More important, however, there are no methods given describing how the data regarding relative density of Humboldt Bay eelgrass beds was obtained. The Coastal Commission had not done adequate research to determine the usefulness of the performance standards promulgated by the consulting company. It should also be mentioned that a 50% survival rate drops the 2.17 to 1 mitigation ratio to 1.09 to 1.

Regarding the monitoring of the transplant the consulting company presented the following:

"Post-project monitoring will begin immediately upon completion of the transplant and continue for at least two years. For the first six months, monitoring of physical parameters will be done twice a month. For the remainder of the program, monitoring will be done on a monthly basis. Monitoring of shoot growth will be done seasonally (except during winter when growth is at a minimum). Additionally, monitoring will be conducted after the first major storm event following the transplant.

Three sites will be used as controls. One small site will be near to the harvest site. This site will be a control for the transplanting method. The parameters (author's note: it is presumed they are referring to environmental parameters) at this site should be essentially the same as the harvest site due to the proximity of the two. The variable at this control site is the fact that the material has been transplanted. Consequently, plant losses or die-backs at this site will indicate that the transplanting methods were flawed.

The other control sites are within the existing eelgrass beds on the south side of Indian Island. These sites are near to or adjacent to the transplant sites. The progress of the transplanted material will be measured against the established beds."

It was unclear how this monitoring program would yield data of sufficient quality to evaluate the transplant. No systematic plan or sampling technique was presented. Some general notions about "control sites" are mentioned but it is not clear how these "control sites" in the statistically defined nature of the term were to be selected or evaluated. Although it is claimed that "monitoring of shoot growth" will be undertaken, the methodology for this data collection is not explained and "growth" is not defined (this may be taken to mean productivity as to shoot addition rate). There is no reference to parameters such as cover, survival, or addition of new shoots per planting unit. Although the consulting firm intended to conduct an extensive monitoring program, this was not clear from their description of that program. Apparently this issue was never raised by the Coastal Commission. Also, loss of plants was to be attributed to planting methods without consideration of unsuitability of the environment.

Perhaps the most ironic consequence of the Humboldt Bay Eelgrass Transplant Plan was that the project proposed by the City of Eureka and Wright-Schuchart Harbor Co. was never constructed. The eelgrass transplant did, however, take place and to the consulting firm's credit, monitoring is taking place.

In summary, habitat that the Coastal Commission identified as being a valuable coastal resource may be lost. The entire project represents inadequate planning and lack of agency guidance from the beginning. In retrospect, agencies mandated to manage and preserve the natural resources should have taken a more assertive role in this emerging area of wetland mitigation. Most alarming was the complete failure of "up-front mitigation", a practice widely believed to be a panacea (the author included) for seagrass mitigation practices.

CREATION AND RESTORATION OF FORESTED WETLAND VEGETATION IN THE SOUTHEASTERN UNITED STATES

Andre F. Clewell A. F. Clewell, Inc.

Russ Lea, Director North Carolina State Hardwood Research Cooperative School of Natural Resources North Carolina State University

ABSTRACT. This chapter describes forested wetland creation and restoration project experience and establishment methods in the region from Virginia to Arkansas south to Florida and Louisiana. In contrast to marshes, forest replacement is more complex and requires a much longer development period. A wide variety of forest establishment techniques have been employed, some with initial success but none of them proven. Most projects began during the 1980's and are too new for critical evaluation. Most of these projects pertain to bottomland hardwood and cypress replacement. The two most significant trends in project activity have been the direct seeding of oaks on abandoned croplands and the replacement of all trees and sometimes the undergrowth at reclaimed surface mines. Although some young projects appear promising in terms of species composition and structure, it is still too early to assess functional equivalency.

Project success depends largely on judicious planning and careful execution. The most critical factor for all projects is to achieve adequate hydrological conditions. Other important factors may include substrate stability, availability of adequate soil rooting volume and fertility, and the control of herbivores and competitive weeds. A checklist of these and other important issues is appended for the benefit of personnel who prepare project plans and review permit applications.

Success criteria for evaluating extant projects throughout the southeast are either inadequately conceived or usually lacking. Emphasis needs to be placed upon the presence of preferred species (i.e., indigenous trees and undergrowth characteristic of mature stands of the community being replaced) and on the attainment of a threshold density of trees that are at least 2 meters tall. Once such a stand of trees is attained, survival is virtually assured and little else could be done that would further expedite project success. At that point, release from regulatory liability should be seriously considered.

Several critical information gaps were identified:

- 1. The sylvicultural literature does not cover all aspects of wetland tree establishment. Further investigation is warranted.
- 2. The conditions conducive to effective natural regeneration need to be elucidated.
- 3. Techniques for undergrowth establishment should be developed. Although the undergrowth accounts for more than 90 percent of forest species composition, its intentional introduction has scarcely been attempted.
- 4. Baseline ecological and floristic studies need expansion for certain plant communities and regions, otherwise project planning will be inadequate.
- 5. Research is needed to determine if successful forest replacement in terms of structure and species composition will provide the functional services of the original ecosystem that is being replaced.
- 6. Most extant projects are not being monitored. The time is ripe for a coordinated southeastern regional monitoring effort.

INTRODUCTION - MAGNITUDE OF BOTTOMLAND FOREST LOSS

Eighty-one percent of the terrain that originally supported bottomland forests in the United States has been converted to other land uses. The southeastern United States sustained about 92 percent of all forested wetland losses during a period from the mid-1950's to the mid-1970's, mostly from clearing and drainage for agriculture (Haynes and Moore 1988). The economic and ecological profundity of these losses has been tardily recognized. Many functional services ceased with bottomland forest removal, including timber production, flood abatement, food chain support (particularly detrital export to estuaries), improvement of water quality through nutrient and pollutant filtering and organic matter transformations, sediment retention, wildlife and endangered species habitat, and others. Appreciable attempts at recovering bottomland forests has begun only within the present decade.

MARSH VS. FOREST REPLACEMENT

Most national and regional efforts to recover wetlands have been directed at marsh ecosystems and involve the creation or restoration of replacement marshes. Bottomland forest replacement strongly contrasts with marsh replacement in scope and approach. Marsh replacement is accomplished within a few years at most, sometimes resulting in functional equivalency and a close approximation of original marsh vegetation. Techniques for marsh replacement are relatively well known and widely accepted.

In contrast, bottomland forest replacement requires decades, and techniques being used are not yet developed with repeatable precision. Functional equivalency has yet to be addressed for bottomland forest projects. Efforts thus far have been directed at the complex task of vegetational establishment. Our presentation, therefore, focuses on vegetational composition and structure, rather than ecosystem functions or services rendered by the replacement plantings. Until such time as functional aspects have been carefully assessed, we make the working assumption that ecosystem function is intimately related to the vegetation, that is, composition and structure. We feel that this approach is reasonable ecologically and pragmatic in terms of fostering the mitigation projects needed to offset the loss of bottomland forest regionally.

Forest replacement is not nearly as dramatic as marsh replacement. For at least several years, young trees co-occupy the terrain with brush and weedy herbs, causing new project sites to appear disheveled. Plants that will persist and eventually contribute to a replacement forest are initially small in stature and present only a fraction of the phytomass of a mature bottomland forest. It is nearly impossible to document success in these immature stands in a way that appeases skeptics. Prolonged establishment periods and largely unproven methodologies for bottomland forest replacement have generated caution from both the regulatory community and agencies supporting forest projects. Environmental permitting is generally more complex than for marsh restoration, because project goals are less easily defined and require more time for attainment.

FOREST REPLACEMENT OVERVIEW

In the southeastern United States, there have been two concentrations of effort in bottomland forest replacement. The first has been the reforestation of bottomlands that were cleared for agriculture and later abandoned, especially in the Mississippi Delta. The focus there has been to establish a forest canopy of selected tree species, particularly of oaks and other heavy-seeded trees with limited dispersal. Trees of other species and all undergrowth plants are ignored or are expected to become established by natural regeneration. The overriding concern is to produce a tree canopy over large tracts of land. The second kind of bottomland forest replacement has been associated with surface mining, primarily for phosphate in central Florida. There, the projects are intensive and restricted to small tracts on reclaimed lands. Plantings attempt not only to replace the full spectrum of tree species but also undergrowth components, with considerable attention given to establishing the appropriate hydrology and hastening soil development.

APPROACHES TO FOREST RECOVERY

The two main approaches to bottomland forest recovery are restoration and creation. Most tree planting projects on abandoned farmlands of the Mississippi Delta are examples of "restoration". In these projects, soils and hydrology are largely intact, and the principal task is to reconstitute the former vegetation. Most surface mining projects and upland conversion to wetlands represent bottomland forest "creation", whereby the entire habitat must be engineered, including abiotic components and vegetation. Creation projects are often more complex than restoration projects. Nonetheless, there are no fundamental differences between such projects in terms of planning, revegetation techniques, and monitoring. Differences between

- 5. Bay Swamps. Broadleafed, coriaceous, evergreen trees such as sweetbay, swamp bay, or loblolly bay, and sometimes conifers (especially slash pine) occupying peaty, acid headwater swamps of streams ("bayheads"), colluvial swamps along tannic blackwater streams, seepages in some ravines, those back swamps of larger floodplains that are ordinarily unaffected by river overflow, and isolated depressions within uplands. Bay swamps often encircle cypress heads, where soils are less flooded. In peninsular Florida, red maples, swamp tupelos, and other deciduous hardwoods are often intermixed with the evergreen bays. Bay swamps are abundant in, and essentially limited to the Coastal Plain.
- 6. Peat Swamps. Titi, gallberry and other hollies, fetterbush and other ericads, and often conifers (especially pond pine), regionally called "pocosins", "Carolina bays", or "titi swamps", which occupy the often expansive areas of deep peat accumulation and the banks of small, blackwater streams. Generally consisting of shrubs and small trees on slightly elevated terrain surrounding bay swamps, these shrub bogs suffer fires that spread into them during particularly dry years from surrounding pine flatwoods or herb bogs. Recovery is primarily by coppice-sprouting without an intervening seral stage. Abundant in, and essentially limited to the Coastal Plain.
- 7. White Cedar Swamps. White cedar, growing in monotypic stands in deep, peaty, acid, more-or-less isolated, headwater swamps near the coast in Virginia and North Carolina and growing as conspicuous and often dominant trees within bay swamps and cypress strands in panhandle Florida. A few, isolated white cedar forests also occur in northern peninsular Florida and along the toe of slopes in the fall line sandhill region of North Carolina, South Carolina, and Georgia.
- 8. Wet Flats. Swamp tupelo, pondcypress, slash pine, and red maple, singly or in combination, growing on sandy to clayey surface soils, underlain by a plastic horizon that severely restricts filtration. This type occupies isolated wet depressions between streams in the coastal plain from South Carolina to Florida and westward to Louisiana and Arkansas and shares many plant species with bay swamps and cypress heads.

KEY FUNCTIONS PERFORMED

Southeastern forested wetlands provide a variety of functions, depending upon the type of wetland. Some of the more important functions are listed alphabetically below:

- 1. Aesthetics, in terms of sensory experience.
- 2. Air quality improvement by forest trees filtering particulates from adjacent urban, agricultural, and industrial areas.
- 3. Crawfish, finfish, and shellfish production.
- 4. Detrital transformations and export of tree leaves and other particulate organic matter, which forms the basis of fresh water and estuarine food chains that support shell and fin fisheries.
- 5. Flood abatement and concomitant flood control, by resistance of stream flow offered by trees and by the retention of stormwater runoff in isolated systems.
- 6. Honey production.
- 7. Maintenance of ecosystem functions in terms of biotic diversity, food chain support, stream flow mediation, and water quality transformation, and filtering.
- 8. Noise abatement by forest trees in urban areas.
- 9. Recreational opportunities.
- 10. Sediment retention.
- 11. Sinks for pollutants and excess nutrients.
- 12. Timber production, particularly bottomland hardwoods and cypress.
- 13. Water storage on floodplains, which contributes to stream flow in dry seasons.
- 14. Water storage in isolated systems, which contributes to the groundwater and thus to soil moisture of surrounding uplands in dry seasons.
- 15. Wildlife habitat, including for some endangered species and rookeries for wading birds.

restoration and creation projects generally reflect the physical site attributes more than the basic approaches to establishing the vegetation.

Enhancement (or rehabilitation) is a third approach to bottomland forest recovery. During enhancement, young or degraded forests undergo stand improvement (thinning, interplanting, drainage, competition removal, etc.) to improve growth, species composition, or a specific function or service. Timber stand improvement and certain wildlife management activities are frequently practiced in southeastern bottomlands. Such enhancement projects are peripheral to the thrust of our presentation, which focuses on restoration and creation.

OVERVIEW OF REGION - CHARACTERISTICS OF THE REGION

The region covered in this chapter ranges from Virginia to Arkansas south to Louisiana and Florida and includes the states of Alabama, Arkansas, Florida, Georgia, Kentucky, Louisiana, Mississippi, North Carolina, South Carolina, Tennessee, and Virginia. The climate is generally warm-temperate with prolonged growing seasons, mild winters, high humidity, and seasonally distributed precipitation that overall exceeds evaporation. Physiographically, most of the region lies within the Atlantic Coastal Plain, Gulf Coastal Plain, Mississippi Embayment, and Piedmont. These four provinces contain a wealth of forested wetlands, both in terms of variety and acreage. Many of these wetlands extend up the numerous river valleys into the southern Appalachian, Ouachita, and Ozark mountain regions, where cooler climates prevail. Parts of Kentucky and Tennessee occupy the Interior Plateau province.

Soils of the Coastal Plain and Piedmont are mostly sands and weathered clay loams, respectively, and are generally deficient in plant nutrients. In contrast, the alluvium along larger streams is quite fertile and supports luxuriant and floristically rich forests. Much of this alluvium originated in the highlands, where erosional processes carried nutrient-rich soil particles into streams. Not all southeastern bottomlands are fertile. Some are peaty and acid, including many isolated swamps, tributary headwaters, and the bottomlands associated with backwaters and smaller streams. Forests in such habitats are relatively depauperate floristically and are usually less productive than those along alluvial streams.

FORESTED WETLAND TYPES

Several broadly defined forested wetland vegetation types are recognized in this chapter and are briefly described below. All are palustrine forested wetlands, according to Cowardin et al. (1979). Many occupy hydric habitats, in which substrates are at least seasonally flooded by river overflow or saturated by groundwater seepage. Some occupy mesic habitats, which are only temporarily flooded or saturated. Plants of mesic habitats must tolerate flooding or saturation a few days or weeks at a time but ordinarily enjoy moist, aerated soils. Appendix I lists scientific equivalents for vernacular names of plants used in the text.

- 1. Muck-swamps. Baldcypress and/or water tupelo (or sometimes Ogeechee tupelo) swamps on fertile floodplains of larger alluvial streams of the Coastal Plain, where flooding is prolonged and often deep.
- 2. Cypress Heads or Strands. Pondcypress, often in combination with swamp tupelo, growing on the Coastal Plain in peaty, acid isolated ponds ("cypress heads"), where inundation is prolonged and often deep, and within shallow, slowly moving streams draining bogs or peaty, acid swamps ("cypress strands").
- 3. Bottomland Hardwoods. Mainly deciduous, dicotyledonous trees (e.g., red maple, river birch, water hickory, green ash, swamp cottonwood, sycamore, overcup oak, willow oak, sweetgum, and elms, to name just a few), often containing several dominant species in a given stand and growing on fertile alluvial floodplains subject to seasonal flooding. Also occurring in valleys above usual elevations of overbank flooding, where groundwater maintains constantly high soil moisture. Common throughout the Southeast.
- 4. Mesic Riverine Forest. The extension of bottomland hardwood forest on higher terraces and levees of flood plains and protected valley walls. Consisting of those typical bottomland hardwood species that are less tolerant of frequent flooding or more tolerant of well drained soils (e.g., water oak, laurel oak, cherrybark oak) and often some evergreen hardwoods (e.g., southern magnolia, live oak), and/or some conifers (e.g., loblolly pine, spruce pine). Common throughout the Southeast. Portions of this forest may not be classified as jurisdictional wetlands under the Clean Water Act.

CREATION/RESTORATION PROJECT EXPERIENCE -GOALS OF FORESTED WETLAND CREATION/RESTORATION

The goals of project work have been to:

- 1. Create a forest that resembles in species composition and physiognomy a locally indigenous forested wetland community on sites that did not previously support that community or that had been drastically altered, e.g., surface-mined and reclaimed land.
- 2. Restore the same type of forested wetland vegetation, which was previously removed, without much disturbance to the soil or hydrologic regime. (The distinction between "creation" and "restoration", although sometimes subtle, should not be confused.)
- 3. Enhance an existing forest to accelerate seral processes or to improve a particular function or service, e.g., to provide suitable habitat for an endangered species.

The ideal of creation/restoration projects is to duplicate an original forest stand in terms of species composition, structure, and function. This goal can only be approximated, because natural forests are themselves in constant flux. The ideal can be satisfactorily approached, though, with prudent project planning and execution. Duplication of original forests may not always satisfy current functional needs or local land use plans. In such instances, an altered forest community should be designed. Altered forest restoration/creation may represent the only option at those sites where land use activities have modified soils or water balances to the point that duplication is impossible. With the exception of temporary cover and nurse crops, only plants of preferred species should be intentionally planted, unless there is projectspecific justification to the contrary. Preferred species are defined as those indigenous species that are typical of mature, undisturbed, local stands of the community being restored. Excluded are naturalized exotics and those species that normally occur in association with canopy disturbances or systems under stress (Clewell and Shuey 1985).

Species introductions can be active (intentional seeding or planting) and/or passive (regeneration from "volunteer" colonization by means of natural dissemination of seeds and spores). The forest products industry in the Southeast depends almost exclusively on natural regeneration which follows timber harvesting of bottomland hardwoods and cypress (Figure 1). Many trees regenerate from coppice sprouts from stumps, and other trees are replaced by advanced regeneration (i.e., saplings that were not harvested), seeds in place, or from seeds from mature timber nearby. For full-scale projects, provision should be made to introduce undergrowth (herbs, shrubs, understory trees), as well as potential overstory trees. Undergrowth replacement can be accomplished concomitantly with tree establishment at some project sites. At other sites, undergrowth replacement may have to be postponed until potential overstory trees are released from competition by means of herbicides or other treatments that would benefit undergrowth.

EXTENT OF PROJECT WORK

There have been relatively few intentional efforts to create or restore forested wetlands in the Southeast. Most projects are still in the planning stage or have been "in the ground" for only a year or two and are too young for assessment. However, large acreages of tree farms, intended to create a canopy of one or few tree species, have been planted across the entire Southeast and can be useful in evaluating species-site relationships and estimating performance for creation projects.

There is a dearth of published information on forested wetland projects, as revealed by a recent bibliography (Wolf et al. 1986) and in the issues of "Restoration and Management Notes." Monitoring reports are scarce, even in the "gray". We made a thorough, but not necessarily exhaustive, effort to identify extant projects. We contacted environmental personnel at all southeastern regional offices of the U.S. Environmental Protection Agency and the U.S. Army Corps of Engineers (including Waterways Experiment Station), key personnel in the U.S. Fish and Wildlife Service, Soil Conservation Service, Forest Service, various state agencies (departments of transportation, natural resources, wildlife), universities, some consulting firms actively engaged in restoration work, and organizations such as Ducks Unlimited. This search yielded some information, but most was unsuitable for inclusion in this document.

Just before this manuscript went to press, an annotated bibliography was published on the reestablishment of bottomland hardwood forests, which cited several reports not referenced herein (Haynes et al. 1988). Abstracts of those reports elaborated on topics that we have treated and apparently did not introduce entirely novel themes or project descriptions.



Figure 1. Natural regeneration of bottomland hardwoods (oak, hackberry, hickory, ash) at least 40 years old on a levee in Tensas Parish, Louisiana. Photo by M. Landin.

KINDS OF PROJECT WORK

There are two major kinds of on-going forested wetland creation/restoration projects in the Southeast, (1) phosphate mine reclamation and (2) reforestation of bottomland hardwoods on floodplains that had been cleared for row crops. Other types of projects include:

- 1. Borrow pit reclamation in South Carolina (Kormanik and Schultz 1985).
- 2. Shellrock mine reclamation in Florida (Posey et al. 1984).
- 3. Coal mine reclamation in the southern Appalachians (Starnes 1985).
- 4. Wildlife habitat enhancement by oak hammock plantings in Florida pine flatwoods (Moore 1980).
- 5. Cypress swamp creation in the Mississippi embayment (Bull 1949, Peters and Holcombe 1951, Gunderson 1984, page 439 in Mitsch and Gosselink 1986).
- 6. Artificial retention pond (for stormwater runoff at industrial and residential developments) tree plantings in Florida (S. Godley pers. comm. 1987).
- 7. Highway corridor reforestation across river bottoms by state road departments in Alabama (J. Shill pers. comm.) and Arkansas (W. Richardson pers. comm.).
- 8. Shoreline erosion control with planted bottomland hardwoods and cypress at reservoirs (Silker 1948, Anding 1988).
- 9. Cooling reservoir (for thermal discharge from a nuclear reactor) shoreline restoration with cypress-hardwood plantings in South Carolina (Wein et al. 1987).
- 10. White cedar swamp restoration in the Big Dismal Swamp of Virginia-North Carolina (Carter 1987).
- 11. Enhancement of second-growth hardwood hammocks in the Florida Everglades by selective herbicidal removal of Brazilian peppertrees (Ewel et al. 1982).
- 12. Urban lake shoreline enhancement by planting cypress and bay (Cox 1987).
- 13. Sustained-yield timber management in commercial forests. We do not consider these operations as "restoration", although they provide valuable information on reforestation techniques (Malac and Heeren 1979).

MINE RECLAMATION PROJECTS

Many forest creation projects occur at phosphate mines in central Florida. Some attempts have been made to recreate headwater streams and their attendant riverine forests in surface-mined and physically reclaimed land. Other projects are designed to provide forests on reclaimed land bordering mine-pit lakes and reclaimed marshes. Although tree planting on phosphate-mined lands began earlier, the first project to create a forest along a stream flowing on reclaimed land started in 1980 at Sink Branch, shown in Figure 2 (Robertson 1984). After 6 years, planted bottomland hardwood trees (containerized nursery stock) averaged 3.4 meters tall (Gurr & Associates, Inc. 1986). Dogleg Branch restoration began in 1983 and was the first project that was specifically designed to restore undergrowth as well as trees (Clewell and Shuey 1985, Clewell 1986a). The largest project is Agrico Swamp, which covers 20 hectares of bottomland hardwoods and bayhead (Erwin 1985, Erwin et al. 1985). This project site borders natural wetlands along a nearby stream.

Several other forested projects have been initiated, e.g., Miller et al. (1985) and Clewell (1986b), and most were listed by Ruesch (1983). Haynes (1984), Robertson (1985), Marion (1986), and Robertson (in Harrell 1987) provided overviews of wetland restoration associated with phosphate mining. Some phosphate mine projects restored riverine forests within unmined corridors such as riverine forests that were cleared for power lines, pipelines, and dragline crossings (Clewell 1986c,d). Most project reports are available through inter-library loan from the Florida Institute of Phosphate Research, 1855 W. Main St., Bartow, Florida 33830; (813) 533-0983.

The extensive literature on the revegetation of coal surface-mined lands contains relatively little information on reforestation, and most of that pertains to non-wetland, upland reclamation sites. Often, the steep valleys typical of many coal-mined sites in the Appalachians offer little opportunity for forested wetland creation (Starnes 1985).

BOTTOMLAND HARDWOOD CREATION ON FALLOW FIELDS

Restoration of former bottomland hardwood forests is being accomplished on floodplains which had been cleared since about 1950 and rowcropped, primarily with soybeans. Most project sites occur in the Mississippi River delta or along tributaries of that river. The objective of reforestation is the reestablishment of forest canopy, particularly by oaks and other heavyseeded trees that could not volunteer readily by natural dissemination from adjacent forests. Undergrowth and some tree species are expected to volunteer passively. Undergrowth plants usually are not introduced intentionally, although some regulatory authorities encourage such plantings.

The largest project is currently underway near Monroe, Louisiana, where 1,821 hectares have been purchased by the state and are being reforested to create a corridor between existing wildlife management areas (Harris 1985). At Panther Swamp National Wildlife Refuge in Mississippi, 445 hectares are being reforested (Anonymous 1986). At the Malmaison Wildlife Management Area in Mississippi, 405 hectares are being reforested (Anonymous 1984). In 1985-86, 218 hectares of open land were reforested at the Tensas River National Wildlife Refuge in Louisiana, and another 809 hectares of marginal crop and pasture lands are scheduled (Larry Moore pers. comm. 1988).

Haynes and Moore (1988) summarized bottomland hardwood restoration projects in 1987 for all southeastern National Wildlife Refuges. They identified projects at 12 refuges. The prevalent species planted were Nuttall oak, cherrybark oak, willow oak, water oak, and pecan. Direct seeding of acorns began six years previous (ca. 1981), and seedlings were planted at older projects. They reported that fertilizers and cultural practices such as mowing, disking, and herbicidal applications were seldom used. Three projects exceeded 10 years of age; the oldest was 19 years old and contained oaks 12 meters tall with diameters of 23 to 27 centimeters. Research plots to test reforestation techniques have been established in several locations, notably at the Delta Experimental Forest in Mississippi by the U.S. Forest Service (Johnson and Krinard 1985a, b, Krinard and Kennedy 1987). Other experimental projects have been installed in southwestern Tennessee (Waldrop et al. 1982), at the Thistlethwaite Game Management Area in Louisiana (Toliver 1986-87), and are being planted primarily with oaks both as acorns and seedlings.

NEW PROGRAMS

Two new programs will likely result in bottomland reforestation; however, no specifics are yet available. One is the Conservation Reserve Program of the U.S. Department of Agriculture, Soil Conservation Service. The other stems from a provision in the 1987 Farm Bill, whereby defaulted farmland may be reforested by the U.S. Fish and Wildlife Service. Mark Brown of the University of Florida (pers. comm. 1988) is calling for forest plantings along drainage canals which are presently maintained in herbaceous vegetation at great expense. He also suggests that construction of ponds intended as effluent sinks would make excellent habitats for planted forests because water tables are carefully maintained.

VEGETATION TYPES BEING RESTORED

Existing projects in the Southeast focus primarily on bottomland hardwoods and secondarily on cypress restoration. Will Conner of Louisiana State University (pers. comm. 1988) reports that the state of Louisiana began restoring bald cypress forests by planting seedlings beginning in 1983. The first planting has attained a mean height of 3.2 meters in 5 years with about 95 percent survival. Phosphate mine projects are often mixtures of deciduous bottomland hardwoods, evergreen hardwoods typical of bayheads, and cypresses. Such mixtures reflect strand and low hammock vegetation in peninsular Florida.

We are unaware of any projects attempting to restore shrub bogs. We are also unaware of any restoration of cane, a bamboo-like grass. Dense stands called "cane breaks" formerly interrupted bottomland hardwood forests throughout much of the Southeast and were heavily frequented by wildlife. Land management practices have essentially eliminated cane breaks, and we encourage the restoration of this vanishing community.

PROJECT SUCCESS

Most creation projects are still too recent to predict their ultimate success. Performance targets for most projects are necessarily imprecise, owing to an absence of stated project goals. Success criteria have not been identified for most projects and were inappropriately conceived for others. There has been an implicit attitude that success criteria will become selfevident, once the planted trees mature. Monitoring data are inadequate or absent for all but a few creation projects.

In spite of these drawbacks, existing data and general observations shed light on the suitability of various restoration techniques and allow optimism for the success of some projects. The photograph of Sink Branch (Figure 2) reveals a closed canopy of relatively tall; vigorously growing mixed hardwoods. Trees at several younger phosphate project sites are emerging above the brush cover. Undergrowth establishment has been recorded at some projects (Clewell 1986a).

Bottomland hardwood test plots in the Mississippi Embayment have demonstrated impressive tree growth, mostly on fallow cropland on floodplains. One such study



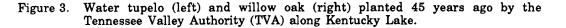
Figure 2. Riverine forest creation along Sink Branch on reclaimed, phosphate mined land in central Florida. Sweetgum, oaks, and other hardwoods are in their eighth year, after being planted as containerized nursery stock.

(Broadfoot and Krinard 1961) provided photographs of plots of planted cypress and bottomland hardwoods representing 11 species, which were from 17 to 25 years old and which averaged from 13 to 19 meters tall, depending on the species. Six-year-old eastern cottonwoods were also pictured, which averaged 16 meters tall. These photos graphically demonstrated that rapid vegetational restoration is possible. Krinard and Johnson (1976) reported that cypress trees planted 21 years previously averaged 15 centimeters in diameter, maximum 35 centimeters. Krinard and Kennedy (1987) reported average heights for trees planted 15 years previously: cottonwood 18 meters, sycamore 12 meters, green ash 11 meters, sweetgum 9 meters, Nuttall oak 8 meters, and sweet-pecan 7 meters. Figure 3 shows 45 year old hardwoods established by the Tennessee Valley Authority to stabilize road crossings at a reservoir.

Haynes and Moore (1988) suggested that planted bottomland hardwood forests on abandoned farmland could become selfregenerating communities in 40 to 60 years. Toliver (1986-87) predicted saw-sized timber could be harvested from similar restoration projects in 35 to 60 years.

We are sufficiently impressed by the existing evidence to state that forested wetland creation/restoration projects that are carefully planned and executed will be successful in terms of plant species establishment and physiognomonic traits. Success in terms of functional equivalency to natural forested wetlands has not, however, been documented. We feel confident that a close correlation exists between forest form (i.e., composition and physiognomy) and most functional attributes. Cairns (1985, 1986) previously suggested this





relationship but with reservation. Our confidence is supported by published results and by our personal observations and experience at project sites. This optimism is further supported by the prevalence of cleared lands throughout the Southeast that have regained their forest cover solely by natural regeneration. In other words, intentional restoration activities were not always required for success, as long as the integrity of the physical environment was maintained and propagule delivery was adequate.

We believe that the eight forested wetland types listed earlier can be restored, but not necessarily under all existing habitat conditions. Problems with submergence and stability would presumably preclude restoration of deep-water cypress-tupelo and white cedar forests; however, these community types may be established as shallow water systems. Peat swamp restoration, other than tree farming, has not been attempted, but we know of no unsurmountable obstacles to such restoration. Bay swamp creation is more difficult than deciduous bottomland hardwood creation on phosphate-mined lands, because soil moisture levels and organic matter requirements are more critical. In general, project success is more a matter of proper design and implementation than of forest type.

AGENCY INVOLVEMENT

Many forested wetland restoration projects are required as mitigation for permitted activities. Permit negotiations are adversarial by nature. Once a permit is issued, it behooves agency personnel to become partners in the project, offering expert advice in project design and providing frequent surveillance. By doing so, project engineers gain the benefit of prior agency experience, and agency personnel improve their expertise from surveillance activities.

CRITICAL FACTORS

Six critical factors interact to determine whether or not a project will be successful. They are: hydrology, substrate stabilization, rooting volume, soil fertility, control of noxious plants, and herbivore control. Hydrology is universally the critical factor. The other factors vary in importance from project to project. In the next section, we will suggest methods for reducing the adverse impacts which may be posed by these factors.

Hydrology

Forested wetlands are closely controlled by hydrology, in terms of annual inundations and/ moisture regimes. Engineers, or soil hydrologists, and soil scientists must cooperate to determine whether water delivery timing, depth, and quality are synchronous with the natural systems being emulated. If any of these aspects become asynchronous with the life cycles or growth requirements of the species being established, then planted vegetation will become stressed and subject to limited performance or, in the extreme case, mortality. Whenever possible, control should be asserted over adjacent waters that dictate the hydrological regimen. Flashboard risers, flap gates, retention ponds, and spillways are examples of engineering alternatives that should be considered for implementation before revegetation begins. Such alternatives will mitigate losses from storms, river floods, and other stochastic events that cannot be foreseen. Newly planted vegetation is particularly susceptible to water stress, especially when seedlings of species that are adapted to shaded swamps are planted in exposed project sites. Supplemental water may be released as needed through control structures until young plantings are adequately rooted.

Substrate Stabilization

Project sites are often open and subject to erosion, which hinders establishment of trees and desirable undergrowth. Eroded sediments may accumulate, blocking drainage, smothering vegetation, and reducing water quality. Topographic relief must be planned with substrate stabilization in mind, and final grading must be done with considerable care. Without such care, the reclaimed stream may become gullied, causing the project to be forfeited because of inconsistent water delivery across the project site. Project engineers should expect to make repairs to control erosion and deposition during the first 6 to 18 months.

Rooting Volume

Roots of planted trees must have an adequate volume of soil in which to gain anchorage and to exploit moisture and nutrients. Factors limiting rooting volume are the depth to the wet season water table and mechanical resistance in terms of bulk density and compaction. Roots require oxygen for metabolism. Oxygen is abundant in aerated soils but is soon depleted in saturated As a result, root growth is generally soils. restricted to soil horizons above the water table. In seasons of active growth, roots of most trees die within a few days following oxygen depletion, and tree mortality quickly follows root death. Trees of only a few species are capable of translocating oxygen to their roots and into the rhizosphere and therefore surviving for extended periods in waterlogged substrates. Most wetland trees are necessarily shallow-rooted for that reason. If project sites have high water tables, trees may be unable to attain sufficient anchorage and will eventually topple. If soils are infertile, the volume of aerated soil may be too small to supply adequate nutrients for growth. With regard to mechanical resistance, roots of some trees are physically unable to penetrate clays or other soils with bulk density values exceeding 1.6. Density is increased by compaction caused by heavy equipment at project sites (Holland and Phelps 1986). At forest creation sites, organic matter is also generally lacking, and other soil properties and macrofauna that contribute favorable structure and fertility for plant growth are diminished. The existing mineral substrate may require conditioning prior to tree planting. A common problem at mine project sites during dry seasons is the hardening of otherwise sandy substrate by relatively small increments of clay. Plant roots are unable to penetrate these "crusted" soils, causing moisture stress.

Soil Fertility

Native substrate fertility varies considerably with the project site. Fertilizer supplements are usually necessary. Otherwise, trees may languish too long as saplings and become suppressed by weeds. Strategies for application may be required to prevent weeds from being the major beneficiaries of fertilizer amendments. Adjustments of pH are sometimes necessary by means of amendments of lime.

Noxious Plant Control

Noxious or "nuisance" species include (1) aggressive colonizers or "weeds" of open environments, such as Johnson grass, giant ragweed, saltbush, and primrose willow, (2) perennial turf grasses, such as burmuda grass and particularly bahia grass, (3) certain perennial cover crops, especially tall fescue, (4) naturalized exotics that compete successfully with indigenous vegetation, including kudzu, honeysuckle, Chinaberry, Brazilian peppertree, and (5) preferred species that may proliferate to the point that they suppress young overstory trees, e.g., box elder, wild grapes, blackberries, greenbriers, hempvine, morning-glory.

Surface Mining Control and The Reclamation Act (PL95-87) mandates herbaceous plantings for sedimentation control. However, tall fescue and other widely planted cover substantially reduce the survival and plants growth of tree seedlings (Klemp et al. 1986). Vogel (1980) determined that cover, particularly grasses, should be removed (scalping, herbicide, cultivation) prior to tree planting. Leguminous cover crops are beneficial, as long as they do not suppress initial seedling growth, because they contribute nitrogen and stimulate the development of soil fauna.

Bahia grass and burmuda grass are widely planted throughout most of the Southeast. They have been used as cover crops at project sites or have seeded onto project sites from nearby fields. Both species, particularly bahiagrass, are strongly competitive for nutrients and moisture, and both are known to be allelopathic (Fisher and Adrian 1981, Whitcomb 1981). Both grasses are low-growing and preempt space in which taller weeds could grow. Smaller saplings suffer both from competition and from the lack of shade ordinarily provided by taller weeds. Perennial turf grasses represent a major threat at any project site. On the other hand, tall weeds, such as dog fennel and broomsedge, are beneficial, because they shelter young trees and desirable undergrowth from sun and wind without crowding them. We should be tolerant of such species, because they directly parallel old field succession, whereby young trees are protected by plants of these same species (Kurz 1944, Kay et al. 1978). For this reason, many weeds are beneficial, although their profusion may hide young trees from cursory view and may unjustifiably influence performance reviews by regulatory personnel.

Herbivore Control

Herbivores often inflict heavy damage to planted trees. Squirrels and chipmunks exhume direct-seeded acorns, and rodents girdle seedlings (Johnson and Krinard 1985b). Raccoons, rabbits, and deer enjoy free meals of tree seedlings (Toliver 1986-87, Haynes and Moore 1988). In winter, newly planted seedlings provide an attractive supplement to scarce food supplies for nuisance animals. Beavers can essentially "clearcut" tree seedlings the night after they are Beavers may also drown planted planted. seedlings by blocking drainage in culverts and at other points of constricted flow. Among the worst transgressors are nutria, a semi-aquatic fur-bearing rodent introduced from South America in the 1930's which relishes tap roots of cypress seedlings (Conner et al. 1986, Anonymous 1988). Conner (pers. comm. 1988) reported that nutria in Louisiana consumed approximately 1,500 of 2,000 cypress seedlings within a few days after they were planted in 1987.

DESIGN OF CREATION/RESTORATION PROJECTS

PRE-CONSTRUCTION CONSIDERATIONS

Project Location

Although a replacement wetland is ideally placed in the same location as the original wetland, there are instances when other placements are more desirable within the immediate watershed for several reasons:

- 1. To take advantage of optimal topography or hydrology created by land reclamation.
- 2. To allow the direct transfer of topsoil from a forest being removed to a replacement forest creation site without stockpiling.

- 3. To reduce the distance to a forest that will serve as a seed source of preferred species.
- 4. To facilitate proposed land uses.
- 5. To avoid concentrations of contaminants that are known to exist on-site.
- 6. To provide a wildlife corridor between natural areas.
- 7. To coordinate with approved regional watershed planning concepts.

The last two items may serve to mitigate cumulative impacts caused by prior land uses.

Project Size

Wetlands can only comprise that portion of a watershed where the surface water is available or the groundwater table lies at or near the soil surface. In other words, the watershed controls the size and water balance of wetlands. If a restoration project occupies a greater acreage than the original forest being restored, then the restored forest will be proportionately less hydric and more mesic. For that reason, project size should not exceed the acreage of the original forest, unless the water balance is concomitantly improved. Designs to improve the water balance for an enlarged project should assess potential secondary and cumulative impacts to other environmental systems in the watershed.

Site Characteristics Planning

Site characteristics planning must begin by answering the question of whether or not the project site will support the kind of restoration proposed, in terms of relief, exposure, hydrology, soils and fertility, erosion potential, and seed banks. Recent or proposed drainage projects within the immediate watershed require particular study, because an altered water table may cause project failure.

Water Management

The regulation of stream flow is often desirable or essential during the initial years. The stream in question may be a river that seasonally overflows onto a project site or a created stream within a project site. Weirs or other control structures may be available to regulate flows. If so, flow can be augmented in dry seasons to encourage plant growth. Likewise, peak flows in wet seasons can be diverted to prevent erosion. Without controls, successful reforestation has proven to be quite difficult in Mississippi River bottomlands in Louisiana. Attempts to replace hardwoods with cypress have sometimes been unsuccessful, due to the absence of control structures to prevent inundation of seedlings.

Channel erosion along newly created streams is always a consideration in designing reclamation projects. To reduce potential channel erosion, headwaters could be placed adjacent to impoundments. An impoundment would receive much runoff that would otherwise pass directly into the new stream and cause erosion and sedimentation problems. Soils in the restored wetland next to the new stream would stay wet from groundwater seepage under hydrostatic pressure from the impoundment. This concept is under consideration for mining projects and holds considerable promise (King et al. 1985). Sometimes hydrologic conditions have been altered off site and must be accommodated in the restoration plan. For example, operators of reservoirs upstream may release asynchronous discharges, causing floods in normal dry seasons, or they may reduce seasonally high flows in wet seasons. Although such scheduling of discharges may assist in tree establishment, a continuation would likely prove deleterious to forest ecosystem function and development. In another example, some power generating facilities produce thermal discharges. Species selected for thermally enhanced project sites must be favored by high temperatures and must not require prolonged winter dormancy (Sharitz and Lee 1985).

Proper watershed management is a necessary component of any wetlands creation project. If watershed activities are not coordinated with the revegetation efforts, serious problems may develop that require expensive engineering solutions. For example, approximately 45 hectares of phosphate-mined land was physically reclaimed to pre-mining elevations and planted with a temporary cover crop. Concurrently, a new stream and 2 hectares of attendant bottomland forest were created within this new watershed (Clewell 1986b). Once the upland cover crop died, it was not immediately replaced. Runoff from thunderstorms was no longer retarded by the cover crop and passed unchecked into the new stream. As a result, flash floods occurred and caused channel erosion. Repeated repairs were required to stabilize the stream channel. Eroded sediments had to be removed with difficulty from sites in which trees had already been planted. In retrospect, revegetation activities of the surrounding watershedshould have been coordinated with wetland creation activities.

SITE PREPARATION AND PLANNING

Site Preparation Principles

The goal of site preparation is to configure and stabilize a physical habitat in which a restored/created forest can be established that will function to provide multiple ecological services. For many restoration projects, little or no site preparation is needed. On reclaimed land or at highly disturbed sites, contouring and stream creation may be required. Site preparation should create land forms that resemble natural features. Tall dikes, for example, will appear unnatural indefinitely and should be installed only if no other alternative is available. Structural alternatives should be designed, if possible, so that they may be removed when no longer needed (e.g., weirs), or so that they will subside in a few years and blend into the landscape (e.g., berms and stream deflectors, described below).

Substrate stabilization is essential for newly prepared sites, in order to prevent sheet erosion or gullying and to allow newly planted trees to become rooted. Temporary cover crops may provide sufficient control at some sites. Where erosion potentials are greater, a series of planting techniques are available, and detailed instructions for their use have been provided by Allen and Klimas (1986). Plantings are generally less expensive and less intrusive than engineering alternatives. The plants used, though, should either represent species typical of the forest being restored or should not be expected to persist indefinitely at the site.

Regardless of the cover crop or erosion plantings to be used, they should be sown or planted as soon as the site is available. A delay not only invites erosion but also allows undesirable weeds to become established and will compete with planted trees and preferred undergrowth plants. Weed prevention must be taken seriously. Once established, weeds may require unexpectedly costly control. Weeds will reduce tree survival, impair tree growth, and will delay project release from regulatory liability.

Contouring Strategies

Contouring must be accomplished carefully with regard to elevation and seasonal fluctuations of the water table. If water table movements cannot be predicted, final grading may have to be delayed until groundwater measurements are available from piezometers. In general, original contours should be reestablished, unless other factors take precedence, such as availability of fill materials, safety requirements, proposed land use criteria, and design for flood abatement.

Contours should be as gentle as possible. Sharp breaks in topographic continuity invite gullying. Permanent repair may require burying a culvert along the length of a gully across a topographic discontinuity.

Sheet erosion must be controlled by establishing a fast-growing cover crop, such as winter ryegrass or (in summer) millet. Spotseeding may be necessary later in the season for bare areas. Perennial cover crops may also have to be planted unless native herbaceous plants colonize the site during the first year. If vegetative cover is insufficient, low berms (0.5 meters or less) can be plowed on slopes parallel to topographic contours. Runoff collects behind berms and infiltrates into the soil. Berms were effective at one project, where they were needed for the first year (Clewell and Shuey 1985). Subsequent rains have since eroded them nearly to the natural grade.

For terraces subject to seasonal flooding, we recommend an uneven or corrugated surface, like that prepared with a bedding plow. Later, trees will be planted on the elevated microsites where rooting volume is favorable. Construction engineers and bulldozer operators may require convincing to do what appears to be an untidy job.

Stream Channel Construction

If stream channels are to be created within the wetland, they should be relatively broad and This parabolic in profile. shallowly configuration forces the water column at peak flow to spread out and experience maximum friction with the bottom (Fig. 4). Flows are deterred by friction and their erosive forces spent. Deflectors can be positioned every 30 meters or so to initiate meandering. A deflector can be constructed by piling about 7 logs perpendicular to the flow of the stream. Sand or hay bales should be placed behind each deflector to prevent its being undercut by the stream. Meandering increases the length of the stream between any two points. Friction of the water column with the channel is thereby increased, and the erosive force of the current is reduced accordingly.

Topographic breaks in the stream channel should be avoided or will require riprap, boulders, or other devices to prevent gullying. If strong flows are expected, the channel may have to be lined with cobbles, packed clay, or other materials to prevent gullying (Starnes 1985). For lesser flows, effective erosion control is realized by sprigging stoloniferous marsh plants and allowing them to proliferate across an entire channel in seasons of low flow. Suitable plantings may include pennywort, spikerush, pickerelweed, and bulrush.

Where vegetation alone is inadequate, erosion matting can be effective. Mats of excelsior, sandwiched between nylon netting, are easily pegged to the soil. Plants can readily grow through the mesh, replacing it as it biodegrades.

Soil Conditioning

Substrates at newly created project sites may be inadequate in their structure, fertility, and organic matter content. Tree planting might best be delayed until soil conditioning activities are completed. These activities may include green manuring, by alternately growing and disking fast-growing covercrops. Other possibilities are to spread and disk organic matter, such as straw, bark, wood fiber, or sludge. Straw was successful




Figure 4. Recently created stream segment of Dogleg Branch on reclaimed, phosphate mined land in central Florida.

in preventing soil crusting in microplot studies (Best et al. 1983). At one project site, willows and wax myrtles had previously colonized an abandoned phosphatic clay settling pond. These shrubs were herbicided, chopped, and disked into the soft substrate in preparation for tree planting (Ericson and Mills, 1986). At a new site designed by A.F. Clewell, water hyacinths were disked into a mineral substrate in 1988 to provide organic matter. Trees are scheduled to be planted later that year. Starch gel polymers have also been used as soil amendments (Clewell and Shuey 1985) and are gaining in popularity. They improve moisture retention and diminish soil crusting. Subsoil rippers have been used effectively in conjunction with tree planting on clayey soils (Powell et al 1986). Rippers augment rooting volume in compacted soils and "fold in" surface organic matter into the planting slit.

Sludge amendments should be considered as a means for introducing or attracting an abundance of soil micro-fauna. Composted sludge may be the preferable form because it would also introduce wood fiber. We encourage sludge application both as a soil amendment and as positive method of waste disposal. State and local standards may limit or preclude sludge application near water bodies. Sludge applications should be limited to aerated substrates which favor soil microfauna.

Soil fertility may be improved with amendments of sludge or fertilizers and by the planting of leguminous cover crops, whose symbionts contribute nitrogen. Highly acid soils may require extensive conditioning. Lee et al. (1983) conditioned pyritic soil in Mississippi with amendments of crushed limestone, rock phosphate, and chicken manure. The pH was improved from 2.9 to 5.5, and the survival of planted trees and shrubs was correspondingly improved.

Introductions of mycorrhizal fungi have been attempted, primarily to enhance phosphorous availability. Tests have shown that planted trees in the Southeast give little or no response to mycorrhizal inoculation, either because of the abundance of native mycorrhizal fungi already in the soil (Schoenholtz et al. 1986) or because of the adequate availability of phosphorus in the soil (Wallace and Best 1983). Some workers have demonstrated a positive response (Wallace et al. 1984), but others have reported that initial responses were temporary, and untreated trees eventually attained the same size (Rice et al. 1982).

If vines or perennial turf grasses are abundant, they should be largely or entirely removed concurrently with soil conditioning. A combination of herbicidal treatment and disking may be required. Honeysuckle, grapes, kudzu, greenbriers, and ground nut all rampantly proliferate and smother young trees. Hempvines massively enshroud saplings, causing 2.5-metertall cypresses to bend until their tops touch the ground (Clewell 1987). Some vines are preferred species but must be temporarily considered as noxious until planted trees attain sufficient height to withstand their competition.

Timing of Project Activities

Final grading of project sites should be scheduled, if possible, in the dry season, in order to engage heavy equipment in otherwise boggy terrain and to minimize the erosion of loose substrates (Lea 1988). Orders of plant materials must be made early. Tree seedlings and other nursery stock are often unavailable unless special-ordered and contract-grown as much as a year in advance. Plantings should be scheduled for the most appropriate season for each species, particularly bare root seedlings. Tree planting should be delayed as needed to accommodate soil conditioning procedures or the removal of vines and rhizomatous turf grasses. Introductions of the more vulnerable species, particularly undergrowth, may best be delayed a year or more and interplanted when the initially harsh conditions of the open site are ameliorated by an established vegetative cover.

Species Selection

The problem of species selection and planting stock is not trivial. Plants representing hundreds of woody species comprise forested wetlands in the Southeast. Inappropriate choices of species may result in non-attainment of project goals. Mortality of trees and undergrowth plantings may be unacceptably high, growth may be retarded, and capture of the site may be inadequate by the intended vegetation.

Reconnaissance of surrounding plant communities provides a valuable first step in deciding basic components of the forest type to be established. Baseline ecological studies or published accounts of local vegetation provide a detailed basis for planning the vegetational composition at a project site. Lists of indigenous species should be prepared from reconnaissance, baseline studies, and appropriate literature. From these lists should be culled all exotic introductions and those weedy, short-lived colonizers typical only of forest gaps (from tree fall) and disturbances (e.g., along trails). These colonizing species will appear all too readily without assistance.

Remaining species on the list are the preferred species, mentioned earlier. They represent the trees and undergrowth typical of mature, undisturbed forest vegetation. Project plans should call for the introduction of as many of the preferred species as possible. The only nonpreferred species to be planted are temporary cover and nurse crops.

 $X_{i} \in$

Nursery or cutting stock should be derived from regional sources to improve the chances of introducing ecotypes that are adapted to local climate and soils. If local sources are not available, planting stock is most likely to be adaptive if secured from a region north of the project site, according to results of provenance tests on sweetgum (Stubblefield 1984). We suggest that planting stock from the south would be less cold-hardy and that stock from the east or west would be adapted to different precipitation regimes.

The on-site environmental conditions necessary for species survival will vary along gradients, particularly for soil water balance. Only a minority of species are adapted to a plethora of site conditions that can be successfully planted over a broad range of environmental gradients. When species are indiscriminately melded across a project, the resulting vegetation will not resemble baseline forests, and plantings will suffer undue mortality and low vigor. Several references (e.g., Teskey and Hinkley 1977) supply information on species tolerances, which the project manager may use in committing species to those environmental gradients at the project site. The resulting created forest may have less species overlap along gradients than in natural systems. The dominant species in natural forests have the luxury of establishment on microsites for which they are specially adapted and that may be unavailable at projects sites, e.g., on decaying logs. Undergrowth plants are strongly influenced by flooding and moisture availability, and hydric sites generally have less species diversity than mesic sites (Bell 1974, Clewell et al. 1982).

Not all species intended for introduction can be planted successfully at new project sites. Seral development may be prerequisite for some species. A targeted mixed hardwood community may have to develop beneath an initial canopy of pioneer species, such as willows or cottonwoods. Some of the desired hardwoods may penetrate this canopy within a few years, while the emergence of others may be delayed for several decades until the gap replacement process begins.

Nurse Crops

One method of hastening seral development is to introduce nurse crops prior to, or concurrently with the establishment of preferred species. Nurse crops may provide shade, preempt space occupied by highly competitive species such as turf grasses, contribute humus from abundantly produced leaf litter, or produce nitrogen through their symbionts. Species suitable as nurse crops are those that will grow rapidly and are either relatively short-lived or can be harvested economically upon serving their purpose. The planting of a nurse crop requires a knowledge of stand successional patterns as well as clear institutional memory to implement the later phases of this option.

Black locust and European alder are commonly planted on coal surface-mine spoils. Although they are not planted specifically as nurse species, they fulfill that purpose. They begin to die after 17 to 20 years as the result of competition from potential overstory trees that volunteer beneath their cover (Thompson et al. 1986).

Cottonwoods are potential nurse species. They grow rapidly, provide shade, contribute much humus, and eventually succumb to the competition of hardwoods that are interplanted with them. Volunteer willows are being intentionally used as nurse species (J. G. Sampson pers. comm.). Slash pines could serve as a nurse species. Their seedlings survive and grow faster than hardwoods when planted in competition with bahia grass. Hardwood seedlings could be interplanted later, as the pines shade-out the grass. If the pines were not desirable as canopy trees, they could be harvested for sale as fence posts. Wax myrtle is another potential nurse species, because of its nitrogenfixation and the shelter provided by its dense, evergreen foliage (Clewell 1986e).

NATURAL REFORESTATION

Natural Regeneration

In many instances, natural regeneration of preferred, bottomland forest species may be passively employed to reclaim degraded or perturbed wetlands. Natural regeneration might also be judiciously incorporated into certain forest creation plans, as long as back-up plantings were required in case of seed failures. A seed source must be contiguous with the project or the site must be available to flood waters that transport seeds. There are examples of mitigation sites that have been overrun with volunteer vegetation, which out-performed planted stock. Clewell (1986f) reported 8-year-old natural regeneration, primarily of red maples and sweetgums with a density of 15,324 trees per hectare, adjoining a "seed wall", i.e., the edge of the nearest reproductively mature forest facing the site.

Other documentation of natural regeneration was provided by Farmer et al. (1982), Rushton (1983), and Wade (1986). In many cases, the naturally regenerated forest is more desirable, because the plants of the component species are precisely distributed according to the environmental gradients and microsites to which they are best adapted. On the other hand, species richness from natural regeneration may be inadequate, especially if the seeds reaching the project site represent only a few species. Supplementary plantings of additional species may be appropriate in such instances.

Sites which should be considered for natural regeneration are:

- 1. Those that are narrow (no greater than two tree heights from the surrounding seed wall).
- 2. Those exposed to flood waters bearing seeds.
- 3. Those in which the original soil and hydrological regimen have suffered little or no alteration. Undisturbed soils are often reforested from coppice sprouts of cut trees or from seed banks.

Natural regeneration usually attracts an abundance of noxious species, particularly vines, which may interfere with the establishment of preferred species. Noxious species, from the standpoint of timber management, include boxelder and river birch, which may capture the site, particularly if the adjacent seed wall is depauperate in seed supply of preferred species. Conner et al. (1986) reported that natural regeneration is largely unsuccessful in restoring cleared stands of cypress in the Southeast; maples and other hardwoods tend to replace the cypress. Too many factors must exist simultaneously for successful germination and establishment. Erratic flooding interrupts that constellation of factors, in part due to anthropomorphic activities associated with flood control, road construction, and petroleum exploration.

When natural regeneration is prescribed for restoration projects, sites should be disked or the existing vegetation otherwise largely removed prior to the dormant season. If overbank flooding does not occur or there is a seed failure in the seed wall, the procedure may have to be repeated the next year. Natural regeneration may require several years before full stocking is realized, especially in those areas remote from the seed wall or isolated from flood waters that carry seeds.

Direct Seeding

On the fertile floodplains of the Mississippi River, natural regeneration may be negligible for oaks and other large-seeded trees such as sweet-pecan, relative to the suite of more competitive species that rapidly colonize exposed substrates. Direct seeding by planting acorns (manually or by machine) has proven quite effective in reforesting bottomlands, where oaks are absent (Johnson and Krinard 1985a,b). In contrast, direct broadcast seeding of hardwoods has met with mixed success (Tackett and Graves 1979, 1983; Cross et al. 1981; Wittwer et al. 1981) and is not recommended. At best, broadcast seeding generally results in patchy, overstocked, monotypic stands of low diversity.

Pelletized seeds are being developed for direct seeding, in which the coatings contain fertilizers, fungicides, and other substances designed to enhance successful germination (Almagro et. al. 1987).

ARTIFICIAL REFORESTATION

Many options exist for artificial regeneration, including planting of:

- 1. Bare root seedlings.
- 2. Containerized seedlings.
- 3. Stem cuttings.
- 4. Transplanted saplings or larger trees, usually by tree spade.

Bare Root Seedlings

The standard stock for forest plantations has been bare root seedlings. The technology for producing them is well developed, and they survive and grow well in moist substrates. Seedlings should be grown from local sources, preferably those trees whose seeds have been progeny-tested to determine acceptable growth performance.

Good quality seedlings should possess a multitude of attributes in order to survive and grow well. For details, the inexperienced planter should consult Williams and Hanks (1976). From our personal experience, we offer the following recommendations:

- 1. Seedlings should be hardened or fully dormant when planted.
- 2. Preferably, seedlings should be planted directly; otherwise they should be properly chilled to 1 to 4 degrees C and stored after lifting.
- 3. Seedlings that have begun to flush with new growth are a poor risk and should not be planted.
- 4. Seedlings should have well developed terminal buds, and the roots should be highly

fibrous to facilitate initial absorption of water and nutrients when outplanted.

- 5. When planted, hardwood seedlings are typically much larger than pine seedlings, and hence they cannot be planted with the same speed or ease. Many planting failures have resulted from a field boss encouraging higher production by root and top pruning. If a seedling has been properly handled in the nursery, no root pruning is necessary, and planting crews should be discouraged from doing so.
- 6. In terms of physiological characteristics, seedlings should be grown in ways that promote optimal carbohydrate and mineral reserves. Seedlings should be free of symptoms of mineral deficiencies and should be turgid. Weak seedlings cannot cope with physiological drought that occurs before their roots re-establish contact with soil at the planting site.
- 7. Seedling size is the most important characteristic for hardwoods. In our experience, stem caliper at the root collar should be between 10 to 13 mm and never less than 6 mm. Most nurseries do not cull seedlings during packaging. Inferior seedlings should be discarded by planting personnel and not counted as planted. The cost of bare root seedlings is low, relative to other project costs. Project managers have no economic rationale for cutting corners and skimping on quality control by planting inferior seedlings.
- 8. Seedlings suffer the cumulative insults wrought upon them from the lifting and packing operation to their shipping, handling, and field planting. Seedlings should be in transit as short a time as possible, to reduce the time they are subject to molding and desiccation. The planter should be encouraged to accept a consignment of seedlings at the nursery, in order to eliminate delays in shipment. Bags of seedlings should be transported in the shade and protected from desiccating wind and kept at 1 to 4 degrees C, making certain to avoid freezing temperatures. Initial growth reflects the care provided to seedlings at every stage of handling.

Containerized Seedlings

1

Container-grown seedlings have been successfully established in sites that are too harsh for adequate survival of bare root seedlings. They may be planted further into the growing season than can bare root seedlings. Several types of containers have evolved in nursery practice, and all have potential in wetland mitigation:

- 1. "Tubelings", also called "plugs" or "tray trees", each consisting of a tree seedling and a minimal soil mass enclosed by the root system in plastic or styrofoam containers, which may be removed before shipping.
- 2. Paper sacks or other biodegradable containers that are planted along with the seedlings.
- 3. Systems in which the container and the growth medium are one and the same, such as molded peat or wood fiber.
- 4. Gallon-sized (usually) plastic pots or bags, each with a tree from about 7 to 24 months old, which is delivered in its container and planted with its potting medium intact.

The technology for containerized stock is expanding because such stock best survives mishandling and inhospitable site conditions. However, container-grown seedlings cost several times that of bare root seedlings, are more difficult to plant, and should be limited to unsuitable sites for bare rootstock because of economic constraints.

In spite of their endurance relative to other nursery stock, containerized seedlings must be transported with extreme care in summer. Temperatures may rise above 35°C in closed trucks, and transpirational stress may be lethal to trees carried in open trucks. If containerized trees sit in the sun for a few hours before planting, transpiration may deplete all soil moisture, and their black plastic pots may absorb enough heat to kill roots. We have seen well laid plans for plantings go awry when a brief thunder shower prevented hot trucks from being unloaded. The trucks became stuck in the rainsoftened substrate so that trees could not be unloaded where they could be stored temporarily in the shade for a few hours before planting.

<u>Cuttings</u>

Certain hardwood trees lend themselves to being propagated vegetatively by rooted cuttings. Poplars, willows, sycamore, green ash, sweetgum, and several others will grow from such cuttings. Hardwood cuttings or "whips" are sections about 30-55 cm long, harvested from oneyear-old twigs in the dormant season and stored in plastic bags just above freezing until planting in the spring. Optimum whip diameters range from 8 to 13 mm.

Willow and poplar whips are safely outplanted. For other species, greater survival and early growth is achieved if cuttings are prerooted in a nursery and then handled as bare root seedlings. Normally, cuttings are planted vertically, the stem apex flush with the soil surface or with no more than 3 cm exposed, the buds pointing up. Allen and Klimas (1986) provided additional details on planting whips along shorelines.

Saplings

Small saplings that are less than three years old have occasionally been transplanted from natural forests to project sites (e.g., Cox 1987). Transplanting large saplings is often prohibitively expensive and is likely to produce mixed results on mitigation sites. Transplanted trees sometimes suffer high mortality, even if properly balled, bagged, and pruned. Saplings often fail to grow for several years because of the severe reduction in root biomass upon lifting and the interruption of optimum growing conditions that were provided in the nursery or in the undisturbed forest interior.

Seedlings planted correctly will probably grow to the same size as tree-spaded saplings in 5 years. A notable exception is cabbage palm, mature specimens of which can be successfully transplanted in moist but well aerated soils.

The most extensive use of transplanting is at two projects in Palm Beach County, Florida, where entire forests of mature cabbage palms, dahoon hollies, red maples, laurel oaks, and slash pines were tree-spaded to new locations (Posey et al. 1984).

Planting Options

From our observations throughout the region, the successful plantings are those that have had proper site preparation prior to planting, followed by surveillance after planting to insure that the post-planting maintenance activities are properly and timely implemented. For example, a season of severe weed competition without control can negate hundreds of man hours of effort.

Intensive site preparation is also essential for several reasons:

- 1. Planting and maintenance will be safer and less expensive.
- 2. Debris will not scour the planting site at flood stage.
- 3. Access to trafficking the site by foot or machinery will be easier.
- 4. Post-establishment monitoring will be facilitated.

A desirable treatment is a late growing season harrowing to control weeds and brush prior to planting and to loosen crusted or impacted soils. If fertilizers are to be applied, they should be timed with the planting effort.

The options available for tree planting are many and varied, depending on the type and size of the planting stock, the size and land form of the project site, the presence of stumps and debris, and the availability of equipment and labor. For large acreages, unrooted cuttings or seedlings can be planted expediently using continuousfurrow planting machines. Where more control of species is required, cuttings and seedlings may be planted by hand using any of a variety of dibbles, hoedads (a commercially available tree planting hoe), shovels, or other hand tools.

Planting crews can be contracted either on a negotiated fixed fee with first-year survival rates guaranteed or on a variable scale, where the price per hectare can be adjusted within a range to reflect the quality of the planting job. In either case, responsibility for quality control ultimately lies with the project manager.

When planting, the seedlings or cuttings should be put in a hole large enough to accommodate the entire root system without recurving or "J-rooting", and at a depth equal to or slightly above the root collar. Exposed roots and J-rooting reduce vigor and invite pests and disease. Seedlings should be planted erect. In our experience, hardwoods exhibit less apical dominance than conifers and may not straighten up if planted with a lean exceeding 10 percent of perpendicular. Leaning seedlings will either sprout a new leader from near ground level or die. Finally, the seedling should be heeled into the ground, firmly packing soil around the roots. A firm tug on the shoot will indicate whether or not a seedling has been properly planted.

In the Southeast, the preferred time to plant is from January to March. Seedlings should not be planted in frozen soil. A good day for planting will be cool but above freezing, with little or no wind. Seedlings should never be carried with their roots exposed. On cold or windy days, fine roots desiccate in the time required to remove the seedling from the bag and place it in the ground. On marginally acceptable days, roots should be protected in canvas planting bags or in buckets of water.

Pitfalls

The degree of success, relative to predetermined project goals, is generally proportional to the amount of on-site supervision by qualified professionals during site preparation and planting and to the frequency of monitoring during the first few months thereafter. We strongly recommend that permit conditions require competent supervision and monitoring. We have listed some grievous errors, made at forested wetland creation sites in the absence of supervisory personnel, that emphasize the importance of our recommendation:

- 1. Vigorous saplings were loaded at a nursery into open trucks and delivered to the project site dead from wind-burn and desiccation. They were planted, because nobody told the planting crew otherwise.
- 2. Potted trees were delivered on a Friday afternoon and allowed to roast in the direct summer sun before being planted dead on Monday.
- 3. Gallon-sized trees were removed from flatbottomed pots and were planted in holes dug with pointed spades. Air pockets remained beneath their root-balls and stressed or killed many saplings.
- 4. Nurseries shipped trees of the wrong species. They were planted.
- 5. Mesic trees were planted in hydric sites.
- 6. Cuttings of willows and cottonwoods were planted upside down.
- Project sites were not fenced or staked, and work crews planted up to 40 percent of their tree seedlings on adjacent land.
- 8. Gallon-sized stock was ordered without specifications for hardening and was heavily fertilized at the nursery shortly before being shipped. The tree roots continued to exploit the potting mix and did not extend into project soils. Upon the arrival of the dry season, the root systems were insufficient to obtain adequate soil moisture, and the trees suffered stress and retarded growth.
- 9. Rhizomatous turf grasses were sown as cover crops at several sites. Many or most gallonsized trees succumbed to competition within a year of being planted.

NON-ARBOREAL VEGETATION

Importance of Undergrowth

Visually, taller trees characterize forests. Most plant species in southeastern forests, though, are the herbs, shrubs, woody vines, and small trees, which collectively comprise the undergrowth. For example, of the 409 species of vascular plants recorded in one riverine forest, only 36 (8.8%) were trees and the other 373 species comprised the undergrowth (Clewell et al. 1982). Floristically, the undergrowth characterizes the forest and should be considered in forest creation projects. Otherwise, the project may become little more than a tree farm. Besides representing an important floristic element, the undergrowth contributes functional values, including wildlife food and cover (Harlow and Jones 1965), critical habitat for predacious arthropods that control insect populations (Altieri and Whitcomb 1980 and references), nutrient cycling (Bormann and Likens 1979), and soil stabilization and sediment trapping at flood stage.

Most projects tacitly assume that the undergrowth will voluntarily appear. This assumption was not supported by an extensive survey of abandoned phosphate mines, which were allowed to revegetate in a manner similar to old field succession (Florida Bureau of Geology 1980). In this survey, there were 27 sites that had been abandoned from 45 to 70 years, which:

- 1. Covered at least 20 hectares.
- 2. Contained forests with at least 20 meterssquare of basal area per hectare--all representing natural regeneration. The mean number of undergrowth plant species per stand was 63 and the maximum was only 92, many or most of them weeds and exotics that persisted on forest edges. These numbers of species pale in comparison to the abovementioned 373 undergrowth species recorded in only 4.6 hectares of an undisturbed riverine forest within the same mining district.

The purposeful introduction of undergrowth plants can be accomplished in four ways:

- 1. Direct planting (sprigging) from natural forests.
- 2. Out-planting of nursery-grown stock.
- 3. "Topsoiling" or "mulching" with topsoil from a donor forest.
- 4. Transferring blocks of forest topsoil intact with a tree spade from a donor forest. Donor forests may already be permitted for mining or other development, and the use of their topsoil represents the conservation of a resource at a replacement wetland, which would otherwise be lost.

The richness of seed banks from forest soils has been demonstrated in microplot studies (Farmer et al. 1982; Wade 1986) and in pilot plots (Clewell 1983). At one project site (Clewell 1986a), topsoil transfer was accomplished with scrapper pans and bulldozers, which thoroughly mixed the soil. Plants of many undergrowth species sprouted from this topsoil. Plants of some undergrowth species of the donor forest appeared at the project site only at the bases of trees that were transplanted with a tree spade. Apparently, not all species can be transferred successfully, unless the soil is kept intact. Undergrowth transfers that survived the harsh, exposed conditions of the project site were those planted in constantly moist or wet soil, in which tall weeds quickly grew and provided partial shade.

Once weed growth is suppressed by the initial tree canopy closure, undergrowth plants are expected to proliferate. For that reason, it is not essential to establish large numbers of undergrowth plants. Instead, we recommend that a few plants each of selected undergrowth species be evenly distributed throughout a project site. Some undergrowth species may be introduced immediately (Figure 5). Other species introductions may have to be delayed a few years, until shaded openings appear beneath thickets of larger saplings.

Topsoiling is advantageous, because pedogenic benefits accrue apart from undergrowth transfer. These benefits include the widespread introduction of mycorrhizal fungi and soil micro-fauna, as well as organic matter that enhances moisture retention, crumb structure, and cation exchange capacity. Availability of a donor site or cost considerations may necessitate spot introductions of topsoil, sprigging, or dependence on natural regeneration of undergrowth species.

A passive method of augmenting preferred species is to attract seed vectors, i.e., birds or other animals that consume seeds and pass some of them unharmed in their feces. King et al. (1985) recommended the installation of brush piles and poles (for bird perches) to attract animals to project sites. Such installations have been recently attempted, and tall dead trees were "transplanted" as bird perches at one site, much to the amusement of the work crew (J. Sampson pers. comm.). We applaud these novel approaches and hope that they prove effective. Nonetheless, we caution that brush piles could attract rabbits and cotton rats which may cause serious damage by eating tree seedlings and saplings.

POST-PLANTING MANAGEMENT

Protection

Project sites should be fenced whenever possible prior to revegetation. Unfenced sites are subject to cattle grazing, dirt bikes, RV vehicles, etc. Control of herbivores should be considered. Indirect methods of control are usually the most cost-effective. For example, weed control around young trees can discourage browsing by rodents which are reluctant to venture beyond cover. A frequently disked buffer zone around the project area will deter rodent trespass and will also provide a fire break. Large debris piles harbor a variety of pests and should be eliminated. Direct methods of herbivore control are sometimes unavoidable. For example, Louisiana foresters planted 10,000 cypress seedlings in 1988, each enclosed in a chicken wire sheath to discourage nutrias (Will Conner pers. comm.), even though such sheaths are not always effective (Conner and Toliver 1987, Conner 1988).

The insects standing by to ravage any project are legion--defoliators, borers, sapsucking insects, gall producing insects, etc. A complete discussion of them is beyond the scope of this chapter. Rather, our discussion of this potential problem is to encourage frequent vigilance, so that remedies can be applied to save plantings. Vigorous planting stock usually overcomes insect depredations.

Maintenance

A major goal of planning should be to minimize the need for maintenance activities. The value of careful planning and competent supervision of site preparation and planting in eliminating unanticipated maintenance costs and accelerating project release cannot be over-emphasized. Unlike production forestry, total removal of competition is not necessary as long as acceptable survival and resistance to climatic extremes, diseases, and pests are Intensive competition control can obtained. double or triple initial growth of planted trees. But such efforts may not be economically justified in mitigation projects. Instead. acceptable competition control can often be attained by site preparation.

Post-planting weed control, if necessary, can be achieved by mowing or disking between trees or with pre-emergent herbicides applied in circles or strips centered on trees. The most benefit, in terms of tree survival and growth, is derived from first-year weed suppression; however, substantial benefits may be accrued by a several year program of control. Herbicidal applications should be prescribed with the goals of minimizing losses of preferred undergrowth and protecting water quality.

Hardwoods are generally quite sensitive to herbicides, and extreme care should be exercised in their use. Direct contact with systemic herbicides must be avoided. Foliage and green bark must be protected. The effectiveness of preemergent chemicals is based largely on their retention in the soil above the root zone of planted stock. Heavy rains or disruption of the soil




Figure 5. Ferns and shrubs planted the previous year in a moist, semi-open site to augment preferred species distribution along reclaimed Dogleg Branch on phosphate mined land in central Florida.

profile can cause excessive leaching of herbicides into the soil, resulting in high mortality, especially in newly planted stock. Equipment must be calibrated to assure herbicidal application at recommended rates. Even if all precautions are heeded, risk of injury to young plants cannot be completely eliminated. Ultimately, it is the experience of the operator under familiar conditions that provides the best knowledge of herbicidal behavior.

The USDA, Forest Service (1988) issued detailed evaluations of several herbicides, including glyphosate, which is relatively immobilized in soil and which biodegrades rapidly. In all instances, herbicides should be applied by a licensed operator who is familiar with best management practices for using herbicides in wetlands. Other common maintenance activities include repairs to prevent erosion and sedimentation that occur within the first year or two of the project, to replant trees as needed to achieve prescribed densities of stocking, and to repair fences. Replacement trees require the same cultural care as the initial trees; otherwise, the replanting effort may fail.

Fire protection should be considered. Fire breaks may need annual harrowing. Herbicidal removal of highly flammable, noxious species may be judicious, e.g., colonies of congon grass. Manual removal of weeds by machete or weed eaters is futile and results in the inadvertent loss of at least some planted stock or other preferred vegetation.

Monitoring Functions

The reasons for monitoring are to alert the project engineer to additional project activities that may be needed and to allow agency personnel to know when a project can be released from regulatory purview. Two modes of monitoring are needed:

1. Inspection tours.

2. Quantitative sampling events.

Inspection tours allow the identification of problems as they arise, so that maintenance can be prescribed and implemented promptly. Such tours may be needed weekly for the first few weeks after final earth-moving activities in order to check for erosion and sedimentation and to make sure any water control structures and irrigation equipment are properly functioning. Thereafter, inspection tours should be made monthly until the project is released.

Quantitative sampling allows the periodic assessment of the degree to which each of the specific project goals has been achieved. These goals should be carefully developed during initial planning, before any project site activity begins. The goals should be stated in terms of success criteria that can be objectively measured by monitoring protocols.

Quantitative monitoring events should occur annually for at least the first 5 years and longer if major project activities are continuing. Quantitative monitoring may not be needed thereafter, except for the final event, which must document that all success criteria have been attained. Then the project should be released from regulatory liability.

Monitoring data should be incorporated in reports that include photos. The first report should describe the project site, list permit requirements, list success criteria, describe site preparation and initial planting activities, describe quantitative monitoring methods, and present initial monitoring data. Subsequent reports should present monitoring data and describe maintenance activities undertaken since the issuance of the previous report. Each report should evaluate monitoring data in terms of the degree of attainment of success criteria.

Reports should be made accessible to restoration professionals by deposition in the library of a research facility or institution actively involved in restoration work.

Success Criteria

The development of success criteria (performance standards) is necessarily sitespecific and depends on project goals, logistical and legal constraints, proposed land use, and the resources of the local environment. Success criteria should allow project release from regulatory purview and liability as soon as the project can withstand the stresses of the local environment (floods, droughts, etc.). That time will usually correspond with the time of initial canopy closure and should arrive within five or six years for a carefully conceived and well executed project. Thereafter, any further activities would not likely produce substantive benefit to the project or alter the inertia of seral development. If the project can no longer be significantly manipulated, then it should be released.

Intermediate operations, such as precommercial thinning, may accelerate seral development or improve timber values. These operations, though, are ancillary to successful forest establishment. They may be opted by the owner or land management agency after regulatory release, in accordance with long term land use plans. We recommend no intermediate forest practices until a bottomland hardwood forest is 20 years old because natural succession processes better dictate which tree species are better suited for a mitigation site than do project personnel.

Because of changes in agency personnel and priorities, institutional memory may not extend beyond five or six years. Thereafter, the project could become an institutional liability. Of equal importance, the owner cannot be expected to carry the costs of a project indefinitely, and a later change of ownership may complicate the interpretation of project responsibilities. For these reasons, we recommend the earliest possible release. Early release, though, demands careful project planning and critical surveillance which should be the focus of agency and owner interest during project development.

Agency personnel, who are responsible for ensuring that projects are indeed successful, are understandably reluctant to release projects without overwhelming cause. We urge careful scrutiny of existing projects with the object of testing the validity of our rationale for proposing early release.

Reference Wetlands

For marsh restoration/creation projects, reference wetlands are sometimes used as a standard for measuring particular ecosystem functions, such as providing acceptable water quality or wildlife habitat. Water quality parameters are measured. Macro-invertebrate and wildlife populations are sampled. Data are compared with reference data.

Forest projects differ from marsh projects. Trees are not planted with the object of providing immediate water quality benefits. If water quality is a potential problem at phosphate mine projects, the site is reclaimed initially as a marsh, into which trees are planted. Trees and preferred forest undergrowth will eventually and gradually assume the function of providing good water quality from marsh plantings. Figure 6 shows that process at a site where maidencane, softrush, etc., were initially introduced. Three months later, after marsh vegetation captured the site, the trees were planted. The trees will not fully assume the water quality function from marsh vegetation for at least several more years.

Most of the other functions of forested wetlands require full forest development before they can be compared with reference wetlands. For that reason, reference wetlands for forest projects are necessarily limited for functional comparisons, but they may be employed for certain vegetational comparisons, particularly preferred species composition. Forests are much more complex than marshes in terms of composition and physiognomy. With complexity comes ecosystem stability. Added stability brings with it a margin of safety in equating vegetational composition and structure with functional attributes.

We advise against the adoption of success criteria that require direct comparisons with one specific, natural, "reference" wetland, which is a specific requirement in some, recently issued permits. Climax theorists have imbued three generations of ecologists with the idea that a given environment allows little variation between pristine stands of the same community. Even though classical climax theory is outdated, its archetypal nuances stubbornly linger. A pertinent example is the presumption that relatively high similarity indices exist between any two stands of the same community. Experience dictates to the contrary. Similarity values for canopy trees were calculated for 71 pairs of stands within a mature, undisturbed, contiguous riverine forest (Clewell 1986a). Similarity values ranged from 0.04 (virtually no species in common between two sites) to 0.98 (virtually all species in common and with the same relative densities). Differences in undergrowth paralleled disparities in arboreal

composition. Inter-stand discrepancies reflected a multiplicity of stochastic events, such as accidents of dispersal (initial floristic composition phenomena) or localized effects of fire or weather-related phenomena.

Similarity indices are invalid measures of project success for several reasons, not the least of which is the disparity in similarity between natural stands and thus the subjectivity in selecting a particular reference wetland. Another reason is that natural volunteer seeding could drastically alter tree species composition and density at a project site specifically planted to match a particular reference wetland. A third reason is the disparity in seral stage between recently installed projects and indefinitely old reference stands.

In lieu of specific reference wetlands and similarity indices, we recommend a comparison of species composition at the project site with its generalized forest ecosystem, as it naturally occurs in that locality. The developing forest at the project site should fit into the gamut of variation known for that forest type. To that end, lists of preferred species are critical. The new canopy should consist only of preferred tree species. Their relative densities should approximate those in regional forests of the same type, with allowances for natural regeneration and disproportionate natural thinning.

Undergrowth plants representing a wide array of preferred species should be well distributed throughout the project site. Their frequency is more important than their density or cover initially, because they will proliferate in response to forest canopy development at the expense of the initial weed flora. For that reason, the presence of weeds and most other nonpreferred species can be ignored, unless their competition is interfering with tree establishment.

Monitoring Protocols

The only focus of a monitoring program should be to answer the specific questions posed by the success criteria. Efficient protocols should be adopted that avoid the elaboration of impressive but unessential or duplicative data. Data collection and analyses should be accomplished in ways that document trends. For these reasons, field methods should be consistent, and permanent sampling stations are preferred over the random selection of sampling points at each monitoring event.

We offer the following five recommendations for success criteria, with the understanding that these will often require modification or additions concomitant with the goals and conditions of individual projects.



Figure 6. Bayhead swamp at Hall Branch, created on reclaimed, phosphate mined land in central Florida. Pondcypress, sweetbay, popash, etc. were planted as 45 cm tall (approximately) containerized nursery stock 31 months prior to the photo. Maidencane, the profusely growing grass in the foreground, was among the marsh plants introduced at this site three months before trees were planted.

Public Law 95-87 specified additional success criteria, as discussed by Chambers and Brown (1983), for certain mine reclamation projects.

- 1. The watershed area within the same ownership shall be functioning in a manner that is consistent with project goals. For example, the watershed should be reclaimed to its approximate original grade and suitably vegetated with a cover crop prior to project initiation.
- 2. The substrate shall be stabilized and any erosion shall not greatly exceed that expected under normal circumstances in natural forests similar to that being restored or created.
- 3. There shall be a density of at least 980 potential overstory trees per hectare (400 per

acre) that are at least 2 meters tall. No hectare-sized area shall contain less than 860 trees (350 trees per acre), regardless of height. All trees shall be preferred species (as defined above) and shall have been rooted at the project site for at least 12 months. They shall include a prescribed number of species (depending on baseline information) that have a minimal density of at least 25 trees per hectare per species overall at the project site. They shall occur in proper zonation, e.g., hydric trees in wet sites.

4. There shall be an adequate representation of undergrowth species. (The specifics depend on the forest type and baseline data and must be tailored to individual projects.) At a minimum, there shall be at least 10 preferred undergrowth species in each 0.4 hectare-sized area of the project site, all represented by plants that have been rooted at the project site for at least 12 months.

5. Streams and standing water bodies shall be of sufficient water quality so as not to inhibit reforestation or interfere with the attainment of other success criteria.

For the watershed requirement, we recommend monthly readings of a few, strategically placed shallow piezometers wells and staff gauges to monitor ground and surface water in the project site and its immediate watershed. Readings can be made during monthly project tours. Without these readings, it may be difficult to determine whether or not the water balance is adequate to attain project goals.

For the substrate stability requirement, narrative descriptions and photographs will often suffice. If sedimentation threatens to be a problem, a sediment measuring protocol should be implemented.

For tree density monitoring, we recommend a suitable number of randomly selected and permanently staked transect lines that traverse the entire project site perpendicular to stream flow or radiating from the center of an isolated wetland. Trees that fall within a prescribed distance on either side of the line are tallied by species and measured for height.

Large project sites should be clearly staked into sectors, so that intra-stand variations in tree density and other parameters can be determined easily. Should tree densities fall slightly below predetermined thresholds, the potential for precocious seed production should be evaluated before additional plantings are prescribed. Oaks sometimes produce acorns five years after being planted, and maples can produce seeds profusely at that age. Three-year-old cypress trees frequently produce cones, and dahoon hollies regularly fruit in the same year in which they were planted. These young trees may augment existing densities sufficiently without additional tree plantings.

For undergrowth, a floristic list of preferred species can be made from reconnaissance within each sector.

For water quality, EPA-approved methods should be followed. Stream fauna sampling data, if required, should be interpreted in context of the stage of forest development. Streams at new project sites are not expected to exhibit faunal characteristics of shaded, detritus-driven streams within mature forests.

Water quality monitoring may need to be done only in the first and last years, unless unusual circumstances prevail. For example, if mine process water is used at project sites, it should first be tested to see if it contains petroleum derivatives or flocculants that could kill vegetation.

INFORMATION GAPS AND RESEARCH NEEDS

The silvicultural data base is extensive, and most important facts are already known with regard to planting and growing trees of key species. The Florida Institute of Phosphate Research embarked on an ambitious tree establishment program in 1988 to test the effectiveness of various nurse crops, soil amendments, cultural techniques, and competition reduction measures, and to document the extent of precocious seed production within project sites. This program should supplement the arsenal of techniques already available to forest restoration specialists. David Robertson (in Harrell 1987) called for more information on direct seeding and tubeling technology.

Besides filling gaps in sylvicultural technology, five topics of importance await consideration:

- 1. The extent and circumstances need to be documented by which natural dissemination can contribute to forest regeneration. Very little has been published that addresses that topic. Unless more is known about the potentials for volunteer seeding of trees, little can be done to exploit this natural process.
- 2. Techniques for undergrowth establishment need to be developed with species-specific precision. We have emphasized the floristic importance of the undergrowth. We have recommended limited interplanting of undergrowth species upon the untested assumption that plants of these species will eventually proliferate into a diverse, naturally occurring undergrowth. This method needs testing in a variety of forest types.
- 3. The existing data baseline needs expansion for southeastern forest types in terms of composition, form, and function. Too much of our knowledge is based on narrative evidence or on more detailed studies of sites that do not represent the geographic range of a forest type. Many ecological studies present only tree data, or they concentrate the riches of the undergrowth into a few, sterile ecological index values.
- 4. The assumption needs to be tested that functional values are directly related to species composition and forest structure. Through the extensive work of Ewell and

Odum (1984) and their many associates, we can begin to make form/function assessments for cypress domes. Other bottomland forest types await study.

5. Existing projects should be monitored rigorously, with the intention of documenting species composition and forest

LITERATURE CITED

- Allen, H.H. and C.V. Klimas. 1986. Reservoir Shoreline Revegetation Guidelines. Technical Report E-86-13, U.S. Army Engineer Waterways Experiment Station, Vicksburg, Mississippi.
- Almagro, G.A., D.F. Martin and M.J. Perez-Cruet. 1987. Pelletization of pine and oak seeds: Implications for land reclamation. <u>Florida Scientist</u> 5013-20.
- Altieri, M.A., and W.H. Whitcomb. 1980. Weed manipulation for insect pest management in corn. <u>Environmental Management</u> 4:483-489.
- Anding, G. 1988. Riparian zone management associated with reservoir projects in the Vicksburg District, p. 22-25. In C.O. Martin and H.H. Allen (Eds.), Proceedings of the U.S. Army Corps of Engineers Riparian Zone Restoration and Management Workshop 24-27 February 1986. Misc. Paper EL-88-3, U.S. Army Engineer Waterway Experiment Station, Vicksburg, Mississippi.
- Anonymous. June, 1984. Turning farmland into forests, p. 10-11. In Woodlands for Wildlife, Mississippi Dept. Wildlife Conservation.
- Anonymous. 1986. Results of oaks direct seeding are promising. <u>Tree Talk</u> 7(2):9, 11.
- Anonymous. 1988. Biocontrol mistake? Aquaphyte (Center for Aquatic Plants, University of Florida, Gainesville, Florida) 8:1-2.
- Bell, D.T. 1974. Studies on the ecology of a streamside forest: composition and distribution of vegetation beneath the tree canopy. <u>Bull. Torrey Bot. Club</u> 101:14-20.
- Best, G.R., P.M. Wallace, W.J. Dunn, and J.A. Feiertag. 1983. Enhancing ecological succession: 4. Growth, density, and species richness of forest communities established from seed on amended overburden soils, p. 377-383. In Proceedings, 1983 Symposium on Surface Mining, Hydrology, Sedimentology and Reclamation, University of Kentucky, Lexington, Kentucky.
- Bormann, F.H., and G.E. Likens. 1979. Pattern and Process in a Forested Ecosystem. Springer-Verlag, New York.
- Broadfoot, W.M., and R.M. Krinard. 1961. Growth of hardwood plantations on bottoms in loess areas. Tree Planters' Notes 48:3-8.

physiognomy with respect to age and history of project activities. In addition, the degree to which various functional services are being provided should be assessed. A monitoring team should be assembled to identify key projects throughout the Southeast and thoroughly examine them.

- Bull, H. 1949. Cypress planting in southern Louisiana. Southern Lumberman 179(2248):227-230.
- Cairns, J., Jr. 1985. Facing some awkward questions concerning rehabilitation management practices on mined lands, p. 9-17. In R.P. Brooks, D.E. Samuel, and J.B. Hill (Eds.), Wetlands and Water Management on Mine Lands. School of Forest Resources, Pennsylvania State University, State College, Pennsylvania.
- Cairns, J., Jr. 1986. Restoration, reclamation, and regeneration of degraded or destroyed ecosystems, p.465-484. In M.E. Soule (Ed.), Conservation Biology: Science of Diversity. Sinaur Publ., Ann Arbor, Michigan.

1

- Carter, A.R. 1987. Cedar restoration in the Dismal Swamp of Virginia and North Carolina, p. 323-325. In A.D. Laderman (Ed.), Atlantic White Cedar Wetlands. Westview Press, Boulder/London.
- Chambers, J.C., and R.W. Brown. 1983. Methods for Vegetation Sampling and Analysis on Revegetated Mined Lands. U.S. Department of Agriculture, Forest Service, General Technical Report INT-151.
- Clewell, A.F. 1983. Riverine forest restoration efforts on reclaimed mines at Brewster Phosphates, central Florida, p. 122-133. In D.J. Robertson (Ed.), Reclamation and the Phosphate Industry, Florida Institute of Phosphate Research, Bartow, Florida. Publ. No. 03-036-010.
- Clewell, A.F. 1985. Guide to the Vascular Plants of the Florida Panhandle. University Presses of Florida/Florida State University Press, Tallahassee, Florida.
- Clewell, A.F. 1986a. Vegetational Restoration at Dogleg and Lizard Branch Reclamation Areas, Fourth Semi-Annual Report, Autumn, 1986. Brewster Phosphates, Lakeland, Florida.
- Clewell, A.F. 1986b. Vegetational Restoration at Hall Branch Reclamation Area, Autumn, 1986. Brewster Phosphates, Lakeland, Florida.
- Clewell, A.F. 1986c. Alafia River Crossing "A" at Lonesome Mine, Statistical Report, Summer, 1986. Brewster Phosphates, Bradley, Florida.
- Clewell, A.F. 1986d. Dragline crossing "B" restoration at Lonesome Mine, Statistical Report, Summer, 1986. Brewster Phosphates, Bradley, Florida.

- Clewell, A.F. 1986e. Reforestation Trials, 6th Year Results of Bare Root Tree Seedling Establishment and the Mulching Technique for Sand Pine Scrub Restoration. Brewster Phosphates, Lakeland, Florida.
- Clewell, A.F. 1986f. Assessment of 5.75 Acres North of Old Dike at McMullen Branch Restoration Area. Brewster Phosphates, Bradley, Florida.
- Clewell, A.F. 1987. Vegetational Restoration at Hall Branch Reclamation Area, 1987 Monitoring Report. Brewster Phosphates, Lakeland, Florida.
- Clewell, A.F. 1988. Bottomland hardwood forest creation along new headwater streams, p. 404-407. In J.A. Kusler, M.L. Quammen, and G. Brooks (Eds.), National Wetland Symposium: Mitigation of Impacts and Losses. Association of State Wetland Managers, Berne, New York.
- Clewell, A.F., J.A. Goolsby and A.G. Shuey. 1982. Riverine forests of the South Prong Alafia River system, Florida. <u>Wetlands</u> 2:21-72.
- Clewell, A.F. and A.G. Shuey. 1985. Vegetational Restoration at Dogleg and Lizard Branch Reclamation Areas, Second Semi-Annual Report, Autumn, 1985. Brewster Phosphates, Bradley, Florida.
- Conner, W.H. 1988. Natural and Artificial Regeneration of Baldcypress in the Barataria and Lake Verret Basins of Louisiana. Ph.D. dissertation, Louisiana State University, Baton Rouge, Louisiana.
- Conner, W.H. and J.R. Toliver. 1987. Vexar seedling protectors did not reduce nutria damage to baldcypress seedlings. U.S. Forest Service, Tree Planters Notes 38(3): 26-29.
- Conner, W.H., J.R. Toliver, and F.H. Sklar. 1986. Natural regeneration of baldcypress (<u>Taxodium</u> <u>distichum</u> [L.] Rich.) in a Louisiana Swamp. Forest Ecology and Management 14:305-317.
- Cowardin, L.M., V. Carter, F.C. Golet, and E.T. LaRoe. 1979. Classification of Wetland and Deepwater Habitats of the United States. U.S. Fish and Wildlife Service, FWS/OBS-79/31.
- Cox, R.M. 1987. Revegetation projects in Orlando lakes. Aquaphyte (Center for Aquatic Plants, University of Florida, Gainesville, Florida) 7:15.
- Cross, E.A., F.C. Gabrielson, and D.K. Bradshaw. 1981. Some effects of vegetative competition and fertilizer on growth, survival, and tip moth damage in loblolly pine planted on alkaline shale surface mine spoil, p. 59-63. In Proceedings, 1981 Symposium on Surface Mining, Hydrology, Sedimentology and Reclamation, University of Kentucky, Lexington, Kentucky.
- Ericson, W.A. and J. Mills. 1986. Florida's nonmandatory reclamation of phosphate lands, current regulations and their implementation, p. 191-196. In Proceedings 1986 National Symposium on Mining, Hydrology, Sedimentology, and Reclamation, University of Kentucky, Lexington, Kentucky.
- Erwin, K.L. 1985. Fort Green Reclamation Project, Third Annual Report, 1985. Agrico Chemical Company, Mulberry, Florida.

- Erwin, K.L., G.R. Best, W.J. Dunn, and P.M. Wallace. 1985. Marsh and forested wetland reclamation of a central Florida phosphate mine. <u>Wetlands</u> 4:87-104.
- Ewel, J.J., D.S. Ojima, D.A. Karl, and W.F. DeBusk. 1982. Schinus in Successional Ecosystems of Everglades National Park. Report T-676, South Florida Research Center, Everglades National Park, Homestead, Florida.
- Ewel, K.C. and H.T. Odum (Eds.), 1984. Cypress Swamps. University Presses of Florida/University of Florida Press, Gainesville, Florida.
- Farmer, R.E., Jr., M. Cunningham, and M.A. Barnhill. 1982. First-year development of plant communities originating from forest topsoils placed on southern Appalachian minesoils. <u>J. Applied Ecology</u> 19:283-294.
- Fisher, R.F. and F. Adrian. 1981. Bahia grass impairs slash pine seedling growth. <u>Tree Planters' Notes</u> (1):19-21.
- Florida Bureau of Geology. 1980. Evaluation of Pre-July 1, 1975 Disturbed Phosphate Lands, Appendix F. Florida Department of Natural Resources, Tallahassee, Florida.
- Gunderson, L.H. 1984. Regeneration of cypress in logged and burned strands of Corkscrew Swamp Sanctuary, Florida, p. 349-357. In K.C. Ewel and H.T. Odum (Eds.), Cypress Swamps. University of Florida Press, Gainesville, Florida.
- Gurr & Associates, Inc. 1986. 1986 Annual Report, Wetlands Vegetation Monitoring, Mobil's Stream Reclamation Projects. Mobil Mining and Minerals Company, Nichols, Florida.
- Harlow, R.F. and F.K. Jones. 1965. The White-Tailed Deer in Florida. Technical Bulletin No. 9, Florida Game and Fresh Water Fish Commission, Tallahassee, Florida.
- Harrell, J.B. 1987. The Development of Techniques for the Use of Trees in the Reclamation of Phosphate Lands, Final Report. Florida Institute of Phosphate Research, Bartow, Florida, Publication No. 03-001-049.
- Harris, S.A. 1985. Sportsmen's paradise regained. Louisiana Conservationist 37(5):24-25.
- Haynes, R.J. 1984. Summary of wetlands reestablishment on surface-mined lands in Florida, p. 357-362. In Proceedings, 1984 Symposium on Surface Mining, Hydrology, Sedimentology, and Reclamation, University of Kentucky, Lexington, Kentucky.
- Haynes, R.J., J.A. Allen, and E.C. Pendleton. 1988. Reestablishment of Bottomland Hardwood Forests on Disturbed Sites: An Annotated Bibliography. U.S. Fish and Wildlife Service, Biological Report 88(42).
- Haynes, R.J. and L. Moore. 1988. Reestablishment of bottomland hardwoods within national wildlife refuges in the Southeast, p. 95-103. In J. Zelazny and J.S. Feierabend (Eds.), Increasing Our Wetland Resources. National Wildlife Federation, Washington, D.C.

- Holland, L.J., and L.B. Phelps. 1986. Topsoil compaction during reclamation: field studies, p. 55-62. In Proceedings 1986 National Symposium on Mining, Hydrology, Sedimentology, and Reclamation, University of Kentucky, Lexington, Kentucky.
- Johnson, R.L. and R.M. Krinard. 1985a. Oak Seeding on an Adverse Field Site. U.S. Department of Agriculture, Forest Service, Research Note SO-319.
- Johnson, R.L. and R.M. Krinard. 1985b. Regeneration of oaks by direct seeding, p. 56-65. In Proceedings, Third Symposium of Southeastern Hardwoods. U.S.
 Department of Agriculture, Forest Service, Southern Forest Experiment Station, New Orleans, Louisiana.
- Kay, C.A.R., A.F. Clewell, and E.W. Ashler. 1978. Vegetative cover in a fallow field: response to season of soil disturbance. <u>Bulletin Torrey Botanical Club</u> 105:143-147.
- King, T., R. Stout, and T. Gilbert. 1985. Habitat Reclamation Guidelines, a Series of Recommendations for Fish and Wildlife Habitat Enhancement on Phosphate Mined Land and Other Disturbed Sites. Florida Game and Fresh Water Fish Commission, Bartow, Florida.
- Klemp, M.T., J.L. Torbert, J.A. Burger, and S.H. Schoenholtz. 1986. The effect of fertilization and chemical weed control on the growth of three pine species on an abandoned bench and return-to-contour site in southwestern Virginia, p. 77-81. In Proceedings, 1986 Symposium on Surface Mining, Hydrology, Sedimentology, and Reclamation, University of Kentucky, Lexington, Kentucky.
- Kormanik, P.P. and R.C. Schultz. 1985. Significance of Sewage Sludge Amendments to Borrow Pit Reclamation with Sweetgum and Fescue. U.S. Department of Agriculture, Forest Service, Southeastern Forest Experiment Station, Research Note SE-329.
- Krinard, R.M. and R.L. Johnson. 1976. 21-year Growth and Development of Baldcypress Planted on a Flood-Prone Site. U.S. Department of Agriculture, Forest Service, Research Note SO-217.
- Krinard, R.M., and H.E. Kennedy, Jr. 1987. Fifteen-Year Growth of Six Planted Hardwood Species on Sharkey Clay Soil. U.S. Department of Agriculture, Forest Service, Research Note SO-336.
- Kurz, H. 1944. Secondary forest succession in the Tallahassee Red Hills. Proceedings Florida Academy of <u>Science</u> 7:1-100.
- Lea, R. 1988. Forest management impacts on bottomland hardwoods, p. 156-158. In J.A. Kusler, M.L. Quammen, and G. Brooks (Eds.), National Wetland Symposium: Mitigation of Impacts and Losses. Association of State Wetland Managers, Berne, New York.
- Lee, C.R., J.G. Skogerboe, D.L. Brannon, J.W. Linkinhoker, and S.P. Faulkner. 1983. Vegetative restoration of pyritic soils, p. 271-274. In Proceedings, 1983 Symposium on Surface Mining, Hydrology, Sedimentology and Reclamation, University of Kentucky, Lexington, Kentucky.

- Little, E.L., Jr. 1979. Checklist of United States Trees (Native and Naturalized). U.S. Department of Agriculture, Forest Service, Agricultural Handbook No. 541.
- Lyle, E.S., Jr. 1987. Surface Mine Reclamation Manual. Elsevier Science Publishing Co., Inc., New York.
- Malac, B.F. and R.D. Heeren. 1979. Hardwood plantation management. <u>So. J. Applied For.</u> 3(1): 3-6.
- Marion, W.R. 1986. Phosphate Mining: Regulations, Reclamation and Revegetation. Florida Institute of Phosphate Research, Bartow, Florida, Publ. No. 03-043-040.
- Miller, H.A., J.G. Sampson, and C.S. Lotspeich. 1985. Wetlands reclamation using sand-clay mix from phosphate mines, p. 193-200. In F.J. Webb (Ed.) 1985, Proceedings of the 12th Annual Conference on Wetland Restoration and Creation, Hillsborough Community College, Tampa, Florida.
- Mitsch, W.J. and J.G. Gosselink. 1986. Wetlands. Van Nostrand Reinhold Co., New York.
- Moore, W.H. 1980. Survival and Growth of Oaks Planted for Wildlife in the Flatwoods. U.S. Department of Agriculture, Forest Service, Research Note SE-286.
- Peters, M.A. and E. Holcombe. 1951. Bottomland cypress planting recommended for flooded areas by soil conservationists. <u>Forests and People</u> 1(2): 18, 32-33.
- Posey, D.M., Jr., D.C. Goforth, and P. Painter. 1984. Ravenwood shellrock mine: wetland and upland restoration and creation, p. 127-134. In F.J. Webb (Ed.), 1984 Proceedings, 11th Annual Conference on Wetland Restoration and Creation, Hillsborough Community College, Tampa, Florida.
- Powell, J.L., R.B. Gray, J.B. Ellis, D. Williamson, and R.I. Barnhisel. 1986. Successful reforestation by use of large-sized and high-quality native hardwood planting stocks, p. 169-172. In Proceedings, 1986 National Meeting, American Society for Surface Mining and Reclamation, Jackson, Mississippi.
- Rice, C.W., R.I. Barnhisel, and J.L. Powell. 1982. The establishment of loblolly pine (<u>Pinus taeda</u> L.) seedlings on mined land with <u>Pistolithus tinctorius</u> ectomycorrhizae, p. 527-234. In Proceedings, 1982 Symposium on Surface Mining Hydrology, Sedimentation and Reclamation, University of Kentucky, Lexington, Kentucky.
- Robertson, D.J. 1984. Sink Branch: Stream relocation and forested wetland reclamation by the Florida phosphate industry, p. 135-151. In F.J. Webb (Ed.), Proceedings, Eleventh Annual Conference on Wetland Restoration and Creation, Hillsborough Community College, Tampa, Florida.
- Robertson, D.J. 1985. Freshwater Wetland Reclamation in Florida, an Overview. Florida Institute of Phosphate Research, Bartow, Florida.

- Ruesch, K.J. 1983. A Survey of Wetland Reclamation Projects in the Florida Phosphate Industry. Florida Institute of Phosphate Research, Bartow, Florida, Publ. No. 03-019-011.
 - Rushton, B.T. 1983. Examples of natural wetland succession as a reclamation alternative. In D.J. Robertson (Ed.), Reclamation and the Phosphate Industry, Florida Institute of Phosphate Research, Bartow, Florida, Publ. No. 03-036-010.
 - Schoenholtz, S.H., J.L. Torbert, and J.A. Burger. 1986. Factors affecting seedling ectomycorrhizae on reclaimed surface mines in Virginia, p. 89-93. In Proceedings, 1986 Symposium on Mining, Hydrology, Sedimentology and Reclamation, University of Kentucky, Lexington, Kentucky.
 - Sharitz, R.R. and L.C. Lee. 1985. Recovery processes in southeastern riverine wetlands, p. 499-501. In Riparian Ecosystems and Their Management: Reconciling Conflicting Uses. U.S. Department of Agriculture, Forest Service Report RM-120.
 - Silker, T.H. 1948. Planting of water-tolerant trees along margins of fluctuating-level reservoirs. <u>Iowa State</u> <u>Journal of Science</u> 22: 431-447.
 - Starnes, L.B. 1985. Aquatic community response to techniques utilized to reclaim eastern U.S. coal surface mine-impacted streams, p. 193-222. In J.A. Gore (Ed.), The Restoration of Rivers and Streams, Theories and Experience. Butterworth Publishers, Boston.
 - Stubblefield, G.W., III. 1984. Patterns of Geographic Variation in Sweetgum in the Southern United States. Doctoral Thesis, North Carolina State University, Raleigh, North Carolina.
 - Tackett, E.M. and D.H. Graves. 1979. Direct-seeding of commercial trees on surface-mine spoil, p. 209-212. In Proceedings, 1979 Symposium on Surface Mining, Hydrology, Sedimentology and Reclamation, University of Kentucky, Lexington, Kentucky.
 - Tackett, E.M. and D.H. Graves. 1983. Evaluation of direct-seeding of tree species on surface mine spoils after five years, p. 437-441. In Proceedings, 1983 Symposium on Surface Mining, Hydrology, Sedimentology and Reclamation, University of Kentucky, Lexington, Kentucky.
 - Teskey, R.O., and T.M. Hinkley. 1977. Impact of Water Level Changes on Woody Riparian Wetland Communities. Volume II: Southern Forest Region. U.S. Fish and Wildlife Service, FWS/OBS-77/59.
 - Thompson, R.L., W.G. Vogel, G.L. Wade, and B.L. Rafaill. 1986. Development of natural and planted vegetation on surface mines in southeastern Kentucky, p. 145-153. In Proceedings, National Meeting, American Society for Surface Mining and Reclamation, Jackson, Mississippi.
- Toliver, J.R. 1986-1987. Survival and growth of hardwoods planted on abandoned fields. <u>Louisiana</u> <u>Agriculture</u> 29(2):10-1.

- U.S. Department of Agriculture, Forest Service. 1988. Vegetation Management in the Coastal Plain/ Piedmont, Appendix A. Management Bulletin R8-MB 15, Atlanta, Georgia.
- Vogel, W.G. 1980. Revegetating surface-mined lands with herbaceous and woody species together, p. 117-126. In Trees for Reclamation. U.S. Department of Agriculture, Forest Service, General Technical Report NE-61.
- Wade, G.L. 1986. Forest topsoil seed banks for introducing native species in eastern surface-mine reclamation, p. 155-164. In J. Harper and B. Plass (Eds.), Proceedings, 1986 National Meeting, American Society for Surface Mining and Reclamation, Jackson, Mississippi.
- Waldrop, T.A., E.R. Buckner, and A.E. Houston. 1982. Suitable trees for the bottomlands, p. 157-160. In E.P. Jones, Jr. (Ed.), Proceedings, Second Biennial Southern Silvicultural Research Conference, Atlanta, Georgia.
- Wallace, P.M. and G.R. Best. 1983. Enhancing ecological succession: 6. Succession of vegetation, soils and mycorrhizal fungi following strip mining for phosphate, p. 385-394. In Proceedings, 1983 Symposium on Surface Mining, Hydrology, Sedimentology and Reclamation, University of Kentucky, Lexington, Kentucky.
- Wallace, P.M., G.R. Best, J.A. Feiertag and K.M. Kervin. 1984. Mycorrhizae enhance growth of sweetgum (Liquidambar styraciflua) in phosphate mined overburden soils. In Proceedings, 1984 Symposium on Surface Mining, Hydrology, Sedimentology and Reclamation, University of Kentucky, Lexington, Kentucky.
- Wein, G.R., S. Kroeger, and G.J. Pierce. 1987. Lacustrine vegetation establishment within a cooling reservoir, p. 206-216. In F.J. Webb (Ed.), 1987 Proceedings of the 14th Annual Conference on Wetland Restoration and Creation. Hillsborough Community College, Tampa, Florida.
- Wharton, C.H., W.M. Kitchens, E.C. Pendleton, and T.W. Sipe. 1982. The Ecology of Bottomland Hardwood Swamps of the Southeast: A Community Profile. U.S. Fish & Wildlife Service, FWS/OBS-81/37.
- Williams, R.D., and S.H. Hanks. 1976. Hardwood Nurseryman's Guide. U.S. Department of Agriculture, Forest Service. Agricultural Handbook No. 473.
- Wittwer, R.F., S.B. Carpenter, and D.H. Graves. 1981. Survival and growth of oaks and Virginia pine three years after direct seeding on mine spoils, p. 1-4. In Proceedings, Symposium on Surface Mining, Hydrology, Sedimentology and Reclamation, University of Kentucky, Lexington, Kentucky.
- Wolf, R.B., L.C. Lee, and R.R. Sharitz. 1986. Wetland creation and restoration in the United States from 1970 to 1985: an annotated bibliography. <u>Wetlands</u> 6(1):1-88.

APPENDIX I: COMMON AND SCIENTIFIC PLANT NAMES

Scientific equivalents of common names used in this chapter are listed below. Authorities for scientific names and sources of common names are from Clewell (1985) and Little (1979).

Common Name Bahia grass Baldcypress Blackberries Black Locust Box Elder **Brazilian Peppertree** Broomsedge Bulrush Bermuda grass Cabbage Palm Cane Cattails Chinaberry Cogongrass Cottonwood, Eastern Cottonwood, Swamp Dahoon Holly Dog Fennel Elm European Alder Fetterbush Gallberry **Giant Ragweed** Grapes Green Ash Greenbriers Ground Nut Hempvine Honeysuckle **Johnsongrass** Kudzu

Scientific Name Paspalum notatum Taxodium distichum Rubus spp. Robinia pseudoacacia Acer negundo Schinus terebinthifolius Andropogon glomeratus, A. virginicus Scirpus spp. Cvnodon dactvlon Sabal palmetto Arundinaria gigantea Typha spp. Melia azedarach Imperata cylindrica Populus deltoides Populus heterophylla <u>Ilex cassine</u> Eupatorium capillifolium Ulmus spp. Alnus glutinosa Lvonia lucida <u>Ilex glabra</u> Ambrosia trifida Vitis spp. Fraxinus pennsylvanica Smilax spp. Apios americana Mikania spp. Lonicera spp. Sorghum halepense Pueraria lobata

Loblolly Bay Maidencane Millet Morning-glory Oak, Cherrybark Laurel Live Nuttall Overcup Water Willow **Ogeechee Tupelo** Pennywort Pickerelweed Pond Pine Pondcypress Primrose Willow Red Maple Ryegrass, Winter **River Birch** Saltbush Slash Pine Softrush Southern Magnolia Spikerush Spruce Pine Swamp Tupelo Sweetbay Sweetgum Sweet-Pecan Sycamore Water Hickory Water Tupelo Wax Myrtle White Cedar Willow

Gordonia lasianthus Panicum hemitomon Brachiaria ramosa Convolvulaceae spp. Quercus falcata var. pagodifolia Quercus laurifolia Quercus virginiana Quercus nuttallii Quercus lyrata Quercus nigra Quercus phellos Nyssa ogeche Hydrocotyle spp. Pontederia cordata Pinus serotina Taxodium ascendens Ludwigia peruviana Acer rubrum Lolium perenne <u>Betula nigra</u> Baccharis halimifolia Pinus elliottii Juncus effusus Magnolia grandiflora Eleocharis spp. Pinus glabra Nyssa biflora Magnolia virginiana Liquidambar styraciflua Carva illinoensis Platanus occidentalis Carva aquatica Nyssa aquatica Myrica cerifera Chamaecvparis thvoides <u>Salix caroliniana</u>

Tall Fescue

Titi

Festuca arundinacea

<u>Cyrilla racemiflora</u> or <u>Cliftonia monophylla</u>

APPENDIX II: CHECKLIST FOR PERMITTING PERSONNEL

This checklist is designed to flag those issues that should be addressed in permit applications. For elaboration, see Clewell (1988).

Pe	Personnel		No
1.	Have appropriate skilled professionals prepared the project plan?	_	
2.	Will they provide on-site supervision of site-preparation and planting? Of monitoring?		
Fo	rest Type To Be Created/Restored		
1.	Does the forest type occur locally?	_	
2.	Is there adequate baseline data to plan project goals (species composition, tree relative densities, data on water tables, stream flows, soil conditions, topography)?		
3.	Is there a source of the necessary plant materials to install this project?		
4.	What is the proposed land use after project release? Is it consistent with project goals? Will the released project be protected indefinitely?		_
Pr	piect Siting		
1.	Does the soil or substrate on the site have the properties to support the vegetation targeted for restoration or creation?	_	
2.	Does the proposed project conform to existing topographical and hydrological conditions?	_	·
3.	Will the project be connected hydrologically with natural waters if it is advantageous to do so?		
4.	Are there any off-site constraints, such as watershed obstructions, recent or proposed drainage plans, asynchronous or thermal discharges up stream?	. —	_
5.	Is there any regional development plan which may affect siting?	·	_
6.	Is an adequate buffer included to isolate and protect the project, if needed?		
7.	Will the site be fenced or staked?		_
8.	Will the water quality be adequate to support the project biota?	·	
9.	Has natural regeneration been considered? Are seed walls sufficiently close to the project, or will flood waters bearing seeds reach the project?		
Sit	e Preparation		
1.	Is there a need for, and provisions to, manipulate hydrology early in the project (weirs, other control structures)?		
2.	Will slopes be contoured to minimize erosion? If not, are there provisions to prevent erosion (berms, cover crops, etc.)?		
3.	Will stream channels be designed to minimize erosion and encourage meandering? (Deflectors, sprigging stoloniferous plants, engineering		

options, etc.).

			Yes	No		
	4.	Will irrigation be needed initially? If so, how will it be provided?	—	_		
. 1	5.	Are there any noxious plants on site that should be removed, such as rhizomatous grasses, vines, or exotics?				
		Are the soils adequate in terms of fertility, rooting volume, bulk density, crusting, or will conditioning be needed (subsoil ripping, pH adjustment, amendments of fertilizers or leguminous cover crops, incorporation of organic matter, etc.)?				
	7.	If sludge is to be used as a soil amendment, have appropriate permits been obtained?				
	8.	Will topsoil be conserved? If so, can it be spread on the project site without prior stockpiling, to conserve its seed bank and other propagules?	_	<u> </u>		
	Pr	oject Installation				
	1.	Will a competent supervisor be on-site at all times during final grading and vegetation planting?	_			
	2.	Will there be provisions to harden nursery stock before delivery in terms of reduced fertilization and watering?				
	3.	Is there sufficient lead time to contract-grow trees?	*****	-		
	4.	Will trees be delivered for planting at the appropriate time?				
	5.	Is the growing stock (seeds, bare root seedlings, tubelings, etc.) appropriate for the site conditions in terms of adequate moisture and competition from cover crops or weeds?	_			
	6.	Are there provisions for introducing preferred undergrowth species?	_	_		
	Maintenance					
	1.	Does the site plan allow for unanticipated maintenance activities during the first 2 years, in terms of erosion control, sediment removal, and replanting of trees or other plant materials that did not survive?				
	2.	Are there strategies for minimizing competition from noxious species, such as specific site-preparation activities, nurse crops, or rapid tree-growing regimes? If not, are there provisions for weed removal?	_	_		
	Mo	onitoring				
	1.	Have adequate success criteria been drafted that pertain to project goals?		_		
	2.	Has a monitoring protocol been devised that answers questions posed by the success criteria?	_	_		
	3.	Will groundwater piezometers be installed and staff gauges be placed in water bodies, so that monthly water levels can be monitored?	_	_		
	4.	Will there be sufficient inspection tours to allow for necessary maintenance or remedial activities?	_	_		
	5.	Will reports be submitted and made publicly available?		_		

APPENDIX III: RECOMMENDED READING

Personnel responsible for evaluating permit applications should be familiar with the wetland communities proposed for creation/restoration. There are amazingly few, adequate descriptions of southeastern fresh water wetlands. Perhaps the initial choices would be the works of Mitsch and Gosselink (1986) and Wharton et al. (1982).

Forested wetland creation/mitigation is such a new field that no appropriate texts are available

that comprehensively introduce this topic. Several references for coal mine reclamation provide a feel for the kinds of activities required for forested projects. The recent text by Lyle (1987) would be suitable. The only other suggestion we have would be to review recent symposium volumes, such as the National Symposia on Surface Mining, Hydrology, Sedimentology and Reclamation, sponsored by the University of Kentucky.

FRESHWATER MARSH CREATION AND RESTORATION IN THE SOUTHEAST

Kevin L. Erwin Kevin. L. Erwin Consulting Ecologist, Inc.

ABSTRACT. Freshwater marsh habitat has been created or restored in the southeast to mitigate the environmental impacts associated with development activity and to provide enhancement of water quality. These projects vary in size, design, and function, and are inadequately discussed in the literature. There is a question of whether agency-mandated mitigation projects have actually been implemented and to what extent these created freshwater marshes are providing the desired wetland functions.

Key elements to successfully constructing a functional freshwater marsh system include: (1) realistic goals and measurable success criteria; (2) proper pre-construction design evaluation including a hydrological analysis; (3) contour design; (4) construction technique; (5) proper water quality; (6) compatibility of adjacent existing and future land uses; (7) appropriate substrate characteristics; (8) re-vegetation techniques; (9) re-introduction of fauna; (10) upland buffers and protective structures; (11) supervision by an experienced professional; (12) post-construction long term management plan; and (13) monitoring and reporting criteria.

The monitoring required must be adequate in scope to determine the success or failure to meet project goals. A typical monitoring plan for a created freshwater marsh should include: (1) a postconstruction, pre-planting survey of project contours and elevations; (2) ground and surface water elevation data collection; (3) water quality data collection; (4) biological monitoring including, but not limited to, fish and macroinvertebrate data collection; (5) evaluation of vegetation species diversity, percent cover, and frequency; and (6) wildlife utilization.

Critical information gaps and research needs can be divided into the following categories: (1) site selection and design; (2) project construction techniques; (3) comparative studies of the biological communities and processes in created and natural systems; and (4) the role of uplands and transitional habitats.

INTRODUCTION

In preparing this chapter, a search was conducted for documentation of nonforested, interior, freshwater wetland projects across the Southeast United States. From the distribution of reports in the literature and a lack of response to a questionnaire widely distributed to regulatory agencies, consultants and scientists, it may be concluded that most of the marsh creation and restoration projects have occurred within the State of Florida. This is not to say that freshwater marsh creation and restoration projects do not exist elsewhere within the region, but they were not brought to the attention of this reviewer.

. 3

> The search revealed that a majority of projects were started in the mid 1970's. They consist primarily of enforcement-related restoration projects and development-related mitigation. Enforcement-related projects usually occur as a result of unauthorized activity in a wetland. Restoration is required to rehabilitate the habitat and, presumably, related wetland functions.

Development projects involving mitigation include: residential developments; surface mining; and highway, marina, and dock construction. Wetland creation or enhancement is often required where these activities are expected to result in adverse alteration of a wetland. The intended result is no net loss of habitat and functions.

Another type of project resulting in wetland creation deals with utilization of the created habitat for stormwater runoff or treated domestic waste effluent. Wetland creation projects for stormwater treatment are usually associated with construction of impervious surfaces such as parking lots and highways. The ability of some wetlands to provide treatment of polluted surface water and secondary or tertiary treated domestic waste effluent is well documented in the literature citations (Richardson et al. 1978, Kadlec 1979, Kadlec and Tilton 1979, Tilton and Kadlec 1979; Ewel 1976, Ewel and Odum 1978, 1979, 1984, Spangler et al. 1977, Fetter et al. 1978). Marshes are also being created as detention areas within impacted rural landscapes. Farmland in Florida is rapidly being converted to development. Natural water detention and flow/drainage areas are often non-existent on these lands in the amounts and locations required for development, and developers are planning to create wetlands for these purposes. The same methods used to create wetlands on reclaimed phosphate mines (discussed later) are readily adaptable. Several of these wetland drainage systems should be operational in the next few years and, if properly designed and monitored, should reveal new information on wetland creation techniques and values.

Many acres of wetlands are also being built within the water storage areas of new citrus groves in south and central Florida to offset the drainage impacts on wetlands within the groves. Wetlands have several attributes that cause them to have major influences on chemicals that flow through them (Sather and Smith, 1984). The need for water quality enhancement combined with the loss of wetland habitats and the regulatory agencies' reluctance to utilize natural wetland systems, has led to the construction of marshes for these purposes.

Finally, wetlands are often created simply as a result of construction activity.

The vast majority of these marsh creation and restoration projects have been undertaken as a result of regulatory permit conditions. Very few projects utilizing scientific experimental designs have been undertaken to date. Projects described in the special conditions of a permit are often poorly designed or lack sufficient detail so that from the beginning they are probably doomed to failure. These projects are often designed through negotiation between an applicant and the regulatory agency, resulting in a compromise which may not establish reasonable goals or require any monitoring that would provide a reviewer with the documentation needed to determine the success or failure of the project. Race and Christie (1982) reviewed mitigation projects involving wetland creation and questioned the effectiveness of artificially created marshes to provide biological and hydrological functions and societal values of natural marshes. Quammen (1986) notes that several subsequent studies following that of Race and Christie have evaluated whether agencymandated mitigation projects have actually been implemented. Few have evaluated how well the artificial marshes are functioning. A matter of great concern is the apparent lack of follow-up on these permitted projects. To remedy this problem, this reviewer suggests that in the future, a list of all projects be compiled by regulatory agencies and certain projects selected for a periodic evaluation. Such a process would, at the very least, provide some useful information regarding the science of restoration and creation, and reveal any inadequacies of project design and monitoring. Figure 1 is a suggested format for the tracking of wetland mitigation projects.

WETLAND TYPES

Freshwater marshes in the southeast are a very diverse group of habitats. They are all dominated by sedges and grasses which are adapted to saturated soil conditions. Otherwise, marshes differ in their hydrology, geologic origin, and size. This discussion addresses all marshes that are located inland and upstream of tidal influence. The term marsh in this chapter will also be used to characterize the following habitat types (Mitsch & Gosselink 1986) which for the purposes of this discussion contain more similarities than significant differences:

Bog

A peat accumulating wetland that has no significant inflows or outflows and supports acidophilic mosses, particularly sphagnum.

Fen

A peat accumulating wetland that receives some drainage from surrounding mineral soil and usually supports marsh-like vegetation.

Peatland

A generic term for any wetland that

accumulates partially decayed plant matter.

Wet prairie Similar to marsh. Reed swamp Marsh dominated by <u>Phragmites</u> (common reed). Wet meadow Grassland with waterlogged soil

near the surface, but without standing water for most of the year.

An elongated marsh often bisected by a creek with slowly flowing surface water.

Pot hole Shallow marsh-like pond.

A term used in the Southwest United States for a marsh-like pond similar to a pothole, but with a different geologic origin.

A thorough description and history of wetland definition, classification, and inventory, including

Slough

Playa

Projects				Wetland Mitigation	
Permit #:	29 s.		· · · · · · · · · · · · · · · · · · ·		
County/State:		Reviewe	r:		
Description of Wetlar	nd Type:				
Acres Destroyed:		Acres Created:		an a	
		Acres Enhanced:			
			d Compensation:		
s.					
•					
-					
-		Estimated Cost: .			
		Deadline			
Estimated Completio	n:				
-		ervisor:			
		Phone: _			
Comments:					
	R	Monitoring and Manageme	nt		
Plan Rec'd:	1.5.2	Approve			
		Monitoring Cont			
		-	Sampling Mehods:		
·····		• •		······································	
Date Reports Due:	· · · · · · · · · · · · · · · · · · ·	Baseline	e Req'd: Y/N		
Date Received:					
Report:					
#1 Initial/Baseline R	ec'd:				
#2 Due:	Rec'd:	#6 Due:	Rec'd:		
#3 Due:	Rec'd:	#7 Due:	Rec'd:	·	
#4 Due:	Rec'd:	#8 Due:	Rec'd:		
#5 Due:	Rec'd:	#9 Due:	Rec'd:		
#10 Due:	Rec'd:				
Data Ingnastad		Reviewer:			

	· · · · · · · · · · · · · · · · · · ·	· · · · · · · · · · · · · · · · · · ·			

Figure 1. A form for tracking wetland mitigation projects.

the use of these terms, can be found in Mitsch and Gosselink (1986).

Five basic types of nonforested, interior, freshwater wetlands or marshes are found in the southeast:

Riverine Those associated with shoreline fringes of non-tidal streams and rivers.

Isolated Marshes completely surrounded by upland habitat.

Headwater systems or seepage zones

Marshes formed as a result of ground water seepage exposed at the base of a upland recharge zone where soils are often saturated but inundation may be infrequent.

Slough or flow-way systems

Broad, shallow, slow flowing systems such as the Florida Everglades.

Lake fringe

Marshes common to the shorelines and shallow interior zones of lakes. The types of marshes described above reflect tremendous diversity in both geomorphology and physiognomy. Species richness and diversity often range widely depending on the geomorphology or zonation (vegetation) of a particular system, its hydrology, and the extent of human induced or natural perturbation.

Most of our wetlands, including marshes, have been altered by human influence, mostly in the form of direct impacts of habitat development such as dredge and fill related activity, or hydraulic manipulation resulting in altered hydroperiods. As the high, well-drained, upland sites, historically preferred for development activities, become scarce, greater pressure will be put on wetlands. The transitional areas will be affected most with perhaps greater damage resulting via destruction of adjacent upland habitat (Figure 2). Many of those wetlands preserved within the developed areas of the region should be considered urbanized wetland systems. Because of the urban related impacts on the system's hydrology, the wetlands are currently undergoing significant changes in character and function. In the future this will lead to significant alteration of those systems and, perhaps, a complete loss of their preferred values such as wildlife habitat.

KEY FUNCTIONS PERFORMED

As different as inland marshes are with regard to physiognomy and geomorphology, the basic functions and values attributable to these habitat types are generally similar. The Federal Highway Administration's wetland functional assessment methodology recognizes eleven wetland functions (Adamus 1983): groundwater recharge, groundwater discharge, flood storage, shoreline anchoring, sediment trapping, nutrient retention, food chain support, fishery habitat, wildlife habitat,

active recreation, and passive recreation and heritage. Inland marshes can perform all of these functions (depending upon the circumstances).

These functions are described in the proceedings of a national symposium on wetlands held in 1978 (Greeson, Clark, and Clark 1979) and in Reppert et al. 1979, Larson 1982, Adamus 1983, Sather and Smith 1984, Gosselink 1984, Mitsch and Gosselink 1986, and Kusler and Riexinger 1985.

THE EXTENT TO WHICH CREATION/RESTORATION HAS OCCURRED

GENERAL REASONS FOR MARSH CREATION OR RESTORATION

As noted above, marsh creation and restoration in the Southeast has occurred primarily as a result of a permit condition in response to a need for enhancement or mitigation such as: mitigation under Section 404, reclamation under the Surface Mining Act, or as mitigation for dredge and fill activity permitted by local or state government, e.g., under Chapter 17-4 of the Florida Administrative Code and Henderson Wetlands Act of the State of Florida. The largest and more thoroughly documented projects have been undertaken as a result of surface mining in Florida. The Florida Department of Natural Resources requires reclamation of similar habitat as a permit condition for all surface mining activity.

Two of the largest wetland public works projects currently underway are the Kissimmee River and Everglades restoration projects. Each of

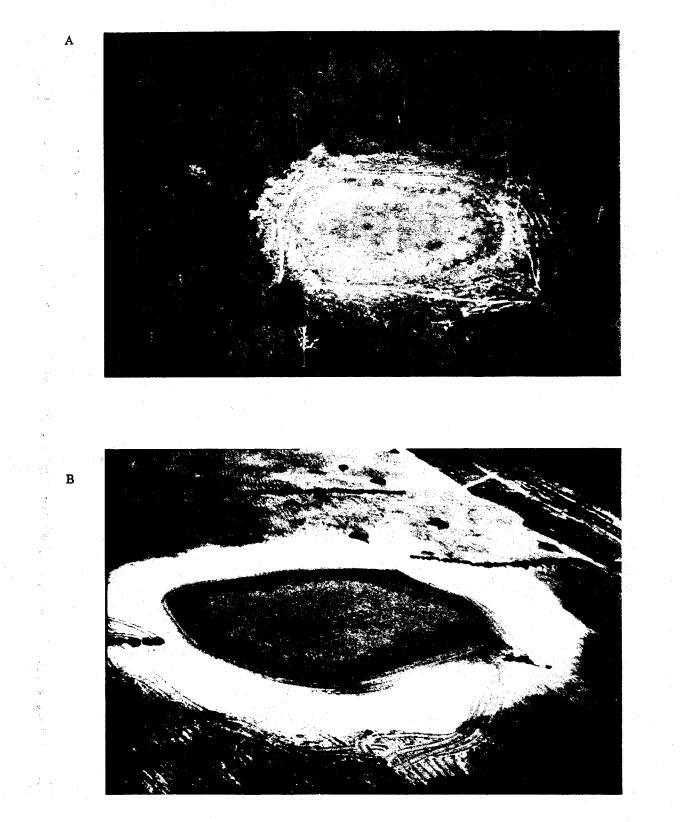


Figure 2. The regulation of isolated wetlands results in the "preservation" of the wetland without regard to its adjacent landscape. A: Original setting of the wetland; B: Setting of the wetland after development of the adjacent area.

these projects is a major effort. Both are being undertaken by the State of Florida. At this point the projects are taking two distinct courses.

The Kissimmee River project is an effort to restore the hydroperiod and inundation to the channelized Kissimmee River and marsh flood plain by placement of dams in the manmade channel. This will cause reflooding of the historic floodplain. The objective of the Kissimmee River Run Revitalization is to return full flow to a total of 43.443 kilometers, or about one third of the original meandering course of the 158 kilometer river. This includes restoring flow to 35.4 kilometers of oxbows and re-establishing 520 hectares of wetlands. At present, most of the river's flow bypasses oxbows. The plan will divert the full flow of the river into selected old river runs located alongside existing water control structures. Under pre-channelization "flood conditions", excess flow will be routed through the main canal channel while maintaining full flowing oxbows.

The Everglades project seeks to restore pre-1900 conditions to the Everglades systems. Although the plan involves a wide range of areas for action, most activity to date has been expended for land acquisition to create buffers for the Everglades National Park/Big Cypress Preserve system. This buffer is for watershed purposes and for the protection of critical habitat of the Florida panther.

Neither of these projects involves the actual construction or restoration of marsh habitat. Their goals are related to the enhancement of existing wetlands by various structural and nonstructural means.

TYPICAL GOALS FOR PROJECTS

The major initial shortcoming of wetland creation or restoration projects is a failure to identify realistic goals. Since the majority of projects in the region were not undertaken by wetland managers but by wetland regulators and contractors, the implied goal is reclamation of the habitat impacted by permitted activities. Typical stated goals for projects often include the creation of wildlife habitats, where a nonspecific design is aimed at providing any type of marsh or aquatic system that would be suitable for waterfowl and wading birds. This broad goal usually means that the developer of the project and the regulatory agency will accept whatever marsh vegetation is created and the biota it attracts.

Recently the State of Florida has adopted a much more specific "type for type" mitigation policy which includes replacement ratio guidelines. This policy leans toward restoration of a specific habitat including soils, hydrophytes, macrobenthos, and wildlife. However, complete "restoration" of any type of system, including marsh, down to minute details is impossible and, therefore, unrealistic. Most of the documents reviewed in the literature were of a nontechnical nature and did not state project goals. Technical information on marsh creation was implied in the titles, but not provided in the texts. Many of these papers were reports of permitted projects lacking detailed design and/or monitoring information.

4

The largest number of papers dealing with wetland creation and restoration in the Southeast come from the last decade of the Proceedings of Annual Conferences on Wetland Restoration and Creation at Hillsborough Community College, Florida (Webb 1982 through 1987, Cole 1979, 1981).

Broader inventories and studies of projects in the Southeast also generally left the goals unclear. Wolf et al. (1986) provided the best statement of goals in their summary of projects. Unfortunately, the majority of these were either tidal wetlands or not within the Southeast United States. The Wolfe and Sharitz effort underscores the scarcity of wellplanned, goal-oriented freshwater marsh creation projects within the Southeast region.

SUCCESS IN ACHIEVING GOALS

The majority of reports or papers describing projects do not state goals or criteria for judging success. Most projects are driven by permit conditions where the success is determined by the extent of the cover by herbaceous species and diversity. Most endemic species are acceptable within some arbitrary guidelines for restricting the percent cover of certain species the regulatory agencies consider problematic such as cattail (<u>Typha</u> spp.), willow (<u>Salix</u> spp.), primrose willow (<u>Ludwigia</u> spp.), Brazilian pepper (<u>Schinus</u> <u>terebinthifolius</u>), and Melaleuca (<u>Melaleuca</u> <u>ouinquenervia</u>).

Recently, however, many local, state, and federal agencies have placed great emphasis on the restoration of specific wetland features and determine success or failure on the ability of the project developer to create a "mirror image" of the original wetland. Undocumented accounts of failure to meet these specific guidelines are numerous. These failures are not unexpected, given the impossibility of creating "mirror images", and considering the inappropriate design criteria and lack of monitoring often associated with projects.

The desired overall goal should be to create a functional wetland containing the desired hydrology and a satisfactory coverage of a community of preferred plant species. If this goal is met, faunal requirements are usually attainable.

Recently some regulatory agencies such as the Florida Department of Environmental Regulation, have begun to use "reference wetlands" as an approach for determining success with a marsh creation or restoration project. The inherent variability of seemingly similar marshes has been shown to be characterized by dissimilar macrobenthic (aquatic insect) communities even within wetlands of similar hydrophyte structure (Erwin, unpublished data). The scientific community generally rejects the notion that a reference marsh concept is satisfactory. The author believes that the concept should be used only for evaluating the structural and functional attributes of a particular habitat or system.

In general, the Southeast region offers abundant plant material, adequate rainfall, and a long growing season. This provides the developer of a marsh creation project with the basic tools necessary to construct a functional marsh in a relatively short period of time (three to five growing seasons). This is illustrated by one of the largest and probably the best documented marsh creation projects, the Agrico Fort Green Phosphate Mine Reclamation Project. This project was undertaken in 1982 and has been the subject of numerous research articles by the author (Erwin 1983-1988, Erwin et al. 1984, Erwin and Bartleson 1985, Erwin and Best 1985). Simply stated, the goal was to create a marsh, over 30 hectares in size, utilizing a variety of construction techniques (Appendix I). This area, along with nearby natural areas, has been monitored closely to determine whether it is possible to create a naturally functioning marsh system. Sixty hectares of marsh have actually been created with 24 hectares of marsh planted with trees.

Currently, goal-oriented review of projects developed as a condition to permits are discontinued at the end of the permit life. In many cases where monitoring is required for less than three years, not enough data will be collected to evaluate the success or failure of the project in meeting the selected goals.

One goal which is significant and often overlooked is the ability of a created system to function on its own as part of a larger ecosystem for many years. Our current regulatory process calls for the protection of wetlands with little or no ability to provide for watershed and adjacent upland habitat integrity. The consideration of adjacent landscapes is important and should be included in each project. Wetland mitigation should not be undertaken at the expense of valuable and dwindling upland habitats which may have high wildlife or other values but lack protection. It is also possible to create a functioning freshwater marsh in the short term and, through poor planning within the upland portions of the watershed, cause the long term demise of the created wetland. Unfortunately, this is probably the fate of most urban wetlands preserved or mitigated in our present regulatory system.

In conclusion, when setting goals flexibility and unlimited creativity should be employed. "Type for type" habitat replacement should be considered but will not be appropriate in cases where such replacement is not technically possible or where another type of wetland has greater value or more regional significance.

In order to determine the success or failure of a project it must be possible to determine, through some type of accepted evaluation process, whether the project has been able to attain certain goals. The reasons for marsh creation project failures include the following (which will be discussed later in greater detail:

- 1. Goals were not properly identified or they are unrealistic;
- 2. No practical methodology was available or applied to determine the degree of goal attainment;
- Geohydrology was improper;
- 4. Evaluation and understanding of the wetland area to be mitigated was inadequate;
- 5. Watershed evaluation was inadequate;
- 6. Monitoring was unsatisfactory or not enforced by the permitting agency;
- Project was not constructed as designed due to contractor misunderstandings and/or lack of supervision by a knowledgeable expert;
- Handling of mulch or plant materials was improper;
- 9. The created wetland area was not maintained free of problematic exotics such as Melaleuca;
- 10. The area was not kept free of nuisance animals such as feral hogs or from overgrazing by cattle;

- 11. An entity was not identified to be responsible for undertaking a long term management plan with available funding required to insure future success;
- 12. A long term management plan for the watershed in which the wetland lies was not adopted (inappropriate future land uses surrounding the created wetland may alter the habitat's character completely, if not eliminate it all together);
- 13. The design was not attainable with the budget available;

- 14. Soil types were unsatisfactory; and
- 15. Water sources were unsatisfactory or contaminated.

The project developer as well as the regulator should: identify quantifiable, realistic goals; maintain direct supervision through the construction and monitoring process; utilize flexibility in post construction modifications where necessary; and if problems or failures result, be able to enforce permit conditions when necessary.

DESIGN OF RESTORATION PROJECTS

PRE-CONSTRUCTION CONSIDERATIONS

The primary premise of the regulator and project designer should be that the wetland to be mitigated and the wetland to be created are integral parts of an ecosystem.

Hydrology is the single most important element necessary for the maintenance or creation of specific wetland systems and their functions. Hydraulic conditions can directly modify or change chemical and physical properties such as nutrient availability, degree of substrate anoxia, sediment properties, and pH. Water inputs are invariably the dominant source of nutrients to wetlands and water outflows often remove biotic and abiotic material from wetlands (Mitsch and Gosselink 1986). Wetland fauna and flora will almost always respond to slight changes in hydrologic conditions with substantial changes in species richness, diversity, and productivity. Thus an abrupt and usually significant change in the functional integrity of a marsh will result from an alteration in its hydrology. Therefore, due to the importance of hydrology to both the mitigated and created wetlands, the watershed and surrounding geomorphology of the subject area must be thoroughly evaluated.

To select appropriate goals for the marsh creation or restoration project, a thorough analysis of the wetland under consideration for mitigation must first be undertaken. The initial step of this evaluation process should be a determination of the limits and nature of the watershed in which the marsh is located. When looking at this "big picture" the watershed should be evaluated at least generally with respect to vegetation communities, wildlife, geomorphology, surface and groundwater conditions, water quality, and surrounding land use. The evaluation of the surrounding land use should not only include existing facilities such as residential and industrial development but also planned land use changes which can often be estimated by identifying existing zoning within the area. This evaluation from a watershed perspective will also assist during the process of quantification of the wetland's functions. For example, the subject wetland may be one of a kind within the region or it may be very common. The wetland may be of a relatively pristine condition or may be found to be impacted through past modifications or current activities such as the discharge of polluted surface water runoff. Any mitigation plan submitted to the regulatory agency without benefit of some information on the watershed and the proposed mitigated wetland system's role is incomplete and should be rejected.

With the evaluation of the proposed mitigated wetland's watershed system underway, the particular characteristics and functions of the original marsh should then be examined. A thorough survey of soils, hydrology, vegetation, and wildlife is also desirable. This evaluation can be done on either a qualitative or quantitative basis, depending upon the specific needs. For example, the wetland evaluation should lean strongly toward a quantitative evaluation and an extended consideration of the possibility of successful mitigation in the first place (Erwin this volume) if (1) previous watershed analysis has placed a high value on the wetland to be mitigated because of the relative scarcity of similar systems within the region, (2) it is critical habitat for an endangered or threatened wildlife species, or (3) it is a habitat where successful creation or restoration has not been documented. If success of other similar projects has not yet been demonstrated, this would be an opportunity for the agency to consider preconstruction mitigation with a requirement that success be attained prior to the alteration of the wetland to be mitigated. Failure to successfully evaluate the wetland to be mitigated and the watershed system in which it lies will complicate the ability of the agency to judge any future success of the project.

The location and configuration of the created marsh project is extremely important because, without an adequate water supply, the project will fail. The values of a particular marsh system are often dependent upon their relationship to the adjacent landscape. For example, small isolated marshes are extremely common throughout central and south Florida, often occurring in densities greater than six per square kilometer. Wildlife such as waterfowl and wading birds may require groups of several isolated marshes in order to meet their needs for feeding and reproduction. The diversity of these isolated systems with regard to their geomorphology, hydroperiod, macrophyte and macrofaunal communities provide long term support to wildlife where changing conditions over many years make some of these marshes, for one reason or another, more suitable to certain species than others (Milton Weller, Texas A&M University pers. comm.). In some isolated wetland systems (i.e., prairie potholes), groundwater recharge is related to the edge:volume ratio of the wetland. Therefore, the regional significance of groups of these marshes is an important factor to be considered.

The regional site-specific evaluations discussed above for the wetland proposed to be mitigated and its respective watershed should be used to screen future possible sites for the marsh creation project. If a five hectare marsh with a 50 hectare watershed is to be mitigated by constructing a marsh of similar size in the same region with a 30 hectare watershed, there may be a problem. These types of comparisons should be made throughout the evaluation process for future project sites.

As mentioned earlier, another important factor for selection of a site for a marsh creation project is the existing and future projected land uses within the watershed in which the wetland will be constructed. The existing and future land uses within the subject area should be evaluated in the site selection process and determined to be compatible with the goals to be attained by the created wetland. It will also be necessary to provide some assurances that the watershed of the wetland to be created will remain intact, and not be significantly altered with regard to size, flow, and water quality characteristics by existing facilities or the construction of new projects.

The marsh creation project should not be located in an area where future development pressures may call for the alteration or elimination of the created marsh for some future land use. It may be argued that if a marsh was created and satisfactorily attained the goals the first time, it could be created a second time. But this could be a problem, particularly in high growth areas such as south Florida where land for development is becoming increasingly scarce. The regulatory agency should consider protecting the marsh creation project from future alteration by some legal means such as a conservation easement.

CRITICAL ASPECTS OF THE PROJECT PLAN

<u>Hydrology</u>

The project should be constructed in an area of suitable land use with an adequate watershed to provide the proper hydroperiod, and time and degree of inundation required to meet the established goals. In cases where a marsh is not being created as a result of similar marsh destruction, applicable data may be limited or nonexistent. In this case, it may be necessary to require the development of a water budget or model to assure that the watershed is adequate to create the proper hydroperiods and depths and degree of inundation to attain the goals of the selected habitat type. Hydrological modeling and water budgeting, even with quantitative analysis, is often inaccurate to some degree. Due to this fact and also because it is often difficult to maintain exacting control during construction, some flexibility should be allowed to make adjustments such as changing the elevation of the water control structure inlet or outlet mechanisms. This fine tuning of the system is often desirable and necessary in order to achieve the preferred results. There is nothing wrong with this practice which unfortunately is often discouraged by regulatory agencies because they are unable to monitor the operation of the control structures.

We must learn to regard wetland creation as an inexact science where flexibility is usually required to achieve the desired goals. The applicant is often required to submit a detailed surface water management plan or hydrological analysis for flood protection in an area where residential development is proposed. In this instance, a postconstruction manipulation of a wetland which increases the water level by as little as one foot could require additional placement of fill in the residential development (which can kill upland trees) and/or the redesign of its drainage system. In such a case, lowering the elevation of the marsh may be more appropriate although revegetation may be required.

Another critical aspect of the project plan is a requirement that the marsh to be created be maintainable as a "stand alone" system. The water to be supplied to the created marsh should be supplied via low energy means such as ground or surface water or flow from an adjacent, natural, or properly designed manmade system. In no case should high energy "demand" systems such as pumps be utilized as the primary source of water for the project. These systems are expensive, energy intensive, difficult to maintain, and difficult to regulate.

Contour Design

The contour of a marsh creation project should be determined by the hydrological and watershed analyses and the goals of the project. If the goal is to create habitat for a specific type of wildlife such as waterfowl, or even a particular species, special attention must be given to the contours of the project. Water levels should normally fluctuate within the project, and the depths and hydroperiod must be conducive to creating the habitat required by the preferred species. Wading birds, dabbling ducks, and many species of fish could be attracted within one properly designed project where a variety of contours will create satisfactory water levels, macrophyte communities, and bottom conditions. Where the goal of a particular project is creation of habitat for a specific species, the design contours of the project become increasingly important. For instance, the endangered woodstork (Mycticorax americana) has suffered greatly from wetland habitat loss and alteration of hydrology of many of its remaining wetland feeding areas. This species depends on decreasing water levels during the winter/spring breeding season in south and central Florida to concentrate its food supply of small fish and crustaceans into smaller areas where its tactile feeding methods are successful. proposed freshwater marsh created to provide woodstork habitat would then be required not only to mimic a natural hydroperiod, but also provide contours where wading is possible and pools of concentrated fish and crustaceans will form during its breeding season.

<u>Water Quality</u>

The quality of the water to be discharged into the marsh project must be compatible with the intended use or function of the wetland. The compatibility of the land use within the basin in which the wetland is to be created is critical, as well as the future land uses that can be expected to ultimately surround the project area.

Construction Considerations

Adequate planning and design of any wetland creation or enhancement project can easily be defeated by problems during the construction process. Two ways to reduce construction problems are: (1) Educate the contractor on the design specifications and other requirements such as logistics. This usually can be facilitated by one or more pre-construction meetings both in the office and on-site, and (2) Provide adequate supervision by a qualified expert during the critical phases of construction, preferably the wetland scientist originally involved in the project's design. When the construction plans are reviewed, the agency should require the applicant to: detail contours of ± 3cm; provide a construction schedule and phasing plan (for large projects); and specify the degree of supervision that will be provided by an expert in

wetland creation or reclamation (particularly on large, more complex projects).

The timing of construction is important, but often overlooked. In the case of a freshwater marsh where seedbank material (suitable wetland mulch from a donor wetland) or plantings are to be utilized, the completion of earth work should be targeted for the early wet season where in situ desiccation can be substantially reduced. The construction of large projects greater than four hectares in size should be coordinated to prevent extended gaps of time between the completion of contouring and the planting or mulching and final reflooding. Large, exposed, unstabilized areas are subject to erosion and the colonization of problematic exotics such as Melaleuca or monocultures of less desirable aggressive species such as <u>Typha</u>.

<u>Substrate</u>

Substrate is usually overstated as a limiting factor. Substrate type is not usually critical, but can affect the hydrology because it is porous or poorly drained. In general, marsh construction can be completed with satisfactory results if other critical aspects of the project plan, such as hydrology and construction, are correctly planned. Most seedbank, planting techniques, and plant colonization can be successful on a variety of substrates. However, the project designer and reviewer should give attention to the substrate when the wetland is being specifically created to fulfill a particular water quality enhancement goal. Here the nature of the substrate may have as great, if not more important, value than vegetation in removing and binding certain pollutants.

Revegetation

The type of revegetation needed is dependent upon the site specific goals of each project. If the goal is to create a marsh closely resembling, in an overall sense, the marsh proposed for alteration, mulching should be investigated. In this process, the wetland which is to be destroyed or altered would be stripped of its surficial layer of substrate containing above ground plant parts, root structures, and viable seed material. Depending upon the timing of the project construction, this mulch material would either be moved directly to the finished contours of the creation project or temporarily stockpiled for later use. The use of wetland mulch in the creation of freshwater marsh is well documented (Erwin 1983 through 1987, Erwin and Best 1985, Erwin 1985, Dunn and Best 1983). These references should be consulted with respect to the intricacies of using this technique. When properly executed, the mulching technique can yield satisfactory results. However, during the stripping process from the donor wetland site, materials will be thoroughly mixed, resulting in revegetation of the project site by most if not all of the desired species, but with a different cover frequency and pattern of distribution than that in the donor site.

In some cases, mulching is not the appropriate revegetation technique, particularly where a donor site is unsuitable or unavailable. In addition, one of the drawbacks to mulching is the difficulty, in some instances, to place desired species in exact locations or zones of the created wetland.

Planting is accepted and widely used, and a proven alternative to mulching. The species selected for planting depend directly upon the created wetland's hydrology, and the intended goals. When planting is the preferred method of vegetating a freshwater marsh creation project, the following points must be considered:

- 1. Will the species of plants in numbers required be available when needed during construction periods? Materials should be planted during the wet season or plans for irrigation should be made.
- 2. Can all of the materials be planted within a reasonable time to improve chances for survival?
- 3. Have the proper locations for the various species to be planted been identified on the project's site to insure proper hydroperiod and degree of inundation?
- 4. Finally, will the process be supervised by a knowledgeable individual responsible for maintaining quality control during this process?

In most cases where planting is the preferred method for vegetating a project, it is necessary to provide some degree of substrate stabilization to reduce erosion. A variety of grass seed mixtures will satisfactorily serve this purpose with reseeding encouraged in areas as long as necessary. Animals such as grazing cattle and feral hogs can cause significant damage to a recently planted marsh project. These and other nuisance animals should be excluded from a project site as long as necessary.

In some instances, mulching or the mechanical revegetation of a project area is not necessary and volunteer colonization may be used. This is a limited case, usually where a marsh is being created adjacent to an existing marsh and the area being created is not overly large so that the volunteer colonization of the site by desired species would take too long to meet the desired goals of the project. Temporary stabilization of the substrate may still be necessary to prevent erosion and encourage colonization by the preferred plants. This option of volunteer colonization of a project site should not be considered when problematic exotics such as <u>Melaleuca</u> are found within or adjacent to the site and would be considered a threat to colonization by the preferred marsh species. Many natural and some created forested and nonforested wetlands have been overrun by problematic species such as <u>Melaleuca</u> and/or monocultures of cattail where substrates were exposed for an extended period of time prior to planting, allowing settlement of wind dispersed seeds and subsequent colonization.

Reintroduction of Fauna

If the goals of the marsh creation project are met, namely satisfactory site location, an adequate hydroperiod, and a successful revegetation, reintroduction of desired fauna should not be necessary. In some cases, the stocking of fish, herps and amphibians may be required in isolated marsh systems where some aquatic habitat has been constructed. In some cases where the impacted wetland is a rare type, geographically isolated, or harboring protected and/or uncommon species, trapping and relocation of the organisms to the constructed wetland site may be required.

Buffers and Protective Structures

In many instances, an upland buffer surrounding the created wetland and/or upland corridor connecting it to adjacent habitats including other wetlands, is necessary to optimize wetland values within the created wetland and adjacent natural systems. However, creating a narrow upland buffer around a marsh may be of limited value in an urbanized setting where the buffer may be subjected to human degradation. Wetlands and uplands function as components of highly variable ecosystems. We should recognize suitable upland habitat as an important factor when assessing the values and functions of both the natural wetland and the marsh project. The consideration of landscape ecology is second only to hydrology when creating a freshwater marsh. Whereas hydrology is the ultimate limiting factor on the ability to create the wetland, it is the landscape ecology of the system within which the project is located that will determine the created wetland's success in providing the desired wildlife habitat and other functions.

When an upland buffer or upland corridor is created, it is usually necessary to prevent undesirable human intrusion. Fences and/or native landscaping should be considered. In urbanized settings where suitable upland vegetation is not present for use as a buffer or corridor, openwater systems such as lakes could be utilized as long as hydroperiod and water levels are adequate to prevent negative impacts on the marsh. In some cases, marsh projects could be created adjacent to a properly designed lake not only as a buffer but also as an extremely valuable littoral zone design feature of the lake. Manmade lakes often lack a suitable source of carbon and shallow areas of emergent vegetation which are important fish and wildlife habitat. Properly designed freshwater marsh projects increase the value of manmade lakes by becoming a positive design feature and improving the habitat value and water quality. The location of freshwater marsh projects together with existing or proposed manmade lakes is preferable to isolating lakes and wetlands.

Long Term Management

Long term management should be considered when planning a project and reflected in the design so that a low maintenance approach to management is possible. The wetland project should be owned by an entity which will have the finances available to implement future management practices such as control of exotic plant species. It will also be necessary to protect the project area from undesirable uses of adjacent lands. Although not usually considered as a design feature of a wetland creation project, the identification of an appropriate entity responsible for implementing long term management is very important.

In most cases, public ownership is preferable to private ownership since a public agency will be more likely to maintain the project in a manner consistent with project goals. The question of the wetland project's future ownership should be dealt with during the review process. In some instances, such as large reclamation projects, private ownership could be retained and protection afforded through use of conservation easements and deed restrictions. At the present time, most marsh creation projects are without long term management plans and contain no opportunity for funding for future maintenance that will probably be required.

The regulatory agency must be prepared to provide enforcement of the management plan when necessary. As previously discussed, too often wetland creation projects are developed as part of a permit and forgotten before the project is completed since many of these marsh creation projects will undoubtedly outlive the permits which led to their creation. The agency should create a mechanism requiring the proper management of the project with regular reporting made to the permitting agency. In most cases, the burden should be placed upon the permittee for the cost of management, including inspections and generation of reports or studies. Management reports should be tied to the identifiable goals of the project.

MONITORING

Monitoring of marsh creation or enhancement projects should be undertaken so that, eventually, a final determination may be rendered on the project's success or failure in attaining desired goals. A monitoring program should include data requirements, evaluation criteria, and methods for reporting with goal evaluation in mind. The key items to be monitored are usually the site's hydrology, flora, and fauna. Achieving satisfactory hydrology and vegetation will usually lead to the accomplishment of additional goals, such as wildlife utilization. Often the marsh creation project may have a more specific goal, such as utilization of the site by a particular species of wildlife or improvement of water quality. In this case, the monitoring of the project must be more specific and intense.

A number of agencies in addition to the Environmental Protection Agency and U.S. Army Corps of Engineers require monitoring as a normal part of the permitting process. These include city and county governments, water management districts, and other state environmental regulatory agencies. With the large number of permits being issued simultaneously by regulatory agencies, there is a need for consolidation of monitoring and evaluation requirements. Unfortunately there is little or no follow-up evaluation of data collected in monitoring efforts to see if they are in fact properly collected. Also, data collection may not be designed to provide the requisite data for evaluation of goal attainment. A suggested format for tracking wetland mitigation projects is provided in Figure 1. There is also a critical shortage of baseline data on natural systems (reference wetlands) to provide comparative information.

A discussion of evaluation techniques to be incorporated in monitoring requirements is provided in Erwin (see Volume II). A standardized monitoring plan is suggested below. It should be tailored to each project's goals.

- 1. Elevation and Contours. The contours and elevations should be surveyed to determine degree of compliance with the design. These measurements can be taken qualitatively via simple observation by experienced personnel. However, large complex projects require quantitative evaluation utilizing topography provided by ground survey (spot elevations) or aerial photography.
- 2. Ground and Surface Measurements. The use of staff gauges, piezometers, and/or constant water level recorders is often imperative to determine whether the desired hydrological conditions have been established within the project. The collection of this data

and evaluation of the vegetation will determine whether any "fine tuning" of contours, watershed area, or control structure elevation (such as adding or removing a board in the notch of a weir) is required. It is often difficult to estimate the desired pre-construction hydrological parameters of the project site. Therefore, the proper collection of postconstruction hydrological data and the ability to fine tune the project is extremely important. Ground and surface water levels may be required to be taken at one or more locations upstream of the project within the subject watershed, within the project and/or at its discharge point. Baseline data collected in a natural marsh of similar size and physiognomy is most helpful where a lack of useful baseline data exists or when attainment of a more specific goal pertaining to a particular habitat type or function is desired.

3. Water Quality. Water quality monitoring requirements vary depending upon site specific conditions, such as the existence of contamination sources within the watershed or where treatment of a particular pollutant is desired within the project. Water quality data should be used in conjunction with vegetation and macroinvertebrate analysis. Many species of wildlife, such as waterfowl, will utilize a contaminated wetland site. For this reason the collection and evaluation of water quality data within a project is particularly important when the project is located within a watershed containing possible sources of contamination. Monitoring data should be collected, at a minimum, on a seasonal basis from wet season to dry season. The most common deficiency in water quality monitoring is the lack of quality control during collection and analysis of the samples. Measures should be implemented to identify and control such problems.

2

Maintaining some degree of flexibility in the water quality monitoring plan may be appropriate. Often it is necessary to begin monitoring for a wide range of parameters where it is believed contaminants are present and/or a lack of useful baseline data exists. As these data are collected, regular evaluations should be made with regard to the adequacy of the monitoring plan. After one or two years of monitoring, it is often appropriate to change the parameters monitored and/or decrease the amount of sampling because problems that were expected failed to materialize. Concerns regarding other parameters could become significant and cause an intensification of the effort. The permit conditions should always reflect this flexibility in the proposed monitoring plan.

4. Biological Monitoring. Dragnet sweeps are generally the most useful qualitative method of

sampling small fish and macroinvertebrates, particularly when baseline data is established for similar systems. Quality control during sample collection, evaluation, and data analysis is extremely important. Sample station locations and methodologies should not vary from sampling event to sampling event. Site conditions such as water depth, temperature, water quality, and flood conditions should be recorded during each sampling event as these parameters will often influence the macrobenthic community. Without this information the reviewer is forced to use his or her imagination when evaluating the data. Recent reports such as Erwin (1985) and Erwin (1987) stress the importance of collecting macrobenthic samples in each macrophyte community present in the marsh system to obtain a representative characterization of the site. Similarity of species is often low between the various macrophyte communities. In addition, net sweeps should be taken within each macrophyte community for approximately 20 minutes in order to ascertain the effectiveness of the selected quantitative methodology in collecting the species found within the site (see Erwin Volume II).

Vegetation. The degree of monitoring 5. required will depend on the amount of baseline information needed for evaluation of the type of system being created. Information regarding species diversity, distribution, or frequency for representative natural habitats (reference wetlands) and the marsh creation project aid in the determination of project success. The data should be collected with the project goals, criteria for success, and degree of desired compliance in mind. In a review of wetland evaluation techniques Erwin (see Volume II) suggests several methods of qualitative and quantitative data analysis which are appropriate for monitoring reference, created, or restored wetland sites. Some combination of species richness, frequency, percent cover and bare ground should be documented. Generally, percent cover and species richness is the most useful information for determining success. Bare ground is often widespread and common within freshwater marshes and will change from season to season and year to year as will the floristic composition or zonation of a particular marsh. Direct comparisons are possible from one marsh to the next, whether natural or manmade.

However, seasonal changes are normal and as long as the desired species are present within acceptable ranges of coverage, the project can usually be considered successful with regard to the vegetation.

Since species composition and cover

usually change dramatically from season to season, the monitoring should take place, at a minimum, early and late in the growing season (twice a year). Changing climatic factors such as excessive rainfall or droughts can alter the previously established patterns and should not be regarded as a problem. For example, the Agrico Swamp West project in central Florida (Erwin 1985) yielded dramatic changes in floristic composition during a severe drought. However, the ability of the created marsh to withstand the normal natural perturbations was confirmed the following year when hydrological climatic conditions returned to normal and the seedbank present in the system responded appropriately, displacing the temporary upland invaders with the typical marsh species (Erwin 1986).

Methods such as ground and aerial photography and mapping of sites should be used whenever possible when more quantitative data collection is not appropriate. Aerial photographs with appropriate groundtruthing can determine the existence and aerial extent of dominant species and are easily used to determine achievement of goals because comparisons can be made on species present and coverage. The primary productivity of the wetland places an upper limit on the size of animal populations within the system. Anv reduction in the size of the plant community generally will have adverse repercussions on wildlife population sizes, so that plants are an obvious major focus for study even when the animal species are of primary concern.

WILDLIFE UTILIZATION

The most widely used and generally successful method of evaluating wildlife utilization of a natural or created site is observation. Observations should be made during the correct season, time of day, and over a satisfactory number of events by qualified personnel. Once again, where more specific goals have been established with regard to a particular species, more intense monitoring may be required which may involve quantitative surveys of the project to determine number of nests per hectare or breeding pairs per season, etc. Wildlife utilization of a creation or restoration project is almost always one of the specified or implied goals, but actual monitoring or observation of wildlife utilization is often lacking in the permit conditions (where it should be required). Special consideration should be given to endangered species, threatened species, or wildlife species of special concern (listed species). The natural wetland should be evaluated with respect to: (1) utilization by listed species at the present time, or (2) its future suitability for utilization by these species. Factors leading to the present or expected usage of the habitat by listed species (such as open water areas for waterfowl) should be thoroughly documented. In addition, the wetland's proximity to other wetlands or certain types of upland habitat might dictate its degree of utilization by certain species of wildlife.

INFORMATION GAPS AND RESEARCH NEEDS

Information gaps and research needs related to the creation and restoration of freshwater marshes can be divided into the following categories: (1) site selection and design; (2) project construction techniques; (3) comparative studies of the biological communities and processes in created and natural systems; and (4) the role of upland/transitional habitats.

SITE SELECTION AND DESIGN

There is a need for information related to the suitability of wetland creation in urbanized landscapes. The subject of landscape ecology needs to be evaluated with regard to the impact of surrounding land uses on natural and created freshwater marsh systems. Given the fact that we have lost over 116 million acres of an original estimated total of 215 million acres of wetlands (Tiner 1984), the feasibility and success of the restoration of wetlands in urbanized landscapes should be a high priority and not just considered as mitigation. The development of cost effective designs and construction methods is needed to encourage more wetland restoration.

PROJECT CONSTRUCTION TECHNIQUES

The cost of wetland construction is usually in proportion to the size of the created marsh and construction techniques. Data on the success of mulching vs. various planting techniques is needed along with per hectare costs for each method. When planting is required, the most suitable species should be identified to meet various objectives that may be important, including but not limited to; type of wildlife habitat, maximum rate of cover, preferred species composition, and design constraints such as substrate, hydroperiod, and degree of inundation.

COMPARATIVE STUDIES OF CREATED AND NATURAL SYSTEMS

The author believes that the feasibility of creating freshwater marsh habitat has been demonstrated although refinement of techniques is needed. Regulatory agencies and scientists still question how these wetlands compare in structure. function, and value to comparable natural systems (Race and Christie 1982). The high degree of variability among the different types of freshwater marsh systems, both natural and created, makes most comparisons difficult. However, comparative studies are needed. Comparative studies should evaluate successional changes in flora, fauna, soil, and water chemistry over time including, but not limited to, macrobenthic community development, role of mycorrizae, nutrient flux and cycling, soil formation, plant productivity, and fish and wildlife habitat value. Also, the functional difference in organic soil accumulation between an old natural

marsh and a recently created marsh should be evaluated

ROLE OF UPLAND AND TRANSITIONAL HABITATS

The relationship of adjacent transitional and upland habitats to the wetland system's functions and values has been demonstrated but requires further study. Adjacent upland habitats should be included in the above mentioned comparative studies. We may never fully quantify all aspects of the wetland-upland relationship, but we need to determine how and where the created wetland should be located within the upland, how much (in general) buffer is needed, and whether some upland habitat creation or enhancement is also required to enable a particular created wetland to function as desired (Figure 2).

LITERATURE CITED

- Adamus, P.R. 1983. A Method for Wetland Functional Assessment. Volume II. The Method. U.S. Department of Transportation, Federal Highway Administration. Office of Research, Environmental Division, Washington, D.C. 20590. (No. FHWA-IP-82-24).
- Brown, M.T. and H.T. Odum. 1985. Studies of a Method of Wetland Reconstruction Following Phosphate Mining. Final Report. Florida Institute of Phosphate Research, Publication #03-022-032.
- Cole, D. (Ed.). 1979. Proceedings of the 6th Annual Conference on Wetlands Restoration and Creation. Hillsborough Community College, Tampa, Florida.
- Cole, D. (Ed.). 1980. Proceedings of the 7th Annual Conference on Wetlands Restoration and Creation. Hillsborough Community College, Tampa, FLorida.
- Cole, D. (Ed.). 1981. Proceedings of the 8th Annual Conference on Wetlands Restoration and Creation. Hillsborough Community College, Tampa, Florida.
- Dunn, W.J. and G.R. Best. 1983. Enhancing ecological succession: 5. seed bank survey of some Florida marshes and the role of seed banks in marsh reclamation. In Proceedings, National Symposium on Surface Mining, Hydrology, Sedimentology, and Reclamation, Office of Continuing Education, University of Kentucky, Lexington, Kentucky.
- Erwin, K.L. 1983. Agrico Fort Green Reclamation Project, First Annual Report. Agrico Mining Company, Mulberry, Florida.
- Erwin, K.L. 1984. Agrico Fort Green Reclamation Project, Second Annual Report. Agrico Mining Company, Mulberry, Florida.
- Erwin, K.L. 1985. Agrico Fort Green Reclamation Project,

Third Annual Report. Agrico Mining Company, Mulberry, Florida.

- Erwin, K.L. 1986. Agrico Fort Green Reclamation Project, Fourth Annual Report. Agrico Mining Company, Mulberry, Florida.
- Erwin, K.L. 1987. Agrico Fort Green Reclamation Project, Fifth Annual Report. Agrico Mining Company, Mulberry, Florida.
- Erwin, K.L. 1988. Agrico Fort Green Reclamation Project, Sixth Annual Report. Agrico Mining Company, Mulberry, Florida.
- Erwin, K.L. and F.D. Bartleson. 1985. Water quality within a central Florida phosphate surface mined reclaimed wetland, p. 84-95. In F.J. Webb, Jr. (Ed.), Proceedings of The 12th Annual Conference on Wetland Restoration and Creation. Hillsborough Community College Environmental Studies Center, Tampa, Florida. May 16-17.
- Erwin, K.L. and G.R. Best. 1985. Marsh community development in a central Florida phosphate surfacemined reclaimed wetland. <u>Wetlands</u> 5:155-166.
- Erwin, K.L., G.R. Best, W.J. Dunn, and P.M. Wallace. 1984. Marsh and forested wetland reclamation of a central Florida phosphate mine, p. 87-103. <u>Wetlands</u> 4:87-103.
- Ewel, K.C. 1976. Effects of sewage effluent on ecosystem dynamics in cypress domes, p. 169-195. In D.L. Tilton, R.H. Kadlec, and C.J. Richardson (Eds.), Freshwater Wetlands and Sewage Effluent Disposal. University of Michigan, Ann Arbor.
- Ewel, K.C. and H.T. Odum. 1978. Cypress swamps for nutrient removal and wastewater recycling, p. 181-198. In M.P. Wanielista and W.W. Eckenfelder, Jr. (Eds.), Advances in Water and Wastewater Treatment

Ann Arbor, Michigan.

- Ewel, K.C. and H.T. Odum. 1979. Cypress domes: nature's tertiary treatment filter, p. 103-114. In W.E. Sopper and S.N. Kerr (Eds.), Utilization of Municipal Sewage Effluent and Sludge on Forest and Disturbed Land. The Pennsylvania State University Press, University Park, Pennsylvania.
- Ewel K.C. and H.T. Odum (Eds.). 1984. Cypress Swamps. University Presses of Florida, Gainesville.
- Fetter, Jr., C.W., W.E. Sloey, and F.L. Spangler. 1978. Use of a natural marsh for wastewater polishing. J. Water Pollution Control Fed. 50:290-307.
- Gosselink, J.G. 1984. The Ecology of Delta Marshes of Coastal Louisiana: A Community Profile. U.S. Fish and Wildlife Service, Biological Services FWS/OBS-84/09. Washington, D.C.
- Greeson, P.E., J.R. Clark, and J.E. Clark (Eds.). 1979. Wetland Functions and Values: The State of Our Understanding, Proceedings of the National Symposium on Wetlands, Lake Buena Vista, Florida, American Water Resources Association Tech. Publ. TPS 79-2. Minneapolis, Minnesota.
- Kadlec, R.H. 1979. Wetlands for tertiary treatment, p. 490-540. In P.E. Greeson, J.R. Clark, and J.E. Clark (Eds.), Wetland Functions and Values: The State of Our Understanding. American Water Resources Association TPS 79-2. Minneapolis, Minnesota.
- Kadlec, R.H. and D.L. Tilton. 1979. The use of freshwater wetlands as a wastewater treatment alternative. CRC Crit. Rev. Environ. Control 9:185-212.
- Kevin L. Erwin Consulting Ecologist, Inc. 1989. First Annual Wetland Mitigation Monitoring Report for the Charlotte County Correctional Institution.
- Kusler J.A. and P. Riexinger (Eds.). 1985. Proceedings of the National Wetland Assessment Symposium. Association of State Wetland Managers, Berne, New York.
- Larson, J.S. 1982. Understanding the ecological values of wetlands, p. 108-118. In Research on Fish and Wildlife Habitat. EPA-600/8-82-002. U.S. Environmental Protection Agency, Washington, D.C.
- Mitsch, W.J. and J.G. Gosselink. 1986. Wetlands. Van Nostrand Reinhold Company Inc., New York.
- Quammen, M.L. 1986. Measuring the success of wetlands mitigation, p. 242-245. In J.A. Kusler, M.L. Quammen, and G. Brooks (Eds.), Proceedings of the National Wetlands Symposium, Mitigation of Impacts and Losses. Association of State Wetland Managers, Berne, New York.

- Biological Nutrient Removal. Ann Arbor Sci. Publ., Inc. Race, M.S. and D.R. Christie. 1982. Coastal zone development: mitigation, marsh creation, and decision making. Environmental Management 6:317-328.
 - Reppert, R.T., G. Sigleo, E. Stakniv, L. Messman, and C. Myer. 1979. Wetlands Values: Concepts and Methods for Wetlands Evaluation. IWR Research Report 79-R-1, U.S. Army Engineer Institute for Water Resources, Fort Belvoir, Virginia.
 - Richardson, C.J., D.L. Tilton, J.A. Kadlec, J.P.M. Chamie, and W.A. Wentz. 1978. Nutrient dynamics of northern wetland ecosystems, p. 217-241. In R.E. Good, D.F. Whigham and R.L. Simpson, (Eds.), Freshwater Wetlands--Ecological Processes and Management Potential. Academic Press, New York.
 - Sather, J.H. and R.D. Smith. 1984. An Overview of Major WetlandFunctions and Values. NWS/OBS-84/18. U.S. Department of the Interior, Fish and Wildlife Service, Washington, D.C.
 - Spangler, F.L., C.W. Fetter, Jr., and W.E. Sloey. 1977. Phosphorus accumulation-discharge cycles in marshes. Water Resour. Bull. 13:1191-1201.
 - Tilton, D.L. and R.H. Kadlec. 1979. The utilization of a freshwater wetland for nutrient removal from secondary treated wastewater effluent. J. Environ. Qual. 8:328-334.
 - Tiner, R.W. 1984. Wetlands of the United States: Current Status and Recent Trends. National Wetland Inventory, U.S. Fish and Wildl. Serv., Washington, D.C.
 - Webb, Jr., F.J. (Ed.). 1982. Proceedings of the 9th Annual Conference on Wetlands Restoration and Creation. Hillsborough Community College, Tampa, Florida.
 - Webb, Jr., F.J. (Ed.). 1983. Proceedings of the 10th Annual Conference on Wetlands Restoration and Creation. Hillsborough Community College, Tampa, Florida.
 - Webb, Jr., F.J. (Ed.). 1984. Proceedings of the 11th Annual Conference on Wetlands Restoration and Creation. Hillsborough Community College, Tampa, Florida.
 - Webb, Jr., F.J. (Ed.). 1985. Proceedings of the 12th Annual Conference on Wetlands Restoration and Creation. Hillsborough Community College, Tampa, Florida.
 - Webb, Jr., F.J. (Ed.). 1986. Proceedings of the 13th Annual Conference on Wetlands Restoration and Creation. Hillsborough Community College, Tampa, Florida.
 - Webb, Jr., F.J. (Ed.). 1987. Proceedings of the 14th Annual Conference on Wetlands Restoration and Creation. Hillsborough Community College, Tampa, Florida.
 - Wolf, R.B., L.C. Lee, and R.R. Sharitz. 1986. Wetland creation in the United States from 1970-1985: an annotated bibliography. Wetlands 6:1-78.

APPENDIX I: PROJECT PROFILES

PHOSPHATE MINE WETLAND RECLAMATION, AGRICO SWAMP WEST

Location:

Agrico Swamp West is located adjacent to the western boundary of the flood plain of Payne Creek at Agrico's Fort Green Mine in southwest Polk County, in central Florida. The reclamation plan includes a 60.75 hectare experimental wetland and 87.48 hectares of contiguous uplands in the watershed (Figure 3). The reclamation site was originally pine flatwoods and rangeland with some mixed forest (Figure 4) before it was mined in 1978 and 1979 (Figure 5).

Goals of Project:

The goal of the Agrico Swamp West reclamation project was to reclaim a "high quality" wetland ecosystem. This goal required the development of a design that, based upon ecological principles, is self maintaining and in harmony with natural systems.

The reclamation project was designed and constructed to create freshwater marsh, hardwood swamp, open water, and upland habitats. The design specifically lends itself to an intensive monitoring program for the evaluation of the various tree planting and marsh establishment methods, biological integrity, and the quality and quantity of ground and surface waters within the project. The ecosystem engineering applied to the design of the project introduced a variety of relatively new concepts to ecosystem reclamation and monitoring of surface mined lands and will continue to develop data over the next several years. This should aid in the evaluation of these techniques and the types of improvements required.

Construction Technique:

Due to the removal of the ore body during mining, sufficient material did not exist in the area to achieve design elevations. Sand tailings were therefore pumped between the overburden spoil piles over a period of eight months to provide the backfill material necessary to construct the planned elevations (Figure 6). The backfilling operation was completed in February, 1981. Earth moving began in March, 1981 with bulldozers and scrapers used to redistribute the sand tailings as planned. Overburden was spread over the sand to provide a 0.3 meter thick cap. As the earth moving progressed, the excess water displaced by the sand and overburden was pumped into the mine's water recirculation system to maintain satisfactory operating conditions.

The project area was contoured so that all drainage flows from the west toward the east. The levee constructed along the eastern boundary of the project impounds the drainage from the 148.23 hectare watershed to form wetlands at the design elevation. Two swale outlets were constructed in the levee to allow the overflow discharge of water from the wetland into the flood plain of Payne Creek. The elevation of the wetland along the base of the levee is +118 feet mean sea level (MSL). The elevation rises gradually to an elevation of +121 feet MSL along the western boundary of the wetland and less gradually westward across the upland portion of the project to an elevation of +134 feet MSL. A water budget for the project was developed to evaluate the disposition of storage, inflow, and outflow of water within the project area during a typical year.

Ponds were constructed within the wetlands with bottom elevations of approximately 108 feet MSL to maintain open water areas all year round. Small, shallow depressions were constructed randomly throughout the fluctuating water zone to retain water and harbor fish populations during periods of low water. Two lakes were also constructed in the uplands which overflow via swales eastward into the wetlands (Figure 7).

Methods:

The freshwater marsh created at Agrico Swamp West utilized two restoration techniques, resulting in the establishment of two initially contrasting wetland habitats. One marsh habitat was created by using a mulch (Figure 8) from a nearby freshwater marsh. The mulch contained seed and root material from the native wetlands. This procedure of mulching has now been incorporated into a number of wetland reclamation plans (Erwin, K.L. 1988, Brown and Odum 1985). The other marsh habitat was created with overburden soils (Figure 9). This area was recontoured and allowed to vegetate naturally. The overall goal of this study is to determine the optimal method for establishing high diversity, late successional marsh ecosystems immediately after mining and recontouring. The ultimate purpose is to demonstrate the successful reclamation of a freshwater marsh.

Monitoring Vegetation:

Monitoring of the marsh is performed to characterize the vegetation found in the two wetland areas both immediately and for several years after reclamation. Percent cover values and species richness have been monitored since the fall of 1982 (Figures 10 and 11).

The study continues to provide information regarding the rate and direction of marsh succession under various reclamation schemes and natural perturbations such as droughts and winter freezes. The monitoring program is designed to determine to what extent reclamation with or without mulching can meet the reclamation criteria of establishing late successional perennials as well as controlling aggressive weedy species. Information derived from this study has served as a useful tool for developing marsh reclamation guidelines (Erwin 1988).

The goal of this monitoring program is to determine to what extent reclamation with or without mulching can meet the reclamation criteria of establishing late successional perennials as well as controlling aggressive weedy species. The herbaceous vegetation was monitored using the following modified line-intercept technique. Table 1 provides the number and percent cover of marsh species in mulched and overburden areas. Sixty one

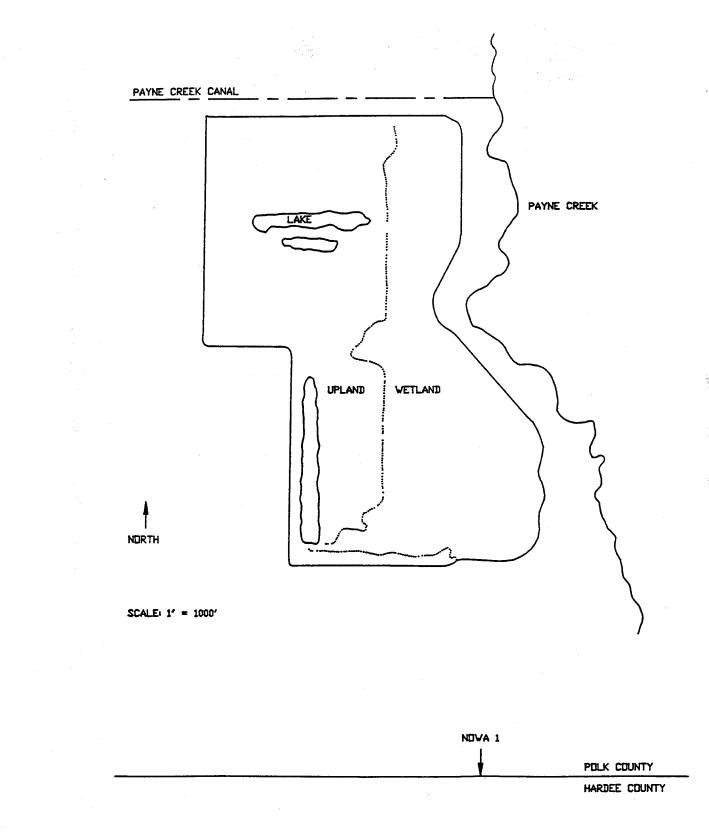


Figure 3. Agrico Swamp West Wetland Reclamation Project.



Figure 4. Agrico Swamp West area prior to surface mining.



Figure 5. Two views of the Agrico Swamp West project area after surface mining (1980).



Figure 6. Backfilling mine cuts during reclamation (1981).



Figure 7. Aerial photo of Agrico Swamp West following reclamation in 1984.



Figure 8. Freshly spread wetland mulch in Agrico Swamp West (1982).



Figure 9. Agrico Swamp West wetland area not inoculated with wetland mulch (1982).

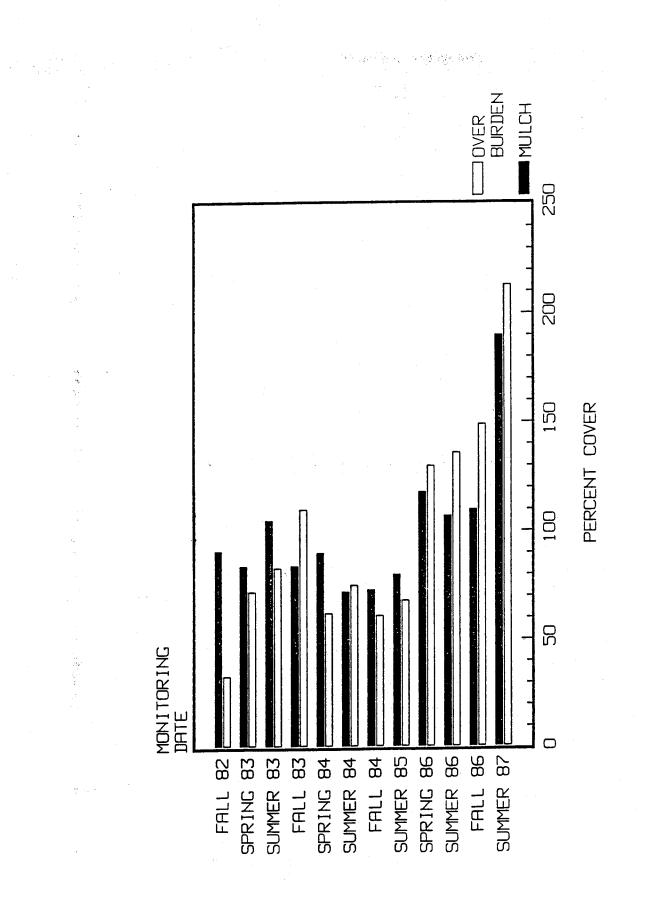


Figure 10. Percent cover of vegetation in mulched and overburden areas of Agrico Swamp west from Fall 1982 through summer 1987.

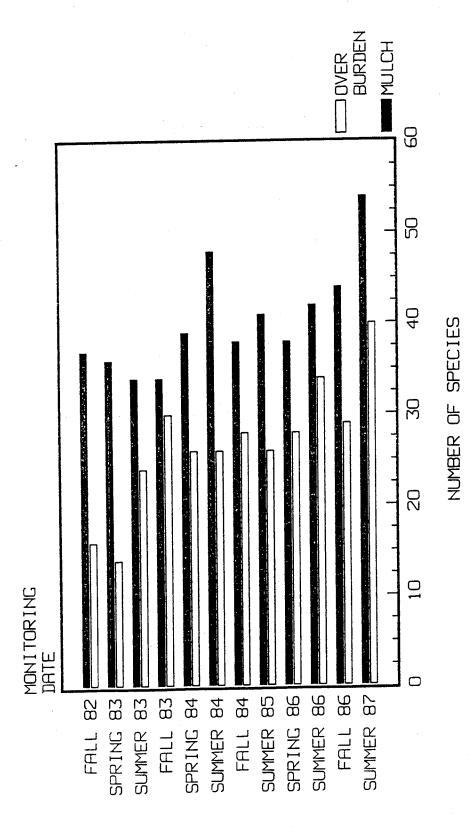


Figure 11. Species richness of vegetation in mulched and overburden areas of Agrico Swamp west from Fall 1982 through Summer 1987.

Table 1. Number and percent cover of marsh species in mulched (M) and overburden (O.B.) areas in Agrico Swamp West. Percent cover in this table does not take into consideration the area of non-covered ground (see text for discussion).

and the second se		OF	PERC	ENT VER
د	M	CIES 0.B.	м	O.B.
Fall 1982	37	16	91	33
Spring 1983	36	14	84	72
Summer 1983	34	24	105	83
Fall 1983	34	30	84	110
Spring 1984	39	26	72	75
Fall 1984	38	28	73	61
Summer 1985	41	26	80	68
Spring 1986	38	28	118	130
Summer 1986	42	34	107	136
Fall 1986	44	29	110	149
Summer 1987	54	40	190	213

263

species were encountered within the project during 1987 (Figures 12 and 13). Species richness in the mulched and overburden areas during the summer of 1987 was 54 and 40, respectively. The most distinctive difference in plant distribution between overburden and mulched areas is shown by <u>Pontederia cordata</u> (30% more dominant in mulched), <u>Wolffiella gladiata</u> (24% more dominant in mulched), <u>Sagittaria lancifolia</u> (18% more dominant in mulched), and <u>Typha domingensis</u> (17% more dominant in overburden). The project has developed a seed bank of its own including those areas that did not receive the mulched treatment. It appears that mulching is valuable in establishing a rapid cover of preferred species.

Similar studies of natural marsh areas undertaken in 1988 and 1989 will allow for a short term comparison of species richness and cover values between natural marsh sites and a relatively stable reclaimed marsh.

Macrobenthic Monitoring:

The biological monitoring program is designed to complement the forest and marsh community reclamation and water quality monitoring of the project. The objective is to develop a model of the long term trends in biological community development in a reclaimed wetland ecosystem.

Macroinvertebrate composition and abundance are recorded from the substrata and macrophytes (leaves and stems) of both natural and created wetlands to determine the influence of macrophytes and water quality on the benthic community. Many of the species found on the macrophytes were also found in the substrata, but the compartmentalization of species between various macrophyte types was considerable. All four sample seasons (November, February, May, and August) show a considerable variability between macrophyte types and locations. In 1987, a total of 46 taxa were collected in core samples from natural marshes, and the number present in individual samples ranged from 7 to 22 (mean 11.5). Densities ranged from 926 to 7,501/m² (mean 3,925), and Shannon-Weaver diversity ranged from 1.72 to 2.95 (mean 2.39). Sixty-seven taxa were recorded from the created wetland, samples ranged from 4 to 33 (mean 16.4). Densities and diversity ranged from 926 to 18,196/m² (mean 5,736) and 0.98 to 4.20 (mean 2.69), respectively. In general, aquatic macrophyte habitats harbored a more species rich assemblage than did the openwater substrata, but densities in the open water zone fell within the range of densities recorded for the various macrophytes.

Based on the sampling methods utilized in this study, it is apparent that even though marshes, both natural and created, may share various species to a lesser or greater degree, and be similar in densities and diversity, each is unique with regard to the structure of its macroinvertebrate community.

The third year of biological monitoring (1987) of the six-year-old created marsh shows a well developed macroinvertebrate utilization of the wetland's substrata and macrophytic components. The collection of large numbers of organisms and taxa demonstrates that a rich, diverse benthic community has developed within the site.

Water Quality Monitoring:

The water quality monitoring of Agrico Swamp West is designed to assess the surface and groundwater quality on-site as well as in the receiving waters of Payne Creek.

Surface water and groundwater within the marsh are of good quality and the area has apparently stabilized from the effects of previous mining and reclamation. Surface waters in the wetland meet the ultimate test by supporting large and diverse populations of macroinvertebrates, fish, and wildlife. The only water quality test parameter generally nonconforming to state water quality standards continues to be pH. The high pH values obtained in openwater samples do not appear to be causing any adverse effects and in fact may be responsible for the binding of phosphorus, and perhaps fluoride and other elements thereby enhancing water quality. The high pH of the openwater areas is not affecting the groundwater or Payne Creek.

Fish and Wildlife Monitoring:

Agrico Swamp West has developed into exceptional fish and wildlife habitat. Eighty-three species of birds have been observed within the wetland during normal sampling activities. The site is dominated by waterfowl in the winter and wading birds during the spring. Ten species of fish were collected by electric shocking in the spring of 1986. Many large-mouth bass were too large to be sufficiently stunned for capture. All fish collected were identified and measured.

Judgement of Success:

The data collected during the last four years within and adjacent to Agrico Swamp West confirms the project's apparent success. It is evident that the marsh and macroinvertebrate community is well developed and positively reacting to natural environmental stresses. In addition, the project's water quality is excellent and represents no problem to the receiving waters of Payne Creek or the area's groundwater supplies. The documentation of the fish and wildlife utilization of Agrico Swamp within the last two years confirms the project's value as a wetland wildlife resource. Comparative studies in 1988 and 1989 of Agrico Swamp West and selected natural wetlands will enable some comparisons to be made on the richness, abundance, and diversity of these systems.

Contact: Kevin L. Erwin Kevin L. Erwin Consulting Ecologist, Inc. 2077 Bayside Parkway Fort Myers, FL 33901 (813) 337-1505

AGRICO 8.4 ACRE WETLAND

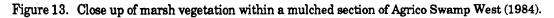
Location:

The 8.4 acre (3.402 hectare) wetland is located at Agrico's Fort Green Mine in the vicinity of Agrico Swamp West. The site was mined in late 1983. Reclamation efforts began within 90 days of mining by pumping tailings into the area in January 1984. The tailings were graded and capped with overburden to complete



Figure 12. Marsh vegetation within a mulched section of Agrico Swamp West (1984).





265

recontouring within one year of the date of ore extraction.

Construction Technique:

Revegetation was initiated by spreading mulch from donor wetlands onto the recontoured surface of the permit area. As with Agrico Swamp West, trees were planted in certain areas. This facet of the project will not be reported here (see Erwin 1987). Revegetation activities were completed in March 1986.

Goals of Project:

The goal of this project is the successful reclamation of a palustrine ecosystem after mining activity as determined by meeting the following specific conditions:

- 1. Mulching has resulted in a multi-specific herbaceous assemblage with a similarity to undisturbed areas.
- 2. Transplanted and seeded hardwood species are viable, surviving and have attained the abundance and species content of at least 400 trees per acre. Cover measurement shall be restricted to those trees exceeding the herbaceous stratum in height and those indigenous species that contribute to the overstory of the mature riverine forest of Payne Creek.
- 3. Vegetation is naturally reproducing (tree species excluded).
- 4. Floral diversity and similarity indices are comparable to those of similar undisturbed offsite communities.

Monitoring Vegetation:

Monitoring of the 8.4 acre marsh community was initiated in May 1986. Three established transects (Figure 14) were monitored during June (spring), August (summer), and December (fall) 1987. The rationale for this sampling strategy was to develop seasonal baseline data corresponding: (1) to the early growing season triperiod; (2) to develop a maximum biomass data base for the summer wet season, and (3) to establish a record of all seasonal species and normal decline of cover/biomasses associated with late fall dormancy. The herbaceous vegetation is monitored using the modified line-intercept technique. Occurrence of non-vegetated areas (Bare ground) throughout the transects has been given the same consideration as vegetative cover. Coverages based totally upon species occurrences (which often total much greater than 100%) may no longer be an acceptable method for determining reclamation success. Results indicate that of the ten most frequent (Table 2) species, two are typically considered to be upland/transitional species, while the remaining eight occur in transitional to inundated areas. Groundsel (Baccharis halimifolia) and broomsedge (Andropogon glomeratus) are the dominant upland/transitional species in the area. Duckweed generally restricted to is (Lemna valdiviana) continuously inundated areas while Polygonum hydropiperoides is typically common within transitional wetland areas. Three of the dominant top ten species, maidencane (<u>Panicum hemitomon</u>), pickerel weed (<u>Pontedaria cordata</u>) and cattail (<u>Typha domingensis</u>), are considered to be tolerant of relatively deep water situations, however, these species (especially maidencane) can tolerate a wide variety of saturated or inundated conditions. The most dominant species on the site is bogrush (Juncus effusus) which is generally associated with areas which range from transitional zones of fluctuation to areas of continual shallow inundation.

The present array of dominant species and the zones of inundation noted during sampling indicate that the wetland is being managed as a shallow, inundated freshwater marsh with a minimal zone of fluctuation and extended hydroperiod. Macrobenthic invertebrate and water quality monitoring commenced in 1988. This data is currently being evaluated.

Judgement of Success:

Current trends indicate the wetland is achieving the completion of successful restoration goals. Continued monitoring will insure the stated specific conditions for the creation of the 8.4 acre wetland are met. The data collected to date indicates that the goal of establishing a well developed, diverse, and reproducing marsh at this site has probably been attained.

Contact: Kevin L. Erwin

Kevin L. Erwin Consulting Ecologist, Inc. 2077 Bayside Parkway Fort Myers, FL 33901 (813) 337-1505

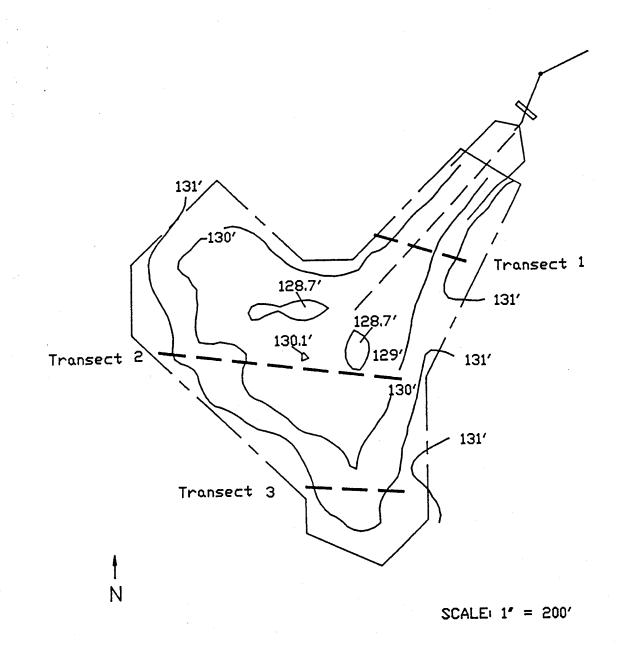
CHARLOTTE COUNTY CORRECTIONAL FACILITY WETLAND MITIGATION PROJECT

Location:

The Charlotte County Correctional Facility is located in south central Charlotte County approximately 13 kilometers north of Fort Myers, Florida. The facility was developed on a 112 hectare parcel containing pasture, pine flatwoods and isolated freshwater marshes that had been impacted by Interstate 75 construction, drainage, and agricultural use. The development of the State prison impacted 19.6 hectares of isolated freshwater marsh and wet prairie habitats.

Construction Technique:

Prior to development a baseline evaluation of topography, vegetation, hydrology, wildlife, and macroinvertebrates was conducted within the wetland areas to be impacted. Wetland substrates (mulch) were evaluated and the depth at which viable seeds, roots, and tubers were found was recorded for all areas. This layer of mulch was then stripped and stockpiled in October, 1987. In early 1988 a 19.6 hectare area (Figure 15) of improved pasture was excavated to the design elevations and contours. The stockpiled wetland mulch was spread and the created marsh area was allowed to fill with water. The created marsh is a part of the facility's surface water management system. Some permanently inundated "pond" areas and uplands were incorporated into the marsh design to create greater habitat diversity. All wetland reclamation activities were completed in June, 1988.



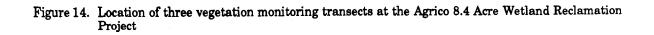
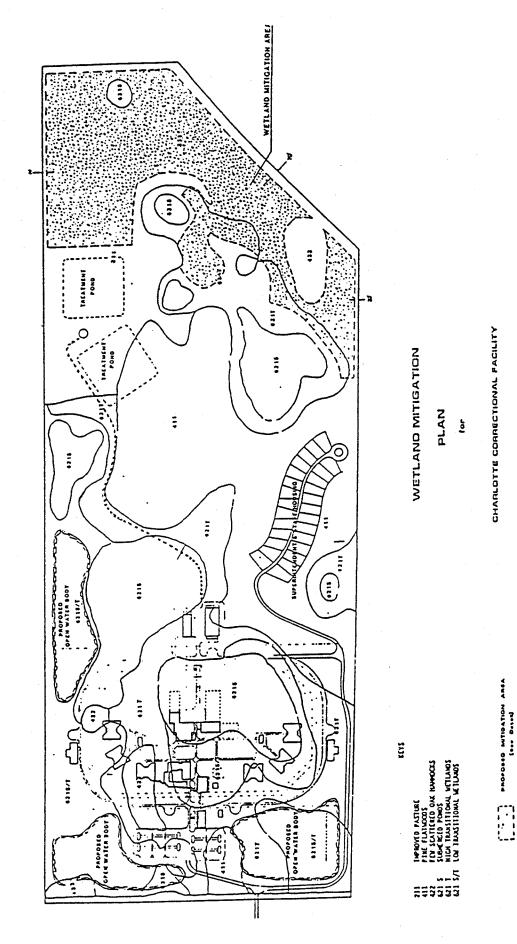


Table 2. Mean frequency of the ten most frequentl	y occurring species at the Agrico 8.4 acre wetland for the
1987 growing season.	

TAXON	RANK	ANNUAL FREQUENCY TOTAL	1987 MEAN FREQUENCY*
Juncus effusus	1	823	61%
Panicum hemitomon	2	766	57%
Lemna valdiviana	3	424	31%
Baccharis halimifolia	4	379	28%
<u>Pontederia cordata</u>	5	296	22%
Polygonum hydropiperoides	6	284	21%
Andropogon glomeratus	7	210	16%
<u>Cyperus haspan</u>	8	164	12%
Paspalum notatum	9	141	10%
Typha domingensis	10	139	10%

* MEAN FREQUENCY = <u>SUM OF FREQUENCY FOR EACH PLOT FOR EACH SEASON</u> 450 FREQUENCY PLOTS X 3 SEASONS



ţ

N

Figure 15. Site plan for the Charlotte County Correctional Facility.

Goals of Project:

The goal of this project is the successful reclamation of an isolated marsh system as mitigation for permitted development of marsh and wet prairie habitats. Postdevelopment wetland monitoring commencing in November, 1988 includes:

- 1. Wetland Floristic Characterization--Multiple quadrats will be evaluated twice annually (dry/wet season) in the wetland conservation (preserve) and mitigation (creation) areas. Permanent quadrats located in the areas of proposed impact (baseline), the preservation and mitigation areas will characterize each wetland macrophyte community by species cover classification. Vegetation monitoring will be conducted semi-annually for a minimum of three complete growing seasons.
- 2. Biological Integrity--Qualitative evaluation of the wetland macroinvertebrates will be made in conjunction with the vegetation monitoring within each wetland macrophyte community. Sampling will be conducted semi-annually, for a minimum of three complete growing seasons. For each qualitative sample, all species will be identified and relative abundance computed. An annual report on monitoring will be submitted to the State of Florida Division of Corrections, the South Florida Water Management District, the U. S. Army Corps of Engineers, and Charlotte County following the end of each annual growing season to fulfill reporting requirements.

3. Hydrological Data--Baseline hydrological data will be collected in wetlands where impacts are to be made and preserved wetlands by the establishment of staff gauges. Regular monitoring of staff gauges will be conducted post-development in the preserved and created wetland areas.

In addition to the vegetation and macroinvertebrate monitoring, fixed point panoramic photographs will be taken at regular intervals and weekly water level readings provided. Observed wildlife utilization in all of the wetlands will be recorded and reported.

Judgement of Success:

The monitoring data collected in the created marsh in November 1988 is contained within the First annual Wetland Mitigation Monitoring Report for the Charlotte County Correctional Institution (KLECE 1989). The created marsh has developed an extensive cover of macrophytes from the wetland mulch (Figure 16). Water levels have been acceptable. Wildlife utilization has been high particularly by waterfowl and wading birds including Florida sandhill cranes (<u>Grus canadensis pratensis</u>) and large numbers of woodstorks (<u>Mycteria americana</u>).

Kevin L. Erwin Consulting Ecologist, Inc.

2077 Bayside Parkway

Fort Myers, FL 33901

(813) 337-1505

Contact: Kevin L. Erwin



A

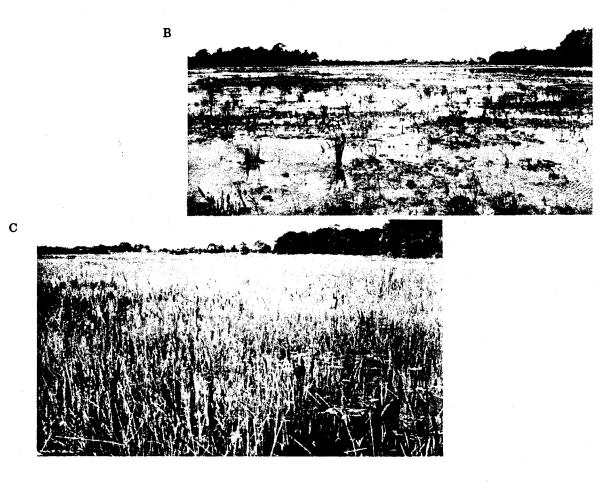


Figure 16. Photographs from the same photo location station showing development of vegetation cover from mulched areas of the Charlotte County Correctional Facility wetland mitigation project (A: 6/16/88, B: 7/5/88, C: 11/11/88).

RESTORATION AND CREATION OF PALUSTRINE WETLANDS ASSOCIATED WITH RIVERINE SYSTEMS OF THE GLACIATED NORTHEAST

Dennis J. Lowry IEP, Inc.

Published information on freshwater wetland creation in the glaciated ABSTRACT. northeastern United States is largely limited to five sources: 1) the results of a workshop held at the University of Massachusetts in 1986 assessing the science base for mitigating freshwater wetland alterations (Larson and Neill 1987); 2) reports on wetland creation efforts associated with a highway project in New York (Pierce 1983, Pierce and Amerson 1982); 3) a report to the Environmental Protection Agency Region I in 1986 examining three mitigation sites (Reimold and Cobler 1986); 4) several earlier papers examining man-made wildlife marshes in New York (Benson and Foley 1956, Cook and Powers 1958, and Lathwell et al. 1969); and 5) a number of scattered papers primarily from symposium proceedings (Butts 1988, Golet 1986, Lowry et al. 1988, and Peters 1988). There is more experience in constructing wetlands than this literature base would indicate, however most of the creation projects have not been documented in published form or in readily available reports. There has been no compilation of the experience obtained from most of the wetland creation projects in the region and there appears to be a general lack of detailed monitoring which would provide data necessary for assessment of results. Most projects seemed to have occurred in New York, Massachusetts, and Connecticut, with relatively few in the other northeastern states.

Long-term, comprehensive studies evaluating the functions of created freshwater wetlands in the region are not presently being conducted. There is, therefore, a need to document the ability of such areas to provide a range of ecological and hydrological functions, rather than just serving as sites where wetland plants grow and that waterfowl visit.

In evaluating future projects involving wetland creation as mitigation for wetland loss in the region, the following critical points should be emphasized:

- 1. The project proposal should provide an assessment of the wetland functions which may be destroyed, the reliability with which they may be replaced, and the risks if they cannot be adequately replaced.
- 2. Goals should be developed based upon the most significant functions. Relatively simple, tangible goals (e.g., % plant cover) may be appropriate in permits, but the goals need to be the result of a thought process focused on replacing wetland functions.
- 3. Proper consideration of hydrology is the most critical factor affecting the success of projects. It is necessary to understand the hydrogeologic setting and water budget of the created area, to have contractors accurately carry out the plans, and to have the means to adjust for errors in design (e.g., water level control measures).
- 4. The majority of projects to date have attempted to create marsh/open water habitats, for reasons explained in the text. Therefore our present capability to create other wetland types, particularly swamps, fens, and bogs, is more in question.
- 5. Every attempt should be made to replace lost wetland in the same hydrogeologic unit and reach of the riverine system associated with the original wetland. The level of detail required in data collection and assessment should increase when this cannot be achieved.
- 6. An understanding of the area where the wetland is proposed to be created is also needed, both to know what is being lost as well as its capability to provide intended functions.
- 7. Detailed consideration of a number of logistical constraints is always necessary. These may include: hydrologic controls, machinery needs, availability of plant stock and soils, sediment and erosion control, wildlife predation, and barriers to human intrusion.

8. Monitoring requirements should depend upon the functions determined to be of most significance at the assessment stage, the extent or proportion of the existing wetland which will be lost, and whether the proposed restoration or creation will be "on-site" with vegetation and soils similar to the existing wetland, or "off-site" under different conditions.

INTRODUCTION - REGIONAL OVERVIEW

The glaciated northeast, for the purpose of this chapter, refers to the portion of the United States east of Ohio which was subjected to the Wisconsin glaciation. This includes New England, most of New York, northeastern Pennsylvania and northern New Jersey. Due to similarities in hydrogeologic settings and ecological communities, much of the chapter may also be applicable to those portions of the north-central states covered by the Wisconsin glaciation. This is largely due to the overwhelming influence which the last glaciation, and the resulting surficial geologic conditions, had on wetland occurrence, form and function (Motts and O'Brien 1981; Novitzki 1981).

The types of wetland covered by this chapter are principally palustrine forested, scrub-shrub, and emergent wetlands which are hydrologically (i.e., by surface water) connected to riverine (and possibly lacustrine) systems (Cowardin et al. 1979). Portions of the chapter may also be applicable to emergent wetlands of riverine and lacustrine systems, as well as aquatic beds of these three freshwater systems. The critical distinguishing features of these wetlands are: (1) they are dominated by vascular hydrophytes, and, (2) they are not hydrologically isolated from watercourses. They typically have both inflowing and outflowing surface water. The extent of such wetlands in the region has not been specifically documented, however estimates range between five and 25% of the total land and water area (Tiner 1984).

Geologic and hydrogeologic settings of the region are varied. This is due largely to the pre-glacial bedrock-controlled topography and subsequent range of depositional environments and resulting surficial deposits. Since the hydrogeologic setting of a wetland in association with its physiographic and topographic location, largely determines wetland hydrology, knowledge of wetland geology is essential to understanding wetland functions and attempting to mitigate for loss of those functions (O'Brien 1987, Hollands et al. 1987, Peters 1988).

Wetland hydrogeologic classification systems specific to the glaciated northeast have been developed by Motts and O'Brien (1981) and Hollands (1987). The categories developed by Novitzki for Wisconsin wetlands are also applicable to this region. Golet and Larson (1974) partly incorporate this into their classification of freshwater wetlands of the area with a "site type" rating.

The majority of the palustrine wetland considered in this chapter is probably an expression of the high water table in stratified sands and gravels. However, wetlands perched on dense glacial till are more abundant than regional inventories typically indicate: in Massachusetts, 48% and 32% of the wetland area is underlain by stratified drift and till, respectively (Heeley 1973). Lake-bottom deposits and alluvium also frequently support palustrine wetlands associated with watercourses.

Wetland soil types also vary, ranging from poorly drained mineral soils to organic soils (histosols and histic epipedons) of varying thicknesses and degrees of decomposition. Although no comprehensive inventory of the relative extent of the various soil types exists, most surface horizons are probably sapric organics or high organic content silt loams (mucky silts). Soil types and properties reflect the hydrologic and biological environment present during their development. Soil types and properties, in turn, influence those components in many ways (e.g., regulating the rate of ground and surface water movement, influencing water chemistry, etc.). The soil component, therefore, requires consideration in mitigation efforts (Maltby 1987, Veneman 1987) because it affects wetland functions.

At present, forested wetland is the most abundant vegetative type among the palustrine wetlands of the northeast (Tiner, U.S. Fish & Wildl. Serv., pers. comm. 1988, Golet and Parkhurst 1981), perhaps comprising as much as 60% of the palustrine wetland area. Forested wetlands are most often dominated by deciduous trees, with red maple (<u>Acer rubrum</u>) the most widespread and abundant species. A comprehensive review of these wetlands is provided by Lezberg (in prep.). The scrub-shrub class is typically dominated by broad-leaved deciduous species, while the emergent wetlands are frequently dominated by robust persistent herbaceous hydrophytes. Types of scrub-shrub wetlands are distinguished locally as sapling or shrub swamps, shrub fen or carr, or shrub bog; emergent wetlands may be distinguished as shallow or deep marsh, wet meadow, fen, or bog.

The climate of the northeast favors wetland development. High annual precipitation is distributed evenly throughout the year. Mean annual precipitation typically exceeds 40 inches (101 cm) and each month has an average rainfall of 3-4 inches; extended droughts are uncommon. In contrast, evapotranspiration is in the r ange of 20-26 inches per year. This provides abundant water for runoff and/or ground water recharge (Motts and O'Brien 1981; NOAA 1979). This celationship does not hold true for the north-central states where annual precipitation exceeds evapotranspiration by a smaller magnitude (Novitzki 1981; NOAA 1979).

The palustrine wetlands bordering riverine systems provide numerous functions depending upon the setting and other characteristics (Larson 1976, Larson and Neill 1987). Key functions are flood storage, water quality maintenance, ground water protection, fish and wildlife habitat, primary productivity, recreation, and aesthetics.

 $\sim 2^{100}$

17

<u>к</u>е,

15.5

S. Com

 (\mathbf{x})

EXTENT TO WHICH CREATION/RESTORATION HAS OCCURRED

Since there are few published documents which describe wetland creation/restoration efforts in the region, much of the following summary is based upon the personal experience of the author.

Palustrine wetlands associated with watercourses have been created by man in the glaciated northeast principally by three main activities: 1) creation of wildlife habitat by federal or state fish and wildlife agencies or private groups such as Ducks Unlimited (many of these are enhancement projects of pre-existing wetlands); 2) inadvertent creation by construction projects such as highways; and 3) intentional creation to mitigate for the loss of wetlands caused by development, most often commercial development or highway construction. A number of stormwater detention facilities have also inadvertently developed wetland plant communities.

Wetlands created by the third process are probably much less common than those created by the first two, yet they are the primary subject of this chapter. The degree to which information or success rates can be transferred from the first two to the third is debatable, since the goals, settings, and resources vary considerably. Golet (1986) raises a clear distinction between wetlands created and managed on public lands by public agencies for specific purposes versus "a myriad of unrelated mitigation projects scattered across the landscape". Nevertheless, wetlands created at such sites as the Great Meadows National Wildlife Refuge in Concord, Massachusetts, or enhanced such as the Great Swamp impoundment in South Kingstown, Rhode Island, are evidence that some projects at some sites can create or enhance wetlands (at least for some values). It is important to note, however, that the setting of such sites can be carefully chosen, and not restricted to the proximity of an

associated development.

Projects of the third type are rapidly expanding in number. Well over 200 small-scale (<2 acres, most <0.5 acre) wetlands have been created in Massachusetts since 1983 (Nickerson, Tufts Univ., pers. comm. 1988). Most of these are probably connected in some manner to riverine systems because of the regulatory requirements for replacing "bordering vegetated wetlands" in that state (310 CMR 10.00). Lowry et al. (1988) provide two case studies of such projects. Tufts University is presently reviewing the status of such replacement wetlands in Massachusetts.

A number of wetland replacement projects have also been carried out in Connecticut, with the most notable associated with the Central Connecticut Expressway. An early review of that site by Reimold and Cobler (1986) rated the mitigation as "ineffective"; however more recent assessments are more favorable (Lefor, Univ. of Connecticut, pers. comm. 1988). Butts (1988) also provides a review of this project as well as several other wetland replacement efforts associated with highway construction in Connecticut.

A number of projects have been constructed in New York state as well, although no compilation is available (Reixinger, N.Y. Dept. of Env. Cons., pers. comm. 1987). The largest wetland mitigation effort in the northeast appears to be that associated with the Southern Tier Expressway in the Allegheny River Valley where 78 acres are being created. Some of the early work for this project is reported by Pierce and Amerson (1982) and Pierce (1983). Prior to final design and construction of the wetlands, a two-year demonstration project was conducted to examine the potential success of several environmental (water depth, soil type) and vegetation planting treatments. A comprehensive description of this work is beyond the scope of this chapter, however, one is provided by Southern Tier Consulting (1987).

Only a few projects appear to have occurred in the glaciated portion of New Jersey to date, with the Hackensack Meadowlands the notable exception. The New Jersey Department of Transportation is in the planning stages of several large replacement wetlands and have a pilot project underway to explore design options.

At least a few inland wetland creation

projects have been constructed in New Hampshire. Two of them were reviewed in one of the few published reports evaluating the success of wetland mitigation projects in the region (Reimold and Cobler 1986). What appears to be the first inland wetland creation effort in Rhode Island is presently (1988) under construction in the northern part of the State where roughly 7 acres is being established to mitigate for wetland filled by the Woonsocket Industrial Highway (Ellis, Rhode Island Dept. of Env. Manage., pers. comm. 1988). No citations for freshwater wetland creation projects in Vermont or Maine were encountered.

GOALS

As the result of regulatory review, the primary goal of most projects is to provide a wetland with an area approximately equal to the wetland which will be lost. Beyond this, the goals (if stated) are usually directed at creation of habitat through the establishment of certain vegetative types. Creation of marsh/open water habitat, possibly with some interspersed shrub growth, is most common. Such habitat is popular for several reasons: 1) projects are usually proposed in areas where forested wetlands are more abundant, thus wildlife benefits are cited or claimed by diversifying habitat conditions, 2) construction logistics are less complex and less expensive, 3) the availability of commercial plant stock is greatest for marsh emergents, and 4) there is little experience in attempting to establish forested, bog, or fen wetlands.

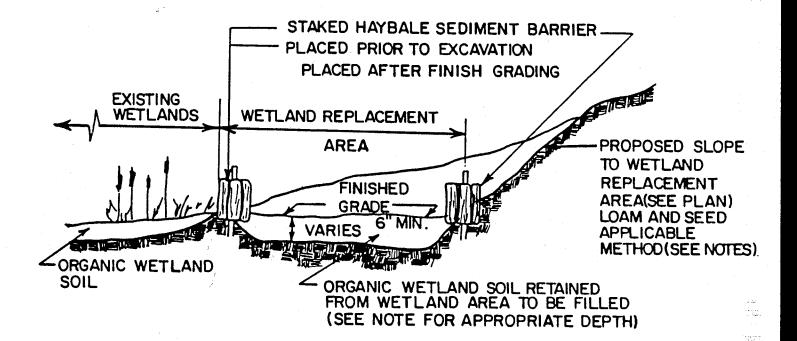
A large percentage of the small projects in Massachusetts amount to adjusting the configuration of the wetland, essentially filling in one location and excavating out a similar size area in an upland adjacent to the same wetland. Thus, many engineering firms have developed "typical wetland replacement area details", such as that shown in Figure 1.

Actual planting of wetland vegetation apparently has been infrequent, and appears to be decreasing. Instead, most projects now rely on natural colonization or growth of existing propagules in soils dredged from the area to be altered and transported to the new area. An attempt is made to establish the proper water regime in order to set the stage for such colonization. Often the only planting is the sowing of an erosion-control seed mixture. Planting of nursery stock of tubers of emergents or small shrubs is infrequent. When it does occur, nursery stock of emergent species is usually obtained from sources in either the north-central states or from the mid-Atlantic region since local sources are scarce. In the New York studies, control plots which were not planted established similar vegetative cover to planted plots, although dispersal of propagules from planted plots was possible. The researchers concluded that, "Although wetland vegetation may become more abundant in a shorter time if plantings are made, the additional cost must be weighed against the fact that wetland vegetation will become established naturally provided a proper environment is available" (Southern Tier Consulting 1987). These studies also found that an effective planting technique was to plant cores of wetland soil from nearby wetlands.

Next to the goal of establishing vegetative cover, probably the most frequent goal is that of providing compensatory flood storage. This may involve straight-forward cut-and-fill procedures within specific elevation intervals, or may require more complex flood routing calculations with hydraulic controls.

Occasionally, the goal of improving water quality maintenance functions is expressed. This may be accomplished by dispersing surface water flow through a non-channelized emergent wetland or by extending surface water detention time within the wetland. The habitat function is, however, most often the focus; goals of maintaining or improving other functions, particularly those related to ground water, are infrequently addressed.

Restoration, as literally defined, has been rare. At best, this has involved removing fill placed illegally in wetlands. Several larger-scale restoration projects are underway or proposed, but the proposed characteristics for the restored wetland are considerably different than pre-existing conditions, at least those encountered within recent times. "Enhancement" designs have been more common, but as noted by Golet (1986), they frequently involve creating marsh and open



WETLAND REPLACEMENT DETAIL

3.72

Figure 1. An example of a typical wetland replacement area detail used by engineering firms.

water habitat out of forested wetlands, often citing wildlife benefits due to the diversification of habitat. Actual replacement, creation, or restoration of forested wetland has rarely been attempted, nor has it been attempted for fens or bogs. Experience, and probably our present capability, is restricted to establishing marsh/open water, wet meadow, and some shrub wetland plant communities.

SUCCESS

As noted by Larson (1987), "the main criterion of wetland replication success today appears to be growth of wetland plants on man-made sites. But with respect to artificially creating detritus and grazing food chains to replicate the full suite of food chain, wildlife and fisheries habitat functions of natural wetlands, science cannot offer guidelines with low risk and high certainty". Without specific guidelines on what constitutes success, any assessment of success is subjective. Regulatory agencies often have the ability to define success relative to the public perception of benefit (Sheehan 1987), thereby allowing specific components to be measured. For the purpose of this review, it is possible only to examine success in terms of the ability to execute specific tasks in a creation project.

Man's ability and success at physically creating a basin or depression in the glaciated landscape which will have a wetland water regime (permanently flooded to intermittently flooded or artificially flooded; Cowardin et al. 1979), and a surface water connection to a riverine system, is probably quite good given some understanding of the hydrogeologic setting, local water table, and/or the surface watershed of the basin. The success at creating the specific water regime needed to support a certain wetland plant community is obviously less, and typically requires the provision for artificial water level control measures (e.g., V-notched weir with flashboard control).

36

The success rate of establishing a predominance of wetland vegetation within a basin appears to vary considerably from site to site. Given the development of a wetland water regime, it seems intuitive that with time, some wetland vegetation will colonize a site. But, establishing the desired plant community depends primarily on creating the proper hydrology, and examples of failures by this criteria exist. Examples of failures of commercially available root stock of emergents and shrubs also exist.

Permanence of the plant community has not been measured in many situations for more than a few years. Work on artificial marshes in New York noted a decline in wetland vegetation over several years, attributed in part to chemical

changes in flooded soils (Benson and Foley 1956, Cook and Powers 1958, Lathwell et al. 1969). Quantitative plant data on a replaced wetland in Massachusetts during the first two growing seasons following construction show increasing diversity and structure of the plant community (Lowry et al. 1988). However, success at establishing the full structure and function of wetland plant communities has not been documented and long-term comprehensive studies are not being conducted. This is particularly true for the soil, ground water, and water quality functions. Since these are infrequently incorporated into objectives, they are usually not judged in the assessment of success. This does not imply that all projects are failures by these criteria, but simply that they are not being measured. The success at creating compensatory flood storage functions is probably good if the system is properly designed and constructed, since this is more of an engineering feat than an ecological process (Daylor 1987).

An individual assessment of success may vary depending upon the time of year or the length of time elapsed since the project was constructed. Projects may be judged too soon after construction or not evaluated for a sufficient time period to determine results. Plant communities typically require several growing seasons to be sufficiently established to judge their eventual status. The only published assessment of wetland creation effectiveness in the northeast examined three sites from 2-24 months after construction, and rated two sites "ineffective" and one "marginally successful" (Reimold and Cobler 1986); the latter site was examined after two years, the other two within one year of construction, indicating a relationship between success rating and time elapsed since construction.

It is generally agreed that the hydrologic component is the most important in creating wetland. In the glaciated northeast, success or failure at creating suitable hydrology depends on the ability to understand the hydrogeologic conditions and to model and control the water budget of the wetland. Secondly, it depends on the ability of site contractors to understand and carry out the intended plans. And thirdly, it depends upon whether means were incorporated into the plan to allow for modifications in the inflow-outflow conditions to adjust for errors in the design. Reasons for success or failure at growing wetland vegetation appear to be unknown. Studies measuring the range of parameters which may influence vegetative growth in this region are not being conducted.

DESIGN OF CREATION/RESTORATION PROJECTS

PRECONSTRUCTION CONSIDERATIONS

A fundamental component of any project proposing to replace or restore a wetland is a demonstration that the area proposed to be lost or restored has been closely examined and assessed. A detailed inventory of the existing wetland's hydrogeologic, hydrologic, soil, and biological characteristics, aimed at assessing the wetland's functions, is necessary. It is necessary to know what will be lost before deciding the potential for (and means to) replace or mitigate for the loss. Functions and values of the existing wetland which are indicated to be most important to the watershed, region, or public perception often become those which the replacement design is most strongly directed at replacing. The level of detail in the inventory should be site-specific, possibly starting with a published assessment methodology which requires basic data gathering (e.g., Adamus 1983) and then proceeding to detailed site data as deemed appropriate (e.g., Larson and Neill 1987). These "preconstruction" considerations are really project review considerations. They address the wetland functions which will be destroyed by a proposed activity, the reliability with which they can be replaced, and the risks (public detriments) if they cannot be adequately replaced.

For example, the significance of wetland hydrogeologic setting should be considered. For a wetland (or portion of one) proposed to be filled, a knowledge of the setting should be demonstrated, geared toward understanding the ground and surface water interactions (recharge-discharge relationships) on a seasonal Further, the significance of those basis. functions to the associated watershed and ground water system (e.g., downstream water supply) should be evaluated. Preliminary data collection and analysis should indicate whether more detailed data is required (Hollands et al. 1987). In most cases, the level of detail required in the data gathering and assessment should probably be related to the extent or proportion of existing wetland proposed to be lost, and whether it will be replaced in the same hydrogeologic setting and. reach of the associated waterway with similar vegetation and soils.

Similarly, soil profiles of the existing wetland are needed with an assessment because they influence ground and surface water interactions, water quality maintenance, flood storage and shoreline erosion functions (Maltby 1987). Again, additional data should be required as appropriate, such as that in Table 1 from Veneman (1987). As stated by Maltby (1987), "more than any other part of a wetland system, the organic horizon component must be the most difficult to re-create, and for practical purposes this may have to be regarded as impossible". Therefore, the significance of altered stratigraphy of deep organics, where present, needs to be considered.

1.00 A. 1.00 A. 1.00 A.

1274 1114

See.

12.2

355

and Sta

. wr

Biological characteristics need to be inventoried to assess habitat and water quality functions, and to identify the presence of species of concern or floristic assemblages unique to the area or region. Finally, all this information needs to be integrated to develop some understanding of the interactions between the hydrogeologic, hydrologic, edaphic, chemical, and biologic components. Even with these data, however, there is an even more difficult task of relating the significance of specific functions within the context of the wetland's watershed or on a more regional scale.

A similar understanding of the characteristics of the area where wetland creation is proposed is necessary, both to understand what is being lost or altered in that area as well as the capability of the area to give rise to the intended conditions. Test borings should be conducted to understand subsurface stratigraphy as it relates to hydrogeologic properties and to gather water table information. An estimated water budget under proposed conditions should be considered to aid in determining final water regimes.

The feasibility of constructing the project in the desired location should be considered from a logistical viewpoint as well. Hydrologic controls (e.g., diversions, temporary drawdowns) necessary to facilitate construction, machinery necessary to accomplish the work, source and suitability of vegetation, and soils to be used as substrate all need to be evaluated.

CRITICAL ASPECTS OF THE PROJECT PLAN

Project plans should be reviewed with the objective of determining the probability of replacing the functions and values of the Data on soils required for evaluation of the mitigation of specific wetland functions as defined by Adamus and Stockwell (1983) (from Veneman 1987). (x) = parameter is required to assess specific wetland function. Table 1:

ik P

		Soils			Чe	Wetla	and	F UDC	FUNCTIONS			Monitorin	ring
Level	Parameter	Organic Miner	all	11	111	1 I V	> >	۲۱	V I I V	1117	X XI	Requi	red
I. Minimum Data	General description	×	×	×	×	×	×	×	×	×	×	×	
Required	Soil profile	×	×	×	×	×	×	×	×	×	××	×	
	Soil survey	X X	×	×	×	×	×	×	×	×	××	×	
	information												
	Physical parameters	×	×	×	×	×	×					×	
	Chemical parameters	×					×	×				×	
II. Detailed Data	Fiber content	×	×		×	×			×			×	
Required	P-retention	×			×		×	×				×	
	Pore water analysis	×					×	×				×	
	Alkalinity exch.	×					×	×	×			×	
	acidity												
	Seedbank capacity	××			×	×	×	×	×	×	××	×	
	Soil organisms	×						×	×			×	
III. Highly	Clay Character-	×			×						×		
Detailed	ization												
Data	Microbes:												
Required	Decomposition	×					×	×		×		×	
	ldentification	×					×	×				×	
	Heavy metals	×					×	×				×	
	Pesticides	×					×	×				×	•••.
	Gas analysis	×					×	×	×	×	×		
	Peat features	×									×		
	Temperature regime	×						×					

280

V = Nutrient retention and removal, V = Nutrient retention and removal, VI = food chain support, /II = Habitat for fisheries,

- Ushitat for uildlifa

117

III = Shoreline anchoring and dissipation of erosive forces,

IV = Sediment trapping,

I = Ground water recharge and discharge,
 II = flood storage and desynchronization,

Wetland Functions:

wetland, not just the probability of growing wetland vegetation. While it may be appropriate to establish relatively simple goals (e.g., establishing 75% vegetative cover within two growing seasons, etc.), an understanding of the existing wetland and its functions, and the need to recreate that wetland in a similar setting in an attempt to replace those functions, should not be abandoned. If this is done, more tangible goals for establishing wetland hydrology, soils, and vegetation may be sufficient for project design.

As noted, probably the most critical aspect of any wetland creation or restoration plan is that of hydrology. It should be well documented that the proposed hydrologic regime can be established. Initially, this requires demonstrating that the hydrogeologic setting is conducive to the proper ground water regime, or that the surface watershed will be sufficient to drive the system. In situations where the creation is an extension of an existing wetland and proposed conditions are similar to those in the existing wetland, establishing similar grades on suitable soils should be sufficient to create proper hydrology. This is probably an optimum situation, since there will be an unrestricted hydraulic connection to an existing wetland. Every attempt should be made to replace the wetland within the same hydrogeologic unit and reach of the riverine system associated with the original area.

In situations where more restricted hydraulic connections are proposed, modeling of the water budget and provision for surface water level controls to correct for inaccurate predictions are possible requirements. V-notched weir outlets having the capability to insert flashboards to adjust water levels within intervals of several inches are often advisable, although eventually a more permanent invert may be desired.

At a basic level, the suitability of the soils or substrate to provide a proper growing medium for the proposed vegetation under the intended water regimes should be examined. This should include nutritional status and other chemical parameters under the potential redox states likely to develop. The thickness of the soils to be deposited should be specified. Soils should be sufficient to support the intended vegetation or provide other functions such as ground water discharge control or pollution attenuation. The significance of the changes in soil stratigraphy as they influence ground and surface water interactions should be examined. Excavations should proceed to subgrades based upon a knowledge of how thick wetland soils will be when they are deposited. Additional issues requiring attention include: 1) the ability to physically handle and grade the soils to the

elevations called for (e.g., is there a need for low ground-pressure machinery?), 2) the need for water level control during deposition of the soils, 3) water quality concerns during drawdown and movement of organic or fine-grained mineral sediments, and 4) sedimentation and erosion control measures needed pending establishment of vegetative cover. In general, proposed contouring should reflect the most gentle slopes possible; ideally they should be less than 3% and rarely exceed 8%.

Revegetation proposals should be limited to the use of species indigenous to the region which are compatible with the planned hydrologic and soil conditions. Particular chemistry requirements of proposed species should be considered (e.g., pH requirements or limitations). Commercial stock should, preferentially, be from northeastern nurseries since the success of many species appears to decline with shipping. Transplanting from nearby wetlands is advisable if the source is sufficient to allow the needed quantities by transplanting from random, dispersed locations within the wetlands. This option has the advantage of including the entire biological system associated with the root systems.

Wherever feasible, an attempt should be made to either transplant as much vegetation from the original wetland as possible (particularly shrubs) or to transport the upper 6-12 inches of soil from this area (separately from the remaining soil profile) and re-deposit it as the surface horizon for the created wetland. This will enable the existing propagules to regenerate quickly. Even if this is not feasible, the planting of tubers for emergents is often questionable. Given the proper soils and hydrology, such species should colonize the area within two to three growing seasons. However, if more rapid revegetation is desired, planting tubers is appropriate, typically at spacings of 18-36 inches. If rapid establishment of temporary cover is needed, a fast-growing annual grass (e.g., millet) or a perennial grass which is acceptable to include in the plant community can be planted. Because of the length of time shrubs require to colonize a site, planting them is worthwhile. The planting of large saplings of wetland tree species may also be desirable, to encourage development of shrub and forested plant communities. However, it is probably impractical to attempt establishing mature trees. If ground cover is not established by the end of the first growing season, exposed soil surfaces should be straw-mulched or comparably covered (netted if inundated and potentially subject to flowing water) to minimize erosion during the non-growing season.

Wildlife predation, particularly by Canada geese and muskrat, has proven to be a major concern at some sites during the revegetation process (pers. exp.). The probability of these species impairing the success of the developing wetland community should be a legitimate concern in permitting processes. Proposals should address control strategies for such predation in certain high-risk locations.

Provision should be included in permits for replanting in the event of predation, poor initial growth, or growth for only a few years. Generally, replanting measures should be limited to major failures (>30%?) of planted stock to avoid disturbing the surviving population. Similarly, to avoid disturbance of the developing vegetation, physical barriers to human intrusion, such as snow-fencing, may be warranted in high-use areas. Providing a vegetated buffer (e.g., shrub thickets) between the replacement area and surrounding developed land is often needed in the long run, and should be considered as part of the mitigation plan.

The preferred time of year for construction is site-specific depending on hydrologic factors, breeding of fish and wildlife, logistical constraints (e.g., working in frozen organic soils), optimum times for planting, downstream concerns, etc. Sites subject to major flood events should obviously be left alone during times of high flood potential. Construction should be timed to minimize impacts to breeding activities of sensitive fish and wildlife species. The optimum time for planting most of the emergent species appears to be early spring; shrubs and saplings are best planted in either spring or fall, but summer plantings may occur if sufficient watering can be provided.

Active reintroduction of fauna for most projects is probably not necessary, as natural colonization will usually occur as (if) conditions become suitable, however, this should be documented by monitoring. There may be specific situations where particular species, perhaps of a concerned status, should be reintroduced.

Ideally, wetland creation/restoration projects will not be dependent upon long-term, continued management; it may be unrealistic to believe that many private projects will implement such plans effectively. The optimum plan sets the conditions (hydrology, soils, elevations) for wetland development, perhaps with some initial adjustments of water regime via outlet control modifications. To the extent possible, control of "undesirable" exotics (Lythrumsalicaria, Phragmites australis) is an appropriate goal. Maintenance of a "successional sere" (or particular plant community) by, for example, continual cropping of naturally colonizing wetland tree species, is probably not appropriate; projects which infer an enhancement of wetland functions by replacing forested conditions with emergent habitat requiring such management are of questionable value.

MONITORING

Monitoring of the replacement/restoration wetland should be a requirement of every project. What to monitor and the level of detail are, again, site-specific. They depend largely on the functions determined to be most significant at the assessment stage. The sliding-scale approach presented in Larson and Neill (1987) seems appropriate: three levels of data requirements are proposed for each of the hydrology, soils and vegetation components, ranging from minimum to highly detailed data (see Table 1 for soils example). The objective of the monitoring should be to develop an understanding of the functions being provided over time by the replacement area in comparison to those which were provided by the lost area.

At a minimum, plant species composition, density and cover data should be obtained yearly for an extended period, perhaps for a five-year period following construction. Caution should be taken, however, not to relate vegetative growth success to success at replacing wetland functions (Larson 1987). Data on water regimes, water chemistry, soil conditions, ground and surface water interactions (e.g., nested peizometers), and wildlife use should be considered. Monitoring requirements should be greater in situations where there is little prior experience to draw upon, such as in creating/restoring forested wetlands. The duration of such monitoring also needs to be extended.

Deficiencies in the created or restored wetland indicated by the monitoring may require implementation of corrective measures. These again are site-specific; however, flexibility should be built into any permit to enable such measures.

INFORMATION GAPS AND RESEARCH NEEDS

Long-term research needs to be conducted on wetland aspect of virtually every creation/restoration to begin to answer the many gaps in our present knowledge, primarily concerning the significance of existing wetland functions and our ability to create those functions locations. From different the яt hydrogeologic/hydrologic perspective, further research is needed to examine the role of wetlands in ground and surface water interactions in different hydrogeologic settings of the glaciated northeast, and then to determine when this role becomes critical to watershed functions and whether it can be replaced by moving the wetland in the landscape. Studies such as those conducted by O'Brien (1987) on two wetlands in eastern Massachusetts need to be repeated on other sites. Because of the uniqueness of each wetland setting in the glaciated landscape, however, the transferability of data from one site to another is always in question. As summarized by O'Brien (1987), the difficult task of ground water investigation is to define the role of the wetland in the larger ground water regime, to show how alteration will affect that ground water regime, and to predict the effect of the mitigation on the ground water".

On a more applied level, information is needed concerning the success rate of creating wetlands in different hydrogeologic settings. Is the potential for success greater in stratified sand and gravel through excavation into the saturated zone and creation of a water-table wetland, or by creating perched conditions on low-permeability tills and relying on surface water inputs to drive the system?

In terms of soils, we need to know in what situations it is critical to use true organics to maintain recharge-discharge relationships and water quality functions. The significance of disturbed organic soil profiles in relation to these processes is another question. Further, we need to know more about the chemical changes and resulting water quality concerns and/or impediments to plant growth which occur when wetland soils are dewatered, physically disturbed, and subjected to possibly different water regimes and therefore different redox patterns.

Much research is needed on why planting measures are successful on one site and fail on another. In what situations is fertilization or liming necessary? Horticultural expertise is needed in propagation and planting of wetland species to improve the success rate of this most basic of goals. Questions also remain natural colonization of concerning when vegetation is preferable to planting of commercial stock or transplanting from nearby wetlands. Finally, to what extent should success of the created/restored wetland be assessed by the success of the vegetative component: is there a direct correlation between vegetative composition and structure and the presence or degree of other wetland functions?

LITERATURE CITED

- Adamus, P. 1983. A Method For Wetland Functional Assessment. USDOT FHWA Report No. FHWA-IP-82-24.
- Butts, M.P. 1988. Status of wetland creation/mitigation projects on state highway projects in Connecticut, p. 13-18. In M.W. Lefor and W.C. Kennard (Eds.), Proceedings of the Fourth Connecticut Institute of Water Resources Wetlands Conference, "Wetlands Creation and Restoration", November 15, 1986, Univ. of Connecticut, Storrs, Connecticut.
- Benson, D. and D. Foley. 1956. Waterfowl use of small, man-made wildlife marshes in New York State. <u>N.Y. Fish and Game Journal</u> 3(2):218-224.
- Cook, A.H. and C.F. Powers. 1958. Early biochemical changes in the soils and waters of artificially created marshes in New York. <u>N.Y. Fish and Game Journal</u> 5(1):9-65.
- Cowardin, L.M., V. Carter, F.C. Golet, and E.T. LaRoe. 1979. Classification of Wetlands and Deepwater Habitats of the United States. U.S. Fish and Wildl.

Serv. FWS/OBS-79/31.

- Daylor, F.F. 1987. Engineering considerations in wetlands mitigation, p. 101-114. In J.S. Larson and C. Neill (Eds.), Mitigating Freshwater Wetland Alterations in the Glaciated Northeastern United States: An Assessment of the Science Base. Proceedings of a workshop at the Univ. of Massachusetts, Amherst, Sept. 29-30, 1986. Univ. of Massachusetts Environmental Institute Publ. No. 87-1.
- Golet, F.C. 1986. Critical issues in wetland mitigation: a scientific perspective. <u>National Wetlands</u> <u>Newsletter</u> 8(5):3-6.
- Golet, F.C. and J.S. Larson. 1974. Classification of Freshwater Wetlands in the Glaciated Northeast. U.S. Fish and Wildl. Serv. Resource Publ. 116. Bureau of Sport Fisheries and Wildlife, Washington, D.C.
- Golet, F.C. and J.A. Parkhurst. 1981. Freshwater wetland dynamics in South Kingston, Rhode Island.

Environ. Manage. 5:245-251.

- Heeley, R.W. 1973. Hydrogeology of wetlands in Massachusetts. M.S. Thesis, Univ.of Massachusetts, Amherst.
- Hollands, G. 1987. Hydrogeologic classification of wetlands in glaciated regions. <u>National Wetlands</u> <u>Newsletter</u> 9(2):6-9.
- Hollands, G., G.E. Hollis, and J.S Larson. 1987. Science base for freshwater wetland mitigation in the glaciated northeastern United States: hydrology, p. 131-143. In J.S. Larson and C. Neill (Eds.), Mitigating Freshwater Wetland Alterations in the Glaciated Northeastern United States: An Assessment of the Science Base. Proceedings of a workshop at the Univ. of Massachusetts, Amherst, Sept. 29-30, 1986. Univ. of Massachusetts Environmental Institute Publ. No. 87-1.
- Larson, J.S. 1976. Models for Assessment of Freshwater Wetlands. Water Resources Research Ctr., Univ. of Massachusetts, Amherst. Publ. No. 32.
- Larson, J.S. 1987. Wetland mitigation in the glaciated northeast: risks and uncertainties, p. 4-16. In J.S. Larson and C.S. Neill (Eds.), Mitigating Freshwater Wetland Alterations in the Glaciated Northeastern United States: An Assessment of the Science Base. Proceedings of a workshop at the Univ. of Massachusetts, Amherst, Sept. 29-30, 1986. Univ. of Massachusetts Environmental Institute Publ. No. 87-1.
- Larson, J.S. and C. Neill (Eds.). 1987. Mitigating Freshwater Wetland Alterations in the Glaciated Northeastern United States: An Assessment of the Science Base. Proceedings of a workshop held at Univ. of Mass., Amherst. September 29-30, 1986. The Environmental Institute Publ. No. 87-1.
- Lathwell, D.J., H.F. Mulligan, and D.R. Boudin. 1969. Chemical properties, physical properties and plant growth in twenty artificial marshes. <u>N.Y. Fish and Game Journal</u> 16(2):158-183.
- Lezberg, A. (in prep.). The Ecology and Conservation of Northeastern Deciduous Forested Wetlands. Massachusetts Audubon Society Environmental Science Dept.
- Lowry, D.J., E.R. Sorenson, and D.M. Titus. 1988. Wetland replacement in Massachusetts: regulatory approach and case studies, p. 35-56. In M.W. LeFor and W.C. Kennard (Eds.), Proceedings of the Fourth Connecticut Institute of Water Resources Wetlands Conference, "Wetlands Creation and Restoration", November 15, 1986, Storrs, Connecticut.
- Maltby, E. 1987. Soils science base for freshwater wetland mitigation in the northeastern United States, p. 17-52. In J.S. Larson and C. Neill (Eds.), Mitigating Freshwater Wetland Alterations in the Glaciated Northeastern United States: An Assessment of the Science Base. Proceedings of a workshop at the Univ. of Massachusetts, Amherst, Sept. 29-30, 1986. Univ. of Massachusetts Environmental Institute Publ. No. 87-1.
- Motts, W.S. and A.L. O'Brien. 1981. Geology and Hydrology of Wetlands in Massachusetts. Pub. No.

123. Water Resources Research Center, Univ. of Mass., Amherst.

- NOAA. 1979. Climatic Atlas of the United States. Washington, D.C.
- Novitzki, R.P. 1981. Hydrology of Wisconsin Wetlands. U.S. Geol. Surv. and Univ. Wisconsin-Extension Geol. and Natural Hist. Surv. Info. Circ. 40.
- O'Brien, A.L. 1977. Hydrology of two small wetland basins in eastern Massachusetts. <u>Water Resources</u> <u>Bulletin 13(2):325-340.</u>
- O'Brien, A.L. 1987. Hydrology and the construction of mitigating wetland, p. 82-100. In J.S. Larson and C.S. Neill (Eds.), Mitigating Freshwater Wetland in the Glaciated Northeastern United States: An Assessment of the Science Base. Proceedings of a workshop at the Univ. of Massachusetts, Amherst, Sept. 29-30, 1986. The Environmental Institute Publ. No. 87-1.
- Peters, C.R. 1988. The significance of hydrogeology to the mitigation of functions in freshwater wetlands of the glaciated northeast. In J.A. Kusler, M.L. Quammen, and G.Brooks (Eds.), National Wetland Symposium: Mitigation of Impacts and Losses. Association of State Wetland Managers, Berne, New York.
- Pierce, G.J. 1983. New York State Department of Transportation Wetland Construction. <u>National</u> <u>Wetlands Newsletter</u> 5(6): 12-13.
- Pierce, G.J. and A.B. Amerson. 1982. A pilot project for wetlands construction on the floodplain of the Allegheny River in Cattaraugus County, New York, p. 140-153. In R.H. Stoval (ed.), Proceedings of the Eighth Annual Conference on Wetlands Restoration and Creation. Hillsborough Community College, Tampa, Florida.
- Reimold, R.J. and S.A. Cobler. 1986. Wetlands Mitigation Effectiveness. A Report to the EPA Region I, Contract No. 68-04-0015.
- Sheehan, M.J. 1987. Regulating Success. New England Division, Army Corps of Engineers. Unpubl. draft manuscript.
- Southern Tier Consulting. 1987. Wetland Demonstration Project, Allegheny River Floodplain. State of New York Dept. of Transportation, Federal Highway Administration contract #D250336-CPIN 5119.01.321.
- Tiner, R.W. 1984. Wetlands of the United States: Current Status and Recent Trends, U.S. Fish and Wildlife Service, National Wetland Inventory Project, Washington, D.C.
- Veneman, P.L.M. 1987. Science base for freshwater wetland mitigation in the northeastern United States: soils, p. 115-121. In J.S. Larson and C. Neill (Eds.), Mitigating Freshwater Wetland Alterations in the Glaciated Northeastern United States: An Assessment of the Science Base. Proceedings of a workshop at the Univ. of Massachusetts, Amherst, Sept. 29-30, 1986. Univ. of Massachusetts Environmental Institute Publ. No. 87-1.

APPENDIX I: PROJECT PROFILES

The following brief project profiles are representative of wetland creation projects in the northeast. They are obviously not intended to be a comprehensive listing, nor was any attempt made to critically review the status/success of the sites.

ANDOVER BUSINESS PARK, ANDOVER, MASSACHUSETTS

Project Purpose: Construction of office park; wetland fill-in occurred for access road, additional wetland alteration occurred for flood-storage compensation.

Wetland Type/Area Lost: 1.5 acres palustrine scrubshrub & palustrine emergent marsh with channelized stream.

Wetland Type/Area Created: 1.5 acres palustrine emergent marsh with non-channelized surface flow.

Procedure: Excavation, re-grading of original soils, no plantings, water level control via culverts.

Status: Completed spring of 1984. Monitoring of plant species composition and cover for 3 years. See Lowry et al. (1988).

COULTER DRIVE ACCESS ROAD, CONCORD, MASSACHUSETTS

Project Purpose: Construction of access road.

Wetland Type/Area Lost: 6000 square feet palustrine scrub-shrub, 9000 square feet palustrine emergent marsh, 5000 square feet palustrine open water.

Wetland Type/Area Created: 12000 square feet palustrine scrub-shrub, 14000 square feet palustrine emergent marsh, 3000 square feet palustrine open water.

Procedure: Excavation, re-grading of original soils for emergent and shrub portions (no soils placed in open water area), planting of shrubs but not emergents.

Status: Completed spring of 1984; plant species composition data obtained for 3 years. See Lowry et al. (1988).

SKY MEADOW, DUNSTABLE, MASSACHUSETTS & NASHUA, NEW HAMPSHIRE

Project Purpose: Construction of golf course and condominiums. Wetland filling/excavation occurred for golf course.

Wetland Type/Area Lost: Approximately 8-10 acres of palustrine forested on relatively deep (up to 30 feet) peat.

Wetland Type/Area Created: Restoration plan proposes to establish 3 acres of palustrine emergent marsh, 2 acres of palustrine scrub-shrub, and 1 acre palustrine aquatic bed around 3 acres palustrine open water.

Procedure: Re-grading with drag-line equipment. Planting of over 30,000 tubers of emergents and 1000 shrubs.

. .a...

Status: Restoration completed during summer of 1988. Monitoring of plant and wildlife communities required by 404 permit.

SYFELD SITE, KEENE, NEW HAMPSHIRE

Project Purpose: Construction of shopping center.

Wetland Type/Area Lost: Estimated to be 10-13 acres of palustrine forested and palustrine open water.

Wetland Type/Area Created: 5 acres of palustrine open water.

Procedure: Excavation.

Status: Unknown.

DIGITAL EQUIPMENT CORPORATION, LITTLETON, MASSACHUSETTS

Project Purpose: Office park construction; wetland created out of construction-phase sedimentation pond to accept and treat treated sewage effluent and parking lot runoff.

Wetland Type/Area Lost: None.

Wetland Type/Area Created: Approximately 1 acre palustrine emergent marsh.

Procedure: Placement of progressively finer mineral substrate (rock to gravel to sand) in deep pond, covered with geotextile fabric and then organic soils; planted with emergents.

Status: Project completed circa 1985. Monitoring unknown, although wetland appears healthy.

FAFARD COMPANIES, MILFORD, MASSACHUSETTS

Project Purpose: Office park construction; wetland

filling for access road.

Wetland Type/Area Lost: Acre palustrine forested.

Wetland Type/Area Created: Palustrine open water and palustrine emergent marsh, approximately 1 acre.

Procedure: Excavation followed by replacement of original wetland soil.

Status: Project partially completed in 1985, additional wetland area under construction in 1987 and 1988.

TAMPOSI AND NASH, NASHUA, NEW HAMPSHIRE

Project Purpose: Construction of industrial park.

Wetland Type/Area Lost: 1.9 acres palustrine emergent marsh.

Wetland Type/Area Created: 1.7 acres palustrine emergent marsh.

Procedure: Unknown.

Status: Constructed fall of 1984; present condition unknown.

NEW LONDON AND NEWINGTON, CONNECTICUT, CONNECTICUT DEPARTMENT OF TRANPORTATION

Project Purpose: Construction of highway.

Wetland Type/Area Lost: 20 acres palustrine forested/palustrine scrub-shrub/palustrine emergent marsh.

Wetland Type/Area Created: 22 acres palustrine open water/palustrine emergent marsh.

Procedure: Excavations.

Status: Constructed in summer of 1985; see Butts (1988).

PORTSMOUTH HOSPITAL, PORTSMOUTH, NEW HAMPSHIRE

Project Purpose: Construction of new hospital.

Wetland type/Area Lost: 4 acres palustrine emergent marsh.

Wetland Type/Area Created: Palustrine emergent marsh/palustrine open water.

Procedure: Excavation followed by re-grading of soils from original wetland.

Status: Constructed in 1986. Plant species composition data being obtained.

SOUTHERN TIER EXPRESSWAY/ALLEGHENY RIVER VALLEY, NEW YORK

Project Purpose: Highway construction.

Wetland Type/Area Lost: 43 acres.

Wetland Type/Area Created: Palustrine emergent marsh/palustrine open water: 78 acres.

Procedure: See Pierce 1983.

Status: See Southern Tier Consulting 1987.

REGIONAL ANALYSIS OF THE CREATION AND RESTORATION OF KETTLE AND POTHOLE WETLANDS

Garrett G. Hollands IEP, Inc.

ABSTRACT. Kettles are topographic basins created by a variety of glacial processes and occur randomly throughout glaciated regions. They are associated with both permeable and impermeable deposits. Kettle wetlands can have complex hydrology but are divided into two general hydrologic types: those having no inlet or outlet streams, and those associated with surface water streams. Kettle ground water hydrology is generally described as that associated with permeable deposits where ground water is an important part of their water balance, and that associated with low permeability deposits where ground water is not the dominant element of their water balance. Complex relationships of surface water, ground water, water chemistry and other hydrologic elements combine to create water balances. This has been documented in the Prairie Potholes region where site specific hydrologic research has been conducted. Specialized soils and vegetation occur in kettles with unique hydrology. Kettle wetlands have wetland functions similar to other freshwater wetland types.

Kettle-like wetlands have been created by man for a variety of purposes. Creation of kettles for mitigation has occurred at only a few locations. Renovation of Prairie Potholes has occurred with success.

Creating kettle wetlands is similar to other types of freshwater wetland creation, except where unique vegetation and hydrology are involved and replication may be a complex, technical effort. Identification of limiting factors is critical to wetland creation. Typical factors important to kettle wetlands are: surface water hydrology, ground water hydrology, stratigraphy, soils, and water chemistry. Depending upon the goals of the project, other limiting factors may include: nuisance animals, long term maintenance/monitoring, lack of funds, and disposals of excavated soil.

The primary concern in creating kettle wetlands is the establishment of the proper hydrology. This normally requires mid-course corrections in design during construction to establish proper post-construction hydrology.

Critical research needs include studies on microstratigraphy, geochemical processes, the properties of organic soil, and the details of hydrology.

INTRODUCTION

There is little literature available concerning the subject of wetland creation and restoration. Literature available specific to kettle and pothole wetland restoration and creation is even more scarce. This chapter defines what kettles and pothole wetlands are and cites the small amount of literature available to describe these wetlands. The portions of this chapter which discuss wetland creation and restoration are based upon interviews with those people who have had actual experience, primarily in restoration, and my own experience in creating kettle and through-flowing wetlands in Massachusetts.

DEFINITION OF WETLAND TYPES

The word "kettle" is a glacial geologic term which applies to basins created by ablation of buried glacier ice in glacial drift (Flint 1971, American Geological Institute 1972). The term "kettlehole" is an improper term. The term "pothole" is synonymous with the term "kettle" and is generally used in the prairie states. Other terms such as "ice-block cast" (Kaye 1960) and "circular disintegration ridge" (Clayton 1967) are also used throughout the geologic literature to further subdivide and classify kettles. It is sufficient to say that there are a large number of types of kettles which were formed in highly variable sedimentary environments associated with wasting glaciers. Kettles are a subtype ice-disintegration feature (Flint 1971) and are specifically related to buried ice.

Three basic types of kettles (Flint 1971) occur: (1) those associated with coarse-grained stratified drift; (2) those associated with glacial till; and (3) those associated with a combination of till and stratified drift, both fine and course grained. Kettles occur less commonly in till than in stratified drift. Kettles in stratified drift tend to have regular shapes, whereas kettles in till are generally irregular.

Flint (1971) recognized three sources of kettle origin: (1) buried ice projecting through stratified drift; (2) buried ice below and covered with stratified drift, and (3) ice buried within or on top of stratified drift. Each type creates a different depth of depression from deepest to shallowest, respectively. The first may have till exposed in the bottom whereas the bottoms of the latter two generally contain stratified drift.

Flint (1971) also stated that....

"Kettles are peculiar to the terminal zone of a glacier where thinning is actively in progress. Many occur at the proximal bases of end moraines where thin glacier termini stagnated and became detached and covered with till, possibly by overriding ice from upstream. In some areas a peripheral belt of glacier ice many kilometers in width becomes stagnant and separates into isolated masses chiefly through meltwater ablation. Stratified drift deposited upon and between such masses creates extensive complexes of kettles."

Flint (1971) chose to differentiate depressions in which till predominates from those predominated by stratified drift. He subdivided depressions where till predominates into two broad classes: hummocky ablation drift and disintegration ridges. The term "ground moraine" has been used by some geologists to map areas where these features are common.

Hummocky ablation drift is a random assemblage of hummocks, ridges, basins, and small plateaus, without pronounced parallelism and without significant form or orientation (Flint 1971). Two processes of creation of hummocky ablation drift were described. Ablation drift may form on top of wasting glacier ice and be slowly dropped onto the land surface as the ice melts. The second way occurs as the glacier melts upwards from its base. A combination of the two processes was probably common. Many prairie potholes occur in this type of terrain.

Disintegration ridges are orderly rather than chaotic features, generally long, straight, or curved ridges of till or stratified drift and in some cases associated with valleys. Some are circular or ring shaped (Clayton 1967). They are the result of the filling of crevices and other openings in disintegrating ice, by both downwasting and upward-wasting processes.

More complex kettles occur such as ice-walled lakes (Clayton and Cherry 1967). They were formed when lakes occurred on top of wasting glacier ice. Subsequent melting of the ice created depressions rimmed with gravel and underlain by fine-grained lacustrine sediments. They are common features of central North America.

The American Geological Institute (1972) defines kettles in the following manner:

a .

"kettle [glac geol]: A steep-sided, usually basin or bowl-shaped hole or depression without surface drainage in glacial-drift deposits (esp. outwash and kame), often containing a lake or swamp, and believed to have formed by the melting of a large, detached block of stagnant ice (left behind by a retreating glacier) that had been wholly or partly buried in the glacial drift. A kettle is usually 10-15 m deep, and 30-150 m in diameter. Cf: pothole [glac geol.] Syn: kettle hole; kettle basin."

Whereas most kettles are associated with continental glaciation, kettles are also associated with end moraines and outwash of mountain glaciation. Some kettle-like features are associated with rock glaciers and other periglacial features, while others have been created by eolian processes (deflation basins) or animal activities (buffalo wallows). Many kettles have been created by glacial activities but modified by the eolian activities of deflation and deposition, and animal activities including those of man.

In summary, ice disintegration features, of which kettles are the topographically negative or depression feature, result from the separation and disintegration of a marginal belt of ice. This condition occurs where and when the ice is thin and stagnant or very slowly flowing. In the northern Great Plains, till is the dominant material of kettles. In areas of more regional relief, such as the New England, Mid Atlantic and Mid West states, stratified drift predominates. For the purposes of this chapter the terms "kettle" and "pothole" are synonymous. They refer to any depression which was formed by glacial, periglacial, or eolian processes, and occur on glacial deposits of the Pleistocene Epoch.

GEOGRAPHIC REGION

Kettle wetlands occur only in those portions of the United States which were glaciated during the Pleistocene Epoch (2 million to 10,000 year B.P.). This area includes all or portions of Maine, New Hampshire, Vermont, Massachusetts, Rhode Island, Connecticut, New York, New Jersey, Pennsylvania, Ohio, Indiana, Illinois, Wisconsin, Minnesota, Iowa, Kansas, Nebraska, North Dakota, South Dakota, Montana, Idaho, Washington, Colorado, Utah, Oregon, and California. Alaska is not included in this discussion but contains numerous kettles of glacial and periglacial origin. $\frac{1}{2}$

0.00

in inte Councile

HYDROLOGY

Hydrology is believed to be the most dominant limiting factor controlling the occurrence of a wetland (Hollands, Hollis, and Larson 1987); therefore emphasis on hydrology is given in this chapter. Classification of kettle hydrology has been most specific in the prairie pothole region of the northern Great Plains (Meyborm 1966, Sloan 1970, Steward and Kantrud 1971, Eisenlohr et al. 1972, Malo 1975, Millar 1976, Winter and Carr 1980, Winter 1983). Kettles have been included in other hydrologic and vegetative classifications of wetlands (Shaw and Fredine 1956, Heely 1973, Golet and Larson 1973, Hollands and Mulica 1978, Cowardin et al. 1979, Novitzki 1982, Hollands 1987).

A number of attempts have been made to simplify the hydrogeologic classification of wetlands, but they also point out the complexity of wetland hydrology. Kettle wetlands are included in some hydrogeologic wetland classifications, although none are specific to kettles. (Steward and Kantrud 1971, Heeley 1973, Hollands and Mulica 1978, Motts and O'Brien 1981, Winter 1981, Novitzki 1982, Hollands 1987).

All of the nontidal water regime modifiers of the National Wetland Classification (Cowardin et al. 1979) apply to kettles. Both saline and mixosaline water chemistry modifiers also apply. The modifiers for pH (acid, circumneutral, and alkaline) may apply to appropriate kettles.

Two general types of kettle hydrology occur; those associated with surface streams, and those which are hydrologically isolated kettles.

KETTLES WITH NO INFLOWING OR OUTFLOWING SURFACE WATER STREAMS

Kettles with no inflowing or outflowing surface water are not through-flowing systems. They generally have small water budgets not dominated by flowing surface water. They can be divided into three subtypes, as described below.

Water-Table Kettles

Water-table kettles are commonly associated with stratified drift but also occur in till. Their depressions penetrate into the water-table and ground water dominates their water budget. Depending upon their water-table level fluctuations and surrounding elevation of the ground water-table, they can fluctuate from recharge to discharge conditions. Their cover type varies from clear open water to densely wooded swamps, including all the possible vegetation types in between.

Wetlands on Low Permeability Deposits

These kettles commonly are associated with till but also occur on stratified drift where micro-stratigraphic layers serve as a "perching" or low-permeability layer. The term "perched" is a controversial term to ground water geologists. Truly perched conditions seldom occur, wherein unsaturated sediments are below the saturated base of the wetland. Low permeability deposits below the wetland cause slow downward water movement, so that flooding or saturated soils persist in the wetland long enough to give rise to a community of hydrophytes. The water budget of these kettles is dominated by direct precipitation, interflow, and surface water runoff.

Kettles Fluctuating Between Water-Table Dominated and Precipitation Dominated Water Balances

Some kettles seasonally fluctuate from a water-table dominated water balance to one dominated by precipitation. These occur both in till and stratified drift, and respond to the relative elevation of the water-table to the bottom of the kettle and the yearly range of water-table fluctuations.

KETTLES ASSOCIATED WITH SURFACE WATER STREAMS

Kettles With Both an Inlet and an Outlet

These kettles are connected to the water-table and perennial or ephemeral inlet and outlet streams. Surface water or ground water may be the dominant water budget element. Multiple inlets and, less commonly, multiple outlets may occur. These are generally complex hydrologic systems where a variety of combinations of water budget components is possible. Some of these systems are identical to riverine wetlands and others (ones with ephemeral inlets and outlets) are more similar to "perched" kettles with no inlets or outlets.

Kettles With Only an Outlet

These kettles generally occur in coarse-grained stratified drift as water-table discharge wetlands. Their outlet may be perennial or ephemeral. They occur less commonly in till where the outlet stream is generally ephemeral.

Kettle With Only an Inlet

These kettles are predominantly water-table recharge features which occur in coarse-grained stratified drift. The inlet stream generally is ephemeral but in rare cases the inlet stream is perennial.

THE WATER BUDGET

A wide variety of water budgets may occur for each of the six general kettle-hydrologic categories described above. A water budget is defined as: Input = Output

PPt + SWi + GWi + IF + RO + Et = SWo + GWo + S

where:

- PPt = Precipitation as rainfall or snowfall directly on the wetland surface
- SWi = Streamflow in
- SWo = Streamflow out
- GWi = Ground water discharge into wetland
- GWo = Ground water recharge out of wetland
- IF = Interflow or horizontal shallow ground water flowabove the water-table
- RO = Surface water runoff
- Et = Evapotranspiration
- S = Water storage within wetland as surface water or soil water.

Hydrologic situations vary with only slight modifications of one or more of the elements of the water budget. In addition, as vegetation and organic soils develop in the wetland, the water budget will be modified (Gosselink and Turner 1978).

The hydrology of individual prairie potholes is variable (Steward and Kantrud 1971). However the typical pothole has cyclic hydrology similar to that of kettle wetlands on till found in New England. Many such kettles have a yearly cycle fluctuating from a surface water pond in the spring, dry land in the summer and fall, and returning to a pond in the following late winter and spring (Malo 1975). A pond located on dense deposits such as till may result in a ground water mound which recharges the water-table (Winter 1983).

In summary, the hydrology of a kettle wetland is complex and site specific. A large number of combinations of water budget components may exist. No simple, allencompassing statements can be made. To determine or predict the water budget of either a naturally-occurring kettle or man-made depression requires detailed site specific data collection and surface water and ground water modeling. The Hydrology Panel of the National Wetlands Values Assessment Workshop (U.S. Fish and Wildlife Service 1983) made the following statement:

"It is the opinion of the Hydrology Panel that water is the primary and critical driving force underlying the creation and maintenance of wetlands and that a knowledge of wetland hydrology is basic to an understanding of all wetland functions. There has been little substantive work done on the hydrology of wetlands, and we lack the knowledge needed to evaluate hydrologic processes in wetlands without careful measurements. Continuing research has resulted in a questioning of many of the basic assumptions previously held by hydrologists, especially in the areas of ground water, generation of runoff, and storm peaks. Therefore, an evaluation based on an examination of recent literature may be misleading. Furthermore, hydrology, unlike some functions of wetlands, cannot be directly observed or easily sampled. Hydrologic processes

must be carefully measured for a long enough period to ensure that the measurements are meaningful and that uncertainty or error limits can be included. Water budgets are very important, but underlying assumptions and inherent errors must be identified. The state-of-the-art in wetland hydrology is not such that we can make definitive statements about recharge, discharge, or evapotranspiration from maps or site visits. We cannot extrapolate from the results of a few comprehensive wetland hydrology studies to all wetlands because of the complexity and variety of the hydrologic systems involved. More research to provide an improved capability to quantify and describe basic processes, such as evapotranspiration, recharge, and discharge, would improve our capability to measure and assess wetland functions."

SOILS

Many types of wetland (hydric) soils can be found in kettles, ranging from sapric, fibric, and hemic organic soils to hydric mineral soils. Thick organic soils are generally associated with water-table wetlands, while hydric mineral soils are predominantly associated with ephemeral kettles. The type of soil is determined by the kettle's hydrology, vegetation, and the import and export (retention) of organic matter. Hydric soils of the glaciated Northeast have been described by Tiner and Veneman (1987).

VEGETATION

Any type of wetland vegetation adaptable to the climatic region where the kettle is located may occur. As with other wetlands, the vegetation is primarily determined by hydrology (hydroperiod and chemistry). Kettles in the Northeast are predominantly red maple wooded swamps or bogs. In the Midwest they contain mostly shrub/scrub, bog, or coniferous forest communities. In the northern Great Plains states they contain a variety of marsh communities and unique vegetation such as "willow rings".

Kettle wetlands include riverine, lacustrine, and palustrine types as characterized by the National Wetland Classification System (Cowardin et al. 1979) although palustrine wetlands predominate. Most of the various subsystems and classes may occur. Along the New England coastline (Long Island to New York) estuarine kettles also occur, but this chapter does not discuss these.

The more specialized plant communities found in prairie potholes are best described in Steward and Kantrud (1972). In some cases, such as the raised bogs in Washington County, Maine, kettles may have served as the "seeds" within which bogs originated and paludification occurred to the point where the bogs grew well beyond the original kettle basins.

KEY FUNCTIONS

Kettle wetlands, because of their variability, have the potential to perform all of the ten functions described by Adamus (1983). On the other hand, the many kettles which are isolated surface water systems (not riverine) have less value for those functions dependent upon a through-flowing surface water system such as "flood storage" and "food chain support". These isolated wetlands also do not have the potential for additive value (i.e., contributing to the greater value of downstream ecosystems), but they may be site specifically important (Davis et al. 1981). Isolated kettles may retain all the water that enters them, whereas water in riverine systems drains back to the river. In some regions these isolated wetlands have considerable additive value as part of a ground water recharge/discharge regional aquifer system (Winter and Carr 1980, Winter 1983) or their spacial interspersion may be valuable to wildlife (Brown and Dinsmore 1986). Site specific investigations should be made to determine what functions a specific kettle wetland may perform.

EXTENT TO WHICH CREATION/RESTORATION HAS OCCURRED

Creation of kettle-like wetlands has taken place for reasons other than compensating for wetlands which have been filled. Many kettle-like wetlands have been created by accident. The following discussion illustrates the kinds of kettle-like wetlands which have been created.

FARM PONDS

Numerous farm ponds have been and continue to be created. Some are quite old, but most have been constructed since the 1950's when government sponsored programs began to aid farmers in creating ponds for cattle and other purposes. They have evolved into various vegetation types (Dane 1959). Extensive literature is available from the Soil Conservation Service (SCS) and the U.S. Fish and Wildlife Service (USFWS) on creating multipurpose farm ponds. The literature describes how to locate and construct a pond so that it has a viable water balance. Many of these ponds have very low-water budgets and are hydrologically isolated. Many have developed extensive wetland vegetation communities. USFWS has investigated the wetlands which have been developing in some of these farm ponds (Tiner pers. comm. 1987).

GRAVEL PIT AND QUARRY PONDS

In many places gravel and rock excavations have created ponds in both low permeability and water-table hydrogeologic situations. Vegetative communities of a wide variety of types have developed within these ponds following abandonment.

IRRIGATION PONDS

Ponds dug into the water-table to provide water for irrigation purposes are widespread in agricultural areas. Vegetative communities have colonized both active and abandoned irrigation ponds.

GRADING ACTIVITIES

Land grading associated with urban development and agriculture is used primarily to remove areas where ponded water occurs. In some cases the land grading fails and actually creates ponded water, which, in turn, becomes a vegetated wetland.

ROAD CONSTRUCTION

Highway, driveway, and railroad construction in some places have inadvertently trapped water behind embankments. In some locations the necessary culverts were not installed, or were incorrectly installed, undersized, or have become plugged. The resulting ponded water has allowed vegetated wetlands to become established in previously upland areas.

EXCAVATION BY USE OF EXPLOSIVES

Military bombing and artillery ranges occur within the United States, where craters are blasted into the earth during training exercises. Many of these craters intersect the water-table. Some have created depressions in which the bottoms are compacted by the force of the blast. Both "perched" and water-table wetland vegetative communities have formed in these craters. Elsewhere, for example in Vietnam, hundreds of thousands of such "pothole" wetlands have been created by bombing. Many are used today for agricultural purposes, others contain wetlands used by fish and wildlife. Explosives have also been employed to create pothole wetlands for wildlife habitat creation and management (Mathiak 1965, Strohmeger and Frederickson 1967).

CRANBERRY BOGS

Prior to the early 1970's, most cranberry bogs were created by converting a natural wetland into a managed cranberry bog. Investigations conducted by the USFWS (Tiner pers. comm. 1988) show that since 1977 approximately 60% of new cranberry bogs have been created from upland areas. Complex dike and water-control structures and activities are associated with commercially-operated bogs. Many created bogs have been abandoned and have become shrub or wooded swamps. Numerous examples of these occur in southeastern Massachusetts.

WETLANDS WHICH ARE SIMILAR TO KETTLE WETLANDS CREATED FOR WETLAND MITIGATION PURPOSES

Wetlands have also been created to compensate for permitted wetland losses. Examples include:

Route 25. Bourne, Massachusetts

The construction of Route 25 in 1986 and 1987 in Bourne, Massachusetts, by the Massachusetts Department of Public Works, filled approximately nine acres of viable cranberry bog. After an extensive adjudicatory hearing, the Massachusetts Department of Environmental Quality Engineering issued a Final Order of Conditions under the Massachusetts Wetlands Protection Act (MGL Chapter 131, Section 40) which required the creation of nine acres of replacement wetlands. This new wetland contains no inlet or outlet and is a water-table wetland. While it was intended only to create a shallow marsh, the resulting wetland should be similar to wetlands found in kettles in the surrounding outwash plain.

Coultor Road. Concord. Massachusetts

A roadway constructed by the Town of Concord filled one half acre of wetland consisting of mostly shrub swamp and a small irrigation pond. As required by the Massachusetts Wetland Protection Act (MGL Chapter 131, Section 40), a replacement wetland was created by excavation into the water-table. It was designed to contain vegetation communities of shrub swamp and shallow marsh as well as open water. The wetland has survived three growing seasons and the vegetation communities have been successfully established with the exception of the shrub swamp, which was killed by unusually high water during the summer of 1987. This illustrates the difficulty in controlling or predicting water levels in wetlands having no outlet control, and the sensitivity of woody plants to water levels.

Prairie Potholes in North Dakota, South Dakota, and Montana

1311

Approximately 200 acres of prairie pothole wetland have been created by the U.S. Bureau of Reclamation at the Indian Hill Tract in North Dakota. The project was an area of drained potholes where the hydrology of the wetlands was restored. Revegetation has successfully been completed. Ducks Unlimited, Inc. has been restoring prairie potholes in numerous locations in the Dakotas, and has successfully created new wetlands from upland in the National Grassland of South Dakota and Montana. The Northern Prairie Research Station, Jamestown, North Dakota has restored prairie potholes for the last ten years in the pothole region of the northern Great Plains. Many types of potholes have been restored to accomplish a number of goals. Other organizations which have attempted to create or restore prairie potholes have been state highway departments, the Federal Highway Administration, and state fish and game departments.

TYPICAL GOALS FOR PROJECT AND "SUCCESS"

Project goals should be as simple and as specific as possible, with clearly stated criteria to measure success. For example, a goal could be no more than to create ten acres of shallow marsh. Although, the goal is, perhaps, overly simplistic, success would, in this case, be judged by measuring the mitigation area to determine if ten acres of wetland was created and determining if that wetland was a shallow marsh. Conversely, multiple goals requiring complex monitoring and analysis of data may result in an inability to determine success.

If the goal is to recreate a wetland at a different location, then it is necessary to assess in detail the wetland which will be lost because a comparative analysis of the new versus old wetland will be required. A detailed inventory of all elements of the existing wetland should be undertaken. These data should be used to assess the functions of the wetland (Larson 1987). Current wetland assessment methods (i.e., Adamus 1983, Hollands and Magee 1986) are not capable of detailed assessment of the function of individual wetlands, but are useful for regional wetland assessments. Larson (1987) states...

"the role of wetlands in flood-water detention can be estimated and replicated with reasonable certainty and sufficiently low risk so as to provide useful guidance for replicating this function when wetland losses are truly unavoidable. But the science base of knowledge is too incomplete to support assertions that artificial wetlands will provide the other functions of natural wetlands, especially those associated with water supply, water quality and nutrient transformations."

In any case, the function or value of the wetland planned for destruction should be quantified. For example, if 900,000 acre-feet of natural valley wetland flood storage is to be taken by filling and the goal is to recreate the same amount of natural valley flood storage in the mitigation wetland, then the creation of 900,000 acre-feet of new flood storage at an equal elevation to the original wetland is measurable and evidence of success. It is not necessary to monitor the next 100-year flood to see if the flood-storage mitigation actually maintained flood-stage elevations. Such a measurement not only would be very difficult to perform and analyze, but could require decades before the data were collected!

Many of the functions which the literature ascribes to wetlands are poorly defined, and may be extremely difficult to quantify or qualify by expensive and detailed field examinations. Predicting that a new wetland will function similar to a naturally occurring wetland is very difficult and determining the success of a replacement wetland even more difficult (Larson and Neill 1987). Each step introduces new problems, infuses new assumptions, and increases the probability of error. Another method is to duplicate, as closely as possible, the water surface elevations, soils types, and inundation frequencies without planting of vegetation. If this is successfully done then an assumption can be made that the area will become a wetland and it will recreate the lost wetland.

In-kind replication is not possible for all elements of a natural wetland. In its fullest sense, in-kind replication implies that the replacement wetland will be identical to the original wetland. This is impossible (Golet 1986). One can not recreate identically a complex wetland that is the product of glacial geologic processes, and 14,000 years of plant, soil, and hydrologic evolution. The only in-kind replication possible must have a very simple definition, such as creating the same type of dominant vegetation class (i.e., Red Maple Wooded Swamp = Red Maple Wooded Swamp). To carry the term in-kind further than such broad and simple criteria is impossible.

It is important to recognize that a clearly defined goal is a very important part of the regulatory process. Failure to achieve a goal could be the basis for court action, and defense of the goal criteria/definition is a critical court issue. Failure to pick realistic goals which could be defensible in court may result in enforcement failure.

A key goal in any replication/restoration project should be to create a site hydrology which will persist in perpetuity with little or no maintenance, and which will support the desired vegetation community.

REASONS FOR FAILURE/SUCCESS

Determining that a project is a failure or success requires well defined and measurable goals. Without them, measuring success or failure is an arbitrary and personal judgment. In the world of high-cost land development and courtroom proceedings, goals must be specific, quantifiable, and reproducible to be legally defensible.

The following is a partial list of reasons for project failure; project success results from proper attention to each:

- 1. Goals not properly identified,
- 2. Lack of information on the lost wetland,
- 3. Geohydrology not correctly created (e.g., no low permeability layer created or one which leaks, or a water-table which is not understood properly and is too deep or too shallow),
- 4. Water budget not understood (e.g., too little or too much water),
- 5. Improper soils,
- 6. Improper water chemistry (e.g., saline),
- 7. Improper planting (e.g., wrong plant species or density),
- 8. Improper maintenance,
- 9. Nuisance animals (e.g., geese),
- 10. Not constructed as designed--lack of inspection,

- 11. No effective monitoring,
- 12. No enforcement by government agencies,
- 13. Lack of funds--economics,
- 14. No method to evaluate degree to which goals have been achieved,
- 15. No long-term management plan and funds to maintain the system once success has been achieved (e.g., no unconditional guarantee), and
- 16. Failure to identify and address "limiting factors."

Success is greatly increased for restoration projects where the wetland basin and soil remain, but where the hydrology was altered and can be restored. For example, with a drained prairie pothole, simply removing drainage devices, (e.g., ditches) and restoring the "plug" results in re-establishment of the wetland's hydrology (Meeks pers. comm. 1987). Revegetation may occur naturally or limited planting may be required, especially if a certain plant community is desired.

REASONS FOR RESTORATION/REPLICATION

Most restoration of kettle wetlands has

occurred in North and South Dakota and has been performed by Ducks Unlimited, the U.S. Bureau of Reclamation, and the USFWS. These projects have been primarily for restoration of waterfowl habitat, in particular, brood and nesting habitat for ducks. While other functions have also been desired, waterfowl habitat is dominant (Meeks pers. comm. 1987). Another value resulting from the pothole restoration is creation of habitat for other upland and wetland dependent game and non-game species. Opportunities for recreational activities such as hunting, trapping, fishing, and bird watching are values which have also been enhanced (McCabe, pers. comm. 1987).

物的物料和

5

In Massachusetts the goals for kettle-type wetland replication have not been wildlifeoriented, as wildlife habitat only became a state protectable wetland function on November 1, 1987. The Massachusetts Wetlands Protection Act does not require in-kind replication but only the replacement of wetland function in a "similar manner" (Dept. Env. Qual. Eng. 1983). Kettletype wetlands have been created to provide for the functions of public and private water supply (fire ponds and farm ponds), flood control (natural-valley flood storage), prevention of pollution (water quality improvement), and fisheries (fish ponds).

DESIGN OF CREATION/RESTORATION PROJECTS

PRE-CONSTRUCTION CONSIDERATIONS

It is very important at the pre-construction stage to determine the natural resource elements of the original wetland, and of the wetland to be restored or renovated (Larson 1987). This determination should include a detailed inventory of geology, hydrology, soils, vegetation and wildlife. Following this inventory, the functions of the wetland should be determined quantitatively or qualitatively, as appropriate. Failure to do so will prevent or, at a minimum, greatly hinder design and later judgment of success.

This basic inventory will establish criteria to use in screening possible sites for replication. It is also useful in determining limiting factors (Meeks pers. comm. 1987). A limiting factor is an element of the site's natural resource elements that influences success. Limiting factors may vary regionally, e.g., the availability of water in the National Grasslands where precipitation averages 12 inches per year. Therefore, obtaining a site where the proper water budget is available (large enough watershed) is critical. Water may not be the limiting factor in southeastern Massachusetts where abundant rainfall (42 inches per year) and shallow ground water are available. In Massachusetts, the cost of land, averaging \$80-100,000 per buildable acre, is in many cases the limiting factor.

Limiting factors may also be goal-related. If the goal is to create wetlands to increase nesting habitat and brood rearing areas (e.g., Ducks Unlimited projects in the northern Great Plains), then the limiting factor to success may be designing sites so that predators such as fox, raccoon, skunk, and coyote can be prevented from destroying nests and broods. Restored potholes for duck production without predator control results in failures to meet the goal of increased ducks (Meeks pers. comm. 1987).

One of the major, often overlooked,

preconstruction considerations is the cost of construction, monitoring, and maintenance over a long period of time. A recent project in North Attleborough, Massachusetts cost approximately \$1.6 million in construction cost alone for approximately two acres of new wetland. This does not include the cost of the land and consultant fees. The site was particularly expensive because of the need to blast bedrock. Land ownership may also change and the new owner may not be aware of his responsibility for monitoring and maintenance, or the cost of these activities.

SITE CHARACTERISTICS

The new wetland site must have enough general elements to offer a high probability of creating the hydrogeology desired. Hydrology is, in general, the most common limiting factor. Emphasis in the site selection process should be given to hydrologic considerations.

CRITICAL ASPECTS OF THE PROJECT

Surficial geology/stratigraphy

Surficial geology must be determined because it is the basis for any hydrogeologic analysis (O'Brien 1987). For example, it is important to determine whether the site is predominantly till or stratified drift. In many cases, surficial geologic maps prepared by the U.S. Geological Survey or state geological surveys exist. For any replication site, test borings or pits must be dug to determine site stratigraphy. Both vertical and horizontal stratigraphic variations in glacial deposits are the norm. Permeability changes can be critical to wetland hydrology. Many wetlands contain micro-stratigraphy consisting of thin-low permeability units which retard vertical water movement. Failure to identify these units can lead to complete failure to achieve the desired wetland hydrology.

Hydrology

As previously noted, hydrology is the most common limiting factor. For the purpose of this chapter, a detailed discussion of hydrologic elements is not possible. A number of site specific hydrologic elements exist for wetlands or potential wetland sites. Site-specific water-budget analysis is strongly suggested. Quantitative analyses are preferred, but occasionally qualitative estimates of water budget components may be sufficient.

Wetland Basin Design

The shape of a proposed or restored wetland should be based upon hydrogeologic and water-budget analysis, site characteristics, and the intended goals. For a water-table dominated wetland, the wetland basin must be excavated into the water-table deep enough to attain the desired hydroperiod for the intended vegetation community. If the primary goal is to provide fish habitat, the water depth needed for the target species and their required life cycles must be achieved. In some locations sufficient water depth below thick winter ice is required to allow over-wintering survival. The size and depth of the wetland basin, in many cases, must be related to the size of the contributing watershed to insure a sufficient water budget.

Dewatering

Creation of wetlands by excavation into the water-table commonly requires dewatering or control of ground water inflow during construction. This is especially true for wetlands with no outlet. Restoration of such wetlands may require outlet control structures such as dikes. dams, and weirs. Management of excess water in the intended wetland area and in any excavations for outlet-control structures may require dewatering. Dewatering methods include the use of ditches, surface water pumps, and drawdown wells. However, disposal of the removed water may create downstream impacts water quantity, chemistry, and on sedimentation. Erosion control is also an integral part of dewatering.

Watering

For many situations, especially for low permeability wetlands, it is necessary to provide additional water to create the required degree of saturation to insure plant-growth success. Commonly, construction occurs during the dry months of July through November. Wetland vegetation may be planted during these dry months when sufficient natural water is unavailable, but this is not advisable. A source of artificial water such as trucked-in water, the use of hydrants, piping, or installation of wells may be needed, and this is usually very expensive.

Timing of Construction

Timing of construction activities should reflect intended wetland goals. Limiting factors should be identified and considered in the project schedule. The construction of the replicate wetland should usually occur during the time when likelihood of success is optimal, not when construction schedules are best served. However, cost related to timing variations should be examined. Construction during different periods of the year may require different construction methods, some of which could cause possible wetland failure. Normally projects are timed for construction during the dry season when earth moving is the least problematic and excess water and erosion control is minimal. Otherwise, special and expensive equipment will be necessary to work in wet conditions (e.g., barges, draglines, all-terrain excavators).

Construction Considerations

Cutting, Stumping and Grubbing--

Cutting, stumping and grubbing are the first steps in many land excavation processes, especially when upland is to be converted to wetland. They may also be necessary in some restoration projects where wooded swamps are to be restored as open water or shallow marsh. Disposal of trees, stumps, and boulders can be difficult, particularly in cases where removal from the site is required. On-site stump dumps may be required and may need to be properly located and designed. In some cases, such as open water wetlands where warm water fish habitat is desired, stumps may be left as hiding places for fish or for topographic variations. In some cases, stumps can be used in the wetland design to create nesting islands.

Erosion and Sediment Control--

An erosion and sediment control plan should be prepared and implemented during construction, and as long thereafter as necessary. All project phases typically require erosion and sediment control. In some rare cases the process must be continued for the life of the project. Sediment damage to downstream areas can be considerable and could severely impact downstream ecosystems.

Excavation-

Excavations to create a kettle wetland can be wide and deep, removing large quantities of material. Disposal of this excess material may be a problem. The excavated material should become part of the cut and fill budget for the total project. Commonly the earth removed for the kettle basin is suitable as construction fill elsewhere on site, or can be sold to offset costs of the replication. In some cases, bedrock may be encountered and ripping or blasting may be required. Disposal of excess rock presents additional problems. Cost of rock excavation is much higher than unconsolidated material excavation. The importance of depth to bedrock data, obtained by borings, test pits, or seismic profiling is critical and commonly a limiting factor. Excess rock in some projects can be designed into the wetland, used as shoreline protection, islands for wildlife nesting, reefs for fish habitat, or to create microtopography within the wetland.

Side Slope Stabilization--

Excavation side slopes may fail and slump if the stability of earth slope is not determined. Excavation into the water-table, followed by dewatering, commonly results in slumping. Slopes where water levels fluctuate up and down seasonally or during maintenance are prone to slumping and should be designed to withstand the fluctuations.

All of the above discussion applies to wetland restoration projects, particularly to the construction of outlet controls, dams, and dikes. Restoration projects predominantly require much less construction activity than do replication projects. Restoration generally consists of "plugging the drain" and allowing water to raise to previous levels. More detailed design specifications are obtainable in various civil engineering sources.

Soils

The need for placing wetland-organic soils in the bottom of the replication wetland is debatable, depending upon the goals desired. Obtaining organic soils is not always possible or can be very expensive. Reuse of organic soils from the lost wetland area is preferred, but also presents problems of excavation, stockpiling, soil chemistry changes, organic matter decomposition, sediment control, and water quality protection. Placing saturated organic soils into a new wetland area is extremely difficult, commonly requiring low load-bearing tracked equipment, which is not always obtainable. Stabilization of these soils is also a problem.

The advantages of reusing wetland soils include the fact that organic soils generally maintain saturated conditions which helps wetland plants survive droughts. They also contain indigenous seed banks and root stock which insures rapid revegetation with appropriate plants. However, undesirable plants (such as purple loosestrife) may also be contained in the soils, creating management problems which may become limiting factors in achieving goals.

Revegetation

Vegetation is site-specific. If the goal is to replicate the lost wetland in-kind it may be impossible to achieve or it may take a number of years. An eastern red maple wooded swamp, for example, cannot be said to have achieved in-kind status until the trees have obtained an age equal to those lost and all other characteristics of the swamp are similar (Golet 1986). Some types of vegetation such as floating bog communities may be impossible or very difficult to create. The hydroperiod of the desired vegetation community must first be established before any hope of creating the desired community is achieved. If the proper hydrology and chemistry is created then the desired vegetative community should respond. Commonly, revegetation occurs very rapidly following the creation of wetland hydrology on fresh water sites, even with no planting or seeding. In isolated kettles without inflowing surface water, natural revegetation may not occur due to lack of an inflowing seed source. In these situations, seeding and planting is necessary.

In most cases, use of a temporary erosion-controlling grass seed mixture is desired to stabilize the organic or hydric-mineral soils. Control of nuisance animals and insects may be required and, in some cases, may be a limiting factor requiring considerable thought and expense.

<u>Water Chemistry</u>

Some kettles such as saline potholes and acid bogs have very unique water chemistries (Steward and Kantrud 1971) which are the result of age and complex histories. Reproducing these chemistries will be extremely difficult, if not impossible. Projects with goals to replicate wetlands with unique water chemistries should be reviewed carefully.

It should be much easier to achieve unique water chemistry through renovation projects, especially those where the original wetland basin, soils, and hydrology are largely intact. Simple replacement of the plug and passage of time should give rise to a unique water chemistry similar to the original wetland.

Reintroduction of Fauna

The key to faunal reintroduction is creation of similar habitat. Actual transportation of fauna to the new wetland is normally not necessary. If creation of a fishery is a goal, stocking may be needed, especially for game fish.

Buffers

Lack of a correct buffer from conflicting land uses can be a limiting factor preventing achievement of a particular goal. Buffers are most important to wildlife, especially for species dependent upon surrounding upland for much of their life cycle (i.e., salamanders). Physical buffers such as woods, fences, hedges, and/or open water may be necessary to prevent predation or human intrusion during and after construction. Buffers may also be important if aesthetic goals are to be achieved. Buffers may also be desirable to protect the wetland from erosion or chemical wash-off from adjacent uplands.

Long-term management

Long-term management is an important element in achieving many wetland goals. Since wetlands are dynamic landscape elements, changes within them are expected but may be contrary to desired goals. If the goal is to create a wet meadow within a low permeability kettle in Massachusetts, that plant community must be managed as a wet meadow, for it will rapidly change to a shrub swamp or wood swamp woody vegetation is not controlled. Management is also important since the best plans and construction may not meet the site limitations. Changes in hydrology may occur, and soil may settle and consolidate when saturated. The project should be designed as "maintenance free" as possible. A project heavily dependent upon significant long-term maintenance activities should be thoroughly reviewed before a permit is issued.

A number of problems occur with wetland management. The first is land ownership. The wetland replication/restoration site must be dedicated legally as wetland forever. Restrictions or easements must be placed and recorded upon the site's deed so that subsequent land owners are aware of their responsibilities and limitations. Private ownership of replicated wetland is less likely to maintain wetland goals than public ownership (Golet 1986). When possible, wetland replication/restoration projects should be deeded or leased to a government agency, especially to one with the interest and funding to maintain the wetland.

Funds must be available for long-term maintenance of wetlands. Without the proper funds, maintenance cannot occur. Maintenance must be an integral part of a monitoring program in order to assure success.

Enforcement is a very important part of a mitigation program. Too often the replication/ restoration project is approved as mitigation in a permit application. Upon issuance of the permit, the project is forgotten by the regulatory agency and no inspection is conducted to insure even the most simple compliance with the replication plan. This is primarily because of the lack of agency funds and manpower. Enforcement can be facilitated by requiring submission of as-built-plans to the regulatory agency, by requiring monitoring with periodic reports, and by requiring that funding be made available to an independent source to conduct inspections for the regulatory agency. The burden of cost of inspection should be placed on the permittee, not the agency. Enforcement must be tied into definable goals established in the permit.

MONITORING

Two factors must be monitored: (1) the success in achieving desired goals, and (2) the limiting factors that impact the site. Monitoring plans should be designed to collect the specific data needed to measure success.

The key items to be monitored are, at a minimum, hydrology and revegetation. Other items which may be monitored are physical, chemical, and biological changes. Generally, if success is achieved for these factors, other values such as wildlife habitat, water-quality improvement, and flood control functions will also be achieved. If the wetland project has been designed for very specific goals, such as an increase in nesting pairs of ducks or a decrease in heavy metals from urban runoff, then very specific, detailed monitoring may be required.

If the wetland is a result of a permit process, the monitoring plan should be developed and, in some cases, implemented prior to issuance of the permit. A method to provide adequate funding for the life of the monitoring plan is also needed. Provision should also be made for possible changes in the plan to respond to alterations to the wetland needed to achieve success. This burden should be borne by the permit applicant.

It is suggested that monitoring of vegetation be intensively conducted for the first two growing seasons, and corrective modifications made as necessary. Monitoring of vegetation should then occur at 3 to 5 year intervals. For some types of goals, such as water-quality maintenance, monitoring for the life of the project may be needed. Wetlands such as prairie potholes, may require monitoring through not only a typical water year but also during a 10-year hydrologic cycle, as these wetlands are the product of droughts and floods as well as average conditions.

The results from a monitoring program should be analyzed to determine success by both the permittee and the regulatory agency. The raw data plus data analysis should be provided. In some cases duplicate samples (i.e., for water quality) may be desirable so that the agency can provide its own analysis. Monitoring has a very important role in enforcement, in so much that monitoring data may be key to determining "success" or "failure" in litigation. Without monitoring, enforcement may be impossible in many situations.

MID-COURSE CORRECTIONS

Commonly during the construction or monitoring phases, it is discovered that the project as designed will not accomplish specific goals. This is often because of site-specific surficial geology or hydrology conditions and inadequate pre-project data collection. For example, the post-excavation elevation of the ground water-table is very difficult to predict. Actual water-table elevations are commonly not determined until excavation is completed. The science of hydrogeology is not precise enough to predict water levels to less than one foot, and in most cases less than two feet. Small changes in water depth in kettles can create too dry or too wet conditions for the desired vegetation. Too often, this lack of understanding is attributed to a drought, flood, or unusually high water-tables and the failure to observe long-term cyclic water data for the site. The "rare event" is very commonly used as an excuse to explain our failure to understand and predict hydrology.

In new wetlands ground water wells, properly screened, are probably necessary and must be installed and monitored during construction to establish final excavation grades. Surface water level gauge readings and stream-flow measurements must be obtained to define water budget components. Controlled outlets with the ability to raise and lower water levels may be critical in either a new or restored wetland. This may be necessary not only to achieve short-term goals, but to maintain desired goals over a long period where management of water levels may be needed.

Mid-course changes may create limiting factors which make achieving desired goals impossible. The old goals may have to be modified or abandoned and new goals established.

INFORMATION GAPS AND RESEARCH NEEDS

The lack of information on wetland science and general research needs are described by Larson and Neill (1987). The following are data specific to kettle wetlands.

MICROSTRATIGRAPHY AND HISTORY OF WETLAND DEVELOPMENT

Little has been done to examine why wetlands have developed in various kettles. Some kettles contain wetlands and others do not, a situation which occurs side by side in many locations. Kettle wetlands are the result of 10,000-14,000 years of evolution during a variety of climates, vegetation communities, and geologic processes. They are not simply the product of one event in time. To replicate or restore them to "original" conditions requires an understanding of this history.

Commonly, the limiting factor which allows a wetland to form in one kettle and not in another when the dominant geologic deposit is permeable stratified drift is the presence of small impermeable stratigraphic units which retard downward movement of water out of the kettle. Unpublished research conducted by the author in Iceland indicates eolian-fine sand and silt deposition in kettles in highly permeable outwash acts as a retarding layer. Eolian activity during deglaciation and periglacial

- Adamus, P.R. 1983. A Method for Wetland Functional Assessment, Volumes I and II. Offices of Research, Development and Technology, Federal Highway Administration, U.S. Department of Transportation, Washington, D.C. 20590, FHWA-IP-82-24.
- American Geological Institute. 1972. Glossary of Geology. Washington, D.C.
- Brown, M. and J.D. Dinsmore. 1986. Implications of marsh size and isolation for marsh management. Jour. of Wild. Manag. 50:392-397.
- Clayton, L. 1967. Stagnant-glacier features of the Missouri Coteau in North Dakota, p. 25-46. In L. Clayton and T.F. Freers (Eds.), Glacial Geology of the Missouri Coteau and Adjacent Areas. North Dakota Geological Survey, Miscellaneous Series 30, 18th Annual Midwest Friends of the Pleistocene Guidebook.

Clayton, L. and J.A. Cherry. 1967. Pleistocene

periods were important events in New England and the northern Great Plains, which greatly impacted the permeability of the upper-most geologic deposits of the kettles. This eolian layer is normally of less significance in kettles formed in low permeability glacial till.

GEOCHEMICAL PROCESSES

Geochemical processes, particularly the accumulation of iron and manganese cement within units underlying organic soils, decrease permeabilities and increase detention of water in wetlands. More research is needed in this area.

ORGANIC SOIL

The water storage and drainage through organic soils, and the geochemical and biological activities within those soils are poorly understood. Organic soils are believed to be an integral part of many of the functions of kettle wetlands and are in need of much research.

HYDROLOGY

One of the most poorly understood aspects of wetlands is their hydrology (Novitzki 1987). For kettle wetlands there is a specific need to understand their relationship to regional ground water systems including recharge and discharge.

LITERATURE CITED

superglacial and ice-walled lakes of west-central North America. In L. Clayton and T.F. Freers (Eds.), Glacial Geology of the Missouri Coteau and Adjacent Areas. North Dakota Geological Survey, Miscellaneous Series 30, 18th Annual Midwest Friends of the Pleistocene Guidebook.

- Cowardin, L.M., V. Carter, F.C. Golet, and E.T. LaRoe. 1979. Classification of Wetlands and Deepwater Habitats of the United States: Office of Biological Services, U.S. Fish and Wildl. Serv., FWS/OBS-79/31.
- Dane, C.W. 1959. Succession of aquatic plants in small artificial marshes in New York state: <u>N.Y. Fish</u> and Game Jour. 6:57-76.
- Davis, C.B., J.L. Baker, A.G. Van der Valk, and C.E. Beer. 1981. Prairie pothole marshes as traps for nitrogen and phosphorus in agricultural runoff, p. 153-164. In F.B. Richardson (Ed.), Selected Proceedings of the Midwest Conference on Wetland

Values and Management's Minnesota Water Planning Board, Minneapolis, Minnesota.

- Department of Environmental Quality Engineering. 1983. Regulations of the Massachusetts Wetlands Protection Act (MGL 131040). 310 CMR 10.00 of the Massachusetts Environmental Codes.
- Eisenlohr, W.S., Jr. and others. 1972. Hydrologic Investigations of Prairie Potholes in North Dakota, 1959-68. U.S. Geological Survey, Professional paper 585-A.
- Flint, R.F. 1971. Glacial and Quaternary Geology. John Wiley and Sons, New York.
- Golet, F.C. 1986. Critical issues in wetland mitigation--a scientific perspective. <u>National Wetlands</u> <u>Newsletter</u> 8(5):3-6.
- Golet, F.C. and J.S. Larson. 1973. Classification of Freshwater Wetlands in the Glaciated Northeast. Resource Publication 16, U.S. Bureau of Sport Fisheries and Wildlife, Washington, D.C.
- Gosselink, J.G. and R.E. Turner. 1978. The role of hydrology in freshwater ecosystems, p. 66-79. In R.E. Good, D.F. Wiigham, and R.L. Simpson (Eds.), Freshwater Wetlands: Ecological Processes and Management Potentials. Academic Press, New York.
- Heeley, R.W. 1973. Hydrogeology of wetlands in Massachusetts. M.S. Thesis, University of Massachusetts, Amherst.
- Hollands, G.G. 1987. Hydrogeologic classification of wetlands in glaciated regions. <u>National Wetlands</u> <u>Newsletter</u> 9(2):6-9.
- Hollands, G.G., G.E. Hollis, and J.S. Larson. 1987.
 Science base for freshwater wetland mitigation in the glaciated northeastern United States: Hydrology, p. 131-143. In J.S. Larson and C. Neill (Eds.), Mitigating Freshwater Wetland Alterations in the Glaciated Northeastern United States: An Assessment of the Science Base. The Environmental Institute, University of Massachusetts at Amherst, Publication 87-1.
- Hollands, G.G. and W.S. Mulica. 1978. Application of morphological sequence mapping of surficial geological deposits to water resource and wetland investigations in eastern Massachusetts. Geological Society of America, Abstracts with Program, Northeastern Section, 10(23):470.
- Hollands, G.G. and D.W. Magee. 1986. A method for assessing the functions of wetlands, p. 108-118. In J.A. Kusler and P. Riexinger (Eds.), Proceedings of the National Wetland Assessment Symposium, Association of State Wetlands Managers, Chester, Vermont.
- Kaye, C.A. 1960. Surficial geology of the Kingston quadrangle, Rhode Island. <u>U.S. Geological Survey</u> <u>Bull</u>. 10:71-L
- Larson, J.S. 1987. Wetland mitigation in the glaciated northeast: risks and uncertainties, p. 4-16. In J.S. Larson and C.Neill (Eds.), Mitigating Freshwater Wetland Alterations in the Glaciated Northeastern

United States: An Assessment of the Science Base. The Environmental Institute, University of Massachusetts at Amherst, publication 87-1.

- Larson, J.S. and C. Neill (Eds.). 1987. Mitigating Freshwater Wetland Alterations in the Glaciated Northeastern United States: An Assessment of the Science Base. The Environmental Institute, University of Massachusetts at Amherst, publication 87-1.
- Malo, D.D. 1975. Geomorphic, Pedologic, and Hydrologic Interactions in a Closed Drainage System. Ph.D. Dissertation, North Dakota State University, Fargo, North Dakota.
- Mathiak, H. 1965. Pothole Blasting for Wildlife: Wisconsin Conservation Department, Madison, Wisconsin, Publication 352.
- Meyborm, P. 1966. Unsteady ground water flow near a willow ring in hummocky moraine. <u>Journal of</u> <u>Hydrology</u> 4:38-62.
- Millar, J.B. 1976. Wetland Classification in Western Canada: A Guide to Marshes and Shallow Open Water Wetlands in the Grasslands and Parklands of the Prairie Provinces. Canadian Wildlife Service Report, Ser. 37.
- Motts, W.S. and A.L. O'Brien. 1981. Geology and Hydrology of Wetlands in Massachusetts. Water Resources Research Center, University of Massachusetts at Amherst, Publication 123.
- Novitzki, R.P. 1987. Some observations on our understanding of hydrologic function. <u>National</u> <u>Wetlands Newsletter</u> 9(2):3-6.
- Novitzki, R.P. 1982. Hydrology of Wisconsin's Wetlands. U.S. Geological Survey, Information Circular 40.
- O'Brien, A.L. 1987. Hydrology and the construction of a mitigating wetland, p. 82-100. In J.S. Larson and C. Neill (Eds.), Mitigating Freshwater Wetland Alterations in the Glaciated Northeastern United States. An Assessment of the Science Base. The Environmental Institute, University of Massachusetts at Amherst, publication 87-1.
- Shaw, S.P. and C.G. Fredine. 1956. Wetlands of the United States. U.S. Fish and Wildl. Serv., Circular 39.
- Sloan, C.E. 1970. Prairie Potholes and the Watertable. U.S. Geological Survey Professional Paper 700-B.
- Steward, R.E. and H.A. Kantrud. 1971. Classification of Natural Ponds and Lakes in the Glaciated Prairie Region. U.S. Fish and Wildl. Serv., Resource Publication 92.
- Steward, R.E. and H.A. Kantrud. 1972. Vegetation of Prairie Potholes, North Dakota, in Relation to Quality of Water and Other Environmental Factors. U.S. Geological Survey Professional Paper 585-D.
- Strohmeyer, D.S. and L.H. Fredrickson. 1967. An evaluation of dynamited potholes in northwest Iowa. Journal of Wildlife Management.

- Tiner, R.W. and P.L. Veneman. 1987. Hydric Soils of New England. Coop. Extension Bulletin C-183, University of Massachussetts, Amherst, Massachusetts.
- U.S. Fish and Wildlife Service. 1983. Proceedings of the National Wetlands Values Assessment Workshop. U.S. Department of the Interior, Washington, D.C.
- Winter, T.C. 1981. Uncertainties in estimating the water balance of lakes. <u>American Water Resources</u> <u>Bulletin</u> 17(1):82-115.
- Winter, T.C. 1983. The interaction of lakes with variably saturated porous media. <u>Water Resources</u> <u>Research</u> 19(5):1203-1218.

Winter, T.C. and M.R. Carr. 1980. Hydrologic Setting of Wetlands in the Cottonwood Lake Area, Stutsman County, North Dakota. U.S. Geological Survey, Water-Resources Investigations 80-99.H.

APPENDIX I: PROJECT PROFILES

I-495/ROUTE 25, BOURNE, MASSACHUSETTS

Project Purpose:

Procedure:

The construction of Route 25 in Bourne resulted in the taking of nine acres of active cranberry bog. The Massachusetts Department of Public Works did not propose to replicate the lost wetlands. The Massachusetts Department of Environmental Quality Engineering issued a Superseding Order of Conditions allowing the taking without mitigation, but this was appealed. Following a lengthy and detailed adjudicatory hearing, a Final Order of Conditions was issued finding that the cranberry bogs were significant for prevention of pollution and flood control. Mitigation was required, in part, the replication of nine acres of shallow marsh in an existing upland area. The primary goal of the replication was to create wetlands capable of renovating highway runoff. This is an example of a large excavation to produce a kettle-like water-table wetland, but not as a replacement for a lost kettle.

Wetland Type/Area Lost: Nine acres of highly productive cranberry bog, part of a riverine system.

Wetland Type/Area Created: Nine plus acres of cattail dominated shallow marsh in a kettle-like depression with no outlet.

Numerous test borings and pits were dug to determine site surficial geology and ground water level. Observation wells were installed and monitored. These data were placed into a complex ground water computer model and ground water flow directions, rates, and levels were predicted. Correlation with U.S. Geological Survey observation wells were made to calibrate the model. Excavation of permeable sand and gravel was conducted using standard earth moving equipment in 1987. Final grades were created and ground water flooded the bottom of the depression. Ground water elevations higher than predicted were encountered and attributed to "unusual conditions". Mid-course actions were needed to modify water levels. No outlet for the depression was designed, so no artificial water level manipulations were possible. The area was planted with marsh and wet meadow vegetation in the summer of 1987 and has completed one growing season. However, significant problems were encountered with establishment of the desired vegetation.

COULTER DRIVE, CONCORD, MASSACHUSETTS

Project Purpose:

An access road to an industrial park was proposed to solve traffic safety problems. This would result in the loss of shrub swamp, shallow marsh, open water, and a small irrigation pond dug into the water-table. All of the area was within the upper portions of the 100-year floodplain of the Assabet River. The Town of Concord Conservation Commission, under the Massachusetts Wetland Protection Act, found the wetland to be significant for flood control, storm damage prevention, public and private water supply, ground water supply, and prevention of pollution. In-kind replication defined as equal area of wetland type was required. The goal was to create a wetland which functioned in "a similar manner" to the one lost. Maintenance of natural-valley flood storage was a primary goal. Under the Concord Wetland Conservancy District local bylaw, wildlife habitat was also an interest and a goal.

Wetland Type/Area Lost: 6000+ square feet of shrub swamp (mostly buckthorn-dominated); 9000+ square feet of shallow marsh; 5000 square feet of open water; and an abandoned irrigation pond for past agricultural activities. The pond was dug into the water-table. The vegetated wetlands were associated with spring high-water tables and surface water flooding.

Wetland Type/Area Created: 12,000 square feet of shrub swamp consisting of a variety of domesticated

nursery shrubs, specifically highbush blueberry and pepperbush; 14,000+ square feet of shallow marsh, mostly cattail; and 3000+ square feet of open water.

Procedure:

Water-table elevations were determined with test pits. An excavation to include compensatory flood storage was designed into the excavation. Original soils were stockpiled and used in final grading of all areas but the open water. Shrubs were planted above the average high-water level, but no emergent marsh species were planted. All bare-soil areas were hydroseeded with a standard erosion control seed mixture.

Status

The area was completed in the spring of 1984. Excellent growth occurred in the first growing season. Wetland plants colonized the shallow marsh areas and deep marsh plants colonized a portion of the open water. After four growing seasons all wetland areas, except open water, are densely vegetated. In the growing season of 1987 unusually high water levels resulted in flooding of the shrub swamp portion of the wetland. This killed approximately 80% of the planted shrubs. If the wetland had a controlled outlet and water level monitoring had occurred, the water level could have been dropped to prevent the damage to the shrubs. This points out the sensitivity of woody plants to flooding. Projects where woody wetland plants are critical to success require detailed hydrologic analysis and the ability to prevent extended flooding. Mallard ducks have used the area for brood rearing.

INDIAN HILLS, NORTH DAKOTA

Project Purpose:

The area consisted of approximately 200 acres of drained prairie potholes on a slope of approximately 200 feet in relief. Type 1, 3 and 4 (Shaw and Fredine 1956) potholes occurred on the site. The upper potholes drained into the mid-slope potholes which, in turn, drained into the lower most and the largest pothole which had no outlet. The purpose was to create pothole wildlife habitat in a multipurpose recreational area where hunting of both upland and wetland game species was to occur. This area was formerly known as the Fahl-Wackerly Tract and was drained for agricultural purposes. Both shallow (less than a foot) and deep (approximately 20 feet) drainage ditches had been used to drain the natural potholes. The potholes had been plowed and used for agricultural purposes.

Wetland Type/Area Altered: Approximately 200 acres of Type 1, 3 and 4 prairie potholes. Wetland Type/Area Restored: Approximately 200 acres of Type 1, 3 and 4 prairie potholes.

Procedure:

A variety of dikes with controlled outlets were used to "plug" the drainage ditches. This work was conducted and designed by the Bureau of Reclamation, Bismarck, North Dakota.

Status

The work has been completed and pothole hydrology recreated. The potholes have become revegetated naturally, and appear to be viable pothole wetlands.

DUCKS UNLIMITED PROJECTS IN NORTH DAKOTA, SOUTH DAKOTA AND MONTANA

Project Purpose:

Ducks Unlimited has been restoring and, to a much lesser degree, creating prairie pothole wetlands to increase duck production through the creation of nesting and brood rearing habitat. Some sites occur where potholes have all but been destroyed, such as in "black desert" areas, where only their basin topography exists.

Wetland Type/Area Lost: All types of potholes have been lost.

Wetland Type/Area Restored: All types of potholes have been restored.

Procedure:

All types of restoration procedures have been used, ranging from simple plugging of small ditches to

extensive and large dikes, dams, and outlet structures. The methods used were site specific and determined by the limiting factor of the site, usually water availability. The cheapest method was normally used. Water-level management has been used to control nuisance vegetation and increase duck productivity. In the National Grasslands, wetlands have been created where none existed by the damming of shallow swales. In this area, where precipitation averages 12 inches per year, water budget and topography are limiting factors. All designs for duck production required attention to be given to predator control, which can be a limiting factor. Identification of predator type and methods to keep predators from the nesting areas was a key to success. Various predator controls such as islands, peninsular cut-offs, and electric fencing have been successfully used. A high degree of success (i.e., two broods per wetland acre) have been measured by various investigators using a variety of techniques.

REGIONAL ANALYSIS OF FRINGE WETLANDS IN THE MIDWEST: CREATION AND RESTORATION

Daniel A. Levine and Daniel E. Willard School of Public and Environmental Affairs Indiana University

ABSTRACT. "Fringe" wetlands (as we define the term for the purposes of this chapter) are those found along lakes and reservoirs. They are scattered along the shorelines of the Great Lakes and the Tennessee Valley Authority reservoir system, and abundant along numerous small lakes and reservoirs in the Midwest. Their prevalence here suggests that Midwestern administrators of the regulatory program under Section 404 of the Clean Water Act will be confronted with permits which impact fringe wetlands.

Fringe wetlands affect water quality through their influence on nutrient cycling, sedimentation, and heavy metal movement. They also stabilize shorelines by minimizing the erosive forces of waves and seiches. These wetlands provide important habitat for fish and wildlife. All of these functions are influenced by the water level fluctuations characteristic of fringe wetlands.

We found very few documented cases of fringe wetland mitigation under Section 404. Section 404 projects rarely stated specific goals, other than to create a wetland to mitigate for the loss of an existing one. We recommend that project goals be clearly stated in the permit and be specific enough to provide a set of criteria with which to evaluate success. Specific goals also dictate the project's design considerations. We recommend that these considerations also be clearly outlined in the permit and include the following:

- o A justification for the site location;
- o A description of the site characteristics prior to mitigation, including substrate, elevations (1 ft. intervals), and water levels and fluctuations;
- o Construction plans detailing how the site will be modified to suit project goals; for example, diking to control water levels suitable for the target species;
- o A list of target species (scientific and common names) consistent with project goals, a revegetation plan outlining the type and source of propagules used, the planting methods, densities, and timing;
- o A long-term management plan which covers water level control (if applicable), nuisance species control, a financial plan, and identification of the responsible party(s); and
- o A complete monitoring plan, including what will be measured, when and how often it will be measured, how the measurements will be taken, and how monitoring results will be interpreted.

A clear statement of project goals and design considerations will allow the 404 administrator to critically evaluate the permit and the project's likelihood of successful mitigation.

To further ensure the success of mitigation, we recommend the following. First, the establishment of a fringe wetland should not be attempted where the fetch is greater than 13 km unless a dike is constructed to reduce wave action. Second, revegetation should utilize a combination of both natural (i.e., seed bank) and artificial (i.e., transplants) methods. This could provide both immediate cover and a backup source of propagules. These propagules could ensure some type of vegetative cover if the transplants die as a result of changing environmental conditions. We also recommend that the transplants come from stock ecotypically-adapted to site conditions. Further research is needed 1) to determine how fringe wetland plant species and plant communities as a whole influence water quality, 2) to determine how water level fluctuations affect species composition and nutrient cycling in these wetlands, 3) to quantify shoreline stabilization needs and functions, and 4) to develop ecotypically-adapted planting stocks.

INTRODUCTION

Approximately 50% of the wetlands in the Midwest have been drained over the past 100 years, primarily for agricultural development (Tiner 1984). A significant proportion of the remaining 50% are "fringe" wetlands. A fringe wetland (as we use the term) is a wetland found along the edge of a lake or reservoir. The purpose of this chapter is to help Section 404 administrators review permits for activities which will impact fringe wetlands.

To provide background, we first describe the physiographic and climatic characteristics of the Midwest region. We then define fringe wetlands and discuss the functions of these wetlands, including water quality, shorelines, and fish and wildlife habitat. We feel that understanding these functions and how they are affected by water level fluctuations is imperative for sound permit decisions. In the next section of this chapter, we discuss creation and restoration projects for fringe wetlands in the Midwest. This discussion addresses project goals (or the lack thereof), success in achieving these goals, and the reasons for project successes or failures. After this, we list critical elements of the permits, and discuss these elements including preconstruction considerations, critical aspects of the creation plan, and monitoring programs. Finally, we conclude with an evaluation of information gaps and research needs for fringe wetlands in this region.

DESCRIPTION OF THE MIDWEST

The Midwest region, for the purposes of this chapter, includes the states of Illinois, Indiana, Iowa, Kentucky, Michigan, Missouri, Ohio, Tennessee, and Wisconsin. Fenneman (1970) described this region as the Central Lowland. It is bordered on the east by the Appalachian Plateau, on the south by the Interior Highlands (Ozark Plateau), and on the west by the Great Plains. We will consider the United States-Canadian border across the Great Lakes as the northern edge of this region.

Topographically, the Midwest region slopes down from the east at 1000 feet above mean sea level (MSL) to 500 feet above MSL at the Mississippi River and also down from the west at 2000 feet above MSL to the Mississippi River. Much of the region's terrain was created by glacial processes. Each of the recent glacial advancements pushed far southward into the However, the southern half of Midwest. Missouri, the southern tip of Indiana, southeast Ohio, Kentucky, and Tennessee were not glaciated. The major hydrologic features of the Midwest include the Great Lakes (excluding Lake Ontario) and the Mississippi, Ohio, and Missouri Rivers. Much of the region is dotted with natural lakes in the glaciated areas and man-made reservoirs of various sizes in the unglaciated south.

Annual rainfall for this region ranges from

20-30 inches in the north to 50-60 inches in the south. Most of the region receives around 40 inches of rain annually. Freeze free days range from 90 days in northern Michigan to 180-210 days in Kentucky and Tennessee. The central states average 150 freeze free days annually.

The soils of the Midwest region are predominantly in the order Alfisol (Brady, 1984). However, other soil orders are also represented. Spodosols cover the northern portions of both Wisconsin and Michigan. Mollisols cover most of Iowa, the northern part of Illinois, the northwest corner of Missouri, and parts of central Kentucky. Inceptisols are found in the unglaciated regions of Ohio, Kentucky, and Tennessee.

Eastern deciduous forest is the predominant type of natural vegetation in the Midwest (Braun, 1950). The northern part of the region is characterized by northern hardwoods, dominated by hemlock (Tsuga canadensis) and white pine (<u>Pinus strobus</u>). The southern unglaciated portion is dominated by mixed mesophytic forests, characterized by sugar maple (<u>Acer</u> <u>saccharum</u>), beech (<u>Fagus grandifolia</u>), tulip poplar (<u>Liriodendron tulipifera</u>), and white and northern red oak (<u>Quercus alba</u> and <u>Q. borealis</u>). Beech and sugar maple dominate the central part. The western part is dominated by oakhickory forest, characterized by several species of <u>Quercus</u> and <u>Carya</u>. The prairie grass big bluestem (<u>Andropogon gerardii</u>) is also prevalent there.

Since the Midwest region is a mosaic of lakes, reservoirs, and rivers, all wetland types

are found here except estuarine and marine. However, this chapter will discuss fringe wetlands only. See Willard et al. (this publication) for a description of riparian wetlands in the Midwest.

FRINGE WETLAND CHARACTERISTICS

For the purposes of this chapter, however, we define fringe wetlands as all those found along the edge of lakes and reservoirs. According to Brinson (M. Brinson, 1988, East Carolina State University, pers. comm.), a fringe wetland is a wetland in which water flow is perpendicular to the zonation of vegetation. However, as we use the term, fringe includes wetlands on lakes and reservoirs where water flow may not be perpendicular to the zonation pattern of the vegetation. We also consider wetlands along lake and reservoir margins which have been diked as fringe wetlands. Applying the Fish and Wildlife Service's Wetland Classification scheme (Cowardin et al. 1979), fringe wetlands are generally Lacustrine-Littoral (L2) wetlands and those Palustrine (P) wetlands that adhere to the definition given above.

Fringe wetlands are widely distributed throughout the Midwest. For example, 42,840 hectares of coastal wetlands were identified along Michigan's Great Lakes shoreline alone in 1975 (Jaworski and Raphael 1978). Furthermore, the Tennessee Valley Authority (TVA) reservoir system has 71,227 hectares of shoreline which could support fringe wetlands (Fowler and Maddox 1974). These figures are a small percentage of the total fringe wetland acreage in the Midwest, since inland lakes and reservoirs outside the TVA system have not been quantified.

The hydrology of fringe wetlands is dominated by fluctuating water levels. The magnitude of the natural fluctuation depends upon the size of the lake or reservoir, whether the lake has a natural outlet or outflow, if groundwater or evaporation are controlled, the fetch, and climatic cycles. Water levels are also influenced by water level management devices such as dikes and dams.

Vegetation types within a fringe wetland range from emergent to submerged. Emergent plants include cattail (<u>Typha</u>), common reed (<u>Phragmites</u>), bulrushes (<u>Scirpus</u>), sedges (<u>Carex</u>), bur-reed (<u>Sparganium</u>), wild rice (<u>Zizania aquatica</u>), and pickerel weed (<u>Pontederia cordata</u>). Floating leaf plants include American lotus (<u>Nelumbo lutea</u>), water lilies (<u>Nuphar and Nymphaea</u>), and floating pondweed (<u>Potamogeton natans</u>). Submerged plants include waterweed (<u>Elodea canadensis</u>), water-milfoil (<u>Myriophyllum</u>), wild celery (<u>Yallisneria americana</u>), and pondweed (<u>Potamogeton</u>).

Wetland plants continually respond to water level fluctuations. Accordingly, delineating fringe wetlands is difficult, a boundary drawn one year may not be accurate the following year. Furthermore, fringe wetlands often gradate at the landward extension into another type of wetland (e.g., a wet meadow). We recommend delineating an area in which a fringe wetland may occur given known water level fluctuations. This delineation can be drawn at the mean or historic high water mark and the lakeward edge of the littoral zone.

FRINGE WETLAND FUNCTIONS

Fringe wetlands provide many important functions. They improve water quality by acting as sinks for nutrients, by filtering suspended solids, and by absorbing heavy metals. They stabilize shorelines, minimizing the erosive forces of waves, seiches, and boat wakes. They provide important food sources, nesting sites, nurseries, and refuges for fish and wildlife. These functions highlight the ecological, recreational, and economic value of fringe wetlands.

WATER QUALITY

Fringe wetlands influence the water quality of lakes and reservoirs by affecting nutrient cycling, sedimentation, and heavy metal movement. Their influence is unquantified, but may be substantial. For example, a map of Great Lakes water quality indicates that areas of extensive fringe wetland loss correlate spatially with regions of high littoral eutrophication (Jaworski and Raphael 1979). This may be more than a coincidence since wetlands have been effective at improving water quality where they have been used for wastewater treatment (Spangler et al. 1976, Nichols 1983, Willenbring 1985).

Eutrophication is primarily caused by Phosphorus (P) and Nitrogen (N) loading. Fringe wetlands can act as both P or N sinks (Toth 1972, Nute 1977, van der Valk et al. 1979, Kelley 1985) and sources (Bender and Correll 1974, Lee et al. 1975). Uptake and release rates and their timing depend upon sediment characteristics, water chemistry, and the species composition of the wetland.

Sediments, particularly inorganic sediments, play significant roles in the ability of wetlands to retain P (King 1985). Edzwald (1977) noted that the amount of P adsorbed was dependent upon both clay type (illite, montmorillonite, and kaolinite) and pH. He hypothesized that the type and amount of clay in sediment would determine P adsorption potential. The adsorption potential is also a function of the water nutrient concentration and the redox potential at the sediment-water interface (King 1985).

The uptake and release of P and N vary seasonally (Kelley et al. 1985). For example, emergent and submerged plants are P sinks during the growing season (Schults and Maleug 1971, Klopatek 1975, Klopatek 1978). During this time, they pump P from the sediments and the water. Klopatek (1975) found a P uptake rate of 5.3 g P/m²/year for river bulrush (Scirpus fluviatillis). Phosphorus uptake rates for broadleaved cattail (Typha latifolia) can range from 0.019 g/m^2 /year (Boyd 1970a) to 3.5 g/m²/year (Prentki et al. 1978). In contrast to these species, Elodea canadensis recycles nutrients continually and can contribute up to 50% of the internal P load of a lake (Moore et al. 1984).

As plants senesce, P is released from their decomposing tissues, and they become P sources to the water. A substantial percentage of the tissue P is released quickly. For example, Boyd (1970a) found a 50% loss of P in dead broadleaved cattail tissue in 20 days.

With time and increased accumulation, however, this decomposing tissue can become a P sink. This phenomenon occurs where decomposition is slow (Davis and van der Valk 1978) and where the water P concentration is high (Davis and Harris 1978). Davis and van der Valk (1978) found that one-year old fallen and standing litter from river bulrush and narrow-leaved cattail (Typha augustifolia) accumulated 192 and 230 percent, respectively, of the total P of fresh standing litter. Submerged and emergent plants can also act as a N sink during the growing season. Klopatek (1978) reported a N uptake rate of 20.8 g $N/m^2/year$ for river bulrush. For this species, the N uptake rate is greater than the P uptake rate. Nitrogen release from dead plant litter appears to be much slower than for P, taking months (Boyd 1970b) or years (Chamie 1976).

Nutrient cycling in fringe wetlands is also affected by water level fluctuations (Klopatek 1978, Kelley et al. 1985). Water levels affect the plant species composition of wetlands which, as indicated above, influences nutrient cycling. Kelley et al. (1985) found that more N and P were released into the water during high water periods. During this period, the vegetation was dominated by emergent macrophytes. These included bur-reed (Sparganium eurycarpum), giant or soft-stemmed bulrush (Scirpus validus), and broad-leaved cattail. During low water periods, vegetation reverted to a wet meadow dominated by bluejoint (Calamagrostis canadensis), tussock sedge (Carex stricta), and Carex aquatilis. During this period, N and P were released via decomposition but were stored in the soil. Hence, these nutrients were not released into the water, but they remained in the wetland system.

The mere presence or absence of water will also affect nutrient cycling (Bentley 1969, Amundson 1970, Lee et al. 1975, Klopatek 1978). For example, Klopatek (1978) reported that drainage of unvegetated marsh soils resulted in a release of large quantities of organic-N and NO_3 . He attributed this release to an increased decomposition rate in the exposed substrate. Reflooding this wetland resulted in a net input of N into the marsh, with soil N increasing significantly within 1 year.

The release of nutrients from vegetation into a lake can control plankton community composition and the timing of planktonic production (Landers and Lottes 1983, Moore et al. 1984). For example, Landers and Lottes (1983) observed that eurasian water-milfoil (Myriophyllum spicatum) went through several die-off periods during the growing season. Each die-off sequence resulted in a large release of P. This, in turn, resulted in an increase in phytoplankton production and a change in species composition from green to bluegreen algae.

Regulators must understand the ecological implications of the nutrient uptake and release processes of fringe wetlands. Loucks (1981) and Weiler et al. (1979) described a model (WINGRA III) which simulates wetland/lake nutrient interactions. The model simulates the response of several trophic levels to changes in wetland nutrient cycling processes as affected by macrophyte management alternatives. This model is useful in identifying important relationships within a complex aquatic ecosystem as well as providing a tool with which to compare the outcomes of various management alternatives.

In addition to their nutrient cycling functions, fringe wetlands also filter suspended solids from the water column. A wetland receives particulate matter via runoff from surrounding uplands, litterfall from vegetation, and transport from channels, tides, and wave action (Kadlec and Kadlec 1978). For instance, a Great Lake fringe wetland may contain significant quantities of detritus, clay particles, and sands which were all deposited by wave action. Fringe wetlands may also serve as a source of suspended solids (Semkin et al. 1976). Whether a wetland is a source or sink for suspended solids depends upon the density of the vegetation, the type of suspended solids, hydrology, and morphology of the wetland. Dean (1978) described how these processes interact. This will be discussed further under "Shoreline Stabilization".

Fringe wetlands also play a role in the processing of heavy metals and organic contaminants. Wetland plants absorb and soils adsorb heavy metals (Banus et al. 1975, Seidel 1976, Wolverton et al. 1976). Seidel (1976) determined the uptake rates for 15 metals by ten different wetland species, including tussock sedge, narrow-leaved cattail, and common reed (Phragmites australis). Kadlec and Kadlec (1978) suggested that heavy metals may be cycled into the wetland system and subsequently contaminate higher trophic levels. Lunz et al. (1978), however, found that Cadmium (Cd), Chromium (Cr), Lead (Pb), and Zinc (Zn) present in the sediment of a manmade marsh were not absorbed by barnyard grass or Japanese millet (Echinochloa crusgalli), narrow-leaved cattail, or arrow arum (Peltandra virginica). They noted that soil conditions typical of marshes, such as moisture saturation, high organic matter content, near neutral pH, and low oxygen concentration, cause metals to be present in insoluble forms. This restricts the transfer of these metals into plant tissue. Understanding how these parameters affect metal mobility is essential and should be a priority research goal in the future.

SHORELINE PROTECTION AND STABILIZATION

Another function of fringe wetlands is to protect and stabilize shorelines (Garbisch 1977, Allen 1978, Dean 1978). Dean (1978) described how wetland vegetation provides such protection and stabilization. For example, the sediment-root matrix increased the durability of the shoreline. Furthermore, emergent and submergent plants dampened both wave action and the frictional forces of longshore currents, thereby reducing the energy hitting the shore. Finally, the vegetation caused sand and other material to be stored in nearshore dunes. Through this mechanism, they reduced the loss of these materials to wind erosion.

Extreme water level fluctuations severely hamper the ability of a fringe wetland to stabilize shorelines primarily by making it difficult for vegetation to become established and maintain itself. However, some species temporarily under these conditions. succeed Hoffman (1977) described how introduced reed canary (Phalaris arundinacea), Garrison grass creeping foxtail (Alopecurus arundinaceus), common reed, giant bulrush, and broad-leaved cattail became established and survived for 1-3 years in two reservoirs whose water level fluctuations averaged 3.5 m over a 6-year period. Furthermore, high water periods may also create new shorelines above a zone of existing protective vegetation.

FISH AND WILDLIFE HABITAT

Fringe wetlands are an important habitat for fish and wildlife throughout the Midwest. Over three million migratory waterfowl which travel through the Great Lakes area each year depend on suitable wetland habitat (Great Lakes Basin Commission 1975a). Many waterfowl species use these fringe wetlands for nesting (Table 1), resting, and feeding (Jaworski et al. 1980). Furthermore, fish depend on these wetland ecosystems for spawning, feeding, and shelter (Tilton and Schwegler 1978, Jaworski et al. 1980, Mitsch and Gosselink 1986). A partial list of Midwestern fish species and their use of wetlands is provided in Table 2. Fringe wetlands also provide important habitat to furbearers such as muskrat (Ondatra zibethica), racoon (Procyon lotor), and beaver (Castor canadensis) (Tilton and Schwegler 1978).

Water level fluctuations greatly influence the ability of a fringe wetland to provide fish and wildlife habitat (Liston and Chubb 1985, McNicholl 1985, and Prince 1985). The presence, absence, and depth of water can determine if and where particular species will feed and nest (McNicholl 1985).

Water level fluctuations have both positive and negative effects on fish habitat. Keith (1975) outlined several positive effects of high water levels:

o Shoreline terrestrial vegetation is flooded.

Table 1. Bird species that nest in fringe wetlands. Based on Prince (1985).

Common Names	Scientific Names
Least Bittern	Ixobrychus exilis
Pied-billed Grebe	Podilymbus podiceps
Canada Goose	<u>Branta canadensis</u>
Mallard	Anas platyrhynchos
Black Duck	<u>Anas ribripes</u>
Green-winged Teal	Anas crecca
Redhead	Aythya americana
Virginia Rail	Rallus limicola
Sora	Porzana carolina
Common Moorhen or Gallinule	Gallinual chloropus
American Coot	<u>Fulica americana</u>
Wilson's phalarope	Phalaropus tricolor
Black Tern	Chlidonias niger
Marsh Wren	<u>Cistothorus</u> sp.
Common Yellowthroat	Geothlypis trichas
Red-winged Blackbird	Agelaius phoeniceus
Yellow-headed	Xanthocephalus
Blackbird	xanthocephalus
Common Grackle	<u>Quiscalus quiscula</u>
Song Sparrow	<u>Melospiza melodia</u>
Swamp Sparrow	<u>Melospiza georgiana</u>

Table 2. Midwestern fish species which use fringe wetlands. Based on Barnes (1980). 8.17

Common Name	Scientific Name	Wetlands Habitat	Used for Reproduction	Commercial Value
spotted gar	Lepisosteus oculutus	*	. *	n
longnose gar	Lepisosteus osseus	*	*	n
bowfin	Amia calva	*	*	n
gizzard shad	Dorosoma cepedianum	*	-	f
grass pickerel	Esox americanus	*	*	n
northern pike	Esox lucius	*	*	S
muskellunge	Esox masquinongy	*	*	s
central mudminnow	Umbra limi	*	*	f
golfish	Carassius auratus	*	*	n
carp	Cvprinus carpio	*	*	8
brassy minnow	Hybognathus hankinsoni	*	•	f
golden shiner	Notemigonus crysoleucas	*	*	f
pugnose shiner	Notropis anogenus	*	?	n
pugnose minnow	Notropis emiliae	*	?	f
blackfin shiner	Notropis heterodon	* '	?	f
blacknose shiner	Notropis heterolepis	*	-	f
fathead minnow	Pimephales promelas	*	*	f
white sucker	Catostomus commersoni	*	-	f
lake chubsucker	Erimyzon sucetta	*	*	f
black bullhead	Ictalurus melas	*	*	s
vellow bullhead	Ictalurus natalis	*	• •	8
brown bullhead	Ictalurus nebulosus	*	*	8
tadpole madtom	Noturus gyrinus	*	*	f
pirate perch	Aphredoderus sayanus	*	-	f
banded killifish	Fundulus diaphanus	*	*	n
starhead topminnow	Fundulus notti	+ .	?	f
brook stickleback	<u>Culea inconstans</u>	*	*	n
brook silverside	Labidesthes sicculus	*	*	f
rock bass	Ambloplites rupestris	-	-	8
green sunfish	Lepomis cyanellus	*	*	8
pumpkinseed	Lepomis gibbosus	*	*	8
bluegill	Lepomis macrochirus	*	-	8
smallmouth bass	Micropterus dolomieui	-	-	8
largemouth bass	Micropterus salmoides	*	*	8
black crappie	Pomoxis nigomaculatus	*		8
white crappie	Pomoxis annularis	*	*	8
Iowa darter	Etheostoma exile	*	*	f
yellow perch	Perca flavescens	*	* 1	ŝ

* species is often found in or requires aquatic vegetation for = reproduction ?

=

relationship unknown species is rarely found in or does not require aquatic • = vegetation for reproduction.

n f

species has no commercial value.species may be an important forage fish.

= species is an important sport fish. 8

which initiates the vegetation's death, decomposition, and subsequent release of nutrients. This increases the overall productivity of the system;

- Fish food organisms (e.g., worms and terrestrial insects) are quickly added to the water;
- o New cover and habitat for shoreline species are created; and
- o An area of water is created that is sparsely populated with fish, which could stimulate reproduction and growth as fish attempt to fill this "void".

Higher water levels did, in fact, increase populations of largemouth bass (<u>Micropterus</u> <u>salmoides</u>) (Keith 1975, Miranda et al. 1984) and white crappie (<u>Pomoxis annularis</u>) (Beam 1983). The timing of water level fluctuations is important. Beam (1983) emphasized that if water levels fluctuated during the spawning season, young-of-year white crappie numbers were reduced. Carbine (1943) and Hassler (1970) found similar results for northern pike (<u>Esox</u> <u>lucius</u>). Water level fluctuations during spawning periods could also affect the reproductive success of the other species which depend on aquatic vegetation for spawning (Table 2).

Water level fluctuations can also impact waterfowl. For example, birds species which nest on dry ground or floating leaves are highly susceptible to rising water levels (McNicholl 1979, Weller 1981, McNicholl 1985). Furthermore, wetland inundation can make some food sources unavailable to ducks and geese. Water level fluctuations are sometimes necessary, however, for the habitat to function effectively. Without periodic flooding, marshes can become choked with vegetation (Weller 1981). Waterfowl generally prefer a mixture of open water and emergent vegetation. Weller (1981) found that the highest number of waterfowl are found in a habitat that has between 50-75% open water and 25-50% scattered patches of emergent vegetation. Periodic flooding of wetlands prevents vegetation from becoming overgrown.

The economic value of the functions described above can be substantial. Jaworski et al. (1980) estimated that Michigan's coastal wetlands were worth \$1210/hectare/year for fishing, hunting, trapping, and recreation. This converts to almost \$52 million annually (1977 dollars) for the 42,839 hectares of coastal wetlands in Michigan. Sullivan (1976) estimated that wetlands could provide about \$8650/ha/year of water quality treatment in the form of P removal as well as secondary and tertiary treatment. In addition, the Great Lakes Basin Commission (1975b) predicted that in the year 2000 there would be almost \$22 million worth of wave damage along the 2,807 kilometers of U.S. shorelines of the Great Lakes with recreational, agricultural, and undeveloped land uses. This suggests a fringe wetland is worth over \$7,500/km in shoreline protection, assuming complete protection. This value increases to approximately \$40,000/km for the protection of shorelines with commercial, industrial, and residential land uses. We don't suggest that wetland creation for shoreline protection is feasible for the entire shoreline of the Great Lakes, but it should be considered for some circumstances.

EXTENT OF CREATION AND RESTORATION

Section 404 of the Clean Water Act (33 U.S.C. 1344) has been interpreted to require mitigation for wetlands lost due to filling. Filling typically occurs during road, housing, marina, and resort construction or during dredge spoil disposal. Mitigation projects permitted to date has ranged from reducing the acreage destroyed to complete creation of a new wetland with an area ratio of ten acress of created wetland for every one that was lost.

We found very few documented cases where fringe wetlands were created for mitigation under Section 404. Where they were created, the goal of the projects was generally stated as the creation of a wetland to mitigate for the loss of an existing one. More specific goals were rarely provided, although fish and wildlife habitat was often an implicit goal. For example, the Harbour Project on Sandusky Bay, Ohio, created over 30 hectares of fish and wildlife habitat.

Since specific goals were rarely provided for mitigation projects, evaluating their success is difficult. Without goals, it is uncertain how to choose a set of criteria with which to evaluate success. We discuss the importance of goals further in the "Design Consideration" section below.

Mitigation under Section 404 has not been the only reason for creating or restoring fringe wetlands. They have been created by state Departments of Natural Resources or Conservation to improve fish and wildlife habitat. Wildlife habitat improvement projects have been undertaken for at least 50 years, given the strong incentive from the commercial and recreational interest in fishing, hunting, trapping, and bird watching throughout the Midwest.

Projects such as these have apparently been "successful", as measured by an increased density of commercial or game fish, fish size, the number of breeding pairs of waterfowl, or the total hunting hours provided by an area. Water level control capability is perhaps the most important factor contributing to the success of fish or waterfowl habitat improvement projects. Without water level control, a project may fail to establish or maintain desired vegetation, adequate water quality, desired shoreline lengths, or optimum open water/vegetation ratio.

Shoreline stabilization has also been a goal of fringe wetland creation or restoration. Although shoreline stabilization projects are well documented for marine fringe wetlands, there is little information concerning freshwater fringe wetlands, particularly in the Midwest. Wave energy and water levels determine the success of these projects. Garbisch (1977) discourages planting along a shoreline that is exposed to more than a 13 km fetch in marine systems and recommends this as a "rule of thumb" for freshwater systems. Above this value, the wave energy becomes too great. A project on two South Dakota reservoirs displayed the temporary nature of success on reservoirs with large water level fluctuations (Hoffman 1977). Vegetation established to protect the shorelines was destroyed during an extended high water period. This project indicated that maintaining long-term shoreline stabilization may require periodic revegetation and the use of species adapted to water level fluctuations.

Slurry pond reclamation has also become a goal of fringe wetland creation and restoration projects in the Midwest. This is due mainly to the recent reclamation laws. Coal mining practices have generally been considered environmentally adverse. Klimstra and Nawrot (1985), however, claimed that mining activities have added to the total wetland area in Illinois and the Midwest in general. Since the 1800's, more than 5,666 hectares of wetlands have resulted directly from coal mining. These wetlands have become established through natural colonization. Because of this, mining companies are now reclaiming their slurry ponds by creating wetlands. The primary cause of failure to artificially revegetating these ponds is the use of commercial stocks which are not ecotypically adapted to the harsh environment of slurry ponds. The Cooperative Wildlife Research Laboratory in Carbondale, Illinois, has developed a nursery for wetland plants adapted to slurry pond environments. This has greatly increased the success of these projects.

For complete description of each project, see Appendix II.

DESIGN CONSIDERATIONS

Wetland creation and restoration projects initiated as mitigation for wetland losses should incorporate a number of design considerations into the actual permit. These can be categorized as: 1) pre-construction considerations: 2) critical aspects of the plan itself; and 3) monitoring of the project. The actual specifics will depend on the project goals. Hence, the project goals must be clearly stated in the permit and specific enough to provide a set of criteria with which to evaluate success. Specific goals will determine wetland configuration, how and what vegetation to plant, timing of construction, and ultimately every phase of a project. For example, a project with a goal of creating five one hectare plots of food habitat for canvasback ducks will dictate the use of different plants and planting times and different morphometric requirements than a project whose goal is to create a fringe wetland to protect one kilometer of shoreline. Precisely stated goals also help to define a monitoring plan. If the lake or reservoir has a lake association, the association should be consulted

when the permittee is identifying goals of the project.

Having stated the goals of a project, the permit should include the following:

- o A delineation of the location of the mitigation site;
- A description of the characteristics of the site before and after mitigation including: substrate, elevations (1 ft. intervals), water levels, and range of water level fluctuations;
- o Schedule of excavation work;
- A description of the vegetation plans including species (scientific and common names), propagules used, source of propagules, planting densities, time of planting, water depth of planting, and type of substrate planted. A map of the plant zones should also be included;

- o Type, rate, and timing of fertilizer application;
- o Description of protective structures, including water level control structures, how and when they are installed, and if or when they are removed;
- o If applicable, a long-term management plan, including a water level management plan, how it will be financed, and who will be the responsible party;
- o A complete monitoring plan, including what will be measured, when and how often it will be measured, how the measurements will be taken, and how monitoring results will be interpreted; and
- o A list of criteria with which to judge success, including at least the % of successful plant establishments.

The permit for the Harbour Project on Sandusky Bay (U.S. Army Corps of Engineers (ACOE) Permit No. 82-475-3 revision A, 1982, Buffalo District) is a good example of what a permit should include. Design characteristics of the dike and wetland were complete, timing of each phase of the development was outlined, and monitoring aimed at determining the fish habitat value of the created wetland was required. The permit did lack a clear statement of the goals, however. Therefore, a monitoring program had no specific criteria with which to gauge success.

PRE-CONSTRUCTION CONSIDERATIONS

Location

Wetland creation projects can be located onor off-site. With an off-site approach, the first step in the location process is to identify all available sites on the reservoir or lakeshore which are of sufficient size to meet project goals. With an on-site approach, the focus is upon the site itself. In selecting the actual site, the first choice should be an area which historically supported a wetland but was filled or lost due to water quality degradation. Removing the fill from an old wetland or improving water quality to restore suitable water conditions can sometimes make wetland restoration in this location easier than at a site where a wetland never existed. The second choice could be an area along the edge of a lake or within the lake itself which can be impounded. The Harbour Project and the Iowa Department of Conservation subimpoundments are good examples of the success of this technique. For a large lake or reservoir, the last location choice should be an

upland site along the lakeshore which can be converted into a wetland via excavation. This method would likely require the construction of a permanent breakwater to provide a low waveenergy environment unless a natural cove, beach or barrier exists.

Site Characteristics

Having identified an appropriate site for wetland creation/restoration, the permittee must evaluate the site characteristics. These include substrate, hydrology, and water quality parameters. Substrates should be analyzed for texture, nutrient levels, and contamination by heavy metals or organics. When substrate is to be taken from the destroyed wetland, it also should be analyzed for the presence of a viable seed bank (as described below under "Revegetation"). Hydrologic characteristics which should be evaluated include wave actions and currents, water depth, potential degree of sheltering from wind and waves, and extent and periodicity of water level fluctuations. Anticipated water level fluctuations are of particular importance. Finally, water quality parameters such as turbidity, alkalinity, pH, and nutrient, heavy metal and organic contaminant concentrations should be considered.

Construction

Water level control capability is an important factor in many Midwest restoration or creation projects. Diking has been commonly used along the Great Lakes. Forty percent of the wetlands along the U.S. Lake Erie shoreline have been diked to allow water level control (Jaworski and Raphael 1979). Diking has also been performed by various state Departments of Natural Resources to create wildlife refuges and by hunting clubs to provide habitat for waterfowl. These efforts may have protected many of the Great Lakes wetlands from recent high lake levels.

Slope angles are important in dike construction. Slopes of 3:1 to 5:1 have been successful in maintaining the integrity of the dike (Farmes 1985). In addition, the top and lakeward toe of the dike should be supported with riprap. The amount of riprap needed depends upon the magnitude and direction of the waves. Dikes for the Sandusky Bay project were constructed using these design characteristics.

For dredge spoil disposal operations, the size of the containment area must be determined. Size will depend upon the amount of spoil to be disposed, the nature of the spoil, and the type of environment to be created within the containment site.

Once dikes have been created, the area

within the dike must be contoured. A varied topography within the impounded area is preferred. In the Sandusky Bay project, the 37.2 ha impoundment was divided into four cells of various sizes. The bottom of the cells were contoured to create a mosaic of islands and channels using dredge material. The Iowa Department of Conservation (IDOC) employed a similar scheme for their subimpoundments on four large reservoirs (Moore and Pfeiffer 1985). The diked areas were developed to provide a habitat combination of 50% palustrine emergent wetland (PEM) and 50% open water (POW), creating a "hemi-marsh". This condition was generally sought as the ideal habitat for maximizing waterfowl use. IDOC also maximized the shoreline lengths within these areas to provide the greatest density of waterfowl breeding territories.

Protection from grazing animals may be necessary during establishment of vegetation. Hoffman (1977) mentions the use of a barbedwire fence to prevent cattle from grazing on recently transplanted grass and emergent species. Furthermore, snow-fencing has commonly been used to exclude geese and muskrats from establishment areas.

Hydrology

The establishment and survival of wetland species is determined by water levels and fluctuations (Warburton et al. 1985, Keough 1987). Water levels must be considered when implementing both planting and wildlife management strategies.

Where water level fluctuations cannot be controlled, plant species must be chosen which are tolerant of anticipated fluctuations. Table 3 lists some Midwestern species and their water level fluctuation tolerances. The TVA uses Japanese millet, common buckwheat (Fagopyrum esculentum), and Italian ryegrass (Lolium multiflorum) in their reservoirs where water level fluctuations are severe (Fowler and Maddox 1974, Fowler and Hammer 1976).

Water levels can be manipulated in some instances to provide a desirable habitat for target species (Knighton 1985). The IDOC manipulated water levels in four subimpoundments to provide water depths appropriate for establishing waterfowl food stock species (e.g., smartweed, <u>Polvgonum</u>; sedges, <u>Carex</u> sp.; and millet, <u>Echinochloa</u> sp.) and for various species of waterfowl (e.g., giant Canada goose, <u>Branta</u> <u>canadensis</u> maxima).

Problems may be encountered if the water level control structures fail. For example, water levels became too high in a subimpoundment built at the Hawkeye Wildlife Area in Iowa (M.W. Weller, 1987, Texas A&M, pers. comm.). This resulted in an open water pond instead of a mixture of PEM and POW. This habitat failed to meet the goal of the project: the attraction of a large number of waterfowl.

The successful establishment of wetland vegetation is also influenced by waves and ice. The erosive forces of waves and ice can prevent plant establishment or destroy existing vegetation. Breakwater structures can lessen these forces. To provide a low wave-energy environment for soon-to-be-planted areas, the Wisconsin Department of Natural Resources (WDNR) has constructed two types of breakwaters (Berge 1987). A tire breakwater two meters wide (2 m = 7 tires) and 61 m long was placed in approximately one meter of water. The tires were not flush with the bottom and were slightly exposed at the surface. The structure allowed establishment of wild celery. A 30.5 m geoweb breakwater was also installed. Geoweb is a thick plastic honeycombed wall 6.1 m long, 1.2 m wide, and 20.3 cm thick. Each length is comprised of numerous 10.2 X 20.3 cm rectangular cells. The geoweb barrier was not successful in this application, because it was not heavy enough to remain stationary against two foot waves (Berge, 1988, WDNR, pers. comm.).

Substrate

Substrate also influences the success of plant establishment. Plants will fail if the substrate is too hard or too soft (Kadlec and Wentz 1974). The type of substrate also dictates which species will survive at a site. Tables 3 and 4 list some Midwestern wetland species and their preferences for both substrate moisture content and type.

Substrates may have to be prepared prior to planting. For example, Hoffman (1977) plowed and disked the substrate of 13 South Dakota reservoir sites to improve the substrate's physical characteristics. Fertilizer applications may also be needed to overcome substrate nutrient deficiencies. The TVA applied a N-P-K (6-12-12) fertilizer to the exposed mud banks and slopes of their reservoirs during seeding (Fowler and Maddox 1974, Fowler and Hammer 1976). Local U.S. Department of Agriculture Extension Agencies may be helpful in determining appropriate nutrient ratios for fertilizers for each site.

Two techniques have been used to create suitable substrate for vegetation. An Army Corps of Engineers (St. Louis District) project on Carlyle Lake, Illinois, used tire breakwaters to accumulate sediment in an area where bulrush was to be planted. However, the success of these structures has been varied and is not well documented. In Sandusky Bay, dredge materials Table 3. Aquatic macrophytes tolerant of water level fluctuation. Based on Martin and Uhler (1939).

Common Names

Scientific Names

Soils Always Quite Moist

an water

7477) 1917 - 1917

المختوف يتقربون

Pondweed Pondweed Bur-reeds Seaside arrow grass Arrowheads Fowl-meadow grass Spike grasses Rice cutgrass Square-stemmed spike-rush Dwarf spike-rush NA Olney three-square Hard-stemmed bullrush Beak rushes Pickeral weed

Potamogeton americanus Potamogeton gramineus Sparganium sp. Triglochin maritimum Sagittaria sp. Glyceria striata Distichlis sp. Leersia oryzoides Eleocharis guadragulata Eleocharis guadragulata Eleocharis parvula Eleocharis acicularis Scirpus americanus Scirpus acutus Rhynchospora sp. Potendaria cordata

Soils Sometimes Dry

Switchgrass Water millet Yellow nutsedge Tearthumb/Smartweeds Panicum dichotomiflorum Echinochloa sp. Cyperus esculentus Polygonum sp.

Midwestern wetland species substrate and depth preferences and methods of propagation. Synthe-Table 4. sized from Kadlec and Wentz (1974).

ipecies	Preferred Substrate ¹	Depth Range (cm) ²	Methods of Propagation ³
invals	0.0-0-		
lidens sp. O,Sa,Si chinochlos sp.	O, Sa, Si Sa	30	8
laias flexilis	Bl ₂ Si,Sa,OO	30 - 800	8 T.W.S
. marina	00		Ť,Ŵ,Š
, marina annichellia palustris	Si	30 - 150	S
zania aquatica	0,C	5-180	8
erennials			
rasenia schreberi	00,0,L	<180	T,R,S W
eratophyllum demersum istichlis spicata	O Si-C.Sa.C	30 - 150	
lodea canadensis	OO,BO,C	30 - 300	T,R,S
eteranthera dubia	0,00,0	-	T'S
ersia oryzoides	- · ·	wet soil	Ť.Ř
vriophyllum alterniflorum	all	•	T,K,S T,W,C T,S T,R,S,C T,W,S,C T,W,S,C T,R,S T,R,S T,R,S
. <u>exalbescens</u> . <u>heterophyllum</u>	O,Sa	•	T,W,S,C
neterophyllum	0 [°]		T,W,S,C
uphar advena Variegatum	00	<300	T,R,S
rubrodiscum	O, Sa, Si O	100 - 300	T,K,S
yariegatum rubrodiscum microphyllum	ŏ	- <300	
elumbo lutea	Si,C-O	80 - 150	T,R,S T,Tu,S
elumbo lutea ymphaea odorata pragmitea australia	00,0,P,Sa	<300	T,R,S
ragmites australis	BO,Sa,Si	-100 - +200	Ť,R,Š
	C,P-Sa		
tamegeton amplifolius foliosus gramineus natans	O,Sa,Si	100 - 800	<u>Ť,</u> R,C,S
<u>101106U8</u>		60 - 180	Ť,S Ť,S Ť,R,C,S Ť,R,S
	58,31,0,G	0 - 800	Ţ,Ŗ,Ċ,S
	000	90 - 120	T,R,S
pectinatus	Sa,Si,O,G Bl,P,Sa,Si OO,Cp Si,Sa,O C,Si D, DO Sa	5 - 300	T,R,C,Tu,S
perfoliatus	C,Si,Bl,BO,Sa	60 - 240	TRCS
pusillus	Sa,Si,O	60 - 800	T,R,C,S T,S T,S T,W,S
spirillus	Sa,Si,O	0 - 300	Ŧ.W.S
zosterilormis	0	800	Т,8
pectinatus perfoliatus pusillus spirillus zosteriformis uppis maritima	Si,Sa,O	30-300 below	T,R,C,S
gittaria latifolia	MLW O		m 11 0
gittaria latifolia platyphylla irpus acutus americanus californicus fluviatilis olneyi robustus validus sarganium americanum eurycarnum	<u> </u>	< 30 < 30	T,U,S T,Tu,S T,R,S
irous acutus	all	<150	T, 10,8 T D Q
americanus	Sa.C	< 60	<u>,,,,5</u> <u>,,,,7</u> ,,5
californicus	Sa,Si	<180	T.R.S
fluviatilis		< 50	T,R,S T,R,Tu,S
olnevi	0,C 0,C	-7 - +120	TRS
TODUSUE	0,0	-15 - +120	T,R,S
ranuun arganium americanum	Sa,C,Ma	<120	T,R,S T,R,S T,R,S T,R,S T,R,S
eurvearoum	-	< 30	T,R,S
eurycarpum fluctuans minimum	<u>`</u>	<120 <180	- T.R.S
minimum	BO, P, BI		Ť,Ř,Š Ť,Ř,Š
pha augustifolia	O,BI	100	T,R,S
elauca latifolia	O'	< 60	Ť.Ř.Š
latifolia	P,O	< 80	T,R,S T,R,S
llisneria americana	Sa-O,Si	30 - 300	T,Tu,S
stera marina	SM,Sa,G	30 - 180	T,R,Ś
inuals and Perennials		2	
urex sp. P,O,BO	<15	T,R,S	
perus sp.	Sa,C,Si-L	< 30	T,W,R,Tu,S
known		3	· · · · ·
eocharis acicularis	P, O , Sa,Si	<120	T.R.Tu.S
equisetoides	0	•	T.R.Tu.S
e. palustris	Sa,Si	< 50	T,R,Tu,S T,R,Tu,S T,R,Tu,S T,R,Tu,S
parvula belia dortmanna	a: no c - n	wet soil	T,R,Tu,S
	Si,BO,Sa,P	10-240	'

¹ Substrate Legend:
 Bi = Black mud; BO = brown mud; C = clay; G = gravel; L = loam; Ma = marl; O = organic; OO = ooze; P = peat; Sa = sand; Si = silt; SM = sandy mud

² Depth Legend: MLW = mean low water

³ Propagation Legend: C = cuttings; R = root stocks and rhizomes; S = seeds; T = transplants; Tu = tubers; W = whole plants and fragments

were pumped from a shallow open-water area within the Bay into a nearby diked containment area where a wetland was constructed. This provided a useful disposal site for the spoils, suitable planting substrates for wetland species, and a seed bank for natural colonization.

Revegetation

There are two general techniques for establishing wetland vegetation at a mitigation site. One is natural colonization from air or waterborne seeds, invasion from adjacent areas, or seed banks within substrates transplanted from other sites. The other technique, artificial establishment. includes seeding and transplanting whole plants, shoots, rhizomes, or tubers (see Table 4). Natural colonization is inexpensive, and the plants that become established are generally ecotypically adapted to the environment of the site. This method, however, has several disadvantages. First, the site may be unvegetated for a period of time during which erosion can occur. Furthermore, the permittee has little control of species composition on the site. The site could become a monotypic stand (e.g., cattail). Therefore, this technique is usually inappropriate when project goals dictate specific target species. Artificial establishment is more expensive and time consuming, however, the permittee has greater control over species composition.

The only method of natural colonization that we will discuss is the seed bank method although other methods may be effective in a given circumstance. The seed bank method uses substrates from a destroyed wetland as the seed source for the wetland being created. This technique is only effective if the substrate has a viable seed bank. Wetland soils can contain 6,405-32,400 seeds m⁻² in the top 10 cm (Leck and Graveline 1979). Similarly, van der Valk and Davis (1978) found densities ranging from 21,455-42,615 seeds m^{-2} in the top 5 cm of a marsh in Eagle Lake, Iowa. A total of 40 species were germinated under various water level conditions from substrate at Eagle Lake. This diversity of seeds means that a greater potential exists for wetland plants to become established under a variety of environmental conditions. Additionally, seeds can remain viable for up to 30 years (van der Valk, unpublished), this provides resiliency to the wetland. However, the presence of a seed bank in a wetland soil is not guaranteed (van der Valk, unpublished). Van der Valk and Davis (1978) described methods for determining species composition, presence, and viability of seeds.

Artificial establishment is the other method of revegetation. When using this method, the permittee should choose species for planting which are best suited for the environmental conditions found at the site. The Illinois Department of Conservation (1981) published a catalogue of plant species used for habitat restoration in Illinois. This catalogue describes the preferred habitat of some wetland species, including substrates and water depth. It can be used as a guide for species selection throughout the Midwest. Tables 3 and 4 of this publication also list habitat preferences for fringe wetland species.

The permittee's second consideration should be the availability of the planting stock for these species. Types of stock include seeds, rhizomes, tubers, and whole plants. The Illinois Department of Conservation (1981) catalogue also lists nurseries where planting stocks are available.

The Cooperative Wildlife Research Laboratory (CWRL) has demonstrated the importance of using local stock or stocks from a similar environment for revegetation projects (Nawrot 1985, Warburton et al. 1985, and Klimstra and Nawrot 1985). CWRL conducted research on factors which influenced the successful establishment of wetland vegetation in 12 slurry ponds. They found that individuals which naturally colonized the slurry ponds were ecotypically adapted to the conditions found in these ponds (see Nawrot 1985 for hydrogeochemical characteristics). When transplanted to other slurry ponds, these established more individuals became successfully than did individuals of the same species from commercial stocks. For example, rhizomes of hardstem bulrush (Scirpus acutus) collected from slurry ponds had significantly greater survival and produced greater growth and spreading rates than rhizomes from commercial stocks (Warburton et al 1985). CWRL has developed populations of hardstem bulrush, threesquare bulrush (Scirpus americanus) and prairie cordgrass (Spartina pectinata) in a "nursery pond" to provide transplanting stock.

Environments which are less harsh than slurry ponds can also produce ecotypic adaptations in individuals. For example, Keough (1987) described ecotypic variation along a depth gradient in soft-stemmed bulrush. Using individuals which are ecotypically adapted to such site conditions as water depth and quality will increase the success of artificial establishment. Therefore, we recommend taking propagules from the same water body and at the same depth range where they will be transplanted, whenever possible. Using local stocks will also reduce the loss of propagules via long-distance transport (Kadlec and Wentz 1974).

The availability of suitable stock will restrict the permittee's choice of propagule type.

Site characteristcs are another factor. Only certain species types are possible given the life history characteristics of the desired species (see Table 4). The size of the site can also influence propagule choice (Kadlec and Wentz 1974). If the area is large, transplanting may be prohibitively expensive. Environmental conditions at the site must also be considered. For example, seeding may not be as successful as transplanting at a site subject to erosion, siltation, or wave action.

Once the permittee has chosen the desired species and the propagule type, he should outline a planting strategy. The planting method, density, and timing will determine the success of plant establishment. In the discussion below, we describe by propagule type the planting strategies used in several creation projects:

- 1. The Tennessee Valley Authority has seeded the shorelines of its reservoirs with waterfowl food species (Fowler and Maddox 1974, Fowler and Hammer 1976). The desired species were Japanese millet, common buckwheat, and Italian ryegrass. Seeds of these plants were broadcast onto exposed mud banks and on slopes with 20° to 45° angles using a floating aquaseeder. A commercial fertilizer (N-P-K, 6-12-12) and wood mulch . were applied on sloping areas. Seeding was most successful when it occurred immediately after soil exposure. Wood mulch did not affect the success of plant establishment. As an alternative to the aquaseeder, helicopters were also used to broadcast seeds with the same success as was observed with the aquaseeder.
- 2. Wild rice was seeded in shallow areas of Lake Puckaway, Wisconsin, as a food source for waterfowl (Berge 1987). Berge did not provide planting densities or times. However, he did indicate the importance of water level control to the success of plant establishment. For this project, wild rice seeding was successful until water levels rose during the rice's floating leaf stage, at which time all stands were destroyed.
- 3. Hoffman (1977) seeded thirteen sites along the shorelines of two South Dakota reservoirs. The sites were plowed and disked in preparation for seeding. Desired species were crested wheatgrass (Agropyron cristatum), tall wheatgrass (A. elongatum), western wheatgrass (A. elongatum), western wheatgrass (A. smithii), Garrison creeping foxtail, turkey brome (Bromus biebersteinii), basin wildrye (Elymus cinereus), switchgrass (Panicum virgatum), and reed canary grass. The sites were seeded in the spring and autumn. Seeds were placed in rows 0.1 m apart which ran perpendicular to the water line. Reed canary grass was successfully planted using these techniques,

as measured by a minimum of 10% survival.

4. At the Harbour Project in Sandusky Bay, cells were seeded and mulched in the spring with reed canary grass, rice cut grass (<u>Leersia oryzoides</u>), and manna-grass (<u>Glyceria canadensis</u>). In some areas, natural vegetation had become established from the seed bank, and, therefore, these areas were not seeded (D. Wilson, 1988, ACOE Buffalo District, pers. comm.).

- Berge (1987) outlines several techniques for 5. planting tubers. He planted tubers of wild celery, wild rice, and sago pondweed (Potamogeton pectinatus) on Lake Puckaway on the leeward side of the breakwaters described under "Hydrology". Tubers placed in peat pot, clay balls, and polyethylene produce bags weighted with gravel were planted on several different sediment types. Single tubers with nails attached for weight were also planted. Berge recommends planting wild celery tubers in late April and early May in densities of 1000-5000 per 0.4 ha (1 acre), depending on wind conditions. The produce bag and nail methods proved to be most successful, whereas the peat pots and clay balls were not productive. Berge (1988, WDNR, pers. comm.) has since found that cotton mesh bags are also successful, and he prefers them. He recommends using bags that will maintain their structure for six to eight weeks to allow the tubers to establish. The best plant growth and survival occurred in areas with a firm bottom and with a sediment of sand and organic matter. Plantings of wild celery were successful despite waves of up to two feet in the lake. The tire breakwater protecting them was removed after three years, at which time the wild celery patch itself could dissipate wave energy itself (D. Berge, 1988, WDNR, pers. comm.).
- 5. Tubers in weighted mesh bags was also used to plant wild celery at a restoration project on Navigational Pool 8 on the Mississippi River near La Crosse, Wisconsin (Peterson 1987). Seventeen 0.4-ha plots were each planted during the spring with 8,000 tubers of wild celery. These tubers were harvested from nearby Lake Onalaska using a hydraulic dredge. Water depths in the planted plots ranged from one to two meters. The project was successful in establishing wild celery. Seventy to 75% of the tubers sprouted and produced new plants during the summer.
- 6. Warburton et al. (1985) found that perennial species which produce rhizomes or tubers were most successfully established in slurry

319

ponds. CWRL's greatest successes occurred when rhizomes were planted in the spring, although threesquare bulrush also did well when planted during summer (Warburton et al. 1985). Rhizomes were successful when planted at a depth of 5 to 13 cm. CWRL recommends spacing rhizomes at 0.3 to 1.5 m intervals, depending on species. Planting at 1.5 m intervals was sufficient for threesquare bulrush, which spread rapidly in one season. Hardstem bulrush was less prolific, and it required a planting density of 0.3 to 0.9 m to be successful.

7. Hoffman (1977) also used transplants to vegetate the South Dakota reservoirs. He used transplants of broad-leaved cattail, giant bulrush, common reed, reed canary grass, Garrison creeping foxtail, and western wheatgrass, placing them in rows 0.1 m apart which ran perpendicular to the water line. Garrison creeping foxtail, reed canary grass, common reed, giant bulrush, and broad-leaved cattail were successfully established, as measured by a minimum of 10% survival. In some areas, garrison creeping foxtail and reed canary grass spread into 1 hectare stands. All the sites flourished from one to three years. After the third year, water inundated the sites long enough to destroy the vegetation.

We feel a permittee should indicate which species are to be established and the methods he will use. These species should be shown to succeed in the environment they will be planted in, and the proposed planting method (including type of propagule and planting method, density, and timing) should be a proven method. Because of the lack of control under natural revegetation, we do not recommend this as a primary revegetation technique. We believe, however, that the seed bank method in particular can be effective when used concurrently with artificial establishment (e.g., transplants), a combination which could provide both immediate cover and a backup source of propagules. These propagules could ensure some type of vegetative cover if the transplants die as a result of changing environmental conditions.

Reintroduction of Fauna

In general, reintroduction of fauna should be passive. Lakes and reservoirs attract wildlife and usually have numerous fish species present. Target organisms will find the created wetland and should remain there if the habitat is suitable. Diked or impounded wetlands, however, exclude fish. To remedy this, fish ladders have been built into dikes to allow fish to move into an impounded wetland (Anderson 1985). On an impoundment on Cass Lake, Minnesota, two fish ladders were constructed to allow northern pike to travel to and from the impounded wetland, however in this case, the pike did not make use of the structure.

Long-term Management

Long-term management plans are a necessity, particularly when water level control structures are used. Drawdown can be used to effectively manage desired plant and animal species. The effect of lake drawdown on wetland plant establishment has been well documented (Salisbury 1970, Richardson 1975, Pederson 1979, Pederson 1981, Knighton 1985, Cooke et al. 1986). The timing of drawdown is also an important consideration. Cooke et al. (1986) provided a table of the response of 74 species to drawdown for an entire year, summer only, and winter only. Animal species are also affected by drawdown, both directly and indirectly due to plant species composition changes (Weller 1981, Jaworski et al. 1980). See Weller (this publication) for a more detailed discussion of drawdown.

Controlled burning is another long-term management method. It is especially useful for controlling nuisance plant species and for waterfowl habitat maintenance (Linde 1985). Burning can also be used to 1) remove the dead canopy of the previous summer's vegetation; 2) control woody vegetation in subimpoundments and dikes; 3) clean impoundment basins after drawdown and prior to reflooding; and 4) produce more nutritious and palatable forage for early spring use by waterfowl. The timing of burning is important, and is best in late summer early fall where hunting is not a or consideration. Otherwise, winter or early spring burns can be used, if done in advance of snows or after snow melt. Burning should never be done in April, May, or June, since this is the nesting period for most waterfowl.

Animal species can also be nuisances, and their population numbers may need to be controlled. For example, Berge (1987) removed carp (<u>Cyprinus carpio</u>) from Lake Puckaway to improve water quality. This increased the success of wild celery establishment. An active trapping program initiated on the Sandusky Bay Harbour Project successfully controlled the muskrat population, which had threatened the integrity of the dikes.

We feel that the a long term management plan should include the identification of responsible parties and a financial plan to help ensure that long-term management is initiated and continued at the mitigation site. For example, the permit for the Harbour Project on Sandusky Bay stated that the applicant or a designated party (e.g., the City of Sandusky) was responsible for overseeing and funding water level management.

MONITORING

A notable omission in all the permits we reviewed was a monitoring plan. A monitoring plan is essential to determine the success of a project and to evaluate the need for mid-course corrections. The plan must describe what is monitored, how it is monitored, how long it is monitored, and how the monitoring results will be interpreted.

The plan must first outline those parameters of the wetland which will be monitored. If the goal of the project is to create a wetland to compensate for one that is to be destroyed, then vegetation survival and growth may be the chosen parameters. Specifically, the vegetation should be monitored for species composition, percent survival of plants over time, percent cover relative to the size of the area seeded, the rate of expansion of the planted area, ratio of vegetation to open water, or whether the stand has coalesced.

Next, the plan must describe how the monitoring will be carried out. For example, for vegetation, field measurements can be made using a simple point grid system covering the planted area. To determine percent survival, a count of successful plants per grid could be compared to planting densities for each target species. In addition, the presence of non-target species could also be noted to identify future problems. In large areas where sampling the entire area is unfeasible, random samples could be taken.

Monitoring should occur quarterly for the first year and in early summer and early fall for at least the following two years. Additionally, monitoring should occur immediately after large storm events, particulary in undiked fringe wetlands. When a temporary breakwater is used, monitoring should continue at least one year after the breakwater is removed.

Results from the monitoring program can be compared to criteria established in the permit. These criteria would be based upon the successes exhibited in similar projects. For example, 70-75% of the wild celery tubers planted in one to two feet of water were successfully established in Navigational Pool 8 on the Mississippi River (Peterson 1987). A permittee should be expected to achieve similar success rate given similar circumstances. In harsher environments, a lower success rate may be permissible and, in fact, should be expected.

Additional parameters should be included in the monitoring plan which reflect the goals of the project. If a wetland is being created to provide fish or waterfowl habitat, these organisms should be monitored. This can be done directly by counting individuals or indirectly by counting such surrogates as nests. Sampling schemes such as mark and recapture can be used. As mentioned above, the results should be compared to expected values from other projects or as noted in wetland literature.

MID-COURSE CORRECTIONS

Many things can go awry during the creation of a wetland. Unexpected water level changes is one example. The dikes on the Harbour Project, in Sandusky Bay, were threatened by high lake levels in Lake Erie in 1986-87. To correct this problem, an emergency permit was issued which allowed for reinforcement of the dikes. The wetlands within the impounded area were thus saved. The opposite problem was encountered on an Iowa subimpoundment, which failed to fill with water during a spring with little rainfall (Moore and Pfeiffer 1985). The Iowa DOC pumped water from a nearby river to provide the pool level dictated by management plans. This correction allowed the establishment of the target plant species.

Another example of how plans can go awry is a revegetation plan that was too successful. Berge (1988, WDNR, pers. comm.) suggested that the wild celery became too dense in some of the Wisconsin Department of Natural Resources projects. Although this may be a wetland restorers dream, it can cause problems. Engel (1984, 1985) suggested that a completely vegetated shoreline is not the best fish habitat. He has experimented with harvesting and screening vegetation to open feeding lanes for predatory fish in two Wisconsin lakes. On Halverson Lake, Engel harvested 50-70% of the vegetation to a depth of 1.5 m in June. The vegetation grew rapidly after this harvest and nearly reached preharvest densities by July, when it was Vegetation recovery was harvested again. slower after this July harvest. Macrophyte species composition changed in the harvested areas from the original dominants of Berchtold's pondweed (Potamogeton berchtoldii) and sago pondweed to curly-leaf pondweed (P. crispus), coontail (<u>Ceratophyllum demersum</u>), bushy pondweed (<u>Naias flexilis</u>), and water stargrass (<u>Heteranthera dubia</u>). After harvesting, bluegills (Lepomis macrochirus) continued to feed on aquatic insects in the macrophyte beds but also consumed macroinvertebrates made available by the disruption of the vegetation. Largemouth bass used the harvested channels to cruise for prey,

and some individuals were larger than 40 cm. On Cox Hollow Lake, Engel placed screens on the lake bed in May and left them in the lake for one to three years. After one year, some screens began accumulating sediment and supporting vegetation, and required some maintenance. This technique was successful, for few plants grew back after screen removal. Harvesting and screening may also provide a method of maintaining optimum vegetation to open water ratios in waterfowl habitat.

INFORMATION GAPS AND RESEARCH NEEDS

Although a fair amount of information is available about fringe wetlands of the Midwest, further research is needed. For example, relatively few studies of nutrient cycling include a water budget. This precludes the calculation of a true nutrient mass balance. These calculations are necessary to determine whether a wetland functions as a nutrient source or sink. More research is also needed to determine how species (when alive and during decomposition) affect nutrient cycling. For example, the American lotus has spread throughout the Midwest, and little is known of its nutrient cycling functions. Information is also needed to understand further how water level fluctuations influence species composition and nutrient cycling in fringe wetlands. Although information exists to show how fringe wetlands protect shorelines, this effect needs to be quantified. Research should be conducted to compare shoreline area loss between a vegetated and nonvegetated shoreline and to determine which plant species or communities provide the best protection. Finally, more local nurseries should be developed to provide wetland planting stock which is ecotypically adapted to Midwestern ecoregions.

ACKNOWLEDGEMENTS

We would like to thank M. Beth Levine for her unfathomable patience. Her technical writing skills were much needed and greatly appreciated.

LITERATURE CITED

- Allen, H.H. 1978. Role of wetland plants in erosion control of riparian shorelines, p. 403-414. In P.E. Greeson, J.R. Clark, and J.E. Clark (Eds.), Wetland Function and Values: The State of Our Understanding. American Water Resources Association, Minneapolis, Minnesota.
- Amundson, R.W. 1970. Nutrient availability of a marsh soil. M.S. Thesis. Department of Water Chemistry, University of Wisconsin, Madison, Wisconsin.
- Anderson, G.R. 1985. Design and location of water impoundment structures, p. 126-129. In M.D. Knighton (Ed.), Water Impoundments for Wildlife:
 A Habitat Management Workshop. U.S. Forest Service, St. Paul, Minnesota.
- Banus, M.D., I. Veliela, and J.M. Teal. 1975. Lead, zinc, and cadmium budgets in experimentally enriched salt marsh ecosystems. <u>Estuarine and Coastal Marine Science</u> 3:421-430.
- Barnes, M.D. 1980. Appendix B, p. 340-363. In C.E. Herdendorf and S.M. Hartley (Eds.), Fish and Wildlife Resources of the Great Lakes Coastal Wetlands within the United States. Center for Lake Erie Area Research, Technical Report Number 170:1,

Columbus, Ohio.

- Beam, J.H. 1983. The effect of annual water level management on population trends on white crappie in Elk City Reservoir, Kansas. <u>North Amer. J.</u> Fish. Mgmt. 3:34-40.
- Bender, M.E. and D.L. Correll. 1974. The Use of Wetlands as Nutrient Removal Systems. CRC Publication No. 29. Bentley, E.M., III. 1969. The effect of marshes on water quality. Ph.D. Thesis. Department of Water Chemistry, University of Wisconsin, Madison, Wisconsin.
- Berge, D.A. 1987. Native plants, fish introduced in a lake restoration effort (Wisconsin). Note #30. <u>Restor. Mgt. Notes</u> 5:1:35.
- Boyd, C.E. 1970a. Production, mineral nutrient absorption, and pigment concentrations in <u>Typha</u> <u>latifolia</u> and <u>Scirpus americanus</u>. <u>Ecology</u> 51:285-290.
- Boyd, C.E. 1970b. Losses of mineral nutrients during decomposition of <u>Typha latifolia</u>. <u>Arch. Hydrobiol.</u> 66:511-517.
- Brady, N.C. 1984. The Nature and Properties of Soils.

Macmillan Publishing Comp., New York.

- Braun, E.L. 1950. Deciduous Forests of Eastern North America. Blakiston, Philadelphia, Pennsylvania.
- Carbine, W.F. 1943. Egg production of the northern pike, <u>Esox lucius</u> L., and the percentage survival of eggs and young on the spawning grounds. <u>Mich.</u> <u>Acad. Sci. Arts and Letters</u> 20:123-137.
- Chamie, J.P.M. 1976. The Effects of Simulated Sewage Effluent upon Decomposition, Nutrient Status, and Litterfall in a Central Michigan Peatland. Ph.D. Thesis, University of Michigan, Ann Arbor, Michigan.
- Cooke, G.D., E.B. Welch, S.A. Peterson, and P.R. Newroth. 1986. Lake and Reservoir Restoration. Butterworth Publishers, Boston.
- Cowardin, L.M., V. Carter, F.C. Golet, and E.T. LaRoe. 1979. Classification of Wetlands and Deepwater Habitats of the United States. Fish and Wildlife Service OBS-79/31. U.S. Department of the Interior, Washington, D.C.
- Davis, C.B. and L.A. Harris. 1978. Marsh plant production and phosphorus flux in Everglades Conservation Area 2, p. 105-131. In M.A. Drew (Ed.), Environmental Quality Through Wetlands utilization. Coordinating Council on the Kissimmee River Valley and Tayler Creek-Nubbin Slough Basin, Tallahasee, Florida.
- Davis, C.B. and A.G. van der Valk. 1978. Litter decomposition in prairie glacial marshes, p. 99-113. In R.E. Good, D.F. Whighman, and R.L. Simpson (Eds.), Freshwater Wetlands: Ecological Processes and Management Potential. Academic Press, New York.
- Dean, R.G. 1978. Effects of vegetation on shoreline erosional processes, p. 415-426. In P.E. Greeson, J.R. Clark, and J.E. Clark (Eds.), Wetland Function and Values: The State of Our Understanding. American Water Resources Association. Minneapolis, Minnesota.
- Edzwald, J.K. 1977. Phosphorus in aquatic systems: The role of the sediments, p 183-214. In I.H. Suffet (Ed.), Fate of Pollutants in the Air and Water Environments, Part 1, Vol. 8. John Wiley and Sons, New York, NY.
- Engel, S. 1984. Restructuring littoral zones: a different approach to an old problem, p. 463-466. In J. Taggart (Ed.), Lake and Reservoir Management: Proceedings of the North American Lake Management Society. U.S. EPA Office of Regulations and Standards, Washington, D.C.
- Engel, S. 1985. Aquatic community interactions of submerged macrophytes. Technical Bulletin No. 156, Wisconsin Department of Natural Resources, Madison, Wisconsin.
- Farmes, R.E. 1985. So you want to build a water impoundment, p. 130-134. In M.D. Knighton (Ed.), Water Impoundments for Wildlife: A Habitat Management Workshop. U.S. Forest Service, St. Paul, Minnesota.

- Fenneman, N.M. 1970. Map of the Physical Divisions of the United States, p. 60. In The National Atlas of the United States of America. Department of Interior, Geological Survey, Washington, D.C.
- Fowler, D.K. and D.A. Hammer. 1976. Techniques for establishing vegetation on reservoir inundation zones. J. of Soil and Water Conservation. 31:116-118.
- Fowler, D.K. and J.B. Maddox. 1974. Habitat improvement along reservoir inundation zones by barge hydroseeding. J. of Soil and Water Conservation 29:263-265.
- Garbisch, E.W., Jr. 1977. Marsh development for shore erosion control, p. 77-91. In P.L. Wise (Ed.), Proceedings of the Workshop on the Role of Vegetation in Stabilization of the Great Lakes Shoreline. Great Lakes Basin Commission, Ann Arbor, Michigan.
- Great Lakes Basin Commission. 1975a. Wildlife, Appendix 17 of the Great Lakes Basin Framework Study, Ann Arbor, Michigan.
- Great Lakes Basin Commission. 1975b. Shore Use and Erosion, Appendix 12 of the Great Lakes Basin Framework Study, Ann Arbor, Michigan.
- Hassler, T.J. 1970. Environmental influences on early development and year class strength of northern pike in Lakes Oahe and Sharpe, South Dakota. <u>Trans. Amer. Fish. Soc.</u> 9:369-380.
- Hoffman, G.R. 1977. Artificial establishment of vegetation and effects of fertilizer along shorelines of Lakes Oahe and Sakakawea, mainstem Missouri River reservoirs. In P.L. Wise (Ed.), Proceedings of the Workshop on the Role of Vegetation in Stabilization of the Great Lakes Shoreline. Great Lakes Basin Commission, Ann Arbor, Michigan.
- Illinois Department of Conservation. 1981. Illinois Plants for Habitat Restoration. Illinois Department of Conservation, Mining Program. Springfield, Illinois.
- Jaworski, E., C.N. Raphael. 1978. Fish, Wildlife, and Recreational Values of Michigan's Coastal Wetlands. U.S. Fish and Wildlife Service, Twin Cities, Minnesota.
- Jaworski, E. and C.N. Raphael. 1979. Mitigation of fish and wildlife habitat losses in Great Lakes coastal wetlands. In G.A. Swanson (Ed.), Proceedings from the Mitigation Symposium: A National Workshop of Mitigating Losses of Fish and Wildlife Habitats. U.S. Forest Service, Washington, D.C.
- Jaworski, E., J.P. McDonald, S.C. McDonald, and C.N. Raphael. 1980. Overview of fish and wildlife resources, p. 54-95. In C.E. Herdendorf and S.M. Hartley (Eds.), Fish and Wildlife Resources of the Great Lakes Coastal Wetlands within the United States. Center for Lake Erie Area Research, Technical Report Number 170:1, Columbus, Ohio.
- Kadlec, R.H. and J.A. Kadlec. 1978. Wetlands and water quality, p. 436-456. In P.E. Greeson, J.R. Clark, and J.E. Clark (Eds.), Wetland Function and Values: The State of Our Understanding. American Water Resources Association.

Minneapolis, Minnesota.

- Kadlec, J.A. and W.A. Wentz. 1974. State-of-the-Art Survey and Evaluation of Marsh Plant Establishment Techniques: Induced and Natural. Volume 1: Report of Research. U.S. Army Corps of Engineers Research Center, Fort Belvoir, Virginia.
- Keith, W.E. 1975. Management by water level manipulation, p. 489-497. In H. Clepper (Ed.), Black Bass Biology and Management. Sport Fishing Institute, Washington, D.C.
- Kelley, J.C. 1985. The role of Emergent Macrophytes to Nitrogen and Phosphorus Clycling in a Great Lakes Marsh. Ph.D. Thesis. Department of Fisheries and Wildlife, Michigan State University, East Lansing, Michigan.
- Kelley, J.C., T.M. Burton, and W.R. Enslin. 1985. The effects of natural water level fluctuations on N and P cycling in a Great Lakes marsh. <u>Wetlands</u> 4:159-175.
- Keough, J.R. 1987. Response by <u>Scirpus validus</u> to the physical environment and consideration of its role in a Great Lakes estuarine system. Ph.D. Thesis, University of Wisconsin, Milwaukee, Wisconsin.
- King, D.L. 1985. Nutrient cycling by wetlands and possible effects of water levels, 69-86. In H. H. Prince, and F.M. D'Itri (Eds.), Coastal Wetlands. Lewis Publishers, Inc., Chelsea, Michigan.
- Klimstra, W.D. and J.R. Nawrot. 1985. Wetlands as a by-product of surface mining: midwest perspective, p. 107-119. In R.P. Brooks, D.E. Samuel, and J.B. Hill (Eds.), Proceedings of the Wetlands and Water Management on Mined Lands Conference, Penn State University, State College, Pennsylvania.
- Klopatek, J.M. 1975. The role of emergent macrophyte in mineral cycling in a freshwater marsh, p. 359-393. In F.G. Howell, J.B. Gentry, and H.M. Smith (Eds.), Mineral Cycling in Southeastern Ecosystems. ERDA Symposium Series (CONF-740513).
- Klopatek, J.M. 1978. Nutrient dynamics of freshwater riverine marshes and the role of emergent macrophytes, p. 195-216. In R.E. Good, D.F. Whighman, and R.L. Simpson (Eds.), Freshwater Wetlands: Ecological Processes and Management Potential. Academic Press, New York.
- Knighton, M.D. 1985. Vegetation management in water impoundments: water-level control, 39-50. In M.D. Knighton (Ed.), Water Impoundments for Wildlife: A Habitat Management Workshop. U.S. Forest Service, St. Paul, Minnesota.
- Landers, D.H. and E. Lottes. 1983. Macrophyte dieback: Effects on nutrient and phytoplankton dynamics, p. 119-122. In J. Taggart (Ed.), Lake Restoration, Protection Management: Proceedings of the North American Lake Management Society. U.S. EPA Office of Water Regulations and Standards, Washington, D.C.
- Leck, M.A. and K.J. Graveline. 1979. The seed bank of a freshwater tidal marsh. <u>Amer. J. Bot.</u> 66(9):1006-1015.

- Lee, G.F., E. Bentley, and R. Amendson. 1975. Effects of marshes on water quality, p. 105-127. In A:D. Hasler (Ed.), Coupling of Land and Water Systems, Springer-Verlag, New York.
- Linde, A.F. 1985. Vegetation management in water impoundments: alternatives and supplements to water-level control, 51-60. In M.D. Knighton (Ed.), Water Impoundments for Wildlife: A Habitat Management Workshop. U.S. Forest Service, St. Paul, Minnesota.
- Liston, C.R. and S. Chubb. 1985. Relationships of water level fluctuations and fish, p. 121-140. In H.H. Prince and F.M. D'Itri (Eds.), Coastal Wetlands. Lewis Publishers, Inc., Chelsea, Michigan.
- Loucks, O.L. 1981. The littoral zone as a wetland: Its contribution to water quality, p. 125-137. In B. Richardson (Ed.), Selected Proceeding of the Midwest Conference on Wetland Values and Management. Minnesota Water Planning Board, St. Paul, Minnesota.
- Lunz, J.D., T. W. Zeigler, R.T. Huffman, R.J. Diaz, E.J. Clarrain, and L.J. Hunt. 1978. Habitat Development Field Investigations, Windmill Point Marsh Development Site, James River, Virginia; Summary Report. U.S. Army Engineer Waterways Experiment Station, Vicksburg, Mississippi.
- Martin, A.C. and F.M. Uhler. 1939. Food of Game Ducks of the United States and Canada. U.S.D.A. Technical Bulletin No. 634.
- McNicholl, M.K. 1979. Destruction to nesting birds on a marsh bay by a single storm. <u>Prairie Nat.</u> 11:60-62.
- McNicholl, M.K. 1985. Avian wetland habitat functions affected by water level fluctuations, p. 87-98. In H.H. Prince and F.M. D'Itri (Eds.), Coastal Wetlands. Lewis Publishers, Inc., Chelsea, Michigan.
- Miranda, L.E., W.L. Shelton, and T.D. Bryce. 1984. Effects of water level manipulation on abundance, mortality, and growth of young-of-the-year largemouth bass in West Point Reservoir, Alabama-Georgia. N. Am. J. Fish. Mgmt. 4:314-320.
- Mitsch, W.J. and J.G. Gosselink. 1986. Wetlands. Van Nostrand Reinhold Co., New York.
- Moore, B.C., H.L. Gibbons, W.H. Funk, T. McKarns, T. Nyznyk, and M.V. Gibbons. 1984. Enhancement of internal cycling of phosphorus by aquatic macrophytes, with implication for lake management, p. 113-117. In J. Taggart (Ed.), Lake and Reservoir Management: Proceedings of the North American Lake Management Society. U.S. EPA Office of Water Regulations and Standards. Washington, D.C.
- Moore, R. and D. Pfeiffer. 1985. Subimpoundments: New waterfowl habitat. <u>Iowa Conservationist</u>, 44:11:2-5.
- Nawrot, J.R. 1985. Wetland development on coal mine slurry impoundments: principles, planning, and practices, p. 161-172. In R. P. Brooks, D.E. Samuel, and J.B. Hill (Eds.), Proceedings of the Wetlands and Water Management on Mined Lands Conference. Penn State University, State College, Pennsylvania.

- Nichols, D.S. 1983. Capacity of natural wetlands to remove nutrients from wastewater. J. Water Pollut. <u>Control Fed.</u> 55:495-505.
- Nute, J.W. 1977. Mountain View Sanitary District Marsh Enhancement Pilot Program Progress Report No. 2. J. Warren Nute, Inc., San Rafael, California.
- Pederson, R.L. 1979. Seed Bank Study of the Delta Experimental Ponds. Marsh Ecology Research Program 1979 Annual Report, Delta Waterfowl Research Station, Delta, Manitoba, Canada.
- Pederson, R.L. 1981. Seed bank characteristics of the Delta Marsh, Manitoba: applications for wetland management, p. 61-69. In B. Richardson (Ed.), Selected Proceeding of the Midwest Conference on Wetland Values and Management. Minnesota Water Planning Board, St. Paul, Minnesota.
- Peterson, L.N. 1987. Wild celery transplanted (Wisconsin). Note #31. <u>Restoration and</u> <u>Management Notes</u> 5:1:35-36.
- Prentki, R.T., T.D. Gustafson, and M.S. Adams. 1978. Nutrient movements in lakeshore marshes, p. 169-194. In R.E. Good, D.F. Whighman, and R.L. Simpson (Eds.), Freshwater Wetlands: Ecological Processes and Management Potential. Academic Press, New York.
- Prince, H.H. 1985. Avian response to wetland vegetative cycles, p. 99-120. In H.H. Prince and F.M. D'Itri (Eds.), Coastal Wetlands. Lewis Publishers, Inc., Chelsea, Michigan.
- Richardson, L.V. 1975. Water level manipulation: a tool for aquatic weed control. <u>Hyacith Control</u> <u>Journal</u> 13:8-11.
- Salisbury, E. 1970. The pioneer vegetation of exposed muds and its biological features. <u>Philosophical</u> <u>Transactions of the Royal Society of London Series</u> <u>B. 259:207-255.</u>
- Schults, D.W. and K.W. Maleug. 1971. Uptake of radiophosphorus by rooted aquatic plants, p. 417. In D.J. Nelson (Ed.), Radionuclides in Ecosystems. Oak Ridge National Laboratory, Oak Ridge, Tennessee.
- Seidel, K. 1976. Macrophytes and water purification, p. 109-121. In J. Tourbier and R.W. Pierson, Jr. (Eds.), Biological Control of Water Pollution. University of Pennsylvania Press, Philadelphia, Pennsylvania.
- Semkin, R.G., A.W. McLarty, and D. Craig. 1976. A Water Quality Study of Cootes paradise. Water Resources Assessment, Technical Support Section, Canadian Ministry of the Environment.
- Spangler, F., W. Sloey, and C.W. Fetter. 1976.
 Experimental use of emergent vegetation for the biological treatment of municipal wastewater in Wisconsin, p. 161-171. In J. Tourbier and R.W. Pierson, Jr. (Eds.), Biological Control of Water Pollution. University of Pennsylvania Press, Philadelphia, Pennsylvania.

- Sullivan, P. 1976. Versatile wetlands An endangered species. (reprint from) <u>Conservation News</u>, 42:20:2-5.
- Tilton, D.L. and V.R. Schwegler. 1978. The values of wetland habitat in the Great Lakes Basin, p. 267-277.
 In P.E. Greeson, J.R. Clark, and J.E. Clark (Eds.), Wetland Function and Values: The State of Our Understanding. American Water Resources Association. Minneapolis, Minnesota.
- Tiner, R.W., Jr. 1984. Wetlands of the United States: Current Status and Recent Trends. U.S. Department of the Interior, Fish and Wildlife Service, Washington, D.C.
- Toth, L. 1972. Reed control eutrophication of Balaton Lake. Water Res. 6:1533-1539.
- van der Valk, A.G., and C.B. Davis. 1978. The role of seed banks in the vegetation dynamics of prairie glacial marshes. <u>Ecology</u> 59(2):322-335.
- van der Valk, A.G., C.B. Davis, J.L. Baker, and C.E. Beer. 1979. Natural freshwater wetlands as nitrogen and phosphorus traps for land runoff, p. 457-467. In P.E. Greeson, J.R. Clark, and J.E. Clark (Eds.), Wetland Function and Values: The State of Our Understanding. American Water Resources Association. Minneapolis, Minnesota.
- Warburton, D.B., W.B. Klimstra, and J.R. Nawrot. 1985. Aquatic macrophyte propagation and planting practices for wetland development, p. 139-152. In R.P. Brooks, D.E. Samuel, and J.B. Hill (Eds.), Proceedings of the Wetlands and Water Management on Mined Lands Conference, Penn State University, State College, Pennsylvania.
- Weiler, P.R., E.S. Menges, D.R. Rogers, and O.L. Loucks. 1979. Equations, specifications, and selected results for a nominal simulation of the aquatic ecosystem model WINGRA III. On file at the Institute for Environmental Studies, University of Wisconsin, Madison, Wisconsin.
- Weller, M.W. 1981. Freshwater Marshes: Ecology and Wildlife Management. University of Minnesota, Minneapolis, Minnesota.
- Willenbring, P.R. 1985. Wetland treatment systems--Why do some work better than others?, p. 234-237. In J. Taggart (Ed.), Lake and Reservoir Management: Practical Applications, Proceedings of the North American Lake Management Society, U.S. EPA Office of Water Regulations and Standards, Washington, D.C.
- Wolverton, B.C., R.M. Barlow, and R.C. McDonald. 1976. Application of vascular aquatic plants for pollution removal, energy, and food production in a biological system, p. 141-149. In J. Tourbier and R.W. Pierson, Jr. (Eds.), Biological Control of Water Pollution. University of Pennsylvania Press, Philadelphia, Pennsylvania.

APPENDIX I: ADDITIONAL READINGS

- Barten, J. 1983. Nutrient removal from urban stormwater by wetland filtration: the Clear Lake restoration project, p. 23-30. In J. Taggart (Ed.), Lake Restoration: Protection and Management. Proceedings of the North American Lake Management Society. U.S. EPA Office of Water Regulations and Standards, Washington, D.C.
- Bedinger, M.S. 1978. Relation between forest species and flooding, p. 427-435. In P.E. Greeson, J.R. Clark, and J.E. Clark (Eds.), Wetland Functions and Values: The State of Our Understanding. American Water Resources Association, Minneapolis, Minnesota.
- Branch, W.L. 1988. Design and construction of replacement wetlands on lands mined for sand and gravel, p. 168-172. In J. Zelanzy, and J.S. Feierabend (Eds.), Increasing Our Nations Wetlands Resources. National Wildlife Federation, Washington, D.C.
- Burton, T.M., D.L. King, and J.L. Ervin. 1979. Aquatic plant harvesting as a lake restoration technique, p. 177-111. In Lake Restoration: Proceedings of the North American Lake Management Society. U.S. Environmental Protection Agency Office of Water Planning and Standards, Washington, D.C.
- Busch, W.D. and L.M. Lewis. 1983. Responses of wetland vegetation to water level variations in Lake Ontario, p. 519-523. In J. Taggart (Ed.), Lake Restoration: Protection and Management. Proceedings of the North American Lake Management Society. U.S. EPA Office of Water Regulations and Standards, Washington, D.C.
- Carpenter, S.R. 1983. Submersed macrophyte community structure and internal loading: relationship to lake ecosystem productivity and succession, p. 105-111. In J. Taggart (Ed.), Lake Restoration: Protection and Management. Proceedings of the North American Lake Management Society. U.S. EPA Office of Water Regulations and Standards, Washington, D.C.
- Clark, J. 1978. Fresh water wetlands: habitats for aquatic invertebrates, amphibians, reptiles, and fish, p. 330-342. In P.E. Greeson, J.R. Clark, and J.E. Clark (Eds.), Wetland Functions and Values: The State of Our Understanding. American Water Resources Association, Minneapolis, Minnesota.
- Crowder, L.B. and W.E. Cooper. 1979. The effects of macrophyte control on the feeding efficiency and growth of sunfishes: evidence from pond studies, p. 251-268. In J.E. Breck, R.T. Prentki, and O.L. Loucks (Eds.), Aquatic Plants, Lake Management and Ecosystem Consequences of Lake Harvesting. Institute of Environmental Studies, University of Wisconsin, Madison.
- DeMarte, J.A. and R.T. Hartman. 1974. Studies on absorbtion of ³²P, ⁵⁹Fe, and ⁴⁵CA by water-milfoil (<u>Myriophyllum exalbescens</u> Fernald). <u>Ecology</u> 55:188-194.
- Eckert, J.W., M.L. Giles, and G.M. Smith. 1978. Concepts for In-Water Containment Structures for

Marsh Habitat Development. Technical Report D-78-31, Waterways Experiment Station, US ACOE, Vicksburg, Mississippi.

- Emerson, F.B., Jr. 1961. Experimental establishment of food and cover plants in marshes created for wildlife in New York state. <u>N.Y. Fish and Game</u> Journal 55:130-144.
- Fetter, C.W., Jr., W.E. Sloey, and F.L. Spangler. 1978. Use of a natural marsh for wastewater polishing. <u>J.</u> <u>Water Pollut. Control Fed.</u> 50:290-307.
- Frederickson, L.H. and T.S. Taylor. 1982. Managment of Seasonally Flooded Impoundments for Wildlife. U.S Fish and Wildlife Service Research Publication 148.
- Freidman, R.M., C.B. DeWitt. 1978. Wetlands as carbon and nutrient reservoirs: a spatial, historical, and societal perspective, p. 175-185. In P.E. Greeson, J.R. Clark, and J.E. Clark (Eds.), Wetland Functions and Values: The State of Our Understanding. American Water Resources Association, Minneapolis, Minnesota.
- Glooschenko, W.A., and I.P. Martini. 1987. Vegetation of river-influenced coastal marshes of the southwestern end of James Bay, Ontario. <u>Wetlands</u> 7:71-84.
- Godshalk, G.L. and R.G. Wetzel. 1978. Decomposition in the littoral zone of lakes, 131-143. In R.E. Good, D.F. Whighman, and R.L. Simpson (Eds.), Freshwater Wetlands: Ecological Processes and Management Potential. Academic Press, New York.
- Hall, V.L. and J.D. Ludwig. 1975. Evaluation of Potential Use of Vegetation for Erosion Abatement A Long the Great Lakes Shoreline. Miscalaneous Paper 75-7, Coastal Engineering Research Center, US ACOE, Fort Belvoir, Virginia.
- Haller, W.T., J.V. Shireman, and F.F. DuRant. 1980. Fish harvest resulting from mechnical control of hydrilla. <u>Trans. Amer. Fisheries Soc.</u> 109:517-520.
- Harris, S.W. and W.H. Marshall. 1963. Ecology of water-level manipulations on a northern marsh. Ecology 44(2):331-343.
- Huff, D.D. and H.L. Young. 1980. The effect of a marsh on runoff: I. a water-budget model. J. Environ. Qual., 9(4):633-640.
- Jaynes, M.L. and S.R. Carpenter. 1985. Effects of submersed macrophytes on phosphorus cycling in surface sediment, p. 370-374. In J. Taggart (Ed.), Lake and Reservoir Management: Practical Applications, North American Lake Management Society. U.S. EPA Office of Water Regulations and Standards, Washington, D.C.
- Jewell, W.J. 1971. Aquatic weed decay: dissolved oxygen utilization and nitrogen and phosphorus regeneration. <u>J. Water Pollut. Control Fed.</u> 43:1457-1467.

- King, D.L. and T.M. Burton. 1980. The efficiency of weed harvesting for lake restoration, p. 158-161. In Restoration of Jakes and Inland Waters: Proceedings of the North American Lake Management Society. U.S. EPA Office of Water Regulations and Standards, Washington, D.C.
- Kistritz, R.U. 1978. Recycling of nutrients in an enclosed aquatic community of decomposing macrophytes (<u>Myriophyllum spicatum</u>). <u>Oikos</u> 30:475-478.
- Krull, J.N. 1970. Aquatic plant-macroinvertebrate associations and waterfowl. <u>J. Wildlife</u> <u>Management</u> 34(4):707-718.
- Linde, A.F. 1969. Techniques for Wetland Management. Wisconsin Department of Natural Resources Report 45, Madison, Wisconsin.
- McMullen, J.M. 1988. Selection of plant species for use in wetland creation and restoration, p. 333-337. In J. Zelanzy and J.S. Feierabend (Eds.), Increasing Our Nations Wetland Resources. National Wildlife Federation, Washington, D.C.
- McNabb, C.D., Jr. and D.P. Tierney. 1972. Growth and Mineral Accumulation of Submerged Vascular Hydrophytes in Pleiceutrophic Environs. Institute of Water Resources Technical Report 26, Michigan State University, East Lansing, Michigan.
- McRoy, C.P. and R.J. Barsdate. 1970. Phosphate absorbtion in eelgrass. <u>Limnology</u> and <u>Oceanography</u> 15:6-13.
- Mickle, A.M. and R.G. Wetzel. 1978. Effectiveness of submersed angiosperm-epiphyte complexes on exchange of nutirents and organic carbon in littoral systems: I. Inorganic nutrients. <u>Aquatic Botany</u> 4:303-316.
- Mikol, G.F. 1984. Effects of mechanical control of aquatic vegetation on biomass, regrowth rates and juvenile fish populations at Saratoga Lake, New York, p. 456-462. In J. Taggart (Ed.) Lake and Reservoir Management: Proceedings of the North American Lake Management Society. U.S. EPA Office of Regulations and Standards, Washington, D.C.

- Nawrot, J.R., D.B. Warburton, and W.B. Klimstra. 1988. Wetland habitat development techniques for coal mine slurry impoundments, p. 185-193. In J. Zelanzy and J.S. Feierabend (Eds.), Increasing Our Nations Wetlands Resources. National Wildlife Federation, Washington, D.C.
- Nichols, D.S. and D.R. Keeney. 1973. Nitrogen and phosphorus release from decaying water-milfoil. <u>Hydrobiologica</u> 42:509-525.
- Orberts, G.L. 1981. Impact of wetlands on watershed water quality, p. 213-226. In B. Richardson (Ed.), Selected Proceeding of the Midwest Conference on Wetland Values and Management. Minnesota Water Planning Board, St. Paul, Minnesota.
- Perry, J.J., D.E. Armstrong, and D.D. Huff. 1981. Phosphorus fluxes in an urban marsh during runoff, p. 199-211. In B. Richardson (Ed.), Selected Proceeding of the Midwest Conference on Wetland Values and Management. Minnesota Water Planning Board, St. Paul, Minnesota.
- Reed, R. B. and D.E. Willard. 1986. Wetland Evolution in Midwestern reservoirs (unpublished), School of Public and Environmental Affairs, Indiana University, Bloomington, Indiana.
- Storch, T.A. and J.D. Winter. 1983. Investigation of the Interrelationships Between Aquatic Weed Growth, Fish Communities, and Weed Management Practices in Chautaugua Lake. Environmental Resources Center, State University of New York, Fredonia, New York.
- van der Valk, A.G. 1981. Succession in wetlands: a Gleasonian approach. <u>Ecology</u> 62:3:688-696.
- Weller, M.W. 1978. Management of freshwater marshes for wildlife, p. 267-284. In R. Good, D. Whigham, and R. Simpson (Eds.), Freshwater Wetlands: Ecological Processes and Management Potential. Academic Press, New York.
- Wile, I. 1978. Environmental effects of mechanical harvesting. J. Aquatic Plant Management 16:14-20.

APPENDIX II: PROJECT DESCRIPTIONS

THE HARBOUR PROJECT, SANDUSKY BAY, OHIO

Sandusky Bay on Lake Erie was the site of a large wetland mitigation project permitted by the Buffalo District Army Corps of Engineers (ACOE) (Permit No. 82-475-3 revision Å) in 1982. Each step of the project was clearly outlined in the permit. The project goal was to construct a 37.2 ha wetland in Sandusky Bay to mitigate 5-6 ha of emergent wetland lost from dredging channels and constructing a marina and resort.

Complete construction plans were detailed in the permit. Dikes were constructed to impound a 37.2 ha area using 116,000 cubic meters (152,000 cu. yds) of imported material. The bayward face and the tops of the outer dikes were riprapped to ensure the integrity of the dikes during high water events. Over 306,000 cubic meters (400,000 cu. yds) of dredge material were pumped into this impounded area, which was divided into four cells of various sizes. As dictated by the permit, the bottom of each cell was contoured to create a mosaic of islands and channels.

Planting strategies were also outlined in the permit. The cells were mulched and seeded with reed canary grass (<u>Phalaris arundinacea</u>), rice cutgrass (<u>Leersia</u> <u>orvzoides</u>), and manna grass (<u>Glyceria canadensis</u>) in the spring. In some areas, natural vegetation had established from the seed bank, and therefore, these areas were not seeded.

The long-term management plan for the project was primarily for water level management to provide a suitable environment for plant establishment and to allow fish access to the wetland during critical stages in their lifecycles. The permit stated when and how water level was to be managed and identified who was responsible for overseeing and funding the management plan. No monitoring plan was outlined. However, the permit stipulated that research was to be conducted at the site. The research was to 1) document gross and net productivity in the system, 2) identify floral and faunal populations, and 3) determine the impact of carp (<u>Cyprinus carpio</u>) on the establishment of freshwater marshes. The research was to be conducted over a three year period.

The project has been considered a success by the ACOE and local users of the wetland. Wetland plants became established both naturally and as a result of seeding. The wetland provided such a favorable habitat for muskrat (<u>Ondatra zibethica</u>) that the species became a nuisance. Accordingly, an active muskrat trapping program was established. The wetland also provided habitat to bald eagles (<u>Haliaeetus</u> leucocephalus), which use the site for feeding.

This project was not without problems, however. High water levels in 1986-87 undermined the dikes. The ACOE issued emergency permits to allow the dikes to be strengthened. This mid-course correction succeeded in saving the wetlands.

Ironically, the original wetland had not been destroyed at the time of this writing.

Contact: Don Wilson

Army Corps of Engineers Buffalo District Buffalo, NY 14207 (716) 876-5454

CARLYLE LAKE, ILLINOIS

We understand that Carlyle Lake in Illinois receives substantial pressure for recreation. To relieve this pressure, the St. Louis District of the ACOE has an active dredge-and-fill operation to maintain existing marinas and create new ones. Although they are exempt from a Section 404 permit, the District internally mitigates for wetlands lost due to their operations.

One such project was to create a 0.37 ha lacustrine and palustrine wetland to mitigate the loss of a 0.32 ha lacustrine and palustrine wetland due to marina development at another site on the lake. They modified the site by grading at least 25% of the banks and bottom with a 5:1 slope and the remainder with a 2:1 slope. The rationale for this was not provided. The banks were planted with smooth bromus (<u>Bromus</u> sp.), timothy grass (<u>Phleum pratens</u>), and ladino clover (<u>Trifolium repens</u>). The edge of the banks was planted with <u>Scirpus</u> sp. Vegetation establishment was failing in the summer of 1988 due to a drought.

At another site, tire breakwaters were constructed to accumulate sediment and thereby provide a suitable substrate for planting <u>Scirpus</u> sp. The success of these breakwaters has varied and was not well documented,

The ACOE has diked an incoming stream on Carlyle Lake to create a 4 ha <u>Scirpus</u> sp. nursery. The nursery will provide planting stocks for their numerous mitigation projects.

Contact: Pat McGinnis

Army Corps of Engineers St. Louis District St. Louis, Missouri (314) 263-5533 The Wisconsin Department of Natural Resources (WDNR) implemented a plan to restore the natural vegetation and game fish in the lake after they noticed a decline in water quality, aquatic vegetation, and fish populations. A secondary project goal was to provide a food source for canvasback ducks (Aythya valisneria).

To reduce competition with desired fish species and improve water clarity, carp (<u>Cyprinus carpio</u>) were removed using drawdown, chemical treatment, and electric barriers. Drawdown also encouraged the growth of aquatic vegetation.

To provide a low wave-energy environment in which plants could become established, WDNR constructed two types of barriers, tire and geoweb. A tire barrier two meters wide (2 m = 7 tires) and $61 \text{ m} \log was$ placed in approximately one meter of water. The tires were not flush with the bottom and were slightly exposed at the surface. A 30.5 m geoweb breakwater was also installed. Geoweb is a thick plastic honeycombed wall 6.1 m long, 1.2 m wide, and 20.3 cm thick. Each length is comprised of numerous 10.2 X 20.3 cm rectangular cells. The geoweb barrier was not successful in this application, because it was not heavy enough to remain stationary against two foot waves.

Wild celery (<u>Vallisneria americana</u>), wild rice (<u>Zizania aquatica</u>), and sago pondweed (<u>Potamogeton</u> <u>pectinatus</u>) were planted on the leeward side of the barriers using several planting techniques. Specifically, tubers placed in peat pot, clay balls, and polyethylene produce bags weighted with gravel were planted on several different sediment types. Single tubers with nails attached for weight were also planted. Tubers were planted in late April and early May in densities of 1000-5000 per 0.4 ha (1 acre). Wild rice was also seeded in shallow areas.

The produce bag and nail methods proved to be most successful, whereas the peat pots and clay balls were not. The best growth and survival occurred in areas with a firm bottom and with a sediment of sand and organic matter. Wild rice seeding was successful until water levels rose during the floating leaf stage, which destroyed all stands. Plantings of wild celery behind the tire breakwater were successful despite waves of up to two feet in the lake. The tire barrier was removed after three years, at which time the wild celery patch could dissipate wave energy itself.

The overall project was successful, as measured by an establishment of target vegetation, increase in water clarity, and surviving populations of walleye (<u>Stizostedion vitreum</u>), northern pike (<u>Esox lucius</u>), largemouth bass (<u>Micropterus salmoides</u>), black crappie (<u>Pomoxis nigromaculatus</u>), yellow perch (<u>Perca flavescens</u>), and bluegills (<u>Lepomis</u> <u>macrochirus</u>).

Contact: Dale Berge

Wisconsin Department of Natural Resources Montello, WI 53949 (608) 297-2888

COOPERATIVE WILDLIFE RESEARCH LABORATORY'S SLURRY POND PROJECTS, ILLINOIS AND INDIANA

The Cooperative Wildlife Research Laboratory (CWRL) has developed planting stock ecotypically adapted to slurry pond environments. CWRL developed this stock based upon their research on factors which influenced the successful natural establishment of wetland vegetation on 12 slurry pond wetlands totaling over 480 acres.

CWRL found that species which naturally colonized the slurry ponds were ecotypically adapted to the conditions found in these ponds. When transplanted to other slurry ponds, individuals of these species became established more successfully than did individuals from commercial stocks. For example, rhizomes of hardstem bulrush (<u>Scirpus acutus</u>) collected from slurry ponds had significantly greater survival and produced greater growth and spreading rates than rhizomes from commercial stocks. CWRL has developed populations of hardstem bulrush, threesquare bulrush (<u>Scirpus americanus</u>) and prairie cordgrass (<u>Spartina pectinata</u>) in a "nursery pond" to provide transplanting stock. CWRL found that perennial species which produce rhizomes or tubers are most successfully established in these ponds. They have had the greatest success when rhizomes were planted in the spring, although threesquare bulrush also did well when planted during summer. Rhizomes were successful when planted during depth of 5 to 13 cm and spaced at 0.3 to 1.5 m intervals, depending on species. Planting at 1.5 m intervals was sufficient for threesquare bulrush, which spread rapidly in one season. Hardstem bulrush was less prolific, and it required a planting density of 0.3 to 0.9 m to be successful.

Contact W.B. Klimstra, J.R. Nawrot, or D.B. Warburton Cooperative Wildlife Research Laboratory Southern Illinois University Carbondale, Illinois 62901

HOFFMAN'S MISSOURI RIVER RESERVOIR PROJECTS, SOUTH DAKOTA

A shoreline stabilization project was performed on two Missouri River reservoirs in South Dakota. The shorelines of these reservoirs were devoid of permanent vegetation as a result of 3.5 m water level fluctuations. The goal of the project was to establish shoreline vegetation and evaluate different planting techniques and fertilizer application. These planting techniques may be applicable to the Midwest.

.Thirteen sites along the shorelines of these reservoirs were plowed and disked in preparation for planting. They were planted with nine grass and two emergent hydrophyte species. Crested wheatgrass (Agropyron cristatum), tall wheatgrass (A elongatum), western wheatgrass (A. smithii), Garrison creeping foxtail (Alopecurus arundiaceus), turkey brome (Bromus biebersteinii), basin wildrye (Elvmus cinereus), switchgrass (Panicum virgatum), and reed canary grass (Phalaris arundinacea) were planted via seeding. Broad-leaved cattail (Typha latifolia), giant bulrush (Scirpus validus), common reed (Phragmites australis), reed canary grass, Garrison creeping foxtail, and western wheatgrass were transplanted. Both seeds and transplants were placed in rows 0.1 m apart which ran perpendicular to the water line. A fertilizer (N-P-K, 50-50-33) was applied to half the area of each plot. Furthermore, each site was surrounded by a barbed-wire fence to prevent cattle grazing, a problem encountered during previous planting attempts.

Garrison creeping foxtail (from transplants), reed canary grass (from both seeds and transplants), common reed, giant bulrush, and broad-leaved cattail were successfully established, as measured by a minimum of 10% survival. In some areas, garrison creeping foxtail and reed canary grass spread into 1 hectare stands. All the sites flourished from one to three years. After the third year, water inundated the sites long enough to destroy the vegetation. The results of fertilization were only preliminary, and no conclusions could be drawn. No attempt was made to quantify the shoreline stabilization provided from these temporary fringe wetlands.

Source: Hoffman 1977.

IOWA DEPARTMENT OF CONSERVATION SUBIMPOUNDMENTS, IOWA

The Iowa Department of Conservation has built numerous subimpoundments around four large reservoirs to provide duck habitat. These subimpoundments are generally located at or above the confluence of the reservoirs and the feeding stream. The area within the dikes was shaped to provide a diverse topography. A habitat combination of 50% palustrine emergent (PEM) and 50% open water (POW), creating a "hemi-marsh" condition, was generally sought as the practical ideal condition for maximizing waterfowl use. Furthermore, maximization of shoreline length was desired to provide the greatest density of breeding territories. Water levels are manipulated to provide water depths appropriate for various species of waterfowl (e.g., giant Canada goose, <u>Branta canadensis</u> maxima) and to allow planting of food stock for waterfowl [e.g., smartweed (<u>Polygonum</u>), sedges (<u>Carex</u>), and millet (<u>Echinochloa</u>)]. Pumping water into these areas was sometimes necessary when natural runoff was insufficient.

Source: Moore and Pfeiffer 1985.

MISSISSIPPI RIVER NAVIGATIONAL POOL 8, WISCONSIN

The U.S. Fish and Wildlife Service created a wetland in Navigational Pool 8 on the Mississippi River near La Crosse, Wisconsin. The goal of the project was to provide a food source for staging canvasbacks. Using techniques described for Lake Puckaway, 17 0.4-ha plots were each planted during the spring with 8,000 tubers of wild celery. These tubers were harvested from nearby Lake Onalaska using a hydraulic dredge. Water depths in the planted plots ranged from one to two meters. The project was

successful in establishing wild celery. Seventy to 75% of the tubers sprouted and produced new plants during the summer.

Contact: Leslie N. Peterson U.S. Fish and Wildlife Service Upper Mississippi River National Wildlife and Fish Refuge La Crosse, Wisconsin 54602 (608) 783-6451

TENNESSEE VALLEY AUTHORITY PROJECTS, TENNESSEE

The Tennessee Valley Authority has improved waterfowl habitat in its reservoirs by creating wetlands containing waterfowl food sources. The species planted were Japanese millet (<u>Echinochloa</u> crusgalli), common buckwheat (Fagopyrum esculentum), and Italian ryegrass (Lolium multiflorum). Seeds of these plants were broadcast onto exposed mud banks and on slopes with 20° to 45° angles using a floating aquaseeder. A commercial fertilizer (N-P-K, 6-12-12) and wood mulch were applied on sloping areas. Three to four hectares per hour were seeded using the aquaseeder at a cost of \$18.13/acre. Seeding was most successful when it occurred immediately after soil exposure. Wood mulch did not affect the success of plant establishment. As an alternative to the aquaseeder, helicopters were also used to broadcast seeds. They covered 61-81 hectares per hour, cost only \$5.59/acre, and had the same success as was observed with the aquasceder.

Contact Tennessee Valley Authority Division of Forestry, Fisheries, and Wildlife Development Norris, Tennessee 37828

COX HOLLOW AND HALVERSON LAKES, WISCONSIN

The Wisconsin Department of Natural Resources (WDNR) formed a network of open water passageways within two fringe wetlands in Wisconsin to improve fish habitat.

In Cox Hollow Lake, the WDNR placed fiberglass screens n the lake bed in May and left them there for one to three years to inhibit vegetation growth. After one year, some screens began accumulating sediment and supporting vegetation, and some maintenance became necessary. This method was temporarily successful, however, for few plants grew back for one to three months after the screens were removed.

On Halverson Lake, the WDNR harvested 50-70% of the aquatic vegetation to a depth of 1.5 m in June and July. Vegetation grew rapidly after the June harvests and nearly reached preharvest densities. Vegetation recovery was slower, however, after the July harvest. Macrophyte species composition changed in the harvested areas from the original dominants of Berchtold's pondweed (<u>Potamogeton berchtoldi</u>) and sago pondweed (<u>Potamogeton pectinatus</u>) to curly-leaf pondweed (<u>P. crispus</u>), coontail (<u>Ceratophyllum demersum</u>), bushy pondweed (<u>Najas flexilis</u>), and water stargrass (<u>Heteranthera dubia</u>). After harvesting, bluegills continued to feed on aquatic insects in the macrophyte beds, but they also consumed macroinvertebrates made available by the disruption caused by the harvester. Largemouth bass used the harvested channels to cruise for prey. Some individuals were over 400 mm. Both screening and harvesting created a more diverse littoral zone which was beneficial to the fish populations.

Contact: Sandy Engel

Bureau of Research Nevin Hatchery Wisconsin Department of Natural Resources Madison, Wisconsin 53707

CREATION AND RESTORATION OF RIPARIAN WETLANDS IN THE AGRICULTURAL MIDWEST

Daniel E. Willard, Vicki M. Finn, Daniel A. Levine, and John E. Klarquist School of Public and Environmental Affairs Indiana University

ABSTRACT. Effective restoration of riparian wetlands in the agricultural midwest demands an early determination of project goals. Established goals will narrow the choices of potential project sites, which can then be evaluated based on hydrology, substrate, seedbank viability, and water quality. Creation and restoration plans should include a realistic timetable that accounts for construction and hydrology constraints, including specifications for revegetation species. Finally, plans should estimate long term vegetation management requirements and establish monitoring schedules to assess project success.

INTRODUCTION

For the purposes of this chapter, the "agricultural midwest" region of the U.S. consists of the upper midwestern states generally associated with major rivers (such as the Mississippi, Missouri, and Wabash rivers). Following this arbitrary (and somewhat shady) distinction, we include Illinois, Indiana, Wisconsin, Missouri, eastern Iowa, southern Michigan, western Kentucky, and western Ohio within this region.

Following Bailey's Ecoregions (Bailey 1978), this region covers portions of both the warm continental division, including portions of the Laurentian mixed and eastern deciduous forest provinces, and the prairie division, including portions of the prairie parkland and tallgrass prairie provinces.

This chapter focuses on riparian ecosystems. The term "riparian zone" is not restricted to riverine systems, and is often applied to meadows, pond margins, etc. We include those communities conceivably affected by periodic flooding (e.g., bottomland hardwood communities) in our discussion of riparian wetlands. Following Cowardin's classification system (Cowardin et al. 1979), we include palustrine emergent, scrub-shrub, and forested systems, in addition to riverine systems. We also discuss some of these systems, as well as lacustrine wetlands, in our paper on fringe wetlands (Levine and Willard, this volume).

Over 70% of the riparian systems in the U.S. have been altered, with natural riparian plant communities reduced 70% overall (95% in some areas). Brinson, et al. (1981) estimate that 10-15 million acres of riparian ecosystems remain in the U.S. (approximately 1.5% of U.S. land area). According to Hey et al. (1982) the rivers in the upper midwest were originally shallow, slow-moving, and meandering. The more extensive floodplain areas were often moist meadows. The more southern floodplains often supported bottomland hardwood communities, many of which have been destroyed or are currently threatened. Virtually all of these systems have been altered to some extent by activities such as channelization or draining.

EXTENT OF CREATION/RESTORATION

TYPICAL PROJECTS AND GOALS

Common goals for creation or restoration projects include stormwater retention, water quality improvement, sediment capture, wastewater treatment, creation of fish and wildlife habitats, and recreational use. Many projects are undertaken simply to perform mitigation required under state and/or federal permits. Although these permits may require specific mitigation activities (eg., habitat replacement), often the mitigator's goal is to complete the project, doing only what is required as quickly and cheaply as possible.

Appendix II contains descriptions of wetland restoration and creation projects that have taken place, or are in progress, in this region. Each description includes information on project types, goals and methods.

SUCCESS IN ACHIEVING GOALS

Goals of wetland creation and restoration

projects have rarely been clearly defined, which makes judgement of success in meeting goals difficult. Often projects are considered successful when vegetation is established. However, adequate follow up measurements to gauge longterm success are rare. Some projects, such as the Des Plaines Wetland Demonstration Project, have well-defined goals, but it is too early to judge whether these goals have been achieved (Hey and Philippi 1985).

One ironic example shows the difficulties in determining success or failure in the Midwest. One source (who did not wish to be named) cited an instance in which the highway department of his/her state routed a project through a 200 year old forest to avoid a cattail marsh and, thus, avoid Section 404 mitigation requirements. We have seen several similar situations in which applicants have proposed destroying old upland sites to create emergent marshes. Unfortunately, old upland sites are also valuable habitat and are quite rare over much of the Midwest.

DESIGN CONSIDERATIONS

Wetlands are dynamic systems. It is impossible to isolate specific design criteria as guides to successful projects, since wetland attributes interrelate. Choices of appropriate plant species will depend on hydrology, while choices of water control structures will depend on variables such as desired species and habitat values. Wetland creation and restoration projects require a holistic approach to design considerations to approximate these dynamics. As Chapman and others put it, "knowledge of particular combinations of substrate, microclimate, nutrient and water level regimes, and the dynamism of wetland or riparian plant communities in both time and space is requisite" (Chapman et al. 1982, p. 40).

The Des Plaines River Wetland Demonstration Project can serve as a model for project planning (Hey 1987, Hey and Philippi 1985, Hey et al. 1982). A complete conceptual plan was developed before basic decisions such as construction criteria and species selection were made. This plan is an excellent guide to the kinds of questions and considerations which should be addressed in any project. It is unlikely that our discussion will improve upon it.

DETERMINING PROJECT GOALS

Clearly defined goals are essential to a successful project. All design considerations will depend upon these goals. It is not sufficient to simply set goals such as creation of "x acres of wetland".

Several basic questions should be asked, including:

- 1. Is the wetland being created to replace habitat? What type? Is a similar habitat feasible? What species (plant and animal) are desired?
- 2. Is the wetland expected to perform specific functions, such as flood control, wastewater treatment, and sediment trapping? What features are required to perform these functions (area, flow rate, etc.)?

All too often sites are selected before goals are established. This severely limits potential project goals, requiring even more careful site evaluation, goal definition, and design tailoring.

PRE-CONSTRUCTION CONSIDERATIONS

Selection of a suitable project site may be the most difficult stage of the planning process. A potential site should be carefully evaluated with particular goals in mind. For example, if wildlife habitat is being created, the proposed site should be in, or adjacent to, an assured corridor.

To create or restore riparian wetlands, adequate room for flood flows is needed. Size requirements can be predicted to some extent by estimating inflow following heavy rains, extent and duration of flooding, and vegetation flood tolerances (Kobriger et al. 1983). Although much of this information will not be available until project planning is completed, educated guesses goals will provide a fair idea of appropriate size.

Past and present land uses also are important considerations. The best sites have historically supported wetlands. However, the hydrology of the area may have been drastically altered since wetlands existed at the sites, hampering attempts to replace them. Planners should also consider the likelihood of future land use changes (eg., development) which might block or contaminate ground and/or surface water supplies (Bell 1981). Verry (1983) provides a "cookbook" approach to selection of suitable impoundment sites.

Potential sites should be carefully evaluated in terms of substrate, seedbank viability, and water quality. Perhaps most importantly, planners should study a potential site's hydrology and historical hydroregime. Is the hydroregime appropriate given project goals? Substrate can be altered and seeded, and water quality can often be improved, but a project cannot significantly change the hydroperiod. The Wetland Evaluation Technique (WET) (Adamus 1988a, Adamus et al. 1987) may be useful in determining whether it is possible to create a wetland with specific functions on a particular site.

Richardson and Nichols (1985) raise several questions that must be answered if project goals include wastewater treatment. Estimates of the hydraulic load and nutrient load, including expected variability, are essential to gauge area, plantings, and other requirements. Reed and Kubiak (1985) present a schematic ecological evaluation procedure useful in the planning stages of wetland wastewater treatment. Their procedure helps determine appropriate impact evaluations for different types of projects.

Practical considerations are also important in site selection. For example, proximity to the fill source may be important. Often mitigators prefer using a portion of the site of the project requiring mitigation for wetland creation since they do not have to acquire additional land. Also, they might be able to work on both projects concurrently, minimizing equipment costs.

Detailed plans cannot be developed without knowledge of pre-construction conditions and consideration of these conditions given project goals. A complete survey of soil, hydrology, water quality, vegetation, and wildlife parameters will be essential data for project planning and future monitoring efforts (see discussion of monitoring methods below). It may be necessary to redefine goals in light of these findings.

CRITICAL ASPECTS OF THE PLAN

Timing

A good timetable for a project should minimize exposure of open ground. Exposure of open ground, especially during rainy seasons, can lead to heavy soil erosion. Also, if revegetation efforts will rely on seedbanks, these must be protected from winter exposure to avoid a frozen seedbank.

The timetable also should allow for planting in the proper season. Different species must be planted at different times of year depending on individual life-histories. A great deal of time and money will be wasted if these requirements are not met.

Include contingency plans. There will be delays and unforeseen problems preventing adherence to the original schedule. Plan for them by developing alternative timetables, including provisions for ground protection, and by budgeting for the added expenses these alternatives might incur.

Construction

Well planned construction will improve the chances of project success. Plans including areas for equipment parking and turning will go a long way towards reducing soil compaction and unnecessary disturbance. If the topsoil will be saved for its seedbed, it must be minimally disturbed and carefully stored. An isolated location should be identified for this purpose.

Controlling erosion during construction is very important. Exposed ground (including topsoil pile, if any) should be covered if possible. Shuldiner et al. (1979) report mixed success with jute mesh and excelsior mat covers. Plastic sheeting and filter cloths are cheap, effective methods of temporary erosion control.

Excavation methods are important

considerations. Linde (1983) discusses several methods of earthmoving including blasting, level ditching and the use of draglines. Weller (1981) advocates blasting or bulldozing over dragging and ditching.

Variable depths are best accomplished by excavating deepest areas first. The depth of excavation is critical since it determines future water depths. Shuldiner et al. (1979) recommend providing water depths of 15-60 cm during the growing season for emergent marshes. For submerged vegetation they recommend deep zones of 0.5-2 m. Scattered pits over 3 m deep will increase aquatic diversity.

A varied bed form adds diversity. Herricks et al. (1982) suggest excavating holes one to three feet deep and using the fill to create riffles. This will provide depth diversity at low flow rates.

Stream channels can be improved by creating meanders. New meanders should follow historical paths if possible. The outside curve of the meander should be the deepest point, with the bed sloping towards the inside curve. Herricks et al. (1982) suggest using riprap to stabilize the banks. Stoplog structures are also commonly constructed.

Extensive floodplains are characteristic of midwestern riparian systems. Bell (1981) recommends creating a gradual slope (under 1%) for riparian shorelines. This will provide gradual vegetation zonation based on water levels, consequently increasing diversity. Kobriger et al. (1983) recommend construction of flat impoundments with slopes less than 1% to slow outflow. Weller (1981) also recommends gradually sloping sidewalls and irregularly shaped basins for wildlife habitat enhancement.

Streambank stabilization is essential to minimize soil erosion. Gray (1977) identified 35° as the maximum slope angle for vegetation establishment, although this varies to some extent with soil type. In addition to establishing stabilizing vegetation, it may be necessary to place stone riprap at the toes of slopes. This is particularly important on undercut banks. Revetments can also be used to stabilize banks (Allen 1978). Although possibly limiting vegetation establishment, rock revetments can promote increased invertebrate populations. (Canter 1985).

Wildlife habitat creation/restoration requires additional considerations. In general, patches of open water and vegetation used to maximize edge effects are needed for adequate habitat diversity. Brinson et al. (1981) suggest creating diverse habitat using live and dead vegetation, areas of standing water, and floating structures. Weller (1981) recommends a 50:50 ratio of cover to open water. Areas of deep open water are necessary for some waterfowl (eg., diving ducks). Other waterfowl species (eg., geese) prefer open water interspersed with islands. Herricks et al. (1982) suggest diverse patches of wetland, herbaceous, and woody vegetation for nongame wildlife species.

Hydrology

Wetland communities are determined by hydrology. Wetland vegetation is adapted to, and often depends upon, water level changes. Managers should strive to maintain hydroregime variability as far as practicable. This practice can have added benefits. For example, a shallow, fluctuating water level that occasionally falls below soil surface is recommended for management of highway pollutant runoff (Kobriger et al. 1983).

Stable water levels can lead to increased nesting success (Weller 1981). This suggests managing water levels during the nesting season, but allowing water level fluctuations during the rest of the year.

Preferably, the project will rely on the natural site hydrology. Of course, this means that managers will have to accept the inevitable fluctuations in water level and flow rates. But, as we discuss elsewhere, these changes will, over time, support a variable dynamic wetland (Willard and Hiller, Volume II).

A second option is to install permanent, low maintenance water control structures. Simple dam structures, such as drop-inlet and whistle stop dams, can be effective impoundments. Several states have established design specifications for dikes, floodgates, and impoundments, so planners should check with state agencies before serious designing begins. (Shuldiner et al. 1979).

Dams are usually placed at the narrowest portion of flow. Typical design parameters include heights 2-3 feet above the expected crest elevation and widths of 10 feet (unless dam will be used as a roadway). Side slopes are determined by the type of material used in construction, with sand dams requiring flatter slopes than clay dams (Anderson 1983).

It is possible to significantly alter the hydrology of a site by installing pumping equipment and drains, creating impoundments, and redirecting water flow. The Des Plaines project is a good example of this type of approach (Hey and Philippi 1985). Project planners hope that by judicious grading and equipment installation they will be able to recreate some of the original floodplain characteristics and provide varied wetlands for research purposes. However, major alteration of site hydrology through pumps and other approaches requiring continuous mechanical manipulations is very expensive, and often requires a great deal of maintenance. What happens ten years down the line when the money runs out and equipment begins to break down?

Substrate

There are two major substrate considerations important for wetland creation/restoration: will the substrate, in conjunction with the hydroregime, support the desired wetland functions? (consider factors such as soil permeability, water retention); will the substrate support desired vegetation? (consider factors such as nutrients, compaction).

Substrate can be altered through removal or importation of soil materials. Kobriger et al. (1983) suggest adding a layer of clay or other fine material to porous substrates to slow percolation. Using imported topsoil for seedbank revegetation is common and has the advantage of providing suitable substrate for plant establishment.

Liming may be necessary to raise the pH of very acid soils. Kobriger et al. (1983) recommend using fertilizers only on very infertile substrates. In these cases they recommend application of low levels of slow release formulas at the root zone.

Weller (1981) recommends muddy marsh bottoms which have cracked from wetting and drying. These cracked conditions also could be created. Scarification is a useful technique for improving moisture retention and reducing compaction. This is typically done using tractorpulled disc-harrows or deep chisels. However, site conditions may not be suitable for this type of equipment, suggesting hand hoeing methods (Herricks et al. 1982).

Revegetation

Selection of appropriate species is essential to successful revegetation efforts. Choice of species will depend upon project goals and upon site characteristics such as hydrology, climate, substrate, and grade.

Several factors should be considered when selecting species (Table 1). A short time frame for revegetation may require planting of annuals and biennials for rapid establishment with plantings of perennials for later succession. The availability of ecotypically adapted planting materials (seeds, shoots) is another important consideration. Also it is crucial that species tolerances be matched with soil moisture conditions. The planners at the Des Plaines project are basing their choices of vegetation on autecological ratings (adapted from Swink and Wilhelm 1979) of the likeliness of invasion and colonization. Another factor being considered is the extent of annual biomass production, since fall burning is planned as a management strategy (Hey et al. 1982).

Different project goals will require different types of vegetation. Herricks et al. (1982) recommend plantings of reed canary grass (Phalaris sp.) and red top (Agrostis stolonifera) for erosion control, although many other grasses are commonly used. Creation of wildlife habitat suggests choices of woody vegetation since woody plant communities increase habitat values (Brinson et al. 1981). Wastewater treatment projects typically use hardy species such as cattails (Typha sp.), bulrushes (Scirpus sp.), and reed grass (Phragmites communis), depending on the specific plant layout. Bell (1981), Kadlec and Wentz (1974), Hey et al. (1982), and many other sources can provide guidance on appropriate species selection for different types of revegetation.

To some extent plant species selection may be superceded by a desire to use the seedbank. At the same time a preference for natural revegetation may give way to a need to establish vegetation quickly (e.g., by transplanting). Natural revegetation is probably the most common method used in the midwest. In many cases projects have relied upon colonization from adjacent wetlands. Nearby natural communities can be used as indicators of likely colonizers. Natural emergent dominants such as cattails, reed grass, bulrushes, burreeds (<u>Sparganium</u> sp.), perennial sedges (<u>Carex</u> sp.), rushes (<u>Juncus</u> sp.) and spike rushes (Eleocharis sp.) can be expected. Woody vegetation would likely include red osier dogwood (Cornus stolonifera), hackberry (Celtis occidentalis), buttonbush (Cephalanthus occidentalis), willows (Salix sp.) and alders (Alnus sp.), cottonwood (Populus deltoides), silver maple (Acer saccharinum), and oaks (Quercus sp.) (Lindsey et al. 1961, Brinson et al. 1981, Kobriger et al. 1983).

Often the seedbank is incidental to the project and may lead to problems of weed invasion. Van der Valk (1981) discusses methods of evaluating seedbanks for seed viability and species composition. Seedbanks are potential sources of diverse native (and introduced) species. However, since seed distribution may not be even and germination rates may be poor, revegetation may yield unpredictable patchy vegetation (Kobriger et al. 1983).

Seedbank relocation is another common technique. Often wetland topsoil is removed from a development site and transferred to the

	PLANT OCCURRENCES OR TOLERANC					
Vegetation Type	Height	Soil	pH (water)	Salinity	Water Depth	Air Temperature
	0.7-2.7 spreading mats & thick stands	mud & silt w/ 25 cm detrital & humic layers; organic content up to 32%	wide range 4.7-10.0	0-15 ppt (up to 25 ppt some spp.)	0.2-1 m	9-31 °C seed germ at 18-24 °C
Reeds Phragmites spp.	3-4 m open stands	clay, sand or silt under swampy conditions 6-54%	wide range 2.0-8.5	0-10 ppt optimum; up to 40 ppt some spp.	60-8 cm optimum; ranges from -0.3 to 4 m	11-32 °C seed germ at 10-30 °C
Rushes Juncus spp. over 200 spp.)	0.02-1.5 m dense clumps	organic soils		0-14 ppt; up to 35 ppt some spp.	at or just below soil surface	16-26 ⁰ C
Sedges <u>Carex</u> spp.	0.1-1 m in clumps	muck or clay with up to 10 cm detrital layer; up to 45% organic content	4.9-7.4	0-0.4 ppt	-0.05 to 0.95 m	15-21 ⁰ C (range of 14 32 ⁰ C
Sedges - nutsedges <u>Cyperus</u> spp.	8-50 cm	see <u>Carex</u>	7.1 optimum; range of 3-8	0-0.4 ppt	at or just above ground surface -0.05 to 0.3 m	32°C optimum (range of 16 45°C)
Sedges-bulrushes <u>Scirpus</u> spp.	0.3-3 m	see <u>Carex</u>	4-9	4-20 ppt optimum; 0- 32 ppt range	min 0-10 cm, max. depth varies w// spp.	17-28 ⁰ C
Canary grass <u>Phalaris</u> spp.	30 cm flower spikes 0.6-2 m	silt loam	6.1-7.5	generally freshwater	at or just below soil surface	15-25 °C (up to 30 °C some spp.) seed germ at 18-35 °C
Cordgrass <u>Spartina</u> spp.	short forms 0.3- 0.4 m; tall forms 1.2- 2 m	sandy substrate	4.7-7.8	9-34 ppt	15 to 0.7 m	12-29 ⁰ C seed germ 18-35 ⁰ C

 Table 1.
 Emergent vegetation types, characteristics, and environmental tolerances. Adapted from Kobriger et al. (1983).

mitigation site. This may provide a suitable seedbank, but only if topsoil is from a site with species ecotypically adapted to the new project site. Worthington and Helliwell (1987) reported successful transfer of three carefully maintained soil horizons. Revegetation was rapid, and reexaminations six years later found no overall decrease in diversity.

Weller (1981) has found that seedbank revegetation is suitable for sedges, arrowhead (<u>Sagitarria</u> sp.), hardstem and softstem bulrushes (<u>Scirpus acutus</u> and <u>S. validus</u>), cattails, willows, and cottonwood (<u>Populus</u> <u>deltoides</u>), but not for sago pondweed (<u>Potamogeton pectinatus</u>).

Planting vegetation may provide more reliable results than reliance on natural revegetation. Methods of planting will depend upon the species, season, and timeframe of the project (i.e., can you wait several years for seedlings to become established).

Planting success will depend upon species choices and site conditions. Thompson (1984) reports successful plantings of prairie cord grass (<u>Spartina pectinara</u>), common three square (<u>Scirpus americanus</u>), nut sedge (<u>Cyperus sp.</u>), japanese millet (<u>Echinochloa cruzgali</u>), smartweed (<u>Polygonum sp.</u>), switchgrass (<u>Panicum virgatum</u>), reed canary grass (<u>Phalaris arundinacea</u>), rice cutgrass (<u>Leersia oryzoides</u>), hardstem bulrush, and chufa (<u>Cyperus</u> <u>esculentus</u>) in wet areas of an Indiana slurry pond. The area was first fertilized and limed to raise the pH.

Seeding is an alternative to natural revegetation. Seeds must be collected when ripe, and may require stratification, scarification, and/or specific germination conditions (e.g., temperature, photoperiod). These requirements can be identified through the life histories of different species. Many of these conditions can be met by distributing locally collected (ecotypically adapted) seeds at the time of year when they are naturally dispersed (Kobriger et al. 1983). Seeding rates will vary depending on the purity of the seed stock, the expected germination rate, and on factors such as erodibility of the land (Herricks et al. 1982).

There are several methods of seeding which can be used for revegetation. Drill seeding is a good method for fine, fluffy seeds, but requires firm soil conditions to attain correct depths. Commercial drill seeders such as grassland or Truax seeders can be used. Herricks et al. recommend planting depths four times the seed diameter. A hydroseeding truck can be used to spread an aqueous seed suspension on steep slopes. Fertilizer can be incorporated into the suspension if necessary. Broadcast seeding is the most common and versatile seeding method since seeds can be distributed by hand, or using broadcast seeding equipment, from the ground, a boat, or an aircraft. However, seeding rates are usually higher (up to two times) than for drill seeding.

Aerial seeding can be effective for large areas. Commercial cropdusters often have equipment for aerial seeding. It is also possible to broadcast seeds by hand from light aircrafts (Linde 1983).

Wetseeding has been successful for seeding Japanese millet under flooded conditions. Seeds are soaked until they sink and are then broadcast from a boat. This is only suitable for seeds which absorb water and sink, and which can tolerate standing water (Linde 1983).

Most woody vegetation does not succeed when broadcast seeded. However, Herricks et al. (1982) suggest that this method may be suitable for fall plantings of native species of <u>Cornus</u> and <u>Myrica</u>.

Transplanting of native vegetation is becoming increasingly common in the midwest. Woody vegetation is commonly transplanted from nursery stocks or cuttings, while herbaceous vegetation is often transplanted using rhizomes or plugs. Prairie plant nurseries are also starting to include native wetland plants in their regular stocks (Bell 1981).

Roots and tubers can be collected from nearby wetlands and planted at the appropriate time of year (eg., when dormancy is broken). These materials require protection from damage due to digging, transporting, and planting (Kobriger et al. 1983). Herricks et al. (1982) recommend spring planting to avoid damage from frost heaving and cold temperatures. It is important to make holes big enough for roots to spread and to place plants at the same depth relative to the soil surface as they were previously growing (Herricks et al. 1982).

Kobriger et al. (1983) discuss collection and planting of plugs. This method is most successful with perennials and species adapted to standing water (eg., <u>Typha</u> sp.). Plugs can be collected from local wetlands, hand-grown, or taken from nursery stocks. These plugs can be stored for a few days before planting. Planting intervals of 0.5-1 m for herbaceous perennials have successfully filled areas within one to two growing seasons.

Seagrasses have been successfully planted as sod, with the sod anchored to the substrate surface by spikes. This might be feasible for other grasses, if the sod can be removed so that the sediment is intact without damaging root

systems (Kobriger et al. 1983).

Woody vegetation can also be planted with cuttings. Herricks et al. (1982) recommend taking cuttings 12-18 inches long from stems under one inch in diameter, making a clean cut above a vigorous bud. Cuttings should be stored in moist sand. These should be planted in the spring so that short segments below the buds are exposed.

Herricks et al. (1982) recommend planting species such as <u>Populus</u> and <u>Salix</u> in clumps of 6-15 individuals two feet apart at a rate of 10-20 clumps/acre. They also suggest planting single species dense patches of alders, red-osier dogwood, and arrowwood (<u>Viburnum dentatum</u>) near aquatic borders. Allen (1978) suggests planting willows between the expected mean and mean high water levels, and planting alders, poplars (<u>Populus</u> sp.), ashes (<u>Fraxinus</u> sp.), maples (<u>Acer</u> sp.), and elms (<u>Ulmus</u> sp.) at and above the mean high water level. Sigafoos (1964) reminds us that woody seedlings will not survive unless there are extended periods of low flow.

Reintroduction of Fauna

Methods of re-introduction will depend somewhat on which species are desired. Passive reintroduction is by far the most common method, relying on immigration from nearby populations. However, passive methods will work only if there are adequate corridors to allow movement between existing populations and the project site. Construction of nesting structures may help attract desired waterfowl.

More active efforts may be necessary in a variety of situations. If desired species are isolated from the site by manmade or natural barriers (ie., no corridors), or are not very mobile, active stocking will be necessary. In cases of rare and endangered species, planners may not want to rely on passive methods, and instead may endeavor to establish populations through importation, and possibly through supplemental feeding and predator control.

Buffers

As we discuss elsewhere (Willard and

Hiller, this volume) buffers are an essential component of wetland systems. In addition to providing protection from outside disturbances, they also act as corridors between sites. There is no formula for appropriate buffer size. The Wild and Scenic Rivers Act (PL 90-542) recommends buffers 400 meters wide. This may not be sufficient since the areas within 200 meters of open water are most frequently used by terrestrial wildlife (Brinson et al. 1981).

Long-term Management

A long-term management strategy is an essential component of the project plan. Strategies will depend upon the goals of the project.

Vegetation management is the most common form of longterm management. Traditional methods include draining of impoundments and mowing. Controlled burning is a common cheap, effective method for control of woody vegetation (fall burns) and removal of dead biomass (winter burns). Care must be taken to minimize wildlife disturbance. In particular, avoid spring burning, which disrupts nesting (Linde 1983).

Warners (1987) studied controlled burns as a means of controlling shrub invasion in sedge meadows. He found no significant reduction in shrub cover, but did find a shift in species composition from bog birch (<u>Betula sandbergii</u>) and poison sumac (<u>Rhus vernix</u>) to red-osier dogwood (<u>Cornus stolonifera</u>). He also found that shrub-invaded areas were wetter than uninvaded areas.

Managers often wish to dredge wetlands. As Novitzki (1978) discusses, wetlands will accumulate sediment. The extent of accumulation will vary with water velocities. Dredging can significantly disturb wetland communities (Darnell 1977). Before dredging, managers should evaluate, and possibly modify, their methods of water control. Alternatively, they can accept the accumulation as a natural part of wetland dynamics.

MONITORING

Monitoring should begin prior to construction. A thorough pre-construction site evaluation will not only provide baseline data for future monitoring efforts, but will also provide valuable information for project planning. Managers must develop consistent methods. Platts et al. (1987) discuss a broad range of established evaluation methods which could be used for this purpose. A variety of assessment methodologies could also be used. Frequent evaluations (e.g., monthly) will be necessary immediately following project completion and continuing for the first few years. Regular follow up evaluations (e.g., annually) for subsequent years (a few decades) would be necessary to assess persistence.

Hydrologic characteristics such as streamflow, water levels, dispersion, and stage/discharge balances should be monitored (Kobriger et al. 1983). Platts et al. (1987) and Novitzki (1987) discuss methods suitable for these purposes.

Water quality parameters such as nutrient budgets, suspended solids, and pollutant levels (e.g., metals) should also be monitored above, within, and below site. This can be accomplished using standard sampling and analytic techniques. In addition, sediments should be monitored for excessive sediment and pollutant deposition.

Monitoring programs also should include vegetation characteristics such as planting success, patterns of competition and invasion, and habitat values. Establishing permanent plots will enable repeated evaluations of species composition, diversity, and dominance. The Habitat Evaluation Procedure (HEP) can be used as a way of getting at habitat values (Adamus 1988b).

Wildlife population dynamics and breeding success can be monitored through population sampling (e.g., mark-recapture, seining), and through regular bird counts. Invertebrate and plankton populations should also be monitored.

Assessments of project success will depend on these monitoring efforts, in conjunction with project goals. Traditionally success has been defined in narrow terms, such as vegetation establishment. Allen (1978) states that success of streambank stabilization is usually judged qualitatively, such as by evaluating before and after photographs. Adamus (1988b) discusses more sophisticated methods of evaluating project success. The WET procedure can be used for before/after assessment of a wide range of wetland functions.

CONCLUSIONS/RECOMMENDATIONS

There are no systematic records of the changes and developments that have occurred in and around several hundred large midwestern reservoirs with extensive wetland systems. A few states, such as Michigan and Wisconsin, have well-established wetland programs which can "track" wetland status; while others, such as Kentucky, have only rudimentary programs. Establishing centralized programs capable of monitoring changes in created and restored wetlands, in conjunction with use of historical records, would go a long way towards developing an understanding of the patterns of wetland change in the midwest.

LITERATURE CITED

- Adamus, P.R. 1988a. The FHWA/Adamus (WET) method for wetland functional assessment. In D.D. Hook, W.H. McKee Jr., H.K. Smith, J. Gregory, V.G. Burrell Jr., M.R. DeVoe, R.E. Sojka, S. Gilbert, R. Banks, L.H. Stolzy, C. Brooks, T.D. Matthews, and T.H. Shear (Eds.), The Ecology and Management of Wetlands, Volume 2: Management, Use and Value of Wetlands. Timber Press, Portland.
- Adamus, P.R. 1988b. Criteria for created or restored wetlands. In D.D. Hook, W.H. McKee Jr., H.K. Smith, J. Gregory, V.G. Burrell Jr., M.R. DeVoe, R.E. Sojka, S. Gilbert, R. Banks, L.H. Stolzy, C. Brooks, T.D. Matthews, and T.H. Shear (Eds.), The Ecology and Management of Wetlands Volume 2: Management, Use and Value of Wetlands. Timber Press, Portland.
- Adamus, P.R., E.J. Clairain Jr., R.D. Smith, and R.E. Young. 1987. Wetland Evaluation Technique

(WET). U.S. Army Corps of Engineers Technical Report Y-87, Vicksburg, Mississippi.

- Allen, H.S. 1978. Role of wetland plants in erosion control of riparian shorelines. In P.E. Greeson, J.R. Clark, and J.E. Clark (Eds.), Wetland Functions and Values: The State of Our Understanding. Proceedings of the National Symposium on Wetland Functions and Values, Nov 7-10, Lake Buena Vista, Florida.
- Anderson, G.R. 1983. Design and location of water impoundment structures. In Water Impoundments for Wildlife: A Habitat Workshop. U.S.Dept. of Agric. Forest Service General Technical Report NC-100.
- Bailey, R.G. 1978. Ecoregions of the United States. U.S. Forest Service, Intermountain Region, Ogden, Utah.

Bell, H.E. 1981. Illinois Wetlands: Their Value and

Management. State of Illinois Institute of Natural Resources Document Number 81/33.

- Brinson, M.M., B.L. Swift, R.C. Plantico, and J.S. Barclay. 1981. Riparian Ecosystems: Their Ecology and Status. U.S. Fish and Wildlife Service FWS/OBS-81/17.
- Canter, L.W. 1985. Environmental Impacts of Water Resources Projects. Lewis Publishers, Chelsea, Michigan.
- Chapman, R.J., T.M. Hinckley, L.C. Lee, and R.O. Teskey. 1982. Impact of Water Level Changes on Woody Riparian and Wetland Communities, Volume X. U.S. Fish and Wildlife Service FWS/OBS-82/23.
- Cowardin, L.M., V. Carter, F.C. Golet, and E.T. LaRoe. 1979. Classifications of Wetlands and Deepwater Habitats of the United States. U.S. Fish and Wildlife Service FWS/OBS-79/31.
- Darnell, R.M. 1977. Overview of major development impacts on wetlands. Proceedings of the National Wetland Protection Symposium, June 6-8, Reston, Virginia.
- Gray, H.D. 1977. The influence of vegetation on slope processes in the Great Lakes region. In Proceedings of the Workshop on the Role of Vegetation in Stabilization of the Great Lakes Shoreline. Great Lakes Basin Commission, Ann Arbor, Mich. Cited in Allen 1978.
- Herricks, E.E., A.J. Krzysik, R.E. Szafoni, and D.J. Tazik. 1982. Best current practices for fish and wildlife on surface-mined lands in the eastern interior coal region. U.S. Fish and Wildlife Service FWS/OBS-80/68.
- Hey, D.L. 1987. The Des Plaines River Wetlands Demonstration Project: creating wetlands hydrology. <u>National Wetlands Newsletter</u> 9(2):12-14.
- Hey, D.L. and N. Philippi (Eds.). 1985. The Des Plaines River Wetland Demonstration Project, Vol III. Wetlands Research Inc.
- Hey, D.L., J.M. Stockdale, D. Kropp, and G. Wilhelm. 1982. Creation of Wetland Habitats in Northeastern Illinois. Illinois Department of Energy and Natural Resources Document Number 82/09.
- Kadlec, J.A. and W.A. Wentz. 1974. State of the Art Survey and Evaluation of Marsh Plant Establishment Techniques: Induced and Natural. Vol I: Report of Research. U.S. Army Corps of Engineers, Waterways Experiment Station. Contract Report D-74-9.
- Kobriger, N.P., T.V. Dupuis, W.A. Kreutzberger, F. Stearns, G. Guntenspergen, and J.R. Keough. 1983. Guidelines for the Management of Highway Runoff on Wetlands. National Cooperative Highway Research Program Report 264. National Research Council Transportation Research Board, Washington, D.C.
- Linde, A.F. 1983. Vegetation management in water impoundments: Alternatives and supplements to water-level control. In Water Impoundments for

Wildlife: A Habitat Workshop. U.S. Dept. of Agric. Forest Service General Technical Report NC-100.

- Lindsay, A.A., R.O. Petty, D.K. Sterlin, and W. Van Asdall. 1961. Vegetation and environment along the Wabash and Tippecanoe rivers. <u>Ecological</u> <u>Monographs</u> 31(2):105-156.
- Novitzki, R.P. 1987. Some observations on our understanding of hydrologic functions. <u>National</u> <u>Wetlands Newsletter</u> 9(2):3-6.
- Novitzki, R.P. 1978. Hydrologic characteristics of Wisconsin's wetlands and their influence on floods, stream flow and sediment. In P.E. Greeson, J.R. Clark, and J.E. Clark (Eds.), Wetland Functions and Values: The State of Our Understanding. Proceedings of the National Symposium on Wetland Functions and Values, Nov 7-10, Lake Buena Vista, Florida.
- Platts, W.S., C. Armour, G.D. Booth, B. Mason, J.L. Bufford, P. Cuplin, S. Jensen, G.W. Lienkaemper, G.W. Minshall, S.B. Monsen, R.L. Nelson, J.R. Sedell, and J.S. Tuhy. 1987. Methods for evaluating riparian habitats with applications to management. General Technical Report INT-221. U.S. Dept. of Agric. Forest Service, Intermountain Research Station, Ogden, Utah.
- Reed, D.M. and T.J. Kubiak. 1985. An ecological evaluation procedure for determining wetland suitability for wastewater treatment and discharge. In P.J. Godfrey, E.R. Kaynor, S. Pelczarski, and J. Benforado (Eds.), Ecological Considerations in Wetlands Treatment of Municipal Wastewaters. Van Nostrand Reinhold Co., New York.
- Richardson, C.J. and D.S. Nichols. 1985. Ecological analysis of wastewater management criteria in wetland ecosystems. In P.J. Godfrey, E.R. Kaynor, S. Pelczarski, and J. Benforado (Eds.), Ecological Considerations in Wetlands Treatment of Municipal Wastewaters. Van Nostrand Reinhold Co., New York.
- Schuldiner, P.W., D.F. Cope, and R.B. Newton. 1979. Ecological Effects of Highway Runoff on Wetlands. National Cooperative Highway Research Program Report 218B. National Research Council Transportation Research Board, Washington, D.C.
- Sigafoos, R.S. 1964. Botanical evidence of floods and floodplain deposition, vegetation and hydrologic phenomena. U.S. Geological Survey Professional Paper 485-A. Cited in Allen 1978.
- Swink, F. and G. Wilhelm. 1979. Plants of the Chicago Region. The Morton Arboretum, Lisle, Illinois.
- Thompson, C.S. 1984. Experimental practices in surface coal mining-creating wetland habitat. <u>National Wetlands Newsletter</u> 6(2):15-16.
- Van der Valk, A.G. 1981. Succession in wetlands: a Gleasonian approach. <u>Ecology</u> 62:688-96.
- Verry, E.S. 1983. Selection of water impoundment sites in the lake states. In Water Impoundments for Wildlife: A Habitat Workshop. U.S. Dept. of Agric. Forest Service General Technical Report NC-100.

- Warners, D.P. 1987. Effects of burning on sedge meadow studied. <u>Restoration and Management</u> <u>Notes</u> 5(2):90-91.
- Weller, M.W. 1981. Freshwater Wetlands: Ecology and Wildlife Management. University of Minnesota Press, Minneapolis.
- Worthington, T.R. and D.P. Helliwell. 1987. Transference of semi-natural grassland and marshland onto newly created landfill. <u>Biological</u> <u>Conservation</u> 41: 301-311.

APPENDIX I: RECOMMENDED READINGS

Anon. 1981. Illinois plants for habitat restoration. Illinois Department of Conservation, Mining Program. Springfield, Illinois.

Provides information on habitat requirements, wildlife values, and commercial availability of Illinois native plants.

- Hey, D.L. and N. Philippi (Eds.). 1985. The Des Plaines River Wetland Demonstration Project, Vol III. Wetlands Research Inc. AND
- Hey, D.L., J.M. Stockdale, D. Kropp, and G. Wilhelm 1982. Creation of wetland habitats in northeastern Illinois. Illinois Department of Energy and Natural Resources Document Number 82/09.

An excellent model for project planning. Thorough discussions of considerations important to a wide variety of project types.

Kadlec, J.A. and W.A. Wentz. 1974. State of the Art Survey and Evaluation of Marsh Plant Establishment Techniques: Induced and Natural. Vol I: Report of Research. U.S. Army Corps of Engineers Waterways Experiment Station Contract Report D-74-9. Comprehensive survey of values and establishment of wetland species.

Linde, A.F. 1969. Techniques for wetland management. Wisconsin Department of Natural Resources Research Report 45.

A excellent resource for management techniques.

Swink, F. and G. Wilhelm. 1979. Plants of the Chicago Region. The Morton Arboretum, Lisle, Illinois.

Assigns autecological ratings to regional plant species indicating the likelihood that individual species will volunteer at a given site.

Teskey, R.O. and T.M. Hinckley. 1978. Impact of water level changes on woody riparian and wetland communities, Volume III: Central forest region; Volume IV: Eastern deciduous forest region. U.S. Fish and Wildlife Service FWS/OBS-78/87.

Good discussions of bottomland ecology and dominant species. Extensive information on vegetation flood tolerances.

APPENDIX II: PROJECT PROFILES

The following descriptions of projects in the midwest is not a complete survey. However, it does include a broad range of projects somewhat representative of the types that have been attempted.

The project descriptions are organized by state. Project numbers correspond to the sites identified in Figure 1. The Fish and Wildlife Service's Wetland Classification System (Cowardin et al. 1979) is used to classify wetland type (e.g., PEM = palustrine emergent, PFO = palustrine forested). Each description identifies the source(s) used, which could be contacted for further information.

MCHENRY COUNTY FOX RIVER PROJECT, ILLINOIS

Project Number: 1

Part of Required Mitigation: Yes

Parties Involved: McHenry County Highway Department, U.S. Army Corps of Engineers (USAE).-. Chicago District.

Wetlands Lost: 1.66 acres of PEM (sedge meadow and wet prairie).

Wetlands Created: 1.75 acres of PEM.

Procedure: Excavation of upland adjacent to wetland,

revegetation (seed bank relocation).

Status: Under construction in July 1988.

Source: Public Notice, USAE-Chicago Dist., Feb. 1987, Application #2808703.

Comments: The creation project was proposed as mitigation for PEM habitat destroyed during development. Revegetation will be accomplished by stockpiling soil stripped from sedge meadow and top dressing the excavated site with this soil. Steep slopes will be reseeded with grasses.

DES PLAINES RESTORATION PROJECT, ILLINOIS

Project Number: 2

Part of Required Mitigation: No

Parties Involved: Wetland Research Inc., Illinois Dept. of Energy & Natural Resources, USF&WS, Lake County Forest Preserve District.

Wetlands Created: 250+ acres of PEM/POW and riverine types.

Procedure: Large scale excavation reshaping the original stream and flood plain.

Status: Long term experimental site; should have some initial feedback on vegetation success in late '88.

Source: Creation of wetland habitat in N.E. Ill., Doc. 82/90, Illinois Dept. of Energy & Natural Resources (IDENR), May 1982. Hey, D. and N. Philippi, ed. 1985. The Des Plaines River Wetlands Demonstration Project, Vol. III, Wetlands Research, Inc. (312) 922-0777.

Comments: The goal of this experiment was to restore the drainage characteristics associated with the original creeks and floodplains in N.E. Illinois. To create diverse wetland habitat managers constructed irrigated river terraces, floodway marshes, and aquatic shelves and revegetated with a variety of native wetland species. Although Des Plaines is a large scale project the Wetlands Research, Inc. document discusses a variety of concerns associated with both large and small creation projects.

KLEFSTAD CO., BUFFALO GROVE, ILLINOIS

Project Number: 3

Part of Required Mitigation: Yes

Parties Involved: USAE-Chicago Dist., Klefstad Companies, Inc.

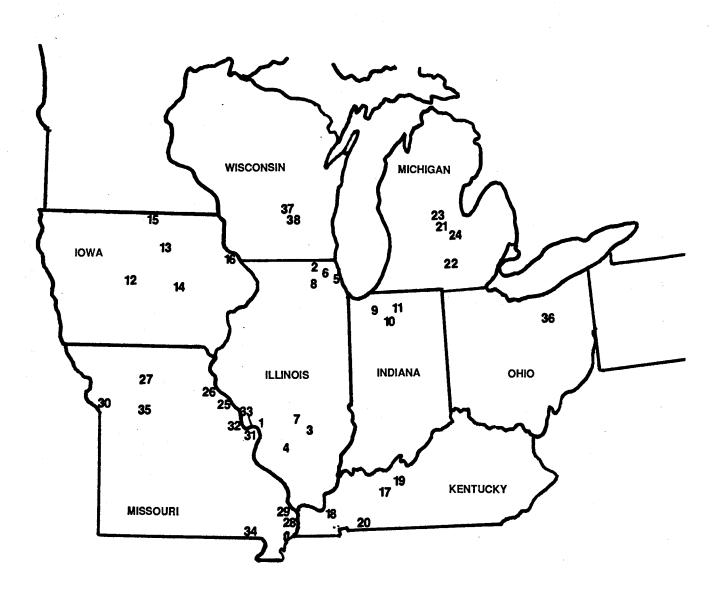
Wetlands Lost: 13.4 acres of PEM and POW.

Wetlands Created: 18.4+ acres of PEM and POW.

Procedure: Excavation and revegetation (seed bank relocation).

Status: Under construction, July 1988.

Source: Public Notice, USAE-Chicago dist., July 1986,



 \mathbf{a}_{i}

Figure 1. Locations of the projects described in Appendix II. Numbers correspond to the project numbers listed in the appendix.

Permit #NCCCO-R 0148602.

Comments: This project serves as mitigation for filling of portions of a floodway along Aptakisic Creek. The filled area consisted of reed canary grass and cattails with patches of sedges and rushes. The created area will incorporate topsoil removed from the sedge/rush areas as topcover on the site. Additionally seeds of wetland vegetation will be spread on the creation site.

DU PAGE TOLLWAY, ILLINOIS

Project Number: 4

Part of Required Mitigation: Yes

Parties Involved: Ill. State Toll Highway Authority, USAE-Chicago Dist., USF&WS.

Wetlands Lost: 76 ACRES OF PEM wet prairie.

Wetlands Created: 117 acres of PEM wet prairie.

Procedure: Excavation, revegetation (seed bank relocation).

Status: Construction complete.

Source: Mehler, N. du Page fights to save wetlands from dry grave. Chicago Tribune, 9 July 1987, section 2, pl.

Comments: Revegetation efforts incorporated the transport of excavated wetland soil from the destroyed site several miles to creation sites. On the new sites observers have recorded the occurrence of 60 wetland plant species out of the 200 found on the original site.

WOOD RIVER UPLAND RESERVOIR, ILLINOIS

Project Number: 5

Part of Required Mitigation: Yes

Parties Involved: Illinois Dept. of Transportation (IDOT)

Wetlands Lost: 0.79 acres riparian vegetation.

Wetlands Created: 1.1 acres PEM, 2.5 acres of PSS.

Procedure: Dike and excavation to create a palustrine community from the original smaller riparian wetland, revegetation.

Status: Proposed 1987 but delayed due to property rights questions.

Source: Personal communication, IDOT, Rick Gosch, 6 May 1987 and 19 July 1988.

Comments: This project is proposed to mitigate damage to riparian wetlands caused by the creation of a flood control reservoir. The project replaces the riparian community with a shallow water palustrine community.

Proposed Plantings:

Submerged areas sago pondweed (Potamogeton pectinatus) duck potato (Saggitaria rigida) Seasonally flooded bulrush (Scirpus fluviatilis) pickerel weed (Pontaderia cordata) arrowhead (Saggitaria latifolia) Scrub/Shrub red osier dogwood (Cornus stolonifera) elderberry (Sambucus canadensis) Tree seedlings pin oak (Quercus palustris) sweet gum (Liguidambar styraciflua) green ash (Fraxinus pennsylvanica)

CARLYLE LAKE, BOULDER MARINA AREA, ILLINOIS

Project Number: 6

Part of Required Mitigation: Yes

Parties Involved: USAE-St. Louis Dist.

Wetlands Lost: 0.8 acres of PEM.

Wetlands Created: 0.9 acres of PEM and 10 acres moist soil.

Procedure: Excavation, revegetation disturbed high grade slopes.

Status: Complete.

Source: Personal Communication, P. McGinnis, USAE-St. Louis Dist., 21 July 1988.

Comments: As part of an internal mitigation project the USAE excavated a site to achieve an emergent wetland with diverse elevations. The USAE has created an additional 10 acres of moist soil wetland to act as a nursery area for wetland plants for future Corps' mitigation projects. Despite these efforts wetland revegetation attempts at Carlyle have suffered because of recent droughts. The St. Louis Dist. views the Carlyle Lake site as an opportunity to show how wetland acreage can be created inexpensively. The Dist. plans to continue experimentation with wetland creation around the lake.

GALUM CREEK RESTORATION, ILLINOIS

Project Ausaber 7

Part of Required Mitigation: Yes

Parties Involved: Consolidation Coal Co.

Wetlands Lost: 137 acres of PFO.

Wetlands Created: 17 to 39 acres of PEM, POW, and PSS.

Wetlands Restored: 100 acres of PFO.

Procedure: Earthmoving and revegetation.

Status: Successful marsh creation, PFO restoration in progress.

Source: Consolidation Coal Company, application for Excellence in Surface Mining Awards, Burning Star #4 mine, 1986.

Comments: The project acts as mitigation for the 137 acres of hardwood bottomland forest destroyed by stream diversion for a coal mine. Instead of attempting to restore the whole site as PFO area with black alder, green ash, river birch, bald cypress, hickory, silver maple, pin oak, sycamore, and sweetgum. The forested areas are still in a scrub/shrub stage of development. The marsh areas are naturally revegetating with cattail, bulrush, pondweed, smartweed, and coontail.

Source: Coal Research Newsletter, So. Ill. Univ., Vol.8

Comments: This wetland creation is part of a

reclamation by Peabody Coal Company. The goal is the development of moist soil and emergent wetland

plant communities with the use of water control

KASKASKIA WETLAND RECLAMATION, ILLINOIS

No.3, 1986.

structures.

Project Number: 8

Part of Required Mitigation: Coal mine reclamation.

Parties Involved: Southern Illinois Univ., Peabody Coal Co.

Wetlands Lost: Unknown amount of riverine habitat.

Wetlands Created: 200 acres of PEM and POW.

Procedure: Selective grading of mining spoilbanks, creation of nesting islands, water level control structures.

CRANE MARSH, INDIANA

Project Number: 9

Part of Required Mitigation: No

Parties Involved: Soil Conservation Service (SCS), Indiana Dept. of Natural Resources (IDNR), Ducks Unlimited.

Wetlands Converted: 8 acres of PEM seasonal converted to 8 acres PEM semipermanent.

Wetlands Created: 10 acres PEM.

Procedure: Flooding, dike, water direction baffles.

Status: Complete 1987.

Status: Initiated Spring 1986.

Source: Personal communication, J. New, 28 July 1987.

Comments: The project had a three part purpose: 1) wildlife habitat creation for wetland species, 2) tertiary treatment marsh for sewage, and 3) brooding pond for muskellunge. IDNR relied on natural revegetation except for the higher gradient dam which was seeded with grasses. The marsh will be monitored once it is established and compared with preimpoundment water testing.

LAKE MAXINKUCKEE, INDIANA

Project Number: 10

Part of Required Mitigation: No

Wetlands Created: 6 separate acres. Total: 3 acres PEM saturated, 68 acres PEM intermittently exposed.

Procedure: Dikes, baffles, islands, some revegetation.

Parties Involved: IDNR, SCS, Dept. of Environmental Mgmt. (DEM), local interests.

Status: 4 structures complete, 2 awaiting funding.

Source: Personal communication, J. New, IDNR, 28 July 1987.

Comments: Project involves the creation of six sites ranging in size from 1 acre to 40 acres. Cattail shoots will be introduced in wetter areas while dikes will be planted with grasses for erosion control. Water quality will be monitored after the project is complete.

WILLOW SLOUGH FISH & WILDLIFE AREA, INDIANA

Project Number: 11

Part of Required Mitigation: No

Parties Involved: IDNR, USAE-Detroit District

Wetlands Created: 700 acres of PEM, 800 acres of POW.

Procedure: Levee damming channel to make

reservoir, water level control-ditches and culverts.

Status: Complete.

Source: Permit approval, USAE-Detroit Dist., 19 Oct. 1982, permit #82-156-001.

Comments: The levee construction was performed to stabilize the water level on the management area. The resulting flooding of uplands created a lake bounded by a cattail edge.

ELK CREEK MARSH, IOWA

Project Number: 12

Part of Required Mitigation: No

Parties Involved: ICC

Wetlands Created: 600 acres of PEM.

Procedure: Development of 6 water control structures on Elk Creek.

Status: Complete

Source: Iowa Conservationist, Vol. 38 No.6, June 1979.

Comments: This major creation project was performed on the management area to increase the amount of waterfowl habitat and hunting opportunities.

SWEET MARSH, IOWA

Project Number: 13

Part of Required Mitigation: No

Parties Involved: State agencies.

Wetlands Created: 1098 acres of PEM/POW.

Procedure: 200' dam used to create a shallow water reservoir, 5 additional subimpoundments flooded with reservoir water, drawdowns to stimulate vegetation growth. Status: Complete.

Source: Zohrer, J. Sweet Marsh. Iowa Conservationist, Feb. 1977.

Comments: First state attempt to create a large marsh area where none had previously existed. Marsh now serves as wildlife habitat and fills hunting/fishing demands.

DUBUQUE PACKING COMPANY, IOWA

Project Number: 14

Part of Required Mitigation: Yes

Parties Involved: USAE-Rock Island Dist., City of Dubuque, USF&WS.

Wetlands Lost: 1.91 acres of PEM.

Wetlands Created: 2.5 acres of PEM/PSS.

Procedure: Excavation/dredging and revegetation.

Statue: Completed.

Source: Environmental Assessment, USAE-Rock Island Dist., 1980, permit #NCROD-S-070-0X6-1-079180. Personal communication, N. Johnson, USAE-Rock Island Dist., 29 July 1988. Comments: This project provides two sites to examine (fill site and creation site). In many cases the fill site will create a new edge which requires grading and revegetation similar to any creation site. The USAE required the fill site to be graded at 3:1 with grass plantings to control erosion. While most plant species at the creation site were expected to revegetate naturally, additional plantings of button bush, deciduous holly, red osier dogwood, and white ash were proposed. Although no specific follow up studies were performed, observations of the site have recorded only about a 50 percent survival rate on the planted woody vegetation. Some willow, cottonwood, and silver maple are beginning to naturally colonize the upland slopes.

SAYLORVILLE WILDLIFE AREA, IOWA

Project Number: 15

Part of Required Mitigation: No

Parties Involved: Iowa Conservation Commission (ICC).

Wetlands Created: 100 acres of PEM.

Procedure: Diking, stop log water control structures.

Status Completed.

Source: Iowa Conservationist, Vol. 44 No. 11, 1985.

Comments: ICC used four subimpoundments to successfully create waterfowl habitat and control flooding. The Red Rock Reservoir (ID #14, 1000 acres PEM), Hawkeye Wildlife Area (ID #15, 210 acres PEM), and Rathburn Reservoir projects (ID #16, 178 acres PEM) all relied on stop log impoundments for creation. These additional Iowa creation sites are reviewed in the same volume of the Iowa Conservationist.

OTTER CREEK MARSH, IOWA

Project Number: 16

Part of Required Mitigation: No

Parties Involved: ICC

Wetlands Created: 1000 acres of PEM (at maximum water levels).

Procedure: Extensive 8 segment dike system, periodic drawdowns.

HARDIN, KENTUCKY

Project Number: 17

Part of Required Mitigation: No

Parties Involved: Tennesee Valley Authority (TVA)

Wetlands Created: 6000 m² of PEM (4 cell X 1478 m²).

Procedure: Excavation, pumping, revegetation (<u>Phragmites</u>).

Status: Starting in 8/87.

Source: Steiner et al. 1987. Municipal waste water treatment with artificial wetlands in Aquatic plants for waste water treatment and resource recovery (Reddy, K. and W. Smith, ed.), Orlando: Magnolia Publishing Inc., p. 923.

Comments: Similar to the other Steiner/TVA projects but this creation relies on the root zone method for water treatment. A four year evaluation scheme is proposed.

CENTRAL CITY BYPASS, KENTUCKY

Project Number: 18

Part of Required Mitigation: Yes

Parties Involved: Kentucky Dept. of Transportation, USAE-Louisville Dist.

Wetlands Lost: 20 acres of PEM/POW.

Wetlands Created: 20 acres of PEM/POW.

Procedure: Pond excavation with grass seeding on steep slopes.

Status: Completed.

Source: Iowa Conservationist, Dec. 1977.

Comments: Project met its goals of creating additional wildlife habitat and hunting areas. Drawdowns stimulate the development of beds of smartweed, sedges, duckweed, cattail, and arrowhead.

. . .

Status: In progress July 1987.

Source: Adams, J. Bypass wetlands must be replaced. Allen Lake, Messenger-Inquirer, June 1987. **Comments:** Four ponds of varying depths are being created to mitigate for wetlands destroyed during highway construction.

BENTON, KENTUCKY

Project Number: 19

Part of Required Mitigation: No

Parties Involved: Tennessee Valley Authority (TVA).

Wetlands Created: 4.4 ha of PEM/POW.

Procedure: Excavation, pumping stations, revegetation.

Status: Operational Jan. 1988.

Source: Steiner et al. 1987. Municipal waste water treatment with artificial wetlands in Aquatic plants for waste water treatment and resource recovery (Reddy, K. and W. Smith, ed.), Orlando: Magnolia Publishing Inc., p. 923.

Comments: This project was created by Steiner/TVA to demonstrate the sewage treatment capability of wetland habitat based on a lagoon method. The creation involves the conversion of a secondary lagoon system to a 3 cell bulrush/cattail waste treatment system. A four year evaluation scheme is proposed to monitor the project's success.

PEMBROKE, KENTUCKY

Project Number: 20

Part of Required Mitigation: No

Parties Involved: Tennesee Valley Authority (TVA)

Wetlands Created: 6000 m² of PEM/POW.

Procedure: Excavation, pumping, revegetation.

Status: Construction complete 9/87.

Source: Steiner et al. 1987. Municipal waste water treatment with artificial wetlands in Aquatic plants for waste water treatment and resource recovery (Reddy, K. and W. Smith, ed.), Orlando: Magnolia Publishing Inc., p. 923.

Comments: Similar to the other Steiner/TVA projects in this study but this relies on a 3-part marsh-pondmeadow system for water treatment.

Plantings: Marsh cell - cattail or bulrush Pond cell - duckweed Meadow-Reed Canary grass or sedge/rush

MAPLE RIVER STATE GAME AREA, MICHIGAN

Project Number: 21

Part of Required Mitigation: No

Parties Involved: MWHF, Mich. Chapter of the Mich. Duck Hunter Assoc., Capital Area Audubon Society.

Wetlands Created: 200 acres of PEM.

Procedure: Dikes, flooding with pump (15,000 gal/minute).

Status: Completed 1986.

Source: Michigan Wildlife Habitat News, Vol. 1 No.3, p.2. Personal communication, D. Fijalkowski, MWHF, 28 July 1988.

Comments: This restoration site (200 ac.) abuts the Milli-Ander wetland project (270 ac.) and another 200 ac. wetland. The pump will be used to keep the total 670 acres flooded. MWHF relied on natural colonization for revegetation. No follow up studies performed, but MWHF considers the projects a success because of high wildlife and recreational use of the areas.

MILLI-ANDER WETLANDS, MICHIGAN

Project Number: 22

Part of Required Mitigation: No

Parties Involved: Michigan Wildlife Habitat Foundation (MWHF)

Wetlands Created: 270 acres.

Procedure: Diking, nesting structure construction.

Status: Completed in 1984.

Source: Michigan Wildlife Habitat News, Vol. 1, No. 1, p.3.

Comments: This MWHF restoration project involved the construction of 7000 ft. of diking and four rock spill ways to enhance wildlife habitat. Nesting structures were established for wood ducks, mallards, and osprey.

SHIAWASSEE NATIONAL WILDLIFE REFUGE (AND SATELLITES), MICHIGAN

Project Number: 23

Part of Required Mitigation: No

Parties Involved: U.S. Fish & Wildlife Service.

Wetlands Created: >500 acres made up of several smaller impoundments.

Procedure: Dikes, water control structures (pumps, stop log structures), island creation, drawdowns.

Status: Complete with ongoing management by USF&WS.

Source: Shiawassee Refuge Operations Journal. 1984.

Comments: This is the only USF&WS refuge in the review, but the creation/restoration techniques described indicate that this and other wildlife refuges will prove valuable sources of information of applied creation techniques. Impoundments responded well to drawdowns providing a variety of emergent vegetation (cattails and bulrushes dominant). Stable water levels maintained on other impoundments enhanced muskrat use.

BENGEL MARSH RESTORATION, MICHIGAN

Project Number: 24

Part of Required Mitigation: No

Parties Involved: Michigan Dept. of Natural Resources (MDNR).

Wetlands Created: Restoring 2000 acres.

Procedure: Excavation/dredging, flooding.

Status: Completed in 1985.

Source: Michigan Wildlife Habitat News, Vol. 1 No. 2, p.3.

Comments: Nineteen shallow potholes, 1/6 of an acre each, and 4000 ft. of shallow connecting canals were dug throughout the 400 acre marsh.

FOUNTAIN GROVE WILDLIFE AREA, MISSOURI

Project Number: 25

Part of Required Mitigation: No

Parties Involved: MDOC

Wetlands Created: 2,200+ acres PEM/PFO/POW and upgrade 2,300 acres of PEM/PFO/POW.

Procedure: Acquisition, impoundments, pumping.

Status: In progress or completed.

Source: Fountain Grove Wildlife Area Mgmt. Plan, MDOC, 1983.

Comments: Part of a large plan to both rehabilitate wetlands already present on the refuge and create new wetland acres increasing habitat values and hunter access.

SHOAL CREEK PROJECT - BIRMINGHAM DRAINAGE DISTRICT, MISSOURI

Project Number: 26

Part of Required Mitigation: Yes

Parties Involved: USAE-Kansas City Dist., Birmingham Drainage Dist.

Wetlands Lost: 4 acres of floodplain.

Wetlands Created: 41 acres of PEM/POW (retention basin).

Procedure: Excavation.

Status: Complete and successful.

Source: USAE-Kansas City Dist., May 1981, Permit #2SB OXI 1349.

Comments: Wetland species that became naturally established in the area were broad-leaf arrowhead (Sagittaria latifolia), bulrush (<u>Scripus sp.</u>), and river bulrush (<u>Scripus fluviatilis</u>).

GRAND PASS WILDLIFE AREA, MISSOURI

Project Number: 27

Part of Required Mitigation: No

Parties Involved: MDOC

Wetlands Created: 1600 acres of PEM.

Procedure: Develop 20 moist soil impoundments with independent flood and drainage capabilities, revegetation.

Status: Proposed 1986.

Source: Grand Pass Wildlife Area Mgmt. Plan, MDOC, 1986.

Comments: The goal of this project is to reclaim 1600 acres of wetland from drained cropland creating habitat for migrating dabbling ducks and Canada geese. On 50 - 70% of each unit managers will maintain water depths not exceeding 12 in. to encourage the production of moist soil plants: millet, smartweed, and sedges. On the rest of each unit managers will encourage permanent emergent vegetation: cattails, bulrush, spike rush, water lily, and arrowhead.

BIG ISLAND WETLAND HABITAT REHABILITATION, MISSOURI

Project Number: 28

Part of Required Mitigation: No

Parties Involved: MDOC

Wetlands Created: 500 acres of PEM/POW.

Procedure: Dikes, stop log structures, submersible electric pump (5000 gal/minute).

Status: Proposed Nov. 1986.

Source: Upper Miss. River System Env. Mgmt. Program - General Plan Appendix, MDOC, 1985.

Comments: The proposed area would serve as improved habitat for migratory waterfowl and wintering bald eagles. Based on a 30-year project life expectancy the average annual cost for the project would be \$30/acre. Revegetation is proposed only for stabilization of the 3:1 levee slopes.

CLARKSVILLE REFUGE HABITAT REHABILITATION, MISSOURI

Project Number: 29

Part of Required Mitigation: No

Parties Involved: Missouri Dept. of Conservation (MDOC).

Wetlands Created: 325 acres of PEM.

Procedure: Levee (1.5 miles), portable pump (175 h.p.), revegetation of levee slopes with grasses.

Status: Proposed December 1985 (request for funds).

Source: Upper Miss. River System Env. Mgmt. Program - General Plan Appendix, MDOC, 1985.

Comments: This proposal suggests removing soil from other parts of the refuge to build the levee and to simultaneously create additional wetland areas. Based on a thirty year project life expectancy the average annual cost for rehabilitating this wetland would be \$14.25/acre.

POOL 25 &26; MOSIER, WESTPORT, DARDENNE, AND BOLTERS ISLAND ON THE MISSISSIPPI RIVER, MISSOURI

Project Number: 30

Part of Required Mitigation: No

Parties Involved: MDOC

Wetlands Created: 830 acres of PEM/POW.

Procedure: Diking, stop log structures, dredging, barge mounted pump.

Status: Proposed 1987.

Source: Upper Miss. River System Env. Mgmt. Program - General Plan Appendix, MDOC, 1987. **Comments:** The proposal requests funds for the restoration of wetlands on four separate islands. Pumping facilities are suggested to give managers the ability to maintain wetland water level separate from the river level. The project's goal is to provide habitat for waterfowl and spawning/nursery areas for fisheries.

DRESSER ISLAND WETLAND HABITAT REHABILITATION, MISSOURI

Project Number: 31

Part of Required Mitigation: No

Parties Involved: MDOC

Wetlands Created/Restored: 993 acres PEM/ PFO/ POW.

Procedure: Levee (3.5 miles), dikes with screw gates, stop log structures.

Status: Proposed 1985.

Source: Upper Miss. River System Env. Mgmt. Program - General Plan Appendix, MDOC, 1985.

Comments: The project is proposed to restore wetland acres filled by sedimentation associated with the Miss. River. Based on a 30 year life expectancy the average annual cost is predicted to be \$20.44/acre.

RIVERPORT ASSOCIATES, MISSOURI

Project Number: 32

Part of Required Mitigation: Yes

Parties Involved: Riverport Associates, USAE-Kansas City Dist.

Wetlands Lost: PEM

Wetlands Created: 13 acres PEM/POW (retention basin).

Procedure: Excavation, revegetation, water control structure.

Status: Excavation completed, revegetation in progress.

Source: Personal communication, Kathleen Mulder, USAE-Kansas City Dist., 11 Aug. 1988. USAE-Kansas City Dist., 1985, Permit #2SB OXR 2151.

Comments: Wetland plantings were initiated in Spring '88 but have been largely unsuccessful due to the drought. Upland grasses that were planted have survived, but they have begun to move into areas reserved for emergent and moist soil vegetation.

TEN MILE POND WILDLIFE MANAGEMENT AREA, MISSOURI

Project Number: 33

Part of Required Mitigation: No

Parties Involved: MDOC

Wetlands Created: 400 acres of PFO.

Procedure: Seedling planting with periodic flooding when trees are established.

Status: In progress.

Source: Ten Mile Pond Wildlife Mgmt. Area Plan, MCOC, 1984.

Comments: Because of the difficulty in establishing seedlings and the size of the area the MDOC realizes this reforestation project will take several years. Seedling species chosen for reforestation include pin oak, cherry bark oak, overcup oak, cypress, tupelo, ash, maple, sycamore, and willow.

TEN MILE POND WILDLIFE MANAGEMENT AREA, MISSOURI

Project Number: 34

Part of Required Mitigation: No

Parties Involved: MDOC

Wetlands Created: 650 acres of PEM/POW and moist soil.

Procedure: Levee system, water control structures, wells with pumps, and drawdowns.

Status: In progress.

Source: Ten Mile Pond Wildlife Mgmt. Area Plan, MCOC, 1984.

Comments: Goal is to develop multiple wetland units providing "a mosaic of herbaceous vegetation" for use

agricultural cropping to control succession in moist soil units. This plan shows a heavy reliance on water control structures (pumps & stop log) to modify habitat type and plant distribution.

by wetland wildlife species. Managers will rely on

COON ISLAND WILDLIFE MANAGEMENT PLAN, MISSOURI

Project Number: 35

Part of Required Mitigation: No

Parties Involved: MDOC

Wetlands Created: 2000 PEM, POW, PFO

Procedure: Dikes, water level control.

Status Proposed 1986.

Source: Coon Island Wildlife Mgmt. Area Plan, MDOC, 1986.

Comments: The 2000 acres will consist of 850 acres of moist soil crop and plant production, 950 acres of seasonally flooded bottomland hardwood forest, and 200 acres of old sloughs and oxbows. Plans provide for 50% open water and 50% emergent vegetation (cattails, pondweed, arrowhead, and sedges). Managers also plan to encourage bald cypress, tupelo, and button bush on the edges of permanent wetlands.

KILLBUCK MARSH, WAYNE COUNTY, OHIO

Project Number: 36

Part of Required Mitigation: No

Parties Involved: Ohio Dept. of Natural Resources (ODNR), Ducks Unlimited.

Wetlands Created: Restores 325 acres of PEM/POW.

Procedure: Repair of damaged dike.

Status: In progress.

Source: Personal communication, R. Whyte, Ohio DNR, 9 July 1987.

Comments: The repair of breaches in the dike will reflood 325 acres enhancing the area's value to migratory waterfowl.

MADISON SOUTH BELTLINE PROJECTS (MONONA, WS), WISCONSIN

Project Number: 37

Part of Required Mitigation: Yes

Parties Involved: Wisconsin Dept. of Transportation (WDOT), USAE-St. Paul Dist.

Wetlands Lost: Unknown

Wetlands Created: 3630 yd² of PEM/POW.

Procedure: Excavation, diking, revegetation (seed bank).

Status: Complete.

Source: WDOT project #1206-2-73, Transportation Dist. 1.

Comments: Project was characterized by extensive excavation and revegetation plans. Plantings:

High Marsh (0 - 1.5 ft. above water table)

<u>Phragmites communis, Spartina pectinata</u> Shallow Marsh (0.5 - 1.0 ft. of water)

Sparganium eurycarpum. Sagittaria latifolia, Polygonum muhlenbergii, Pontederia cordata, Scirpus fluviatilis, Acorus calamus

Deep Marsh (1 - 2 ft. of water)

Sagittaria rigida, Scirpus acutus, Potamogeton pectinatus, Nymphea tuberosa, Vallisneria spiralis

MADISON SOUTH BELTLINE PROJECTS (MONONA, WS), WISCONSIN

Project Number: 38

Part of Required Mitigation: Yes

Parties Involved: MDOT, USAE-St. Paul Dist.

Wetlands Lost: Unknown

Wetlands Created: 1+ acre

Procedure: Excavation, diking, culverts, sediment basin.

Status: Complete.

Source: WDOT project #1206-2-75, Transportation Dist. 1.

Comments: Like project #40 this creation relied on thorough written plans. Plantings: High Marsh (0 - 1.5 ft. above water table) Sedge mixture, <u>Calamagrostis</u> <u>canadensis</u>, <u>Spartina pectinata</u>, <u>Iris shrevei</u> Shallow Marsh (0.5 - 1.0 ft. of water) <u>Scirpus fluviatilis</u>, <u>Sparganium enrycarpum</u>, <u>Stirpus rubiche</u> Orgiteigie letifelie

Scirpus fluviatilis. Sparganium enrycarpum Scirpus validus, Sagittaria latifolia Deep Marsh (1 - 2 ft. of water) Sagittaria rigida. Scirpus acutus

THE CREATION AND RESTORATION OF RIPARIAN HABITAT IN SOUTHWESTERN ARID AND SEMI-ARID REGIONS

Steven W. Carothers and G. Scott Mills SWCA, Inc., Environmental Consultants

and

R. Roy Johnson Cooperative National Park Resources Studies Unit University of Arizona

ABSTRACT. Though the literature on characteristics, values, and functions of riparian habitats in Southwestern arid and semi-arid regions is fairly extensive, few papers that pertain to its creation or restoration are available. Very few creation and restoration projects are more than ten years old and most large projects have been undertaken in the last five years. Because they are so recent, evaluations of successes and failures are based on short-term results; long-term survival and growth rates are, as yet, unknown.

In most cases, creation and restoration projects have involved the planting of vegetation and not the creation of conditions suitable for the natural regeneration of riparian habitats. Many planted riparian forests do not reproduce and their longevity is therefore determined by the lifespan of the individual trees. Mitigation provided by such forests is temporary.

Important considerations for riparian creation or restoration projects in the Southwest include:

- 1. Depth to water table.
- 2. Soil salinity and texture.
- 3. Amount and frequency of irrigation.
- 4. Effects of rising and dropping water tables on planted trees.
- 5. Protection from rodent and rabbit predation.
- 6. Elimination of competing herbaceous weeds.
- 7. Protection from vandalism, off-road vehicles, and livestock.
- 8. Monitoring of growth rates as well as survival.
- 9. Project design flexible enough to allow for major modifications.

Because the creation and restoration of riparian habitats in the Southwest is new and mostly experimental, more information is needed for virtually every aspect of revegetation. Two major questions that need to be answered are whether planted trees survive for more than a few years and reach expected sizes, and what ranges of planting parameters are most costeffective. Specific information needs include the identification of: the most suitable watering regimes; suitable soil conditions for various tree species; long-term survival and growth rates; and effects of variable water table levels on planted trees.

INTRODUCTION--OVERVIEW OF REGION AND WETLAND TYPES DISCUSSED

CHARACTERISTICS OF REGION

The geographical area discussed in this chapter includes the arid and semi-arid areas of the Southwest, bounded roughly by 27 degrees north and 37 degrees, 30 minutes north latitude and 103 degrees west and 118 degrees west longitude. The climate is warm temperate to subtropical with mild winters and long, hot summers. Rainfall is low throughout most of the region and primarily occurs bi-seasonally (summer and winter) or seasonally (winter). Summer rainfall usually occurs in intense local thundershowers which commonly result in flash floods and ephemeral flows in typically dry washes. Because of rapid evaporation, little of the precipitation is available to plants. In winter, rainfall is generally light and widespread and occurs for longer periods of time. These rains produce fewer flash floods and more of the water Annual that falls is available to plants. precipitation in arid regions varies from 2 to about 15 inches (Benson and Darrow 1981). Topography is varied and ranges from flat plains to rugged mountains.

WETLAND AND RIPARIAN TYPES

Various classification systems and definitions of wetland and riparian habitats exist (Brown 1982, Cowardin et al. 1979, Johnson, et al. 1984, Johnson and Lowe 1985, Ohmart and Anderson 1982, Warner and Hendrix 1984). In the arid Southwest, emphasis has been on riparian habitats because true wetlands as defined by Cowardin et al. (1979) are extremely rare. For the purposes of this chapter, we define riparian habitat as:

"Environs of freshwater bodies, watercourses, and surface-emergent aquifers (springs, seeps, and oases) whose transported waters provide soil moisture sufficiently in excess of that otherwise available through local precipitation to potentially support the growth of mesic vegetation" (Warner and Hendrix 1984).

Many riparian areas are not wetlands as interpreted by the Army Corps of Engineers under Section 404 of the Clean Water Act, and some, especially the drier ephemeral and possibly intermittent systems, do not even meet the criteria established by Cowardin, et al. (1979). The great majority of riparian vegetation in the Southwest occurs along watercourses, and with few exceptions, all restoration and revegetation efforts summarized in this chapter involve the reestablishment of trees and shrubs along perennial streams.

Riparian habitats of the American Southwest evolved from the major Tertiary Geofloras during the past 100 million years, and are remnants of once-greater biotic communities of an expanded geographic "Southwest" (Brown 1982). Riparian habitats are classified primarily on the basis of vegetation and not on soils or hydrology (Johnson et al. 1984). For example, Brown et al. (1979) classify riparian vegetation in arid regions into four major biomes based on dominant species and plant size. These four major biomes are:

- 1. Interior Southwestern Riparian Deciduous Forest and Woodland.
- 2. Sonoran Riparian and Oasis Forest.
- 3. Interior Southwestern Swamp and Riparian Scrub.
- 4. Sonoran Deciduous Swamp and Riparian Scrub.

Dominant plants in the Interior Southwestern Riparian Deciduous Forest and Woodland biome include Fremont cottonwood (Populus fremontii), willows (Salix spp.), Arizona sycamore (Plantanus wrightii), ash (Fraxinus velutina), and walnut (Juglans major). Sonoran Riparian and Oasis Forests are generally dominated by Fremont cottonwood, Goodding's willow (Salix gooddingii), and honey mesquite (Prosopis juliflora), but may also contain large numbers of net-leaf hackberry (<u>Celtis reticulata</u>), ash, blue paloverde (Cercidium floridum) or elderberry (Sambucus mexicana). Saltcedar (Tamarix chinensis) may be dominant in both Interior Southwestern Riparian Scrub and Sonoran Deciduous Swamp and Riparian Scrub biomes. The latter may also support vegetation dominated by screwbean mesquite (Prosopis pubescens), honey mesquite, and arrowweed (Tessaria sericea).

Habitat creation and restoration has been restricted to forest types which support large trees and consequently the highest densities and diversities of wildlife.

Geographic Range

The riparian habitats considered in this chapter are limited to lowland areas of the Sonoran, Chihuahuan, and Mojave deserts in southern California, Arizona, New Mexico, West Texas and limited areas in Nevada and Utah. The entire area is drained by the Colorado or Rio Grande river systems. Specific drainages where revegetation efforts have been made include the Lower Colorado, Salt, Gila, Verde, and Rio Grande rivers and some of their tributaries.

Key Functions Performed

The many functions and relative values of Southwestern riparian habitats have been reviewed in a number of publications (Johnson and Jones 1977, Warner and Hendrix 1984, Johnson and McCormick 1978). These functions and values can be divided into three major categories:

1. Flora and wildlife.

2. Recreation.

3. Environmental quality.

Southwestern riparian habitats are valued for the high densities and diversities of wildlife they support (Johnson et al. 1985, Stamp 1978, Szaro 1980). Breeding bird densities are among the highest in the United States (Carothers et al. 1974) and have been shown to be proportional to total vegetation volume (Mills and Carothers 1986, Mills et al. 1989). A number of species, such as Bald Eagle (Haliaeetus leucocephalus), Common Black-Hawk (Buteogallus anthracinus), Gray Hawk (Buteo nitidus), and mesquite mouse (Peromyscus merriami), are restricted or functionally dependent on riparian habitats. Riparian vegetation is also important for sustaining healthy fisheries along streams with perennial flow (Platts and Nelson 1985, Platts and Rinne 1985).

Riparian habitats provide a wide range of consumptive and non-consumptive recreational activities (Johnson and Carothers 1982). Studies by Sublette and Martin (1975) in the Salt-Verde River Basin of central Arizona placed a 1972 consumer surplus value of approximately \$50 to \$60 million on recreation in an area comprising only 12 percent of the State's potential recreational area. This unusually large value is probably due in part to the proximity of metropolitan Phoenix. Water-based recreation is in such heavy demand in this desert metropolis that it boasts of having one of the larger concentrations of boats per capita in the United States. More than 20,000 recreationists (Tonto National Forest files) can be found on some weekend days along a stretch of approximately five miles of the Salt River and its riparian environs near Phoenix.

Riparian habitats play a major role in the hydrologic relations of the watershed (Mitsch et al. 1977). Odum believes that the greatest contribution of riparian habitats is a result of their function as a buffer and filter system between man's urban and agricultural developments and the aquatic environment (Johnson and McCormick 1979). Riparian habitats play a major role in improving water quality through the deposition of sediments, assimilation of nutrients and organic matter, degradation of pesticides, and accumulation of heavy metals (McNatt et al. 1980). These unique ecosystems also contribute to flood and erosion control. In healthy riparian habitats, water is stored throughout the floodplain during high flows and released slowly during low flow periods.

EXTENT TO WHICH CREATION AND RESTORATION HAS OCCURRED

GOALS

The goal of most restoration efforts has been to provide mitigation for impacts to wildlife habitat caused by changes in floodplain and streamflow characteristics. Mitigation has usually been out-of-kind. For example, cottonwood and willow trees, because of their disproportionately high wildlife values (apparently due to high foliage volume), have been planted as mitigation for the loss of other riparian species. Wildlife value has rarely been defined, that is, no species or group of species has been identified as a currency upon which to calculate the amount of mitigation required, or to evaluate success or failure of the mitigation attempt. However, in at least one case (James Montgomery Engineers 1986), total breeding bird

density was used to quantitatively estimate potential mitigation value for a planted riparian forest.

A goal of some restoration efforts has been the evaluation of various revegetation techniques and their costs. In a few projects, bank stabilization has been at least a secondary goal.

HISTORICAL PERSPECTIVE

Creation and restoration of riparian habitats in the Southwest has occurred on a significant scale only since about 1977. Though a number of projects have been attempted, many have been small (<1 acre) and haphazardly planned and conducted. Only five larger, well-planned projects have been carried out, most in the last three years.

Most revegetation projects have occurred along the Lower Colorado River. Between 18 and 20 "major" projects ranging in size from less than one acre to about 70 acres have been carried out since 1977 (Table 1). A summary of these projects, including an evaluation of their success, is in preparation at the Bureau of Reclamation (Murphy 1988), but is not yet available. Projects elsewhere in the Southwest have been mostly small and casual. A major exception is the one undertaken by the Safford, Arizona District of the Bureau of Land Management, which has planted more than 10,000 dormant cottonwood and willow poles and bareroot walnut and sycamore trees over the past seven years. Unfortunately, no records of planting designs, successes, or costs have been kept (Erick Campbell, BLM Safford District, pers. comm. 1987).

TYPES OF CREATION AND RESTORATION

Unlike most other wetland types, riparian habitat restoration and creation in the arid Southwest has almost exclusively involved planting of trees and rarely has included creating conditions for natural revegetation. Restoration of most other wetland types requires, as a prerequisite, the reestablishment of suitable hydrologic conditions. In the Southwest, natural watercourses have been so impacted by man and are so controlled by dams that it is rarely possible to create conditions for natural revegetation. Riparian plant species that largely rely on floods for successful seed germination, such as cottonwoods, no longer reproduce naturally in many of these areas (Brown 1982). Because of high water demands and residential and agricultural uses of floodplains, restoration of natural flow conditions is unlikely.

As a result of the changes in hydrologic conditions caused by flood control and channelization, most restored riparian forests have not reproduced, and are extremely unlikely to do so. The longevity of most planted forests is therefore determined by the lifespan of the individual trees. Perpetuation of restored riparian forests would require a maintenance program involving periodic plantings. To our knowledge, none of the existing or planned restoration efforts include such a maintenance program.

SUCCESSES AND FAILURES

When defined, mitigation goals usually have been based on long-term survival of trees. Many projects have been obvious failures, with few living trees remaining, however, there are still high percentages of apparently healthy, growing trees at some revegetation sites. Because no revegetation projects are more than 11 years old, none can be considered a long-term success. The oldest revegetation project along the Lower Colorado River (Anderson and Ohmart 1982), which was largely experimental, has trees 10 years old and appears to have been "successful" in demonstrating that revegetation is possible and in identifying some of the key factors necessary for successful plantings. However, a recent inspection of this site determined that all planted willows (46 percent of planted trees) and many of the planted cottonwoods (36 percent of planted trees) are moribund (Murphy 1988). No data are available to evaluate the current. wildlife value of this revegetation effort, and almost all other major revegetation projects are less than three years old.

Evaluations of success have been hampered by a lack of monitoring and record keeping. Many projects along the Colorado River have only recently been checked for success and results are not yet fully available. The Safford District of BLM keeps no records of success or failure.

The primary reasons for project failures appear to be lack of proper planning, lack of monitoring, and lack of effective action to solve problems. Though a number of environmental conditions (such as soil types, water table depth, and rabbits, deer, and beavers) make revegetation more difficult or impossible, most of these problems are easily solved or avoided with proper site selection and careful project design and implementation.

DESIGN OF CREATION/RESTORATION PROJECTS

Revegetation projects have included a variety of techniques, such as rooted one-gallon cuttings, dormant pole plantings, and seeding (described in Appendix I), using a variety of upland plant species such as paloverdes and saltbush as well as riparian species such as cottonwood, willow, honey mesquite, and screwbean mesquite. Table 1: Restoration/Revegetation Attempts in the Arid and Semi-Arid Southwest.

۰. م

1980/81 Murphy, 1988 BLM/CDGF Cottonwood, Willow 1980/81 Murphy, 1988 BLM/CDGF Cottonwood, Willow 1986 Murphy, 1988 USBR/USFUS Mesquite, Palo 1986 Murphy, 1988 USBR/USFUS Cottonwood, Willow 1986 Murphy, 1988 USBR/USFUS Cottonwood, Willow 1986 Murphy, 1988 USBR/USFUS Cottonwood, Willow 1986 Mills and USBR Increased at 70 1986 Mills and USBR and Willow 1986 Mills and USBR and Willow 1986 Mills and USBR and Willow 1986 Mills and USBR b) Money Wesquite, and 1987 Mills and USBR b) Money Wesquite, and 1987 Mills and USBR b) Money Wesquite, and 1987 Mills and USBR and Willow 1987 Mills and Strike Money Wesquite, west 1987 Mills And b) TreesShrub mix 1987 Murphy USBR/KERR Cottonwood 1987 Murphy USBR/KERR Noutevers suf 1987 Murphy BL Cottonwood 1987 Murphy <t< th=""><th><u> </u></th><th>LOCATION</th><th>DATE</th><th>SOURCE</th><th>AGENCY*</th><th>RIPARIAN SPECIES</th><th>AREA</th><th>DEPTIN TO WITER</th><th>IRRIG.</th><th>APPROKIMIE COST</th><th>SUBSTRATE</th><th>PLANTING</th></t<>	<u> </u>	LOCATION	DATE	SOURCE	AGENCY*	RIPARIAN SPECIES	AREA	DEPTIN TO WITER	IRRIG.	APPROKIMIE COST	SUBSTRATE	PLANTING
STATUS/COMMENTS: Approximately 40 contonwood and willow trees (of 550 originally Floods and lack of irrigation are reasons for mortality. 2 Topock Marsh 1986 Murphy, 1988 USBR/USFNS Cottorwood, willow Not resoluted at 70 percent status/COMMENTS: Present survival over the entire site is estimated at 70 percent tall. Mercylies attributed and willow beavers, and soil salin and willows 3 Bankline-Phase I 1986 Multils and Wills and Willow beavers, and soil salin tall. Mercylies attributed and attribles 3 Bankline-Phase I 1986 Wills and Wills and Wills and Wills and SITUS/COMMENTS: Experimental vegetation of riprapped banklines. Most trees plat averaged > 15 feet tall. And attriblex 4 Bankline-Phase II 1987 Wills and Wills and Willow Disold attriblex 4 Bankline-Phase II 1987 Wills and Wills and Willow Disold attriblex 4 Bankline-Phase II 1987 Wills and Wills and Willow Disold attriblex 5 No Name Lake 1987 Wills and Willow Disold and Willow Disold attrible attriblex 5 No Name Lake 1987 Wills and Willow Disold attrible Disold attrible Disold attrible Disold attrible 5 No Name Lake 1987 <td< td=""><td>1 Bei</td><td>al slough</td><td>1980/81</td><td>Murphy, 191</td><td></td><td>wood, Willow ite, Palo</td><td></td><td>a) 6-8 ft. b) 6-8 ft. c) 11-13 ft</td><td>Yes</td><td>\$ 20,000</td><td>Dredge spoil and fine send</td><td>1-gallon (12-24")</td></td<>	1 Bei	al slough	1980/81	Murphy, 191		wood, Willow ite, Palo		a) 6-8 ft. b) 6-8 ft. c) 11-13 ft	Yes	\$ 20,000	Dredge spoil and fine send	1-gallon (12-24")
2 Topock Marsh 1986 Murphy, 1988 USBR/USFMS Cottorwood, willow Not ristalize satimated at 70 percent tall. SIAIUS/COMENTS: Present survival over the entire site is estimated at 70 percent tall. Mesquite and villow Not 3 Bankline-Phase I 1986 Mills and USBR/ JUSBR/ a) 303 Cottonwood 2 ac. 3 Bankline-Phase I 1986 Mills and UUSBR/ JUSBR/ a) 303 Cottonwood 2 ac. 3 Bankline-Phase I 1986 Mills and UUSBR/ JUSBR/ and villow soil salin 3 Bankline-Phase I 1986 Mills and UUSBR/ JUSBR/ and villow 3 Bankline-Phase II 1986 Mills and UUSBR/ JUSBR/ and villow 4 Bankline-Phase II 1987 Mills and UUSBR/ Allo Cottonwood 2 ac. 4 Bankline-Phase II 1987 Mills and UUSBR/ Allo Cottonwood 0.5 ac 5 No Name Lake 1987 Mills and UUSBR///CRME Allo Cottonwood, Villow 0.5 ac 5 No Name Lake 1987 Murphy USBR///RER Allo Cottonwood, Villow 0.5 ac 5 No Name Lake 1987 Murphy USBR///RER Allo Backauster 0.5 ac 5 <td>Lood</td> <td>S/COMMENTS: Appr s and lack of irr</td> <td>oximate 'igation</td> <td>ly 40 cottor are reasons</td> <td>wood and willo for mortality.</td> <td>w trees (of 650 origi</td> <td>inally planted</td> <td>d) had survived by</td> <td>1987.</td> <td></td> <td>The surviving trees range in height from 5 to 13 feet.</td> <td>n 5 to 13 feet.</td>	Lood	S/COMMENTS: Appr s and lack of irr	oximate 'igation	ly 40 cottor are reasons	wood and willo for mortality.	w trees (of 650 origi	inally planted	d) had survived by	1987.		The surviving trees range in height from 5 to 13 feet.	n 5 to 13 feet.
STATUS/COMPENTS: Present survival over the entire site is estimated at 70 percental. Anolic static 3 Bankline-Phase 1 1986 Mills and USBR/ and soil salinalities anticipation, beavers, and soil salinality and villous 3 Bankline-Phase 1 1986 Mills and USBR/ and soil salinality and villous 3 Bankline-Phase 1 1986 Mills and USBR/ and soil salinality 4 Bankline-Phase 11 1987 Mills and USBR/ b) Morey Mesquite, and stiplex averaged > 15 feet tall. Atiplex has done very well. Meequite seeds were largely and stiplex 4 Bankline-Phase 11 1987 Mills and USBR/ D) Roordon od 0.5 ac 5 Status/COMMENTS: Nore than 50 percent of dormant poles were alive more than one of the set. Seed experiments planted directly on riprap were mostly unsuccessful. 5 No Name Lake 1987 Murphy USBR/KER Notromood, Uillow 41.5 and Anologies 5 No Name Lake 1987 Murphy USBR/KER Cottonwood, Uillow 41.5 and Anologies 5 No Name Lake 1987 Murphy USBR/KER Notever sufficient 5 No Name Lake 1987 Murphy USBR/KER Notever sufficient 6 A-10 Backwater, 1984-86 Nurphy	2 Tot	oock Marsh	1986	Murphy, 196			Not reported	Variable over area (0-10 ft.)	Yes	\$ 12,000***	\$ 12,000**** Dredge spoil and fine sand	1-gallon
3 Banktine-Phase I 1986 Mills and USBK/ 303 Cottonwood 2 ac. STATUS/COMMENTS: Experimental vegetation of riprapped banklines. Most trees plateworaged > 15 feet tail. Atriplex has done very well. Mesquite seeds were largel 303 Cottonwood 2 ac. Verraged > 15 feet tail. Atriplex has done very well. Mesquite seeds were largel 4 Bankline-Phase II 1987 Mills and USBR/ 0.5 ad 4 Bankline-Phase II 1987 Mills and USBR/ USBR/ alod villows 0.5 ad 5 No veraged > 15 feet tail. Atriplex has done very well. Mesquite seeds were largel 4 Bankline-Phase II 1987 Mills and USBR/ 0.5 ad 6 Bankline-Phase II 1987 Mills and USBR/ 0.60 Cottonwood 0.5 ad 7 Bankline-Phase II 1987 Mills and USBR/KERR 0.60 Cottonwood 0.5 ad 8 Intls/COMMENTS: Nore than 50 percent of domant poles were alive more than one best. Seed experiments planted directly on riprap were mostly unsuccessful. 41.5 ad 6 No Name Lake 1987 Murphy USBR/KERR Cottonwood, Willow 41.5 ad 8 Not 10 Backwater, 1984 Murphy USBR/KER Cottonwood, Willow 41.5 ad 5 ad 8 Not 10 Backwater, 1984 Wurphy BLM Cott	stATUS sll.	S/COMPENTS: Pres Mortalities att	sent surv ributed	vival over 1 to problems	the entire site with irrigation	is estimated at 70 pon, beavers, and soil	bercent. Tree salinity.	s growing closes	to wat	er table sur	vived best, some now in exces	ss of 20 feet
STATUS/COMMENTS: Experimental vegetation of riprapped banklines. Most trees plateveraged > 15 feet tail. Atriplex has done very well. Mesquite seeds were largel 4 Bankline-Phase II 1987 Mills and USBR/ and VILOM and VILOM STATUS/COMMENTS: More than 50 percent of domant poles were alive more than one best. Seed experiments planted directly on riprap were mostly unsuccessful. 41.5 e [No Name Lake 1987 Murphy USBR/KERR Cottonwood, VILIOM 41.5 e [A-10 Backwater, and 1984 have a high rate of survival, however sufficient five mile 115-116 [Sive Murphy BLM Cottonwood, Willow 5.5 a structure file 115-116 [Sive Murphy BLM Cottonwood, Willow 5.5 a cottonwood, USBR/MERS: Overall, the trees at the site had a 53 percent survival rate th source file of the section of the sec	3 Bar	nkline-Phase 1	1	Mills and Tress, 1989		303 Cottorwood and Willows Honey Mesquite,		25-30 ft.	Yes	\$ About 80,000	Sandy loam with a few clay layers	a) 1-gallon b) seeds
4 Banktine-Phase II 1987 Mills and USBR/ USBR/ and Willow STAILS/COMMENTS: Nore than 50 percent of dormant poles were alive mix D) Tree/Shrub mix STAILS/COMMENTS: Nore than 50 percent of dormant poles were alive mostly unsuccessful. 5 No Name Lake 1987 Murphy USBR/KER Cottonwood, Uillow 41.5 e 5 No Name Lake 1987 Murphy USBR/KER Cottonwood, Uillow 41.5 e 5 No Name Lake 1987 Murphy USBR/KER Cottonwood, Uillow 41.5 e 5 No Name Lake 1987 Murphy USBR/KER Cottonwood, Uillow 41.5 e 5 No Name Lake 1987 Murphy USBR/KER Cottonwood, Uillow 5.5 ac 5 A-10 Backwater, 1984-86 Murphy BLM Cottonwood, Uillow 5.5 ac 6 A-10 Backwater, 1984-86 Murphy BLM Cottonwood, Uillow 5.5 ac	verag	s/comments: Expe jed > 15 feet tal	erimental L. Atri	l vegetation iplex has do	l of riprapped l ne very well.	banklines. Most tree Nesquite seeds were	es planted on largely unsuc	sloping riprap di cessful.	ed becar	use of bank	failure. After two growing s	seasons, trees
STATUS/COMMENTS: More than 50 percent of dormant poles were alive more than one y est. Seed experiments planted directly on riprap were mostly unsuccessful. 5 No Name Lake 1987 Murphy USBR/KERR Cottonwood, Willow 41.5 a STATUS/COMMENTS: Plants presently have a high rate of survival, however sufficient fiver Mile 115-116 1984-86 Murphy BLM Cottonwood, Willow 5.5 a River Mile 115-116 204-86 Murphy BLM Cottonwood, Willow 5.5 a River Mile 115-116 204-86 Murphy BLM Cottonwood, Willow 5.5 a River Mile 115-116 204-86 Murphy BLM Cottonwood, Willow 5.5 a River Mile 115-116 204-86 Murphy BLM Cottonwood, Willow 5.5 a River Mile 115-116 204-86 Murphy BLM Cottonwood, Willow 5.5 a	4 Bar			Mills and Tress, 1988			0.5 ac.	5-12 ft.	9 9	\$ 1,200 \$	Sandy Loam	a) dormant poles b) coote
5 No Name Lake 1987 Murphy USBR/KERR Cottonwood, Willow 41.5 a STATUS/COMMENTS: Plants LANDSLAPE Mesquite, Wolf- 41.5 a STATUS/COMMENTS: Plants presently have a high rate of survival, however sufficient 6 A-10 Backwater, and	5 1	s/comments: More Seed experiments	than 50 planted) percent of directly o	dormant poles N riprap were n	were alive more than mostly unsuccessful.	n one year aft	1	tality	greatest for	Mortality greatest for poles planted where water table was deep-	ble was deep-
STATUS/COMMENTS: Plants presently have a high rate of survival, however sufficient 6 A-10 Backwater, 1984-86 Murphy BLM Cottonwood, Willow 5.5 ac River Mile 115-116 STATUS/COMMENTS: Overall, the trees at the site had a 53 percent survival rate the and high soil suivivu	2 10		1987	Murphy		Cottorwood, Willow Mesquite, Wolf- berry, Fan Palms		4-12 ft.	Yes \$	\$175,000 s	Sandy Loam	1-gellon
6 A-10 Backwater, 1984-86 Murphy BLM Cottonwood, Willow 5.5 ac River Mile 115-116 Status/COMMENTS: Overall, the trees at the site had a 53 percent survival rate the status/comments: overall, the trees at the site had a 53 percent survival rate th	IATUS		its prese	ently have a		survival, however suf	ficient time	has not passed to	adequat	ely evaluate	the project success.	
STATUS/COMMENTS: Overall, the trees at the site had a 53 percent survival rate the and high soil satisfies.	6 A-1 Riv	116	1984-86	Murphy	BLM	Cottorwood, Willow		12 ft.	Yes \$	\$ 10,000 b	Dredge spoil and sand	
	INTUS d hi	STATUS/COMMENTS: Overs and high soil salinity.	al I, the	trees at t	he site had a 5	33 percent survival r	ate through t	he spring of 1987	. Morta	lity attrib.	Mortality attributed to livestock and deer grazing/browsing	azing/browsing

* Bureau of Land Management (BLM) ** Per surviving tree. *** Some Labor costs not included. **** Soil Conservation Service (SCS)

ALC - Anderson Landscape and Construction Co. C AO - Anderson and Ohmant (ASU) BIA - Bureeu of Indian Affairs BLM - Bureeu of Land Management

CDFF - California Dept. of Fish and Game SCS -CML - C. W. Cloud USBR -FMTF - Fort McDowell Tribal Farm USFUS -MLS - Montana Lawn Service

SCS - Soil Conservation Service USR - U.S. Bureau of Reclamation USFWS - Fish and Wildlife Service

.

Table 1 (Con't)

LOCATION	DATE	SOURCE	AGENCY	RIPARIAN SPECIES	AREA	Depth to water	IRRIG.	APPROKIMATE COST	SUBSTRATE	PLANT ING
River Mile 151	1987	Murphy	USBR	Quailbush, Palo Verde, Mesquite, Wolfberry, Forbs,	1 Mile of Bank	2-20 ft.	Yes	\$ 3,400	Sandy loam on riprap	Hydromulch
STATUS/COMMENTS: After one month of water Project still in process, too early to eval	er one m ess, too	nonth of watering early to evalue	ing, some quai luate.	some quailbush, mesquite, and palo verde had germinated and died from the heat. e.	i pato verde	had germinated an	d died f	from the hea	t. Irrigation suspended until winter 1988.	l winter 1988.
8 Palo Verde Oxbow-1 1984-86 Murphy	1984-86	Murphy	USBR/CDFG	a) Cottorwood, Willow, Screw- bean Mesquite b) Cottorwood, Willow, Honey Mescuite	a) 1 ac. b) 6.5 ac.	1-8 ft.	Yes	a) \$ 2,000 b) \$17,000	Dredge spoil/sand	•
STATUS/COMPENTS: There was an initial mor- percent of the mesquites are infested with	re was a tes are		lity rate of amaging inse	<u>ک</u>	ercent for bo bers killed	oth sites. Trees approximately 25 m	on the l mesquite	larger site Ptrees. No) percent for both sites. Trees on the larger site range in size from 2-12 feet. Fifty (50) Gophers killed approximately 25 mesquite trees. No additional data on survivorship available.	Fifty (50) hip available.
9 Palo Verde Oxbow-2 1983	1983	Murphy	BLM	Cottorwood, Willow 4 ac. Honey Meschifte	4 ac.	405 ft.	Yes	\$ 6,800	Dredge spoil/sand	Rooted Starts (12-24")
s/COMPAILS: Thi of 1984), approx is and small cot	rty (30) immately tonwoods	percent of the 200 willow trees remain from the	trees were s germinated e original p	STATUS/COMMENTS: Thirry (30) percent of the trees were killed immediately after planting due to the urusually h (spring 1984), approximately 200 willow trees germinated naturally on the site. Arrowweed eventually proliferat willows and small cottonwoods remain from the original planting <u>or</u> the natural germination after the 1983 flood.	after plantin ite. Arrowwe ral germinati	ng due to the unus sed eventually pro ion after the 1983	ually hi liferate flood.	igh floods o ed on the si	SIATUS/COMMENTS: Thirty (30) percent of the trees were killed immediately after planting due to the urusually high floods of the summer of 1983. After the flood (spring 1984), approximately 200 willow trees germinated naturally on the site. Arrowweed eventually proliferated on the site, dominating the area. Today only a few willows and small cottonwoods remain from the original planting <u>or</u> the natural germination after the 1983 flood.	the flood ay only a few
10 Palo Verde Oxbow-3 1986 (Experimental	1986	Murphy	USBR	Screwbean and Honey Mesquite	1.5 ac.	3-5 ft.	Yes	007 \$	Dredge spoil/sand	Seed broadcast
NTS: ciate	ee one-h th memme		were cleared mage and set	s were cleared and seeded. The 30 surviving trees were on the plot (damage and settling dredge spoil covering and suffocating the plants.	D surviving t sovering and	trees were on the suffocating the p	plot whe lents.	ere trees we	The 30 surviving trees were on the plot where trees were individually fenced from rabbits. spoil covering and suffocating the plants.	abbits. Mortal-
11 Cibola Refuge (Experimental seeding)	1986	Murphy	USBR	Quailbush, Money Mesquite, Screw- bean Mesquite, Blue Pain Verde	8 20x30 ft. plots	4 ft.	Yes	\$ 1,100	Dense clay Salinity range equals 6,000-60,000 ppm	Seed broadcast
STATUS/COMPENTS: Quailbush is growing well quite is doing better than honey mesquite.	ilbush i than ho	1.1	Rabbits ha There are no	Rabbits have dug under the fences erected on all plots an There are now six to 24 surviving mesquite trees per plot.	nces erected ng mesquite t	on all plots and i rees per plot. No	have sub one of t	osequently o the palo ver	Rabbits have dug under the fences erected on all plots and have subsequently damaged all mesquite trees. S were are now six to 24 surviving mesquite trees per plot. None of the palo verde sprouts survived.	Screwbean mes-
12 Cibola Refuge	1978	Anderson and Ohmart, 1982	USBR/AO	Cottorwood, Honey Mesquite, Villow, Bline Dalo Verde	50 ac.	Unknown	Yes	\$190,000	Dense soil Salinity range equals 500-90,000 pom	1-gallon
STATUS/COMENTS: Sur	viving c	ottonwood trees	are now in	Surviving cottonwood trees are now in excess of 20 feet and the willow trees are in excess of 20 feet.	nd the willow	i trees are in exc	ess of 2	i i	The quailbush and <u>Suaeda</u> are 15-20 feet tall.	i-20 feet tall.

CDFF - California Dept. of Fish and Game CWL - C. W. Cloud FMTF - Fort McDowell Tribal Farm MLS - Montane Lawn Service ALC - Anderson Landscape and Construction Co. AO - Anderson and Ohmart (ASU) BIA - Bureau of Indian Affairs BLM - Bureau of Land Management

SCS - Soil Conservation Service USBR - U.S. Bureau of Reclamation USFWS - Fish and Wildlife Service

* Bureau of Land Management (BLM) ** Per surviving tree. *** Some labor costs not included. **** Soil Conservation Service (SCS)

364

Table 1 (Con't)

.

:

.

1. 4. (**

> ч.: . .

,

LOCATION	DATE	SOURCE	AGENCY*	RIPARIAN SPECIES	AREA	DEPTH TO MATER	IRRIG.	APPROKIMATE COST	SUBSTRATE	PLAFFING
13 Cibola Refuge Dredge Spoils	1977-78	1977-78 Anderson and Ohmart, 1982	USBR/AO	Cottonwood, Willow 70 ac. Honey Mesquite		9-14 ft.	Yes	\$276,000	Dredge spoil	Rooted cuttings
STATUS/COMENTS: The by late 1987 all the I The reason for the moi	initial villous rtalitie	SIAUS/COMMENTS: The initial success of this pro by late 1987 all the willows were dead or dying. The reason for the mortalities is not known.	s project was ing. Many of	s evidenced by trees f the cottonwoods we	s reaching hei sre moribund.	ights in excess of Palo verdes, mes	40 feel quites,	t. Presentl and quailbu	this project was evidenced by trees reaching heights in excess of 40 feet. Presently, the growth has stopped and stabilized and dying. Many of the cottonwoods were moribund. Palo verdes, mesquites, and quailbush are apparently still health and growing. wm.	d stabilized and th and growing.
14 Mittry Lake	1986	Murphy, 1988	USBR/ALC	Cottorwood, Willow Screwbean Mesquite Honey Mesquite, Quailbush, Blue Palo Verde, Wolf- berry	57 BC.	6-14 ft.	Yes	000'727\$	Heterogeneous-sand, rock, gravel, silts, and clay	Trees 1-gallon (12-24") Shrubs
STATUS/COMENTS: Over these were replaced. are more vigorous that beaver was caught, ins	rall sur Present 1 honey, tect (ps)	Overall survival of the ve ed. Present growth varies than honey, the former rea , insect (psyllids) damage	getation was widely betwee ching five fe to some honey	vegetation was initially over 90 percent. s widely between species. Cottonwood have eaching five feet in height. Deer browsir le to some honey mesquites has occurred, ar	bercent. Almo wood have show browsing has irred, and rab	sst all the palove on the most growth i destroyed most o bit browsing on t	trole and , some l of the wi the honey	wolfberry d having reach illows, dama y mesquite a	STATUS/COMMENTS: Overall survival of the vegetation was initially over 90 percent. Almost all the palowerde and wolfberry died immediately after planting, however these were replaced. Present growth varies widely between species. Cottonwood have shown the most growth, some having reached eight feet in height. Screakean mesquite are more vigorous than honey, the former reaching five feet in height. Deer browsing has destroyed most of the willows, damage to cottonwoods was extensive until the beaver was caught, insect (psyllids) damage to some honey mesquites has occurred, and rabbit browsing on the honey mesquite and qualibush is extensive.	ng, however rewbean mesquite ive until the
15 Fortuma Wash Fishing Pond	1985	Murphy, 1988	USBR/CMC	Cottorwood, Willow 8 ac. Mesquite	8 ac.	10-11 ft.	Yes	\$ 60,000	Sand with underlying clay	Poles and 1-gallon (12-24")
STATUS/COMMENTS: Irrigated poles have not grown much.	igated ti nuch. Sc	trees have grown well and most a Some beaver damage has occurred.	well and mos ge has occurr	it are in excess of ed.	five feet tal	l; some of the wi		ttings have	STATUS/COMPENTS: Irrigated trees have grown well and most are in excess of five feet tall; some of the willow cuttings have exceeded ten feet in height. Poles have not grown much. Some beaver damage has occurred.	
	1986	Murphy, 1988	USBR/MLS	a) 103 Honey Hesquite/ac., 5 Cottonwood/ac 5 willows/ac. b) Honey Mesquite	a) 109 ac. b) 30 ac.	a) 6- 8 ft. b) 10-14 ft.	Yes	\$ 400,000	Fine sandy soil	1-gallon (6-36")
STATUS/COMMENTS: Survival of sites A and mesquites are approximately four to six f	rival of mately fo	sites A and B rur to six feet	are approxima in height, ⊌	STATUS/COMMENTS: Survival of sites A and B are approximately 37 and 85 percent, respectively. Mortalities are asso mesquites are approximately four to six feet in height, while some cottorwood and willows are in excess of six feet.	ent, respecting and willows	vely. Mortalitie are in excess of	sarea: sixfee	ssociated wi et.	Mortalities are associated with gopher and insect (psyllid) damage. n excess of six feet.	1) damage. The
17 Fort McDowell	1986	Murphy, 1988	SCS/FWS/BIA USBR/FMTF	SCS/FWS/BIA Cottorwood, Willow W/A USBR/FMIF		1-5 ft.	2 2	\$ 2,000**	2,000** Sand and cobbles	York poles (4-10" diam.)
STATUS/COMENTS: Of 7 water table.	1 trees	Of 71 trees originally plan	nted, approxi	planted, approximately 26 trees were still alive in late 1987.	e still alive		ortaliti	les were ass	Mortalities were associated with flooding and/or a dropping	a dropping

সংস্থা জ্বস্থ

机合金

SCS - Soil Conservation Service USBR - U.S. Bureau of Reclamation USFWS - Fish and Wildlife Service CDFF - California Dept. of Fish and Game CML - C. W. Cloud FMTF - Fort McDowell Tribal Farm MLS - Montana Lawn Service ALC - Anderson Landscape and Construction Co. AO - Anderson and Ohmart (ASU) BIA - Bureau of Indian Affairs BLM - Bureau of Land Management * Bureau of Land Management (BLM) ** Per surviving tree. *** Some Labor costs not included. **** Soil Conservation Service (SCS)

.

PRECONSTRUCTION CONSIDERATIONS

A key factor in assuring success of revegetation is matching physiological requirements of the selected plant species to the environmental conditions of the planting site. Considerations in site selection should include soil salinity and type, depth to water table, and probability of prolonged or heavy flooding. For example, in areas where soil moisture availability is limited, drought tolerant species such as mesquite and paloverde will have much greater probability of survival than will species such as cottonwood and willow. Virtually any species can be forced into unsuitable areas if appropriate modifications to soil conditions and water availability are made, but costs are usually very high and such planted trees may be entirely dependent on artificial irrigation.

Availability of water for at least temporary irrigation is necessary for most revegetation projects regardless of species planted.

CRITICAL ASPECTS OF THE PLAN

Timing

Project timing depends upon the revegetation method used. Most one-gallon plantings and dormant pole plantings have been done in late winter or early spring (February to April). Few tree plantings at other times of year have been attempted, but fall plantings may work. Growth rates of <u>Atriplex</u> planted from seed under similar irrigation regimes did not differ between March and September plantings near Parker, Arizona (Mills and Tress 1988). It appears to be advisable to avoid the hot summer months (June to September) because of extremely high transpiration rates.

Construction Considerations: Contouring, Slopes, Elevations, Size

Because typical areas where riparian revegetation efforts occur are usually relatively flat, contouring and slope are generally not considerations. With proper design, it should be possible to establish riparian trees on slopes if other requirements are met. However, in one study (Mills and Tress 1988), a high percentage of trees planted on 1.5:1 riprapped slopes were lost because of bank instability and failure. Elevation should not be a problem as long as climatic conditions are suitable for the species to be planted. Revegetation efforts of any size are possible, though larger projects tend to be more cost-effective. Irrigation labor costs, which often constitutes the most significant portion of a revegetation budget, is usually relatively independent of the number of trees planted.

Hydrology and Irrigation

Depth to water table is a critical factor for most revegetation efforts. For most projects, the idea is to get the roots to the water table so that trees are independent of irrigation or rainfall. The time it takes for trees to reach the water table depends on soil conditions, depth to water table, and amount of irrigation. For most projects so far, the water table has been at 6 to 14 feet and most trees appear to have reached groundwater in the first or second growing season. In one current project (Mills and Tress 1988) where the water table is between 25 and 30 feet, watering has been done for nearly two growing seasons and most trees do not appear to have made it to the water table though most are large and healthy. In some cases, it is easy to determine when a tree has reached the water table simply by observing its growth. Trees become much greener and grow faster after they appear to have reached the water table. It may be necessary to decrease irrigation and closely monitor tree condition to determine when trees are "independent". A neutron probe, which measures soil water content, used in PVC vertical access tubes buried to the water table is a useful device for determining how deep irrigation water and tree roots have gone (see Mills and Tress 1988).

One unresolved issue involving irrigation is its timing and amount. One school of thought, which appears to us the most reasonable, is to give the trees an overabundance of water so that the soil is saturated to the water table nearly constantly. Another school of thought is that trees should be watered less frequently and stressed to some degree to encourage deeper root growth.

In situations where it is not possible or desirable to force roots to the water table, such as trees planted along golf courses or other irrigated areas, rate of tree growth and wildlife value is generally proportional to the amount of irrigation water provided.

Dormant pole cuttings must be placed in wet soil. In most cases, pole cuttings are used where the water table is less than three or four feet below the surface, though poles have been planted in areas with water tables 8 to 12 feet below the surface (Mills and Tress 1988). Twenty-seven of 40 (67.5 percent) cottonwood and willow poles planted where the water table was eight feet survived and grew, but only 6 of 10 cottonwoods and none of 10 willows at 12 feet survived the first four months, though all leafed out initially (Mills and Tress 1980).

Effects of rapidly rising and dropping water tables on planted trees and dormant poles are unknown, but may significantly reduce the success of revegetation efforts. Water levels along parts of the Lower Colorado River have varied by more than 10 feet during the last several years and may vary by more than two feet on a daily basis. The alternate drying and flooding of roots caused by fluctuating water tables may cause stress that results in slow growth rates, susceptibility to disease or insect predation, or death.

Substrate

Along the Colorado River, soil condition and texture have been shown to be critical for successful revegetation (Anderson and Ohmart 1982). High salinity reduces the chances of survival for many species (saltbush and screwbean mesquite appear to be most tolerant). Areas with very high salinities should be avoided. Moderate salinities can be lessened to some degree by leaching before planting and during irrigation. However, long-term effects of moderate salinities, which will increase as infrequent rains wash salts back around planted trees, are unknown. In areas of very low rainfall and especially when trees are planted in upland areas, soils should be tested for salinity before planting. In areas where cottonwoods, willows, and mesquites already occur, soils probably do not need to be tested.

Heavy clay content or clay lenses in the soil also may prevent successful revegetation. Clay prevents irrigated water from reaching the water table; irrigation water moves laterally and not down. Though trees may grow large and appear healthy as long as they are irrigated, they will die if irrigation is stopped. Soil augering has been shown to be critical for successful revegetation to break up clay lenses and insure downward water movement. Vertical holes at least 15 inches in diameter should be augered to the water table before trees are planted. A selfcleaning auger, which mixes soil more thoroughly, works best.

Type of Plant Material. Source. Handling

Most large revegetation efforts have used rooted one-gallon plants grown from cuttings (Table 1). In most cases, these one-gallon plants have been obtained from nurseries in Phoenix, Arizona, such as Mountain State Nurseries. Cottonwoods and willows are grown from plant cuttings from the general planting area (preferably as close as possible) which are taken the previous fall. These plants are usually available only in early spring. Mesquites. paloverdes, and shrubs are grown from seed and, like cuttings, must be ordered in advance. Plants should be transported in closed vehicles to prevent wind damage. When it is necessary to store unplanted trees on site, they should be kept in covered nurseries and watered daily. It is generally better to plant them as soon as possible after reaching the site.

Though we are aware of no cases where transplanted mature trees have been used for mitigation, such trees have been used for revegetation and might be considered for some mitigation projects. These trees are often salvaged from construction sites and are currently available or can be special-ordered from a number of commercial nurseries in Phoenix and Tucson. The advantage of using mature trees is that mitigation for lost vegetation, and much wildlife, is almost instantaneous. It is not necessary to wait several years for planted trees to reach maturity. These trees are very expensive, however, and their use appears to be most warranted in special situations where instant replacement is desirable. Use of salvaged trees is most reasonable for slower-growing species such as mesquite or paloverde; use of salvaged rapidlygrowing species such as cottonwood or willow rarely appears to be warranted.

To maximize adaptability to the planting site and reduce possible genetic contamination, dormant pole cuttings (York, in Johnson et al. 1985) should be taken from the nearest available source. Small numbers of poles are usually fairly easy to obtain, but large projects may have difficulty locating large numbers. The ideal source for pole cuttings is from dense even-aged stands three to five years old. These trees are very straight and have few branches; poles 10 to 20 feet long are easily obtained. Taking every fifth or tenth tree in such stands also does negligible damage to the source area; remaining trees quickly fill in gaps. One of the best sources along the Lower Colorado River is the Bill Williams unit of Lake Havasu National Wildlife Refuge. Hundreds of cottonwoods and thousands of willows are available and refuge personnel have allowed some harvesting.

Though dormant poles greater than six inches in diameter are often recommended, our experience has shown that almost any size works if poles are protected from rodents and rabbits. No differences in survival between poles with two and three inch diameters and those with five and six inch diameters was found in one study where 40 poles were planted (Mills and Tress 1988). Non-dormant poles also appear to work if all branches and leaves are stripped off prior to planting. Along the Lower Colorado cottonwoods and willows are "dormant" for only about two weeks in some winters.

Dormant poles can be transported uncovered for short distances, but should be stored in water if kept more than 12 hours before planting. Treating poles with a fungicide or rooting hormone is desirable.

Native seeds are available from a variety of commercial sources in Phoenix and Tucson.

One-gallon cuttings and dormant poles of cottonwoods and willows should be fenced if beavers are present in the planting area. Entire projects have been lost to beavers. A 2x4 inch welded wire mesh fence four feet high around each tree appears to be necessary for complete protection. In some cases a fence around an entire project is adequate, but fencing each tree separately, though sometimes more expensive, appears to be the best long-term strategy. In areas with beavers, trees will need protection for their entire lives; cottonwoods with trunks more than two feet in diameter have been felled by beavers. Because trees do not outgrow their vulnerability to beaver predation, beaver control measures, such as trapping, will provide only a temporary solution to this problem. In some areas, deer are serious willow predators; no entirely successful solution to this problem has been developed.

One-gallon mesquites and paloverdes should be fenced with 18 inch high chicken wire for protection from rodents and rabbits. Screwbean mesquite appears to be largely immune to rabbit attack.

Competing herbaceous plants, especially Bermuda grass (<u>Cynodon dactylon</u>) and Russian thistle (<u>Salsola kali</u>), significantly reduce tree growth and can result in project failure. Weeding of tree wells is necessary, however, only in some cases.

Reintroduction of Fauna

No reintroduction of fauna has been done in conjunction with revegetation efforts and does not appear to be necessary.

Buffers, Protective Structures

Unless planting sites are extremely remote, they should be adequately fenced to keep out offroad vehicles. Fencing may also be necessary to keep livestock from feeding on planted trees. Fences must be monitored and maintained. In some areas it may be wise to leave a cleared fire break around planting sites or plant in patches to prevent total loss from a single wildfire. Irrigation pumps left on site eventually are stolen; it is best to use portable pumps carried to and from the site.

Long-term Management

This appears to be the most critical element for revegetation success. Many past projects have suffered from virtual abandonment'after planting. In many cases, the immediate causes of failure could have been easily eliminated if someone had been aware of them and taken corrective action. Agency attitudes on many early projects appeared to assume all that was required was to plant trees; whether or not they survived did not appear to matter. Some projects were "cook-booked"; trees were planted, watered for some predetermined number of months on some specified schedule, and then abandoned. Planting techniques and watering regimes developed at one site were applied to other sites without regard to differences in soils, water tables, beavers, etc. Fixed plans and techniques were drawn up ahead of time that allowed little flexibility in dealing with unanticipated problems. Over the last year, encouraging changes have been occurring. Many agencies have shown more flexibility and a greater commitment to successful projects.

MONITORING

Monitoring is a critical element of revegetation projects that, as pointed out above, has been largely missing from past efforts. Management plans with budgets large enough to handle significant changes, such as an additional year of irrigation, should be an essential part of any revegetation plan.

WHAT AND HOW TO MONITOR

Monitoring should occur throughout the "construction phase" of the revegetation project, and beyond. During the planting and irrigation phase for one-gallon tree plantings, monitoring should concentrate on the health of the trees and the depth of soil saturation and root growth. Health of trees is best assessed by an experienced person who can gain much information simply

by inspecting trees and noting leaf color, presence of salt burn, relative growth rate, etc. Frequent measurements of tree growth are not necessary but should probably be made once a year for the first two or three years, and then perhaps every five or so years, as long as no major problems are detected. Because of their apparent relationship to wildlife value, some direct measure or index of vegetation biomass or volume appears to be the most meaningful measurement to make. For even-aged trees, we have found that a simple linear measurement such as height or radius often correlates closely with volume. In these cases, the simpler measurement provides nearly as much information but at a much cheaper cost. Basal diameter has not correlated well with volume in our studies. Depth of water penetration and root depth are best done with a neutron probe.

 \mathbf{b}

Pole cuttings simply require inspection and possibly replacement of dead ones.

All planting sites should be monitored for damage caused by rodents and rabbits, and for weed problems. Appropriate actions should be taken when necessary.

Where some "currency" has been chosen to measure "wildlife value", the currency should also be monitored. In some lower Colorado River projects (e.g., James Montgomery Engineers 1986), breeding and winter bird densities have been chosen as a currency. Estimates made during growth of plants can then be compared to conditions before planting to see if predicted increases in wildlife value are being realized. A variety of useful techniques are available for measuring wildlife. Specifics will depend on the exact nature of the site and the experience of the people involved. The most important considerations are an examination of the assumptions upon which sampling techniques are based and use of the same technique throughout the monitoring period.

MONITORING DURATION

Monitoring the site during the first two or three years appears to be critical, but some monitoring should occur throughout the life of the project. In cases where plantings are done for mitigation, perceived values of planted trees are based on the sizes of trees 10 to 20 years old. The extent of actual mitigation provided will not be known unless trees and wildlife are measured during those years. Monitoring in interim years may simply involve casual visits to look for problems and need not necessarily be detailed.

INTERPRETATION OF RESULTS

Tree measurements are fairly easily interpreted. We have found that total vegetation volume is a fairly simple measurement that correlates well with wildlife value as measured by breeding bird density (Mills and Carothers 1986, Mills et al. 1989). If trees are similar in size and shape (fairly likely in even-aged stands), height and radius measurements may provide a simple index of volume.

If a relatively simple currency, such as bird density, is used for wildlife value, interpretations are again straightforward. More complex currencies involving more wildlife types are more difficult to interpret. Interpretation is made much simpler by clearly defining goals at the beginning of the project.

MID-COURSE CORRECTIONS

The major corrections that may be required in revegetation efforts are changes in watering regimes, strengthening or erecting barriers to wildlife around plantings, and weeding around trees. Experience has shown that the amount of water required, and especially the length of time watering is required, cannot be accurately predicted in advance. Though we do not know what watering regimes are best, it is usually obvious when plants are not getting enough water.

Pole plantings should be monitored for animal damage. Once in the ground, little can be done to save poles from dying from lack of water or flooding.

INFORMATION GAPS AND RESEARCH NEEDS

The creation and restoration of riparian habitats in the Southwest is new and still mostly experimental. Though much useful information has been gained from some projects, others have produced little due to a lack of any analysis or monitoring. Because revegetation projects are so recent, no data on their long-term success are available.

More information is needed for virtually every aspect of revegetation. We especially need to know whether planted trees can survive for more than a few years and if they will reach the sizes expected. Secondarily, we need to know the ranges of various parameters that will work and which are most cost-effective. With careful monitoring and project adaptability, it appears that trees can be successfully grown under a wide variety of conditions, but we do not know whether half as much water would have worked as well.

Specific information needs are listed below:

- 1. Watering regimes. What is the best watering regime for one-gallon trees? Is it best to give them an abundance of water or mildly stress them to encourage root growth? Is it better to water for several days with week intervals or water every other day?
- 2. Soil conditions. What are the salinity tolerances and limits for each plant species? Will increases in salinity around irrigated trees after irrigation stops prove fatal?

- What are the long-term survival rates and 3. growth rates of planted trees?
- Are expected increases in wildlife value 4. ever realized?
- How deep can rooted one-gallon cuttings and 5. dormant poles be planted? What is the best time of year to plant?

.

LITERATURE CITED

- Anderson, B.W. and R.D. Ohmart. 1982. Revegetation for Wildlife Enhancement Along the Lower Colorado River. Report to the Bur. Reclamation, Boulder City, Nevada.
- Benson, L. and R.A. Darrow. 1981. Trees and Shrubs of the Southwestern Deserts. Univ. Ariz. Press, Tucson.
- Brown, D.E. (Ed.). 1982. Biotic communities of the American Southwest--United States and Mexico. Desert Plants 4:1-342.
- Brown, D.E., C.H. Lowe, and C.P. Pase. 1979. A digitized classification system for the biotic communities of North America, with community (series) and association examples for the Southwest. J. Ariz.-Nev. Acad. Sci. 14:1-16.
- Carothers, S.W., R.R. Johnson, and S.W. Aitchison. 1974. Population structure and social organization in southwestern riparian birds. Amer. Zool. 14:97-108.
- Cowardin, L.M., V. Carter, F.C. Golet, and E.T. LaRoe. 1979. Classification of Wetlands and Deepwater Habitats of the United States. U.S. Fish and Wildl. Serv. FWS/OBS-79/31, Washington, D.C.
- James M. Montgomery Engineers. 1986. Mittry Lake Revegetation Area 1 Final Master Plan and Design Report. Report to Bur. of Reclamation, Boulder City, Nevada.
- Johnson, R.R. and S.W. Carothers. 1982. Riparian Habitat and Recreation: Interrelationships and Impacts in the Southwest and Rocky Mountain Region. Eisenhower Consortium Bull. 12. Rocky Mt. For. and Range Exper. Sta., U.S. Dept. Agric. For. Serv., Ft. Collins, Colorado.
- Johnson, R.R., S.W. Carothers, and J.M. Simpson. 1984. A riparian classification system, p. 375-382. In R.E. Warner and K.M. Hendrix (Eds.), California riparian systems. Univ. Calif. Press, Berkeley, Cal.
- Johnson, R.R. and D.A. Jones, (Tech. Coords.). 1977. Importance, Preservation and Management of Riparian Habitat. U.S. Dept. Agric. For. Serv. Gen. Tech. Rept. RM-43, Rocky Mtn. For. and Range Exp. Sta., Ft. Collins, Colorado.
- Johnson, R.R. and C.H. Lowe. 1985. On the development of riparian ecology, p. 112-116. In R.R. Johnson, C.D. Ziebell, D.R. Patton, P.F. Ffolloitt, and R.H. Hamre, (Tech. Coords.). Riparian Ecosystems and Their

- 6. Which planting techniques (e.g., rooted onegallon tree cuttings, dormant poles, or seeding) are most cost-effective and under what conditions?
- 7. How much variation in water table level can planted trees tolerate?

Management: Reconciling Conflicting Uses. U.S. Dept. Agric. For. Serv. Gen. Tech. Rep. RM-120. Ft. Collins, Colorado.

- Johnson, R.R. and J.F. McCormick, (Tech. Coords.). 1979. Strategies for Protection and Management of Floodplain Wetlands and Other Riparian Ecosystems. Proc. of Symp. U.S. Dept. Agric. For. Serv. Gen. Tech. Rpt. WO-12, Washington, D.C.
- Johnson, R.R., C.D. Ziebell, D.R. Patton, P.F. Ffolloitt, and R.H. Hamre, (Tech. Coords.). 1985. Riparian Ecosystems and Their Management: Reconciling Conflicting Uses. U.S. Dept. Agric. For. Serv. Gen. Tech. Rep. RM-120. Ft. Collins, Colorado.
- McNatt, R.M., R.J. Hallock, and A.W. Anderson. 1980. RiparianHabitat and Instream Flow Studies. Lower Verde River: Fort McDowell Reservation, Arizona, June 1980. Riparian Habitat Analysis Group. U.S. Fish and Wildlife Service, Region 2. Albuquerque, New Mexico.
- Mills, G.S. and S.W. Carothers. 1986. Bird populations in Arizona residential developments, p. 122-127. In K. Stenberg and W.W. Shaw (Eds.), Wildlife Conservation and New Residential Developments; Proceedings of a National Symposium on Urban Wildlife. School of Renewable Natural Resources, Univ. of Ariz., Tucson.
- Mills, G.S., J.B. Dunning, and J.M. Bates. 1989. Effects of urbanization on breeding bird community structure in the Southwestern desert. Condor 91:416-428
- Mills, G.S. and J.A. Tress, Jr. 1988. Terrestrial Écology of Lower Colorado River Bankline Modifications. Draft report to U.S. Bureau of Reclamation, Boulder City, Nevada.
- Mitsch, W.J., C.L. Dorge, and J.R. Weimhoff. 1977. Forested Wetlands for Water Resource Management in Southern Illinois. Res. Rep. 132. Illinois Water Res. Center, Univ. of Ill., Urbana.
- Murphy, S.K. 1988. Documentation of Revegetation Efforts in the Lower Colorado Region. Draft report, U.S. Bureau of Reclamation, Boulder City, Nevada.
- Ohmart, R.D. and B.W. Anderson. 1982. North American desert riparian ecosystems, p. 433-479. In G.L. Bender (Ed.), Reference Handbook on the Deserts of North America. Greenwood Press, Westport, Connecticut.

- Platts, W.S. and R.L. Nelson. 1985. Stream habitat and fisheries response to livestock grazing and instream improvement structures, Big Creek, Utah. J. Soil and <u>Water Conser.</u> 40:374-379.
- Platts, W.S. and J.N. Rinne. 1985. Riparian and stream enhancement management and research in the Rocky Mountains. North Amer. Jour. of Fish. and <u>Manag.</u> 2:115-125.
- Stamp, N.E. 1978. Breeding birds of riparian woodland in south central Arizona. <u>Condor</u> 80:64-71.
- Sublette, W.J. and W.E. Martin. 1975. Outdoor Recreation in the Salt-Verde Basin of Central Arizona: Demand and Value. Univ. of Ariz. Exp. Sta. Tech. Bull. 218.
- Szaro, R.C. 1980. Factors influencing bird populations in southwestern riparian forests, p. 404-418. In R.M. DeGraf (Tech. Coord.), Workshop Proceedings: Management of Western Forests and Grasslands for Nongame Birds. U.S. For. Serv. Gen. Tech. Rep. INT-86. Ogden, Utah.
- Warner, R.E. and K.M. Hendrix (Eds.). 1984. California Riparian Systems. Univ. of Calif. Press, Berkeley, California.

APPENDIX I: RESTORATION TECHNIQUES

ONE-GALLON TREES

Nursery-grown rooted cuttings of cottonwood and willow twigs are planted in holes (preferably 15 inches in diameter) augered to the water table. An irrigation system is set up and holes are prewatered to leach salts and wet the soil profile. Trees are planted in wells of appropriate sizes and watered until roots reach the water table. The amount and timing of watering depends on the soil, weather, and depth to water table. For most projects, watering has been required for 5 to 20 months. Trees should be protected with wire fences and tree wells weeded if necessary.

DORMANT POLES

Cottonwood and willow poles 4 to 20 feet long are cut from dormant living trees. Bases are scored with an axe and dipped in a fungicide/hormone solution (such as Dip-N-Grow). Poles are buried to the water table or wet soil (an auger is best where the water table is deep). Poles should be fenced in areas where beavers are present. This technique also works with nondormant poles from which all leaves have been removed.

SEEDS

Planting seeds has been tried in plots on flat and sloping ground. Honey mesquite and screwbean mesquite are the primary species used so far. No results are yet available but rabbits have preyed heavily on seedlings in some areas and success on sloping ground appears to be minimal. Seedings of saltbush, especially quailbush (<u>Atriplex lentiformis</u>) have been very successful along the Lower Colorado River. Growth rates are proportional to the amount of irrigation.

MATURE PLANT SALVAGE

Mature trees of any size can be boxed and moved. This technique has been used so far to salvage trees from areas to be developed. No creation or restoration projects have been tried but in some cases this technique may be useful. Its main drawback is high cost (\$500 to \$1000/tree). Before digging, plants are pruned by more than half to reduce transpiration area. Trenches are dug along the sides of the tree and a box is constructed around the root ball. Plants are watered for about two weeks (45 gal/day), after which any taproots are cut and a bottom is placed on the box. Plants can then be moved to a nursery where they can be kept indefinitely (at expense) until they can be replanted at desired locations. Planted trees must be watered for an indefinite period. If the water table is close to the surface and not greatly fluctuating, irrigation can be discontinued after some time period. Success rate averages over 90 percent, regardless of tree size. Species transplanted have included mesquite, paloverde, ironwood, elderberry, ash, desert willow, acacia, hack-berry, and various shrubs.

APPENDIX II: PROJECT PROFILES

The Bureau of Reclamation is currently preparing a summary of revegetation projects along the Lower Colorado River that will include information on project size, numbers of plants, success, costs, etc. For a number of these projects, many details are not available. This summary is currently in draft form (Murphy 1988) and will not be available for general release for several months.

DREDGE SPOILS--ANDERSON AND OHMART 1982

This project was the first major revegetation effort in the Southwest, with trees planted in 1977-79. The project includes two planting sites along the California side of the Colorado River near Parker, Arizona. Trees were planted on 30 ha of dredge spoil that supported no existing vegetation and on a 20 ha area that supported some saltcedars and willows.

These plantings were largely experimental and designed to evaluate effects of soil augering, soil type and irrigation regimes on survival and growth rates of planted trees. Many trees established as controls died. Two thousand trees were planted at each site at an approximate cost per planted tree of \$138 and \$99 at the two sites, respectively. Water table at the sites ranged from 7 to 15 feet.

Important parameters for tree survival and growth identified during the study included soil salinity and type, effects of augering, and weeding and rodent problems.

Many trees planted in augered holes on dredge spoils are alive today, though most willows and many cottonwoods are moribund. Some evidence suggests that fluctuating water levels may be a problem. When the water table is high for extended periods of time, many roots may drown. When water tables drop roots must regrow to remain in moist soil. Virtually all the trees planted at the 20 ha site have died. Primary cause of death appears to have been lack of water caused by improper irrigation and heavy clay soils.

MITTRY LAKE

A total of 5,594 one-gallon trees (3,376 cottonwood, 408 willow, 733 honey mesquite, 366 screwbean mesquite, 711 paloverdes) were planted on about 57 acres of desert scrub along Mittry Lake, near Yuma, Arizona, in spring 1986. Planting was done in seven areas where the water table ranged from 6 to 14 feet. This project was a substitute for a portion of the mitigation required for the Yuma desalinization plant, which was expected to reduce riverine habitat and riparian vegetation downstream. The cost of planting and the first year of irrigation (March to September) was about \$450,000 (about \$75 per tree - some shrubs were also planted). This cost does not include project research and design which was done under a separate contract. At present, most trees are alive and appear to be healthy, though some have been lost to rabbits, beavers, and deer. Irrigation was terminated in September of the first year, despite recommendations by design consultants that it be extended through October. Though it was anticipated that irrigation would be required for only one growing season, irrigation was required the next growing season as well. A monitoring program for both tree growth and wildlife use was begun in 1987.

BANKLINE

Three hundred and three one-gallon cottonwoods and willows were planted on about two acres in March 1986 along riprapped banklines of the Lower Colorado River near Parker, Arizona. The water table at this site was 25 feet when trees were planted, but had dropped to about 30 feet by the beginning of the second year. The primary purpose of these plantings was to experimentally develop a low-cost method to revegetate riprapped bankline habitats with the condition that "at least some trees should survive". As the project continued, tree survival became a major goal. Onethird of the trees were planted in augered holes behind riprap similar to those at Mittry Lake, one-third were planted on the top edge of riprap, and one-third were planted on the riprap face (half with no soil, half with soil pushed over edge). At the end of the first growing season, all trees behind riprap were alive, 97 of 101 trees on the top edge were alive, and 33 of 101 trees on the riprap face were alive (29 with soil, 1 without). Trees planted behind riprap and on the top edge averaged over 2 m tall with some over 3 m.

Trees were watered through November 1986 and then again from March through December 1987. Most trees did not appear to have reached the water table by the end of 1987, though some appeared to have become independent of irrigation by the end of 1986. Beavers climbed a 20 foot high steep, rocky bank and cut down 26 trees in late summer 1986. Four-foot high welded wire baskets placed around each tree prevented further losses, though beavers continued to prune branches that extended beyond the fences. Most trees that had been cut resprouted, and were only slightly smaller than trees that had not been cut near the end of the second growing season. Cost per tree was about \$150.

One hundred 5-foot long willow pole cuttings were placed in water at the base of the riprap in spring 1986. Many leafed out but all died when the river level dropped later in the year. Sixty 12 to 20 foot dormant pole cuttings were planted in augered holes in spring 1987 at a nearby site where the water table was 8 to 14 feet. Almost every pole leafed out and more than 50 percent were alive and appeared healthy in May 1988. Almost all deaths occurred within the first two months after planting. Cost per pole was about \$30-40.

Though some honey mesquite seeds planted in irrigated plots behind riprap in 1986 sprouted, all had died by October. Honey and screwbean mesquite seeds were also planted on riprap and in plots behind riprap in the spring of 1987. No germination was observed on riprap and only a few of the plants that grew on plots remained in May of 1988.

TREE SALVAGE

In one recent job 240 trees were salvaged from a 13 acre riparian woodland (ca. one-third of the total trees present) in Tucson, Arizona. Success rate was greater than 90 percent. Most of the trees were planted at other development sites, a few were used for on-site landscaping, and more than 100 trees are being maintained in a nursery more than two years after having been dug. Cost of salvaged trees is high and currently ranges from about \$50 to \$80 per basal diameter inch to box and remove with an additional 40 percent of this cost required to replant and maintain in a nursery. Salvage is limited by soil, which must hold together when trees are boxed, and accessibility by heavy equipment.

BLM SAFFORD DISTRICT

The Safford District of the Bureau of Land Management has planted ca. 10,000 dormant cottonwood and willow poles and "sprigs" and bareroot walnut and sycamore trees in the last seven years. These plantings have been used primarily for habitat enhancement or as general mitigation for long-term habitat losses. Results have varied but no detailed records are available. BLM personnel indicate that success rates are high (> 90 percent) if roots reach the water table. Some trees have been established with drip systems rather than by placing poles or barerooted trees directly in contact with moist soil. Many trees have been planted in cattle exclosures in groups of fewer than 20. Major problems have included predation by rabbits and beavers, salty soils, and floods, which remove trees or drown them. No cost records have been kept but much of the work has been done by volunteer groups.

RESTORATION OF DEGRADED RIVERINE/RIPARIAN HABITAT IN THE GREAT BASIN AND SNAKE RIVER REGIONS

Sherman E. Jensen White Horse Associates

and

William S. Platts Platts Consulting

ABSTRACT. Riverine/riparian habitat (RRH) includes interdependent aquatic (riverine) and streamside (riparian) resources that are valuable for fish and wildlife habitat, flood storage and desynchronization, nutrient cycling and water quality, recreation, and heritage values. RRH includes resources both wetter and drier than stipulated for wetlands. Whereas the "natural or achievable state" of a riparian habitat may be wetland, the "existing state" may be non-wetland because of natural or anthropogenically induced changes in the hydrologic character of RRH.

There are many different types of RRH, each with distinctive structure, function and values. Restoration commonly requires:

- 1. Planning to identify preliminary goals and a general approach.
- 2. Baseline assessments and inventories.
- 3. Designs from which the feasibility of accomplishing goals can be assessed.
- 4. Evaluation to assure compliance with designs.
- 5. Monitoring of variables important to goals and objectives.

The goals, approach and design of restoration projects must be tailored to each type of RRH. Some general elements important to restoration of degraded RRH are:

- 1. Establishment of hydrologic conditions compatible with project goals.
- 2. Efficient handling of soil and substrates in construction.
- 3. Selection and propagation of plants suited to the site and project goals.
- 4. Evaluation of features to enhance habitat for target species.
- 5. Maintenance and control of impacts.
- 6. Scheduling construction to reflect site constraints and goals.

Perhaps the most universally applicable recommendation is "don't fight the river" but, rather, encourage it to work for you.

INTRODUCTION - OVERVIEW

This chapter addresses restoration of degraded riverine/ riparian habitat (RRH) in the Great Basin Hydrographic Region and the Snake River Subregion of the Columbia River

Hydrographic Region. Degraded habitat is that for which the values and beneficial uses have been impaired. The goal of restoration is a less impaired state.

RIVERINE/RIPARIAN ECOSYSTEMS

Riverine/riparian ecosystems are associated with rivers and streams of the western United States. The riverine ecosystem includes nonvegetated substrate and aquatic habitat contained within a channel (Cowardin et al. 1979). The riparian ecosystem is transitional between aquatic and upland habitat and is commonly characterized by hydric vegetation and soil. The riverine/riparian ecosystem (RRE) is the union of these two components. A watershed contains a single RRE that is continuous from headwaters to oceanic or basin sinks.

It is evident that a river is a continuum from headwater to ocean or basin sink. Likewise, the riparian ecosystem associated with a river is a continuum. Changes in the flow of water and sediments at any point along these continua, whether through natural or man-caused impacts, are communicated dynamically throughout the ecosystem. As the ecosystem is contained within a watershed, so must restoration be viewed from a watershed perspective.

The values of riverine and riparian ecosystems are interdependent. Both riverine and riparian ecosystems are essential elements of fish and wildlife habitat; the riparian ecosystem serves to store and desynchronize peak flow conveyed by the riverine ecosystem; the food chain and nutrient cycling of both ecosystems are intertwined; the cultural and heritage values of riverine and riparian ecosystems are intimately linked.

Riverine and riparian ecosystems also function in an integrated fashion. Impoundment, channelization, and diversion in the riverine system can influence the hydrologic qualities of the riparian ecosystem. Similarly, impacts to the riparian ecosystem such as livestock grazing can cause erosion of streambanks and enlargement of channels, thus influencing the functional qualities of the riverine ecosystem. Since the values and function are interdependent, the approach for restoration of riverine and riparian ecosystems must be integrated.

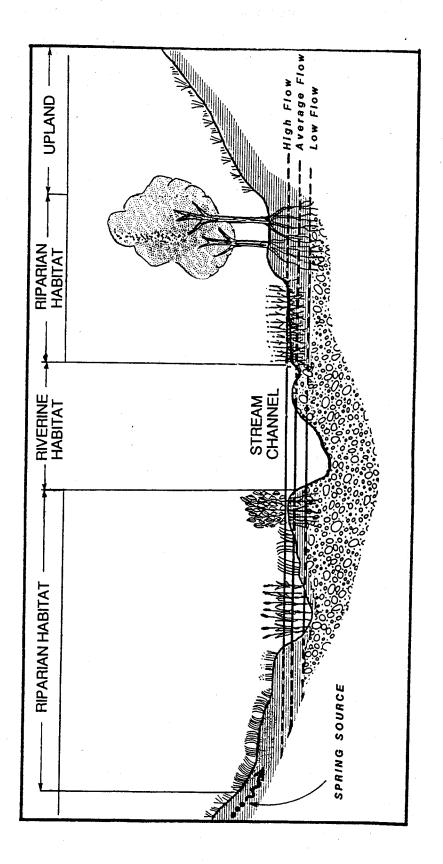
RIVERINE/RIPARIAN HABITAT (RRH)

Riverine/riparian habitat (RRH) is some functional subset of a RRE that includes both riverine and riparian components (see Fig. 1). Given that most streams are less than 2 meters deep, RRH is similar to wetlands as defined by Cowardin et al. (1979) - including permanently flooded aquatic habitat. In contrast to wetland, RRH may include habitat that was historically dominated by hydrophytes but, due to natural or anthropogenically induced impacts, has become colonized by upland vegetation. Upon incision of stream channels, wetland habitat on floodplains may revert to upland vegetation; hydrophytes may recolonize the floodplain if channels aggrade through deposition of sediment. RRH includes not only existing wetland, but also habitats for which the natural or attainable state is wetland. The natural state is that existing prior to or without the influence of man whereas the attainable state is that which could be achieved with best management of the resource.

Riverine habitat includes aquatic habitat and streambars (Fig. 1). Most riparian habitat occurs on floodplains, levees and swales within the valley-bottom. Streambanks are the interface between riverine and riparian habitats. Some riparian habitat is wetland. Wetland can be identified by the prevalence of hydrophytic vegetation, hydric soil, and the frequency and duration of flooding or saturation of the substrate (Sipple 1987). Upland vegetation, sometimes complimented by facultative hydrophytes, is prevalent in other riparian habitat that is not wetland. RRH includes both more hydric and more arid habitats than those defined for wetlands.

Riparian habitat may change between wetland and upland due to natural or anthropogenic causes. For example, incision of stream channels can cause drainage of shallow, alluvial aquifers and subsequent encroachment of upland vegetation onto floodplains that were formerly wetland (Fig. 2). Upon elimination of perturbations, the stream channel may aggrade, causing recharge of shallow aquifers and recolonization of hydrophytic plants. These changes may occur over a few seasons or several decades.

In the manual for identification and delineation of wetlands, Sipple (1987) states that jurisdictional determinations for wetlands which, because of cyclic hydrologic changes, do not have "fixed" boundaries, are an administrative decision beyond the scope of his manual. Similarly, jurisdictional determinations for riparian habitat charac- terized by cyclic hydrologic changes (whether naturally or anthropogenically induced) are beyond the scope of this chapter. We hope that agencies will be influential in restoring not only RRH for which the "existing state" is wetland but also for those which the "natural or attainable" state is wetland.





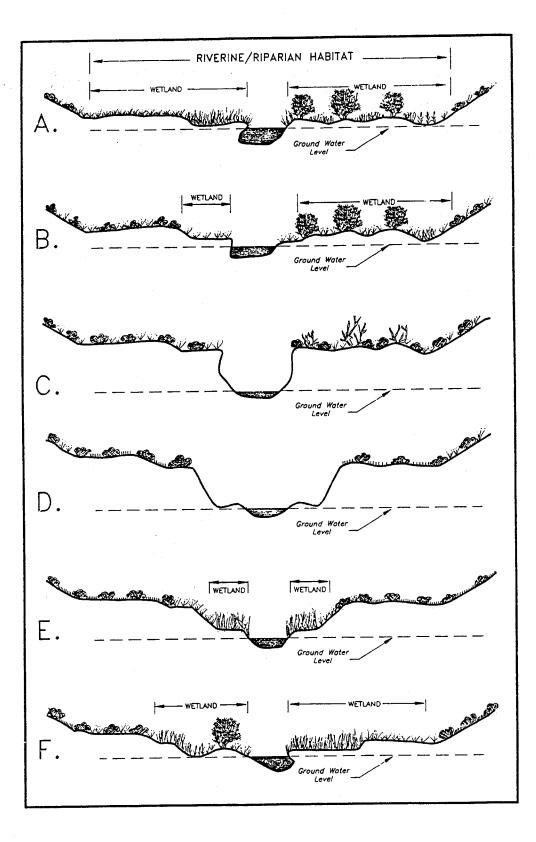


Figure 2. Progression of states in a riverine/riparian habitat and the corresponding changes in the extent of wetland.

CHARACTERIZATION OF RRH

The diversity inherent in RRH precludes any precise description of its characteristics. All RRH functions to transport water and sediments along the elevational gradients of watersheds; however, the manner in which this occurs is influenced by climatic, geologic, geomorphic, soil, and biotic variables, which differ from one location to another. Given that a purpose of restoration is to enhance the functional values and beneficial uses, it is important to recognize the geographical variables that influence the functional characteristics of RRH. As it would be unwise to attempt repair of a car without a basic understanding of how it works, it is unwise to attempt restoration of a RRH without an understanding of its functional characteristics.

The diversity inherent to RRH is apparent at several levels of perspective, ranging from regional to site-specific. A hierarchical format can be used to stratify RRH into successively more homogeneous classes, identified by causal factors influencing their functional characteristics. Bailey (1985, 1983) suggested that such a hierarchical format can be used to recognize several levels of nested ecosystems. At broad levels, ecosystems are identified by regional climatic and structural variables that provide the impetus which drives smaller ecosystems that are identified by geologic and geomorphic variables, which influence still smaller ecosystems identified by biotic attributes. Processes become evident at successively more refined scales that were not apparent at broader levels. Differences in the functional characteristics of RRH will affect the potential, approach and time required for successful restoration. A hierarchical approach can also be used to identify RRH that will behave more-or-less similarly to restoration efforts.

Some hierarchical classes that have been used to identify RRH of more-or-less homogeneous qualities at successively more refined scales are:

- 1. Ecoregion
- 2. Geologic District
- 3. Landtype Association
- 4. Landtype
- 5. Valley-bottom Type
- 6. Landform
- 7. Riverine/Riparian Types

Broad classes (1-5) include RRH of more-or-less homogeneous "natural or

attainable" state (i.e., of similar potential). Refined classes (6-7) are RRH of more-or-less homogeneous "existing state" that may change in response to land and water management.

Ecoregions

Ecoregions are areas of similar land-surface form, potential natural vegetation, land use and soils that are identified at a very broad scale (1:7,500,000) (Omernik 1987). Ecoregions have proved useful in areas of relatively low relief for identifying streams with similar potential to facilitate impact assessments (Hughes and Gammon 1986; Rohm et al. 1987). They have also been used in Ohio for identifying relatively homogeneous stream segments for which attainable water quality can be prescribed (Larsen et al. in review) and for explaining ichthyogeographic, biotic and physiochemical characteristics of streams in Oregon (Hughes et al. 1987; Whittier et al. in review). The variance within ecoregions is not consistent among ecoregions. Functional attributes that influence the manner in which water moves through the terrestrial ecosystem can be used to identify more refined classes of RRH.

<u>Geologic Districts</u>

Geologic districts are distinguished by water-handling characteristics of the rock matrix and weathering products (sediments). Geologic districts can be identified at scales ranging from 1:250,000 to 1:500,000. Differences in the water-handling characteristics may be attributed to the rock matrix, the degree of weathering or the size and character of The size of geologic weathering products. districts varies with the complexity of the geology. In central Idaho, a granitic district covers about 20,000 square km. Extensive areas of basalt cover most of southern Idaho. In northern Nevada, geologic districts are more fragmented and much smaller. Geologic districts yielding an ample supply of relatively fine-textured sediments generally can be restored faster than districts yielding little fine sediment. Differences in drainage density, streamflow regime, morphological character, and fishery values were attributed to geologic districts in the North Fork Humboldt watershed in northern Nevada (Platts et al. 1988b). Geologic districts may also be useful for identifying RRH of relatively homogenous attainable water quality.

Landtype Associations

Landtype associations are areas formed by similar geomorphic processes and can be identified at 1:60,000 to 1:250,000 scale (Werzt and Arnold 1972). Landtype associations have been identified for most Forest Service lands. Some examples of landtype associations are: glaciated lands; fluvial (stream) dissected lands; piedmont (alluvial) valleys; and lacustrine (lake) basins. Landtype associations include RRH of more discrete functional character than Ecoregions or geologic districts. Within a landtype association, RRH is generally restricted to the valley-bottom landtype, which can be identified at 1:24,000 to 1:60,000 scale (ibid.). Valley-bottom landtypes can be further stratified as valley-bottom classes. Valley-bottom classes can be distinguished at 1:12,000 to 1:24,000 scale based on apparent morphological attributes that influence or reflect differences in the manner that water and sediment move through the system. Some examples of valley-bottom classes follow along with discussions of functional attributes influencing restoration.

Glacial Basins--

Glacial basins may include fens or bogs (Fig. 3). The dispersed flow characteristic of these systems favors proliferation of organic material while organic matter decomposition is limited by saturated, anaerobic conditions. The time required for development of deep, organic soils is on a scale of hundreds (or thousands) of years. Organic soils have very high water retention capacity and serve to regulate discharge to streams. Impacts resulting in drainage of organic soils can result in rapid decomposition (mineralization) of organic material and serious impairment of values and functions. Given the length of time required for development of organic soils, it is unlikely that these habitats can be restored in a reasonable timeframe. Plans to mitigate projected impacts to this RRH should be viewed with skepticism.

Glacial (U-shaped) Valleys--

Glacial (U-shaped) valleys (Fig. 4) generally extend considerable distances below cirque The substrate of glacial valleys is basins. commonly very permeable, which allows rapid equilibration of alluvial ground water and streamflow levels (Jensen 1985; Tuhy and Jensen 1982; Jensen and Tuhy 1982). This RRH important for flood storage and is desynchronization, since storage of water high in the basin is essential for reducing flood hazards and for sustaining perennial flow. Impacts tend to be expressed through erosion of streambanks, widening of channels and shallower streams. Extensive streambars and eroding banks are indices of impairment. A drop in stream level may cause a local depression in alluvial groundwater level and succession to more mesic riparian communities streambanks. The drier riparian on communities are less effective in stabilizing streambanks, thus exacerbating erosion. Restoration of this RRH should address impacts to

streambanks and channel morphology prior to addressing the condition of riparian habitat. Features to facilitate sediment deposition upon streambars can be used to promote channel narrowing, increasing stream depth, and succession of more hydric communities with greater inherent stability on streambanks.

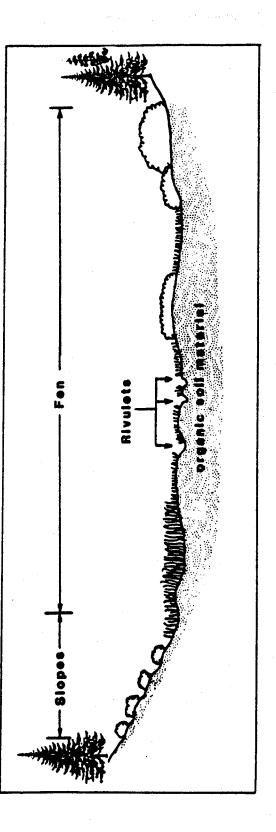
Erosional (V-shaped) Canyons-

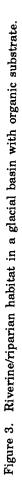
Erosional (V-shaped) canyons (Fig. 5) are associated with steep gradient streams that may be downcutting through consolidated bedrock and/or headcutting toward drainage divides. In areas dominated by hard rocks (e.g., quartzite, limestone, etc.) channel substrate is commonly a jumbled assemblage of angular rock fragments, ranging from gravel to boulder sizes. The lateral extent of the alluvial aquifer is often limited by residual (consolidated) rock forming canyon slopes. Upland habitats may extend down to the edge of stream channels and riparian vegetation may be limited to a narrow band. This RRH conveys surface discharge rapidly and probably is of minimal value for flood control and desynchronization, although it may be of high value to fish and wildlife. Logging of steep canyon slopes commonly results in accelerated erosion and sedimentation to streambeds. Restoration of this RRH may entail slope stabilization and strategies to enhance fish and wildlife habitat.

Depositional (V-shaped) Stream Canyons--

Depositional (V-shaped) stream canyons (Fig. 6) generally occur downstream from erosional (V-shaped) canyons where stream channels are aggrading. Floodplains develop as streams drop their sediment loads and begin to wander across the canyon floors. In depositional stream canyons of northern Nevada, substrates are interbedded layers of gravel and fine (soil-sized) sediment (Platts et al. 1988a). Adverse impacts to this RRH tend to cause incision of streambeds, resulting in drainage of alluvial aquifers and encroachment of upland vegetation onto the floodplain. The higher-and-drier streambanks are more prone to failure. Restoration may entail features to encourage aggradation of the streambed, thus raising alluvial groundwater levels and facilitating stabilization of streambanks by more hydric vegetation. In some areas, streambed aggradation cannot be accomplished unless the impacts causing headcutting and/or reduced flood storage and desynchronization are first addressed.

The preceding examples of RRH are not comprehensive. Preliminary valley-bottom classes have also been identified in intermontaine (piedmont) valleys and lacustrine (lake) basins of the Northern Basin and Range





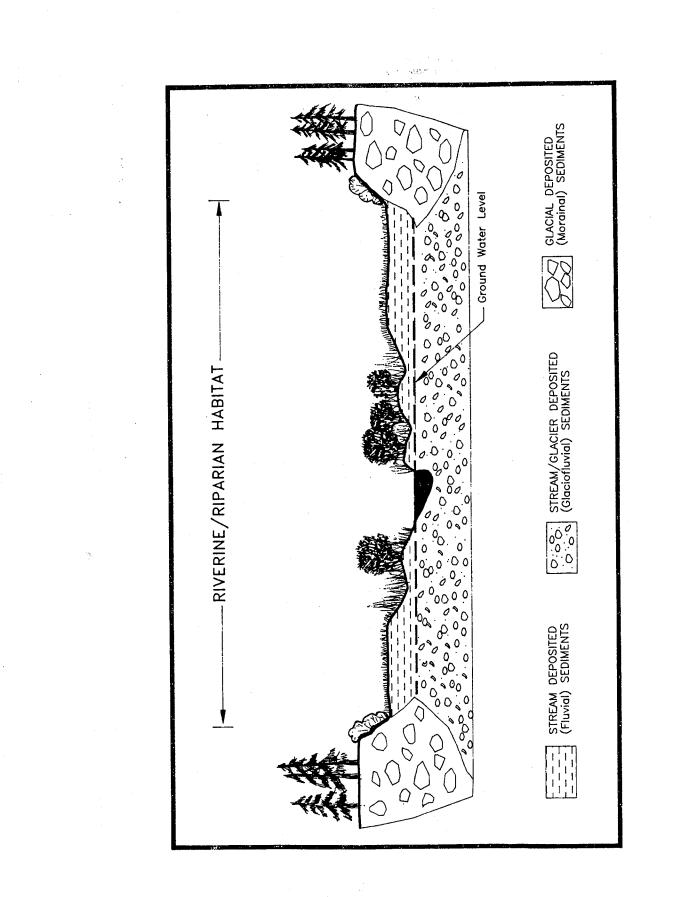


Figure 4. Riverine/riparian habitat in a glacial (U-shaped) valley.




Figure 5. Riverine/riparian habitat in an erosional (V-shaped) stream canyon.




Figure 6. Riverine/riparian habitat in a depositional (V-shaped) stream canyon.

Ecoregion and notch-shaped stream canyons characteristic of the Snake River/High Desert Ecoregion. Harris (in review) found that the distribution of riparian vegetation along the eastern slope of the Sierra-Nevada was associated with geomorphic settings similar to those previously described. Additional landtype associations and valley-bottom types can be identified. RRH of still more discrete functional character can be identified for landforms (e.g., floodplain and levee) that occur within valley-bottom classes. Landforms can usually be identified at 1:2,000 to 1:12,000 scale.

The most homogeneous components of RRH are riverine and riparian types that can usually be identified at scales of 1:2,000 or larger. Rosgen (1985) identified stream types based on gradient, sinuosity, width-depth ratio, substrate, entrenchment, and landform feature. Attributes for identification of stream types are important for assessing fishery habitat. Riparian types can be identified in terms of community physiognomy (e.g., forest, shrub, herbaceous), water regime and/or community types. Water regimes, amended from those developed for description of wetlands (Cowardin et al. 1979), are distinguished by the frequency or duration of flooding and saturation of mineral substrate (Fig. 7). Riparian community types are distinguished by indicator plant species in the overstory and understory strata.

Classifications of riparian community types have been conducted for the Greys River drainage (Norton et al. 1981), the upper Salmon/Middle Fork Salmon Rivers, Idaho (Tuhy and Jensen 1982), the Big Piney Ranger District (Mutz and Graham 1982), the Centennial Mountains and South Fork Salmon River (Mutz and Queiroz 1983), eastern Idaho and western Wyoming (Youngblood et al. 1985), southern Utah (Padgett and Youngblood 1986), Nevada (Padgett and Manning 1988). Similar studies have identified riparian dominance types of Montana (Hansen et al. 1987) and riparian zone associations in southeastern Oregon (Kovalchick 1987). An integrated classification of RRH for the North Fork Humboldt River basin is in preparation (Platts et al. 1988b).

Given the diversity inherent to RRH, the many values for which it is managed, and the myriad of land and water uses that have influenced it to varying degrees, the approach to restoration must be flexible. An understanding of the geographical variables, such as geology and geomorphology, responsible for the distribution of contrasting RRH can be useful for formulating approaches to restoration. This allows identification of RRH that will respond similarly to the same approach and extrapolation of research findings to areas of similar structure and functional character.

GREAT BASINS HYDROGRAPHIC REGION

The Great Basin Hydrographic Region includes most of Nevada, western Utah, and southeastern Oregon, with smaller portions of eastern California and western Wyoming. The region can be further stratified into hydrographic subregions including watersheds of similar hydrographic character (Fig. 8). The hydrographic region includes most of the Northern Basin and Range Ecoregion (Omernik 1987). The watershed also includes portions of the Snake River/High Desert Ecoregion, Wasatch and Uinta Mountains Ecoregion, Eastern Cascades Slopes and Foothills Ecoregion, and the Sierra Nevada Ecoregion.

Contrary to the singular connotation of the term (Great Basin), the region includes over 75 watersheds, each draining to a terminal lake or desert playa. The topography of the Great Basin is characterized by numerous north-south trending ranges separated by broad, nearly level basins. Dutton (1880) likened the pattern of discontinuous subparallel ranges to that of an "army of caterpillars marching to Mexico". These topographic features are important in determining local climate, with higher elevations and windward aspects receiving greater precipitation from the prevailing Pacific storm-tracks, while lee slopes and basins lie in rain shadows. The high mountains of the Sierra-Nevada on the west of the region also produce a rain-shadow extending across the interior of the Great Basin, which is generally semi-arid to arid.

The Great Basin is among the most geologically diverse areas in the United States. The geologic structure was produced by block-faulting of folded and thrust-faulted overlapping geosynclines of Paleozoic and Mesozoic ages (Hunt 1976). Intrusions of igneous rocks and volcanism are also common. Remnants of complex structures are apparent in upthrust block surfaces forming mountain ranges while downthrust block surfaces are covered with alluvial sediments, often to a depth of over 1000 meters. Springs and seeps tend to be most common on the down-dipping flank of mountain ranges.

Most of the major streams of the Great Basin originate in the Sierra-Nevada in the west and

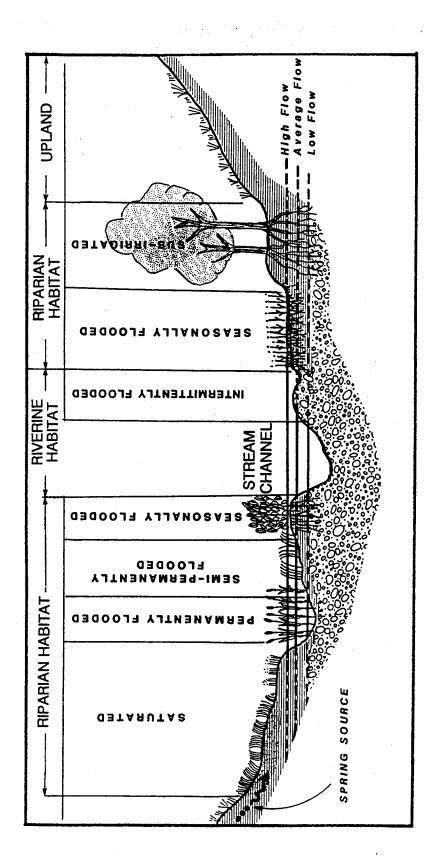


Figure 7. Water regimes associated with riverine/riparian habitat.

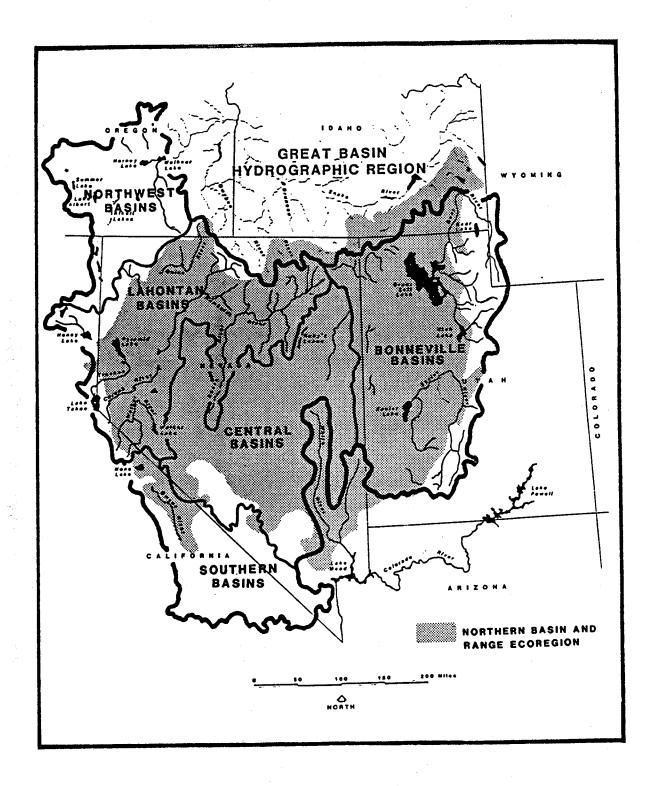


Figure 8. Subregions of the Great Basin Hydrographic Region and their relationship to the Northern Basin and Range Ecoregion (Omernik 1986).

the Wasatch Mountains in the east. The Humboldt River is the only major stream rising within the interior of the Great Basin. A typical major stream arises in glacial basins along watershed divides, flow through glaciated (U-shaped) valleys and stream-cut (V-shaped) canyons along its course before emerging into broad intermontaine valleys, and finally terminates in a lake or playa. Most minor streams draining the interior of the Great Basin originate in stream-cut (V-shaped) canyons draining isolated mountain ranges and are ephemeral along their lower courses through intermontaine basins. Streams are commonly diverted for irrigation of hay meadows soon after leaving the confines of canyons.

The distribution of wetlands generally corresponds with drainage courses and their sinks. Spring-fed wetlands are also prevalent, especially along fault zones. Shaw and Fredine (1956) identified 258,000 hectares of wetlands in Utah and 78,000 hectares in Nevada that were important to waterfowl, most of which were associated with terminal lakes. A National Wetlands Inventory under the direction of the Fish and Wildlife Service is now in progress. Much of the RRH in the Great Basin has been degraded by livestock grazing to the extent that it is no longer wetland (GAO 1988). Large storm events have devastated RRH that were overgrazed in comparison with ungrazed areas (Platts et al. 1985).

Extensive inland seas covered much of the Great Basin during the Pleistocene. With the retreat of the glaciers and erosion of lake outlets, drainage basins became isolated. Further desiccation of the lakes led to the isolation of small, spring-fed pools and streams in which disconnected populations of fishes evolved distinctive genetic characteristics (Minshall et al. in press). Fish species endemic to hydrographically isolated locations of the Great Basin have been reviewed by Sigler and Sigler (1987). Fish populations were greatly reduced (or eliminated) through extensive commercial fishing late in the 19th century, water withdrawal for irrigation and impacts of livestock grazing. Well over half of the RRH in the Great Basin is in only fair or poor condition due to poorly managed livestock grazing (GAO 1988).

SNAKE RIVER SUBREGION

The Snake River Hydrographic Subregion

(Fig. 9) is 281,800 square kilometers including most of Idaho and minor portions of Wyoming, Utah, Nevada, Oregon, and Washington. The subregion includes most of the Snake River Basin/High Desert Ecoregion and parts of the Middle Rockies, Northern Rockies, Columbia Basin, and Blue Mountain Ecoregions (Omernik 1986). Climate varies as a function of topography; annual precipitation ranges from greater than 100 cm along the highest ridgelines to less than 25 cm on the Snake River Plain (Hunt 1976).

The geology of the Snake River Subregion is less diverse than the Great Basin to the south. Most of the Columbia Basin is covered with thick, horizontal layers of extrusive igneous rock (basalt) in which streams have cut notch-shaped canyons. The Northern Rockies are dominated by intrusive igneous rock (granite) cut by glaciers to form U-shaped valleys and by streams to form V-shaped canyons.

The Snake, Henry's Fork, and Blackfoot rivers originate in glaciated lands in the vicinity of Yellowstone and Grand Teton National Parks and converge in the eastern portion of the Snake River Plain. The Snake flows through notch-shaped canyons cut in basalt along much of its westwardly course across southern Idaho. Salmon Falls and Owyhee rivers drain to the Snake from the south. The Boise, Payette, Salmon and Clearwater Rivers are major tributaries of the Snake which originate in the Northern Rocky Mountains of central Idaho. The Snake merges with the Columbia River in southeastern Washington. The Columbia, then, flows into the Pacific Ocean.

RRH in the Snake River basin has been impacted by hydroelectric dams and diversions, irrigation withdrawals and return flows, livestock grazing, logging, dredge and placer mining, and industrial waste from widely scattered urban centers. Historically, anadromous fish migrated from the ocean to spawn in the headwaters of Snake River tributaries. But, hydroelectric dams along the Columbia River depleted these runs to a fraction of historical levels. Hell's Canyon Dam, located upstream from the confluence of the Salmon River, stopped salmon and steelhead from passing to upper portions of the Snake River. Only the Salmon and Clearwater Rivers sustain wild anadromous fisheries, albeit impacted by dams on the Columbia River, and by logging, mining, irrigation withdrawal and livestock grazing.

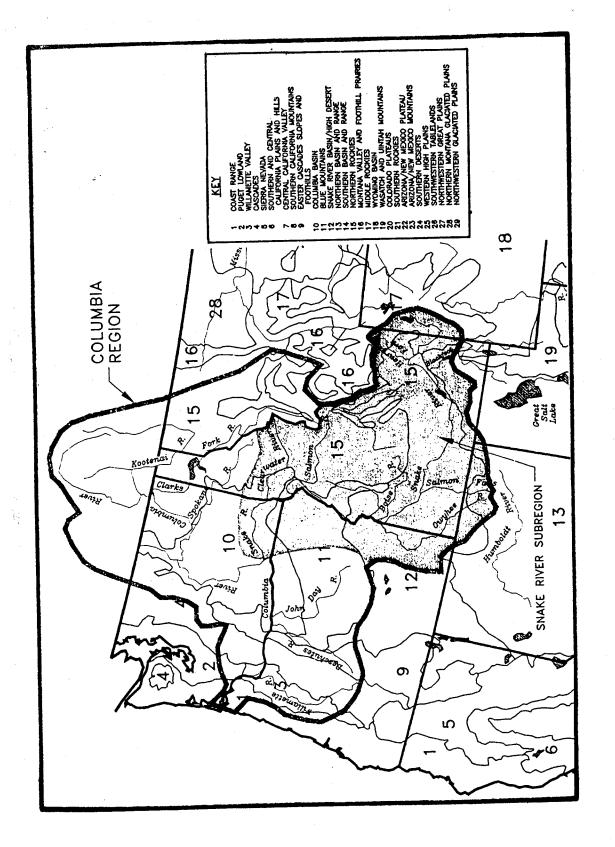


Figure 9. The Snake River Subregion of the Columbia Hydrographic Region and its relationship to the ecoregions of the area (Omernik 1986).

EXTENT TO WHICH RESTORATION HAS OCCURRED

Many projects to enhance and restore aquatic habitat as fisheries have been conducted in the Great Basin and Snake regions. Among the most notable are projects to enhance anadromous fisheries in the Salmon and Clearwater basins of the Snake River subregion. Most of these projects approach restoration only from a fishery perspective. Projects administered by the Bonneville Power Administration, Division of Fish and Wildlife are listed in annual project summaries (Bonneville Power Administration Agency 1986) and documented in numerous project reports.

Many projects to restore RRH are in progress. Several projects to restore RRH devastated by dredge mining in the Salmon and Clearwater basins have been initiated (Konopacky et al. 1985; Richards and Cernera 1987a, b; Hair and Stowell 1986; Platts et al. 1986). A project to create RRH along a diversion leading to a hydroelectric facility in southern Idaho is ongoing (Jensen et al. 1987). Efforts to restore RRH impacted by road construction along the Teton River (Johnson 1987) and the Snake River (Johnson 1986) are in progress. Wetland habitat was created in Cedar Draw, a minor

tributary of the Snake River, and is being monitored (Jensen, 1988a). Plans to enhance wetlands at a nature center in Ogden, Utah have been reported (Sempek and Johnson 1987). Creation of RRH is underway in connection with a housing development along the Boise River (Gebhardt 1986). A hydraulic and geomorphic approach to restoration was evaluated for a segment of the Medicine Bow River in Wyoming (Lidstone 1987). These projects are still in their infancy and will require more time for evaluation. A more mature restoration project utilizing dredged material has been reported along the Columbia River (Landin et al. 1987). Some restoration projects are reviewed in Appendix II.

The General Accounting Office (1988) reviewed 22 riparian areas that had been restored by the Bureau of Land Management and the Forest Service. Restoration was accomplished primarily through improving the management of livestock. Only a very small fraction of degraded riparian areas has been restored. In most areas, well over half of the existing RRH is in fair to poor condition.

GOALS OF RESTORATION

The goals of restoration typically address the values and functions attributed to the resource. Enhancement of fish and wildlife habitats, is probably the most common goal of restoration. Other important values and functions are aesthetics, recreation, flood storage and flood desynchronization, streambank stabilization, and water quality. Goals of restoration are typically coincidental with maximizing the potential beneficial uses of the resource. Goals are commonly generic and related to regional and local values and bias (Miller 1987).

SUCCESS IN ACHIEVING GOALS

Success in achieving the goal of enhancing fish and wildlife is often difficult to assess directly. The natural variability in fish populations, removal by sportsmen, seasonal differences in migration, food sources, etc. are difficult to distinguish from changes due to restoration. Similar problems are encountered when monitoring terrestrial wildlife. As a result, use of indirect assessment techniques such as the Habitat Evaluation Procedures (HEP) developed by the U.S. Fish and Wildlife Service (1980), are common.

The success of projects must often be viewed

over a long term. Wetlands were created along the eastern shore of the Great Salt Lake through diking of the Bear and Weber Rivers. The Great Salt Lake is terminal; the level of the lake oscillates in response to climatic inputs over its watershed. Most of the facilities were constructed below 4,210 feet elevation, even though the saline lake filled to above this elevation in the late 1800's. These extensive wetlands were managed by the U.S. Fish and Wildlife Service (Bear River Migratory Bird Refuge), the Utah Division of Wildlife Resources (Ogden Bay Waterfowl Management Area) and by private owners who catered to sportsmen. They constituted the most extensive waterfowl habitat in Utah and, for a half-century, were extremely successful. About 85 percent of these wetlands and most of the facilities for managing them were destroyed by a rise of the Great Salt Lake to above 4,211 feet in 1983 and 1984 (Bureau of Land Management 1986). Were these projects successful?

Many wetland restoration projects have been only recently conceived or initiated. The success/failure of these projects cannot be realistically assessed at this time.

FACTORS AFFECTING SUCCESS OR FAILURE

Due to the lack of mature restoration projects in the Great Basin and Snake River regions, factors affecting success or failure can only be hypothetically addressed. Given the importance of hydrologic variables to RRH, they are expected to be the most important factor affecting restoration. Other factors such as climate, topography and soil may influence restoration through their effects on hydrologic variables. Some examples follow:

- 1. The plugging of a water pipe caused a temporary setback in establishment of wetland habitat in Cedar Draw (Jensen 1986). A pressurized water supply was developed and has been serving well for 2 years.
- 2. The contour elevation and the size of substrate was limiting to establishment of riparian habitat on a bench constructed primarily from basalt boulders (Johnson 1986). While it was anticipated that fine sediment would be accumulated through flooding of the bench during high flow periods, streamflow levels in 1987 and 1988 remained well below the surface of the bench. Irrigation supplied to the bench has been partially successful in sustaining planted vegetation.

 $\sqrt{2}$

3. The construction of riparian habitat to facilitate establishment of an alluvial aquifer proved successful for establishment of riparian vegetation along a relocated channel for Birch Creek (Jensen et al. 1987). A meandering stream channel served to diversify fishery habitat and to create microsites for a more diverse riparian habitat. Ice "plucked" about half of the willow and birch planted in the riparian zone. Inducement of natural colonization through controlled flooding of the riparian zones during periods when propagules are transported in streamflow is being evaluated.

Richards (Shoshone-Bannock Tribe pers. comm.) suggested that specific procedures for enhancing restoration of one site are usually not applicable to other sites. In restoring two sites in the same general vicinity, both damaged by dredge mining, entirely different approaches were required in order to accomplish different goals. Restoration of a dredged segment of Bear Valley Creek was conducted to reduce sedimentation to streambeds, thus enhancing spawning habitat. Restoration of a dredged segment of the Yankee Fork was conducted to provide sidechannel pools to serve for rearing young fish. Richard's habitat for recommendation for restoration was "don't fight the river".

Improvement of management to restore RRH on public lands may be limited by incomplete inventories and assessments of the resource, lack of commitment by management agencies and conflicts with resource users, especially livestock permittees (General Accounting Office 1988).

DESIGN OF RESTORATION PROJECTS

The diversity of RRH precludes a "boilerplate" approach to restoration. Methods effective for restoration in one ecological setting may not be applicable to another. Different goals may also require entirely different designs for the same ecological setting. Some general steps for design of restoration projects are:

- . Preliminary planning to establish the scope, goals, preliminary objectives and general approach for restoration.
- 2. Baseline assessments and inventories of project locations to assess the feasibility of preliminary objectives, to refine the approach

to restoration, and to provide input for the project design.

- 3. Design of restoration projects to reflect objectives and limitations inherent to the project location.
- 4. Evaluation of construction to identify, correct, or accommodate for inconsistencies with project design.
- 5. Monitoring of parameters important for assessing goals and objectives of restoration.

Some elements to consider for each of these steps are outlined in Figure 10 and subsequently discussed.

PRECONSTRUCTION CONSIDERATIONS

Preliminary planning should involve developers, contractors, engineers, environmental scientists, and representatives of regulatory agencies. The scope, goals, preliminary objectives and general approach to restoration should be established. Available information pertinent to the project location should be assembled and its relevance and accuracy evaluated. While general information used for area management or broad-scale assessments may be useful for determining a general approach for restoration, it is usually not sufficient for design of restoration projects. More accurate on-site inventories and assessments are generally required.

On-site assessments and inventories commonly require the work of engineers, hydrologists, soil scientists, botanists and wildlife specialists. Depending on the scope and goals of the project, products of on-site investigations might include:

- 1. Assessment of impacts influencing the existing state and the achievable state of the site.
- 2. A topographic survey and measurement and/or projection of hydrologic variables.
- 3. A soil survey.
- 4. A botanical survey.
- 5. Fish and wildlife surveys.
- 6. A baseline report.

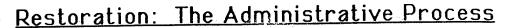
Additional or alternative products may be required for projects of more specific nature; priorities must be specific to the project. Inventories and assessments are used to determine the feasibility of restoration, to revise preliminary objectives, and to refine the approach to restoration. Products of on-site studies are inputs to the project design.

ASSESSMENT AND DOCUMENTATION OF SITES

Documentation of the existing state of the site can be used to evaluate the potential for restoration and can serve as a baseline for evaluating the success of restoration. Factors that are limiting to the beneficial uses and values of the site should be identified. These might include measures of stream and channel morphology (e.g., width, depth, substrate, condition of streambanks), fish and wildlife populations, and condition of riparian habitats. Methods for description and evaluation of RRH were assembled by Platts and others (1987). Given that it requires restoration, the existing state is probably different from the "natural or achievable" state for the site.

It is often the case that the "natural" state of RRH is coincidental with maximum beneficial uses and thus may be the ultimate (though probably optimistic) goal of restoration. Given the extent of man's influence upon the environment, it is questionable whether natural states can be identified other than as a theoretical beginning. The achievable state for a site is what can be expected as the end-point of restoration. To project achievable states, it may be necessary to locate minimally impacted reference sites of ecological character similar to the project location. Selection of reference sites should entail evaluation of climatic, geologic, geomorphic, topographic, hydrologic, soil and biotic attributes of both the project-site and potential reference sites.

Restoration usually cannot be accomplished if impacts to the site are not controlled or eliminated. On-site impacts may be attributed to livestock, wildlife, or recreational activities. Fencing and/or closure may be necessary to control on-site impacts. Off-site impacts may influence the site through upstream irrigation withdrawals, regulation of streamflow by upstream reservoirs, headcutting of stream



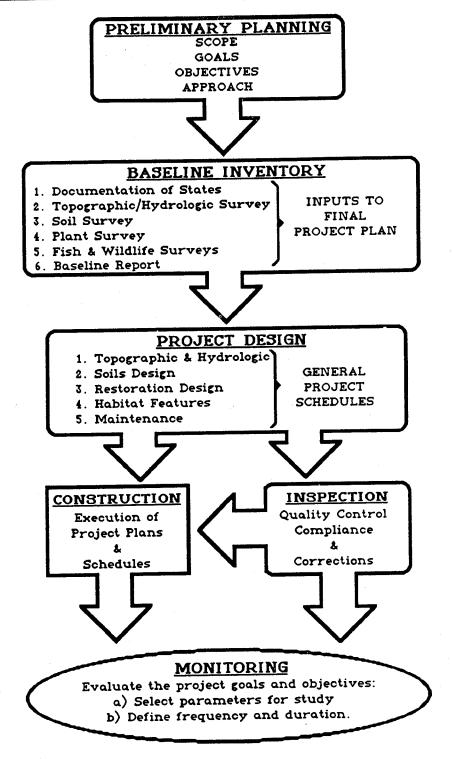


Figure 10. Elements of a restoration plan.

channels, deposition of sediment from upstream sources, and alteration of runoff/retention relationships of contiguous uplands. Methods for dealing with off-site impacts must be addressed in the project design.

TOPOGRAPHIC/HYDROLOGIC SURVEY

A detailed topographic survey is usually needed to determine existing gradients. Miller (1987) suggests a scale of 1:240 to 1:600 and a contour interval of 1-foot for design of freshwater wetlands although 1:1,200 to 1:2,400 surveys with 5-foot contours are used more commonly. The scale and contour interval should be such that hydrologic variables can be accurately assessed.

A reliable source of water is crucial to successful restoration. Water sources might include streamflow, groundwater, spring discharge, and run-on of incident precipitation. Accurate projections of the dynamics of discharge, gradient, velocity, and stage are necessary for sizing stream channels and floodplains, for assessing risk to structures (e.g., check-dams), and for predicting erosion and streambank stability. The effects of anchor ice must also be anticipated. Stream gauging stations monitored by the U.S. Geological Survey are usually the only source of long-term streamflow measurements. The use of computer models developed by the U.S. Army Corps of Engineers (HEC1 and HEC2) was suggested for evaluation of basin hydrology, channel hydraulics and equilibrium analysis for stream channel and wetland construction (Lidstone 1987). Instream Flow Incremental Methodology (IFIM) developed by the Fish and Wildlife Service (Bartholow and Waddle 1986) can be used to evaluate the effects of basin-wide water allocations upon restoration potential.

The relationship between the stream level and alluvial groundwater level is important for designing grades to achieve the proper hydrologic conditions for riparian vegetation. This relationship is influenced by the depth and permeability of substrates and by valley-form. Monitoring wells (perforated plastic pipe inserted in bore-holes to a depth below the minimum groundwater level) can be used to measure spatial and temporal variations in alluvial groundwater level and its relationship to stream levels (Bohn, U.S. Forest Service Intermountain Research Station pers. comm.).

SOIL SURVEY

A soil survey to determine the volume of materials available for use in restoration is needed when contouring is envisioned. The intensity of the survey must be commensurate with the scope and approach to restoration. Where extensive earthwork is envisioned, an order 1 (very detailed) soil survey should be conducted. Soil types (polypedons) are delineated on aerial photos. Representative profiles of each soil type are described (Soil Conservation Service 1982) and classified (Soil Conservation Service 1975). Samples of each soil horizon are obtained for physical and chemical analyses to identify limiting characteristics for use in restoration. Soil properties important for use in restoration are summarized in a document prepared by the U.S. Army Corps of Engineers (Environmental Laboratory 1986). More general (order 3-5) soil survey reports published by the Soil Conservation Service may be adequate for projects not requiring earthwork.

PLANT SURVEY

Botanical surveys can be conducted in conjunction with soil surveys. Plant communities are delineated on aerial photographs. Species composition and cover are described for representative communities of each type. Environmental attributes (e.g., landform, soils, frequency and duration of flooding) are also described. Threatened, endangered and sensitive plant species must be identified. Botanical information can be used to formulate vegetation designs and to determine what plant materials useful for restoration are available at the project location. Brunsfield and Johnson (1985) prepared a guide for identification of willows that has been very useful in the Snake River Basin and the northern portion of the Great Basin. Previously cited classifications of riparian community types should be used where applicable.

FISH AND WILDLIFE SURVEYS

The goals of restoration are often to enhance fish and wildlife resources. Surveys can be used for two purposes:

- 1. To identify species of concern.
- 2. To provide baseline information against which restoration can be compared. Inventories can also be used to estimate the potential of the site and to identify factors limiting to the carrying capacity.

Surveys may entail population estimates and/or assessment of habitat.

Populations can be estimated directly or indirectly (U.S. Fish and Wildlife Service 1980). Direct methods entail counting of individuals and are best suited to populations that are sedentary or concentrated in limited areas (e.g., fish in small streams). Indirect estimation of populations involve the use of indices (e.g., pellet count) from which population size is estimated. Population estimates at any point in time may be influenced by sampling errors, cyclic fluctuations, removal by sportsman, migration, etc. Reliable estimates of population potential or carrying capacity may require several years of monitoring and changes attributable to restoration may be difficult to distinguish from variability inherent in population dynamics.

Habitat is that which supplies the space, food, cover, and other requirements for survival of a particular species. Much of the long-term variability in populations can be attributed to changes in the quality and quantity of their habitat (Black and Thomas 1978). Assessment commonly entails measurement of habitat indices (e.g., pool quality, canopy cover, plant composition and density, etc.) thought to be important to fish and wildlife species. Measures of habitat indices are compared with those of optimum habitat to assess condition for a particular species.

The U.S. Fish and Wildlife Service (1980) has developed habitat evaluation procedures (HEP) that have been used in baseline assessments of RRH (Johnson 1986). HEP entails measurement of key habitat indices for a particular species or group of similar species. Measurements are used to calculate a Habitat Suitability Index (HSI) that is linear compared to carrying capacity for optimum habitat conditions. The HSI for a species is calculated using a documented habitat suitability model. The HSI ranges from 0.0 to 1.0; higher scores are closer to optimum habitat. The HSI is multiplied by area of available habitat to obtain Habitat Units (HUs) for individual species. HEP can be used to compare two areas at one point in time or to compare changes in a site over several monitoring periods. Limitations to HEP are:

- 1. HSI and HUs for different species cannot be aggregated.
- 2. HEP evaluations are no more reliable than the models used to generate the HSI.
- 3. Interpretations are specific to the species evaluated and do not relate to other ecosystem components and functions.
- 4. Habitat suitability models have not been developed for many species.

Given that enhancement of fish and wildlife resources is a prevalent goal of restoration, the application of procedures similar to HEP seems probable. Consequently, selection of species that reflect the goals of restoration is imperative.

Other procedures have been developed for evaluating fishery values. The Index of Biotic Integrity (IBI) was formulated to assess fisheries from measures of species composition, trophic composition, fish abundance, and condition (Karr et al. 1986). This approach has limited application for streams with low species diversity. The General Aquatic Wildlife System (GAWS), developed by the U.S. Forest Service (1985), entails measurement of both fish populations and important habitat parameters. Similar to HEP, GAWS compares existing habitat variables with optimum criteria for fish, not the achievable state of the RRH.

BASELINE REPORT

Baseline information should be assembled as maps and reports. The format for information should allow sorting, summary, and evaluation. The baseline report is used to refine goals, objectives, and the approach to restoration. Information generated may serve in design of restoration.

Geographical Information Systems (GIS) computer software can assemble spatial information in a readily accessible format. Layers of inventory data (e.g., soil, vegetation and hydrology) can be combined and analyzed in terms of ecological relationships. Inventory data can be sorted by attributes (e.g., soil porosity coarse-fragment composition) for or material-summaries. GIS can also be used to prepare maps, rectify scales, measure the dimensions (area, length, and perimeter) of map delineations, and to compile survey information. The U.S. Forest Service has developed MOSS GIS programs that run on Data General computers. The U.S. Corps of Army Engineers has developed GRASS GIS programs to run on most minicomputers. Both MOSS and GRASS are public domain. Commercial GIS software (e.g., ARC-INFO) that can be operated on microcomputers is also available. GIS software is being evaluated as a tool for identifying RRH of similar natural or achievable state in northern Nevada (Platts et al. 1988b).

CRITICAL ASPECTS OF THE PROJECT PLAN

The restoration plan should include all information needed to evaluate the feasibility of successful restoration. Some critical aspects of the project plan are subsequently discussed. Some projects may not require consideration of all of the aspects discussed; other projects may require consideration of additional aspects. Critical aspects are determined by the scope, goals, objectives, and approach, as stipulated in the preliminary planning phase.

TOPOGRAPHIC/HYDRAULIC DESIGN

A topographic design should be provided if restoration entails alteration of the stream course or contouring. Contour maps and cross-section drawings can be used to illustrate layout and relief. The scale and contour interval should enable accurate projection of hydrologic variables such as water depth, extent of flooding and depth to perched aquifers. Successful restoration of the stream channel. Important perspectives are stream pattern, cross-section, and grade.

Stream pattern is the configuration of the stream as seen from the air. Meanders usually occur in valleys with gentle slope and with soils sufficiently cohesive to provide firm banks (Leopold and Langbein 1966). In these situations, the distance a river is straight is generally less than 10 times its width. Stream pattern is commonly expressed in terms of the sinuosity ratio, defined as the length of the stream divided by the down-valley distance it traverses. A meandering stream pattern was probably the single most beneficial feature for creation of RRH for a relocated channel (Jensen et al. 1987; Vinson 1988). Construction costs are directly proportional to the sinuosity ratio.

The form of meanders is important in determining the rate at which banks are undercut and eroded. In general, bank erosion is proportional to the degree to which the stream channel is bent; erosion tends to be greatest where the stream makes sharp bends. A sine-generated curve tends to minimize sharp bends and total bank erosion (Leopold et al. 1960). Since the upstream and downstream elevations of a valley segment are fixed, the sinuosity of a stream determines its grade, the single most important factor influencing water velocity. Consideration of both stream pattern and grade is necessary to achieve acceptable stream velocities relative to erosional restraints and optimal habitat parameters. Materials and cross-sectional dimensions for construction of stream channels must take into consideration both channel capacity and the stability of streambeds and banks (Jackson and Van Haveren 1984). Cross-sections should conform to the dimensions of natural channels with similar hydrology. Computer models developed by the Army Corps of Engineers (HEC1 and HEC2) can be used to predict the recurrence interval of flow and the effect of flows upon bed and bank stability.

The design gradient for stream channels should be consistent with that upstream and downstream from the site (Rundquist et al. 1986). Too shallow a gradient may promote headcutting of the downstream segments and aggradation of upstream segments while too high a gradient tends toward the reverse. Where design gradients do not conform to those in the vicinity, grade control structures such as checkdams may be required.

Restoration designed to cause existing stream channels to evolve to a more stable productive state will be appropriate for many situations. All incised channels follow essentially the same evolutionary trend toward more stable conditions (Harvey et al. 1985). Stages of evolution include incision, headward migration, channel widening, channel slope reduction, reduction of bank angles, deposition of sediment, and establishment of vegetation. Restoration should be designed to enhance the evolution of more stable conditions, not to short-cut those evolutionary stages. Restoration of incised channels generally involves control of grade, control of discharge, or a combination of both (Harvey and Watson 1986).

Off-site impacts may affect restoration through influences upon water sources. Methods for control of off-site impacts should be addressed for worst case scenarios. Impacts resulting from high and low flows should be considered. Off-site impacts may also affect restoration through influences upon sediment dynamics (e.g., headcutting of stream channels or deposition of sediment). Grade control structures may be required for these situations.

SOIL DESIGN

Soil resources are identified and evaluated as part of the baseline inventory. When restoration requires contouring, a plan for handling soil/substrate materials should be required. The plan should specify methods for stripping, stockpiling, and redistributing of soil-materials.

A project entailing construction of a channel in coarse alluvium to mitigate for loss of fishery and riparian habitats (Jensen et al. 1987) will be used to illustrate material-handling procedures. The site is characterized by dark-colored, silt loam topsoil about 0.3 m thick subtended by about 100 m of very gravelly glacial outwash (Fig. 11A). Topsoil was stripped and stockpiled along both flanks of the construction area (Fig. 11B). Gravelly substrate was excavated for the stream channel and riparian zones (Fig. 11C). Gravelly substrate was backfilled over a plastic liner that served to eliminate bedloss and to create artificial aquifers in riparian zones (Fig. 11D). Topsoil was used to construct levees and backwashes along straight channel segments (Fig. 12) and to construct concave and convex banks along channel bends (Fig. 13). In this example, the volume of materials needed for construction was equivalent to that available on-site (considering 8% deflation of topsoil). Where materials do not balance, sources or disposal areas should be identified.

In the previous example, two types of soil-materials were identified. In other projects, several types of soil-material may be distinguished by qualities influencing their value for use in restoration. Topsoil can be used for establishment of herbaceous vegetation on floodplains; gravelly-loam substrates are suitable for establishment of willows on channel levees; clean gravel can be used as channel substrate for spawning; sand can be placed along the edge of channels to allow a stream partial freedom to choose its own course; boulders can serve as instream cover for fishes. The mixing of these materials renders each one useless. Segregation and stockpiling of contrasting soil-materials with different values for use in restoration should be carefully evaluated in the light of project goals and cost restraints.

REVEGETATION DESIGN

Revegetation designs must conform with topographic, hydrologic, and soil designs. Plans should identify the types of riparian communities to be established, the area and distribution of each type, the composition of each type, methods for propagation, and sources of propagules. Existing RRH representatives of the achievable state for the site may serve as templates for revegetation design. Crosssectional designs (Fig. 14) can be useful for illustrating the general layout of vegetation in relation to engineering designs.

Agencies often specify the types and size of RRH to be created as some multiple (e.g., 1.25) of the area impacted. The beneficial use of restored RRH is affected not only by the area of riparian habitats, but also by their location. Tall shrubs and trees can be placed to shade the stream channel for fish. Wetlands can serve as "moats" to restrict access to critical wildlife areas or to enhance the quality of wastewater effluents.

Selection of species for revegetation should consider project goals, location, climate, microclimate, tolerance, soil, plant growth habits, availability of propagules, maintenance requirements and costs (Army Corps of Engineers 1987). If a project goal is to establish habitat for target wildlife species, any plant known to be of value for cover, food, resting, or nesting of those species should be considered. If streambank stabilization is a goal, other species may be considered. Lists of wetland plants, their regional distribution and wetland status (e.g., obligate hydrophyte, facultative hydrophyte, etc.) have been assembled for the Northwest Region (Reed 1986a) and the Intermountain Region (Reed 1986b). Whitlow and Harris (1979) and Allen and Klimas (1986) review flood tolerance, values, and habitat requirements of plant species for different regions of the United States. Kadlec and Wentz (1979) and the Environmental Laboratory (1978) tabulate soil and moisture conditions, geographic regions, morphological characteristics, potential uses, and propagation techniques for numerous plant species. Several other references pertinent to hydrologic requirements of vegetation have been recommended (Walters et al. 1980; Teskey and Hinkley 1977; Stephenson 1980).

Alan and Klimas (1986) suggest that the adaptations of pest plants (e.g., rapid dispersal, fast growth, and hardiness) such as canary grass are the very characteristics that favor their growth on new or bare substrates; advantages/disadvantages to their use merit consideration, especially where they are dominant in surrounding RRH. Baseline descriptions of reference RRH in the vicinity of the site can also be useful for selection of plant species for revegetation.

Techniques for propagation must be selected based on site constraints, scheduling, species, and costs. Methods for establishing herbaceous vegetation include seeding (broadcast, drill, hydroseeding and aerial seeding) and transplanting (springs, rootstocks, rhizomes and tubers). Trees and shrubs are propagated from cuttings, bare-root, or containerized stock. Alan and Klimas (1986) discuss methods, costs and relative advantages of these techniques and suggest some special techniques applicable to unstable situations. Doer and Landin (1983) generally suggest 180 to 270 pure live seeds per square meter for drill seeding and double this rate for broadcast seeding. Jensen (1988a) found

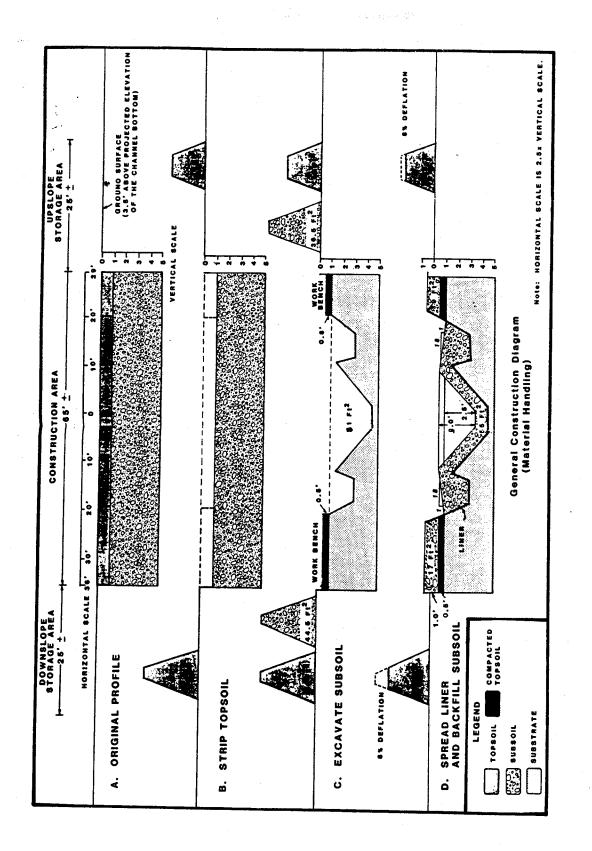


Figure 11. Material handling for creation of fish and riparian habitats, Birch Creek hydroelectric facility, Idaho (Jensen et al. 1987).

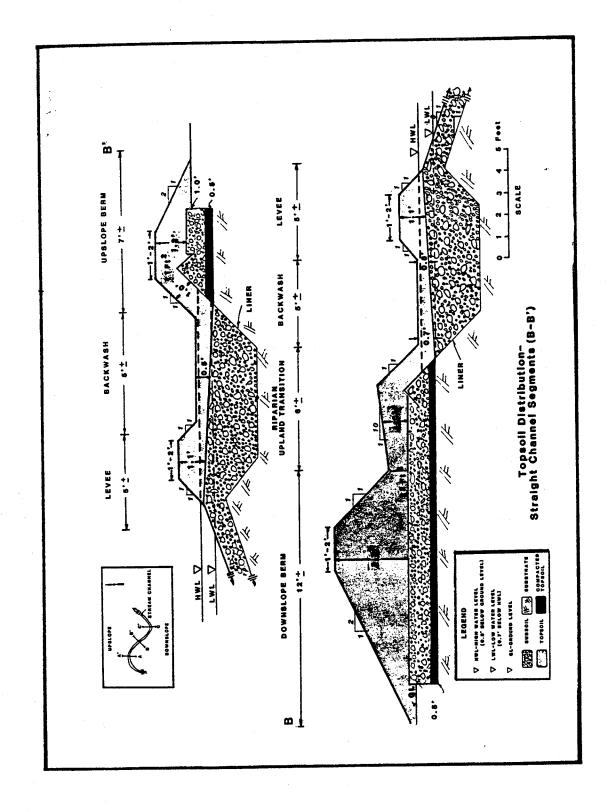


Figure 12. Distribution of topsoil on straight channel segments, Birch Creek hydroelectric facility, Idaho (Jensen et al. 1987).

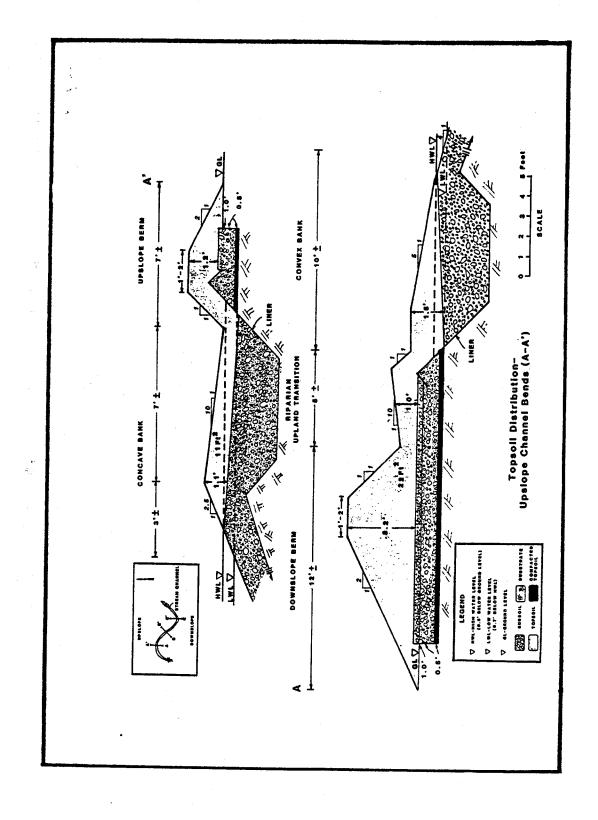


Figure 13. Distribution of topsoil on channel bends, Birch Creek hydroelectric facility, Idaho (Jensen et al. 1987)

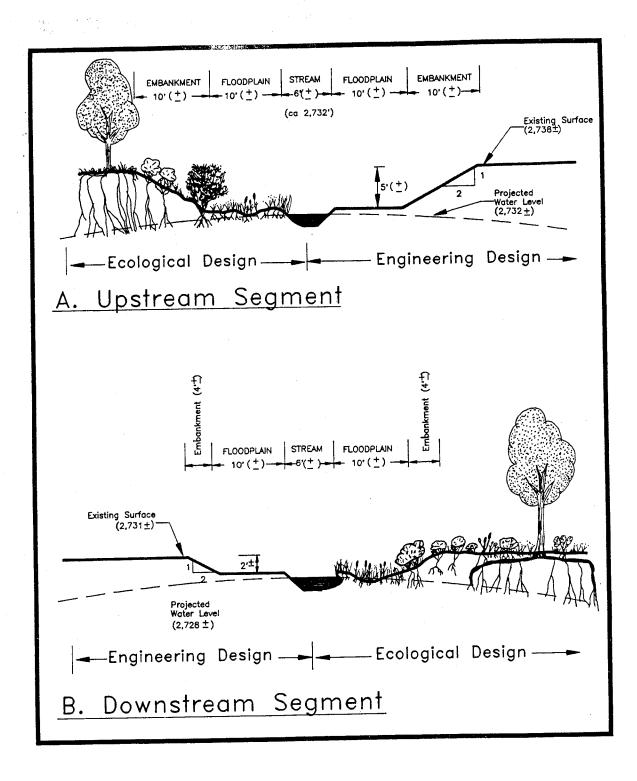


Figure 14. General vegetation layout relative to engineering design, River Run development, Boise, Idaho (Jensen 1988c).

that natural colonization from surrounding wetlands far outpaced his transplanting efforts. Preliminary evaluations of controlled flooding during critical periods when streams are transporting catkins of willow and birch are encouraging (Jensen 1988b). Controlled flooding can also be effective for diversifying the composition of the herbaceous stratum, but should be timed to preclude dissemination of weedy species.

Sources of propagules for revegetation may be identified in baseline inventories of the project site and vicinity. Doer and Landin (1983) list seed and nursery stock sources in the western United States. Propagules from commercial sources should be acquired from areas environmentally similar to the project site. The percent pure live seed (weight), germination percentage, origin, percent impurities (weight) and seed class influence application rates for commercial seeds (Army Corps of Engineers 1987).

HABITAT FEATURES

Designs may include features to enhance specific values of restored RRH. Artificial bank covers and instream boulder placements were used to enhance fish habitat in a relocated segment of Birch Creek (Vinson 1988). Fish screens may be needed to prevent fertilization of agricultural fields. Perches and nesting platforms may be used to enhance habitat for birds. Instream structures can be beneficial for enhancing fish habitat (Binns 1986). Rosgen and Fittante (1986) discuss selection of fish habitat structures suitable for specific stream types. Hubert (1986) assessed longevity and costs for maintenance of stream improvement structures.

Successful restoration is often dependent upon the control of on-site and off-site impacts. On-site impacts may include livestock grazing and recreation. Fences and/or signed closures may be required to facilitate or maintain restoration.

MAINTENANCE

Responsibility for maintenance should be clearly specified in the design plan. Maintenance may include weeding, irrigation, fixing fences, and repair of habitat features. The period and frequency for maintenance should also be specified.

SCHEDULE

A schedule for completion of critical aspects of the design plan is usually required. The schedule should generally conform to seasonal variations inherent to the site. Construction and stabilization of sites must often be completed within a single growing season to preclude serious impacts from spring runoff.

INSPECTION/MONITORING

The purpose of inspection is to verify compliance with restoration designs and to evaluate construction according to project goals. Mid-course corrections may also be suggested. It is recommended that inspection personnel be identified before starting construction. Inspection personnel should have the authority to stop work when it is out of compliance. Inspection personnel, usually from regulatory agencies, are especially important in projects requiring workers who are responding to orders from a contractor who may not be constantly available on-site. Education of workers in the purpose and goals of the project may contribute to the success of restoration. Frequent inspections should be conducted during critical aspects of construction and less frequently once it is clear that construction is proceeding correctly.

Monitoring is used to evaluate the success or failure of restoration. Parameters monitored derive from project goals and objectives, often addressing both habitat and population measurements. Habitat parameters may include: frequency and duration of flooding; groundwater dynamics; channel morphology; streambank stability; streamflow characteristics; water quality; vegetative composition, cover and production; stream shading; etc. Population measurements may include fish and wildlife counts. Monitoring may entail periodic remeasurement of variables identified in the baseline inventory (e.g., HEP, IBI, GAWS) in addition to other variables important for assessing objectives of restoration.

The frequency of monitoring is determined by project goals and deadlines. Monitoring should be conducted frequently early in the project. Frequent monitoring can be used to identify variables that limit restoration and to support mid-course corrections. Once it is clear that restoration is proceeding at an acceptable rate, monitoring may be conducted less frequently. Projects are commonly monitored monthly during the initial period of vegetation establishment and biannually thereafter. Observations should also be conducted during winter months. The period that a project is monitored must be based on that required for accomplishment of objectives, commonly 3 to 5 years. Results of monitoring must be documented.

INFORMATION GAPS AND RESEARCH NEEDS

Differences in the structure and dynamics of different RRH require correspondingly approaches to restoration. Differences may be attributed to geologic, geomorphic, hydrologic, and biotic characteristics that vary at different scales. A procedure for identifying more-or-less homogeneous classes of RRH could be useful for assessing methods for restoration. Participants in a workshop on the enhancement of stream habitat concluded that stratification of the resource into hierarchical classes of similar function and values was the only acceptable way to extrapolate results from one project to another with some rational basis (Buel 1986). A hierarchical structure is also needed to facilitate integration of restoration results.

Inventories of the amount and condition of RRH on BLM and Forest Service lands are incomplete (GAO 1988). Given that the values of a RRH may be related to its area (quantified in terms of either spatial distribution or uniqueness) and its condition, inventories are needed to prioritize restoration projects to maximize the beneficial uses of the resource.

The values of a RRE are an integrated expression of the many different types of RRH it contains. The restoration of a RRH may be limited by the condition of other RRH contained in the same watershed or by land and water uses in distal portions of the same watershed. Information pertinent to restoration in a watershed context is lacking (Platts and Rinne 1985). Such an approach could be useful for assessing the potential for restoration and for prioritizing restoration projects.

Methods for assessing the functional attributes of RRH and the functional relationships between RRH of a watershed have not been developed; these could be useful for evaluating restoration. Methods have been developed for functional assessment of wetlands (Adamus 1983).

Reference sites representing the natural or attainable state of RRH are scarce throughout much of the region. Several demonstration and research sites established by management agencies have been valuable for illustrating that restoration can be achieved through proper management (GAO 1988). Lands owned and protected by the Nature Conservancy and Research Natural Areas may also serve as reference sites. Identification and description of reference sites could help to determine the endpoints of successful restoration. Establishment of additional reference sites will probably be necessary to represent the diversity of RRH in the region.

A critical aspect of restoration projects is cost. Fiscal evaluations are complicated by the difficulty in placing monetary values on resources and by the uncertainty of restoration success. Methods for evaluating cost/benefit of restoration projects should be developed. Given that most RRH is impaired to some degree, fiscal evaluations could be used to prioritize restoration to achieve maximum beneficial use of the resource with available funds.

ACKNOWLEDGEMENTS

Cynthia K. Johnson gathered information about restoration projects. M. Christy Donaldson assisted in the literature review and C.L. Rawlins edited this chapter.

LITERATURE CITED

Adamus, P.R. 1983. A Method for Wetland Functional Assessment: Volume I and II. Federal Highway Administration Report FHWA-IP-82-23. National Technical Information Service, Springfield, Virginia.

Allen, H.H. and C.V. Klimas. 1986. Reservoir Shoreline Revegetation Guidelines. U.S. Army Engineer Waterways Experiment Station, Vicksburg, Mississippi.

Army Corps of Engineers. 1987. Beneficial Uses of Dredged Material-Engineer Manual. EM1110-2-5026. U.S. Government Printing Office, Washington D.C.

- Bailey, R.G. 1985. The factor of scale in ecosystem mapping. <u>Environmental Management</u> 9(4):271-276.
- Bailey, R.G. 1983. Delineation of ecosystem regions. Environmental Management 7(4):365-373.
- Bartholow, J.M. and T.J. Waddle. 1986. Introduction to Stream Network Habitat Analysis, Instream Flow Information Paper 22. Fish and Wildlife Service, Instream Flow and Aquatic Systems Group, National Ecology Center, Fort Collins, Colorado.
- Binns, N.A. 1986. Habitat, macroinvertebrate and fishery response to stream improvement efforts in the Thomas Fork Bear River drainage, Wyoming, p. 105-116. In J.G. Miller, J.A. Arway and R.F. Carline (Eds.), Fifth Trout Stream Improvement Workshop. Pennsylvania Fish Commission, Harrisburg, Pennsylvania.
- Black, H., Jr., and J.W. Thomas. 1978. Forest and range wildlife habitat management: ecological principals and management systems, p. 47-55. In R.M. DeGraaf (Tech. Coord.), Proceedings of the Workshop on Nongame Bird Habitat Management in the Coniferous Forests of the Western United States. Forest Service Gen. Tech. Rep. PNW-64. Portland, Oregon.
- Bonneville Power Administration. 1986. Fish and Wildlife Annual Project Summary. Dept. of Energy, Bonneville Power Administration, Division of Fish and Wildlife. Portland, Oregon.
- Brunsfield, S.J. and F.D. Johnson. 1985. Field Guide to the Willows of East-Central Idaho. Forest, Wildlife and Range Experiment Station, University of Idaho, Moscow, Idaho.
- Buel, J.W. 1986. Stream Habitat Enhancement Evaluation Workshop: a Synthesis of Views. Bonneville Power Administration, Division of Fish and Wildlife, Portland, Oregon.
- Bureau of Land Management. 1986. West Desert Pumping Project, Final EIS. Salt Lake District Office, Salt Lake City Utah.
- Cowardin, L.M., V. Carter, F.C. Golet, and E.T. Laroe. 1979. Classification of Wetlands and Deepwater Habitats of the United States. FWS/OBS 79/31. U.S. Government Printing Office, Washington, D.C.
- Doer, T.B. and M.C. Landin. 1983. Vegetation Stabilization of Training Areas of Selected Western United States Military Reservations. U.S. Army Environmental Laboratory, Vicksburg, Mississippi.
- Dutton, C.E. 1880. Geology of the High Plateaus of Utah. U.S. Government Printing Office. Washington, D.C.
- Environmental Laboratory. 1986. Field Guide for Low-Maintenance Vegetation Establishment and Management. Instruction Report R-86-2. U.S. Army Engineer Waterways Experiment Station, Vicksburg, Mississippi.
- Environmental Laboratory. 1978. Wetland Habitat Development with Dredged Material: Engineering and Plant Propagation. Technical Report DS-78-16. U.S. Army Engineer Waterways Experiment

Station, Vicksburg, Mississippi.

- Gebardt, K. 1986. Environmental Assessment for the River Run South Development. Resource Systems, Boise, Idaho.
- General Accounting Office. 1988. Public Rangelands--Some Riparian Areas Restored but Widespread Improvement will be Slow. GAO/RCED-88-105. Gaithersburg, Maryland.
- Hair, D. and R. Stowell. 1986. South Fork Clearwater River Habitat Enhancement--Annual Report. In Natural Propagation and Habitat Improvement, Vol. II. Department of Energy, Bonneville Power Administration, Division of Fish and Wildlife.
- Hansen, P.L., S.W. Chadde, and R.D. Pfister. 1987. Riparian Dominance Types in Montana. Montana Riparian Association, School of Forestry, University of Montana, Missoula, Montana.
- Harris, R.R. In review. Associations between Stream Valley Geomorphology and Riparian Vegetation as a Basis for Landscape Analysis in the Eastern Sierra Nevada, California. Dept. of Forest Science, Oregon State University, Corvallis, Oregon.
- Harvey, M.D. and C.C. Watson. 1986. Fluvial processes and morphological thresholds in incised channel restoration. <u>Water Resources Bulletin</u> 22(3):359-368.
- Harvey, M.D., C.C. Watson, and S.A. Schumm. 1985. Gully Erosion. Bureau of Land Management Tech. Note 366. U.S. Government Printing Office, Washington D.C.
- Hubert, P.J. 1986. Longevity and maintenance requirements of stream improvement structures in New York waters. p. 199-207. In J.G. Miller, J.A. Arway, and R.F. Carline (Eds.), Fifth Trout Stream Improvement Workshop. Pennsylvania Fish Commission, Harrisburg, Pennsylvania.
- Hughes, R.M. and J.R. Gammon. 1986. Longitudinal changes in fish assemblages and water quality in the Willamette River, Oregon. <u>Trans. of the Amer.</u> <u>Fish. Soc.</u> 116(2):196-209.
- Hughes, R.M., E. Rextad, and C.E. Bond. 1987. The relationship of aquatic ecoregions, river basins and physiographic provinces to the ichthyogeographic regions of Oregon. <u>Coperia</u> 1987 (2):423-432.
- Hunt, C.B. 1976. Natural Regions of the United States and Canada. W.H. Freeman and Company, San Francisco, California.
- Jackson, W.L. and B.P. Van Haveren. 1984. Design for stable channel in coarse alluvium for riparian zone restoration. <u>Water Resources Bulletin</u> 20(5):695-703.
- Jensen, S.E. 1988a. Monitoring Report-Establishment of Wetland Habitat, Cedar Draw. White Horse Associates, Smithfield, Utah.
- Jensen, S.E. 1988b. Establishment of Riparian Habitat, Birch Creek, Monitoring Report. White Horse Associates, Smithfield, Utah.

- Jensen, S.E. 1988c. Preliminary Planning, River Run Project, Boise, Idaho. White Horse Associates, Smithfield, Utah.
- Jensen, S.E. 1987. Progress Report, Wetland Establishment, Cedar Draw Creek, Idaho. White Horse Associates, Smithfield, Utah.
- Jensen, S.E. 1986. Wetland Establishment, Cedar Draw Creek, Twin Falls County, Idaho. White Horse Associates, Smithfield, Utah.
- Jensen, S.E. 1985. Effects of Altered Bear River Streamflow upon associated Palustrine Wetlands. In Environmental Evaluation of Smiths Fork Reservoir Project. Ecosystems Research Institute, Logan, Utah.
- Jensen, S.E. and J.S. Tuhy. 1982. Soils Investigation of Riparian Communities of East Smiths Fork and Henrys Fork Drainages, North Slope Uinta Mountains, Utah. White Horse Associates, Smithfield, Utah.
- Jensen, S., M. Vinson, and J. Griffith. 1987. Creation of riparian and fish habitats, Birch Creek Hydroelectric Facility, Clark County, Idaho, p. 144-149. In K.M. Mutz and L.C. Lee (Eds.), Proceedings of the Society of Wetland Scientists Eighth Annual Meeting. Seattle, Washington.
- Johnson, C.K. 1987. Final Mitigation Plan for the Felt Hydroelectric Project. FERC No. 5089. Ecosystems Research Institute, Logan, Utah.
- Johnson, C.K. 1986. Final Off-Site Mitigation Plan for LQ/LS Drain (Pigeon Cove) Hydroelectric Project. Ecosystems Research Institute, Logan, Utah.
- Kadlec, J.A. and W.A. Wentz. 1979. State-of-the-Art Survey and Evaluation of Marsh Plant Establishment Techniques: Induced and Natural; Vol. I: Report of Research. D-74-9. U.S. Army Engineer Waterways Experiment Station, Vicksburg, Mississippi.
- Karr, J.R., K.D. Fausch, P.L. Angermeier, P.R. Yant, and I.J. Schlosser. 1986. Assessing Biological Integrity in Running Waters--A Method and Its Rationale. Illinois Natural History Survey, Special Publication 5.
- Konopacky, R.C., E.C. Bowles, and P.J. Cernera. 1985. Salmon River Habitat Enhancement. U.S. Department of Energy Bonneville Power Administration Division of Fish and Wildlife, 83-359. Corvallis, Oregon.
- Kovalchick, B.L. 1987. Riparian Zone Associations, Deschutes, Ochoco, Freemont, and Winema National Forests. R6 ECOL TP-279-87. U.S. Forest Service, Pacific Northwest Region.
- Landin, M.C., C.J. Newling, and E.J. Clarion Jr. 1987. Miller Sands Island: a dredged material wetland in the Columbia River, Oregon, p. 150-155. In K.M. Mutz and L.C. Lee (Eds.), Proceedings of the Society of Wetland Scientists Eighth Annual Meeting. Seattle, Washington.
- Larsen, D.P., D.R. Dudley, and R.M. Hughes. In Review. A regional approach for assessing

attainable surface water quality: Ohio as a case study. Jour. of Soil and Water Cons.

- Leopold, L.B., R.A. Bangold, M.G. Wolman, and L.M. Brush. 1960. Flow Resistance in Sinuous or Irregular Channels. Geological Survey Professional Paper 282-D. U.S. Government Printing Office, Washington D.C.
- Leopold, L.B. and W.B. Langbein. 1966. River meanders. <u>Scientific American</u>. 214(6):60-70.
- Lidstone, C.D. 1987. Stream channel and wetland reconstruction, p. 131-135. In K.M. Mutz and L.C. Lee (Eds.), Proceedings of the Society of Wetland Scientists Eighth Annual Meeting. Seattle, Washington.
- May, B.E. and R.W. Rose. 1986. Camas Creek (Meyers Cove) Anadromous Species Habitat Improvement Plant Final Report. In Natural Propagation and Habitat Improvement; Vol II--Idaho. Annual and Final Reports. Dept. of Energy, Bonneville Power Administration, Division of Fish and Wildlife.
- Miller, R. and J.P. Olivarez. 1986. Joseph Creek Drainage Off-Site Enhancement Project. Annual Report FY 1985. In K.M. Mutz and C.L. Lee (Eds.), Natural Propagation and Habitat Enhancement; Vol. I--Oregon. Annual and Final Reports 1985. Dept. of Energy, Bonneville Power, Administration, Division of Fish and Wildlife.
- Miller, T.S. 1987. Techniques used to enhance, restore, or create freshwater wetlands in the Pacific Northwest, p. 116-121. In K.M. Mutz and L.C. Lee (Eds.), Proceedings of the Society of Wetland Scientists Eighth Annual Meeting. Seattle, Washington.
- Minshall, G.W., S.E. Jensen, and W.S. Platts. In press. The Ecology of Great Basin Streams and Riparian Habitats: A Community Profile. U.S. Fish and Wildlife Service Report.
- Murphy, W. and A. Espinosa, Jr. 1985. Eldorado Creek Fish Passage Final Report, Modification M001 to Agreement DE-A179-54BP16535. In Natural Propagation and Habitat Improvement; Volume II Idaho. Annual and Final Reports. Dept. of Energy, Bonneville Power Administration, Division of Fish and Wildlife.
- Mutz, K.M. and R. Graham. 1982. Riparian Community Type Classification - Big Piney Ranger District, Wyoming. Unpublished U.S. Forest Service document. Ogden, Utah.
- Mutz, K.M. and J. Queiroz. 1983. Riparian Community Classification for the Centennial Mountains and South Fork Salmon River, Idaho. Unpublished U.S. Forest Service Document. Ogden, Utah.
- Noll, W.T. 1986. Grande Ronde Habitat Improvement Project: Joseph Creek and Upper Grande Ronde River Drainages. Annual Report. In Natural Propagation and Habitat Enhancement; Vol. I Oregon. Annual and Final Reports 1985. Dept. of Energy, Bonneville Power Administration, Division of Fish and Wildlife.

Norton, B.E., J.S. Tuhy, and S.E. Jensen. 1981.

Riparian Community Classification for the Greys River, Wyoming. Unpublished U.S. Forest Service document. Ogden, Utah.

- Omernik, J.M. 1987. Ecoregions of the conterminous United States. <u>Annals Assoc. of Amer. Geog.</u> 77:118-125.
- Omernik, J.M. 1986. Ecoregions of the United States (1:7,500,000 scale map). U.S. Environmental Protection Agency.
- Padgett, W.G. and M.E. Manning. 1988. Preliminary Riparian Community Type Classification for Nevada. Draft Report. U.S. Forest Service, Intermountain Region, Ogden, Utah.
- Padgett, W.G. and A.P Youngblood. 1986. Riparian Community Type Classification of Southern Utah. U.S. Forest Service. Ogden, Utah.
- Platts, W.S., C. Armour, G.D. Booth, M. Bryant, J.L. Bufford, P. Cuplin, S.E. Jensen, G.W. Lienkaemper, G.W. Minshall, S.B. Monsen, R.L. Nelson, J.R. Sedell, and J.S. Tuhy. 1987. Methods for Evaluating Riparian Habitats with Applications to Management. U.S. Dept. Agric., Forest Service, Intermountain Research Station, Gen. Tech. Rep. INT-221. Boise, Idaho.
- Platts, W.S., K.A. Gebhardt, and W.L. Jackson. 1985. The effects of large storm events on Basin-Range riparian stream habitats, p. 30-34. In Riparian Ecosystems and their Management. U.S. Dept. Agric., Forest Service Gen. Tech. Rep. RM-120. Tuscon, Arizona.
- Platts, W.S., S.E. Jensen, and F. Smith. 1988a. Preliminary Classification and Inventory of Riparian Communities, Livestock/Fisheries Study Areas, Nevada. Unpublished report. U.S. Forest Service Intermountain Research Station, Boise, Idaho.
- Platts, W.S., S.E. Jensen, and R. Ryel. 1988b. Classification of Riverine/Riparian Habitat and Assessment of Nonpoint Source Impacts, North Fork Humboldt River, Nevada. Draft report to U.S. Environmental Protection Agency, Denver, Colorado.
- Platts, W.S., M. McHenry, and R. Torquemada. 1986. Evaluation of fish habitat enhancement projects in Crooked River, Red River, and Bear Valley Creek; Progress Report II. In: Idaho Habitat Evaluation for Off-Site Mitigation Record. U.S. Department of Energy, Bonneville Power Administration, Div. of Fish and Wildlife.
- Platts, W.S. and J.N. Rinne. 1985. Riparian and stream enhancement management and research in the Rocky Mountains. North American Journal of Fisheries Management 5(2A): 115-125.
- Reed, P.B. 1986a. Wetland Plant List--Northwest Region. U.S. Fish and Wildlife Service, WELUT-86/W13.09. St. Petersburg, Florida.
- Reed, P.B. 1986b. Wetland Plant List-Intermountain Region. U.S. Fish and Wildlife Service, WELUT-86/W13.09. St. Petersburg, Florida.

- Richards, C. and P.J. Cernera. 1987a. Salmon River Enhancement. U.S. Department of Energy Bonneville Power Administration Division of Fish and Wildlife, 83-359. Corvallis, Oregon.
- Richards, C. and P.J. Cernera. 1987b. Yankee Fork of the Salmon River: Inventory, Problem Identification and Enhancement Feasibility. U.S. Department of Energy Bonneville Power Administration Division of Fish and Wildlife, 83-359. Corvallis, Oregon.
- Rohm, C.M., J.W. Giese, and C.C. Bennet. 1987. Evaluation of an aquatic ecoregion classification of streams in Arkansas. Journal of Freshwater Ecology 4(1):127-140.
- Rosgen, D.L. 1985. A stream classification system, p. 91-95. In Riparian Ecosystems and Their Management. U.S. Forest Service Gen. Tech. Report RM-120.
- Rosgen, D.L. and B.L. Fittante. 1986. Fish habitat structures--a selection guide using stream classification, p. 163-179. In J.G. Miller, J.A. Arway, and R.F. Carline (Eds.), Fifth Trout Stream Improvement Workshop. Pennsylvania Fish Commission, Harrisburg, Pennsylvania.
- Rundquist, L.A., N.E. Bradley, and T.R. Jennings. 1986. Planning and design of fish stream rehabilitation, p. 119-132. In J.G. Miller, J.A.
 Arway, and R.F. Carline (Eds.), Fifth Trout Stream Habitat Improvement Workshop. Pennsylvania Fish Commission, Harrisburg, Pennsylvania.
- Sempek, J.E. and C.W. Johnson. 1987. Wetlands enhancement at the Ogden Nature Center in Ogden, Utah, p. 161-165. In K.M. Mutz and L.C. Lee (Eds.), Proceedings of the Society of Wetland Scientists Eighth Annual Meeting. Seattle, Washington.
- Shaw, S.P. and C.G. Fredine. 1956. Wetlands of the United States. U.S. Fish and Wildlife Service Circ. 39.
- Sigler, W. and J. Sigler. 1987. Fishes of the Great Basin--A Natural History. University of Nevada Press, Reno, Nevada.
- Sipple, W.S. 1987. Wetland Identification and Delineation Manual. U.S. Environmental Protection Agency, Washington D.C.
- Soil Conservation Service. 1982. Soil Survey Manual. U.S. Government Printing Office, Washington, D.C.
- Soil Conservation Service. 1975. Soil Classification-Handbook No. 436. U.S. Government Printing Office, Washington, D.C.
- Stevenson, M. 1980. The Environmental Requirements of Aquatic Plants. Appendix A to Publication No.
 65. The California State Water Resources Control Board, Sacramento, California.
- Tesky, R.O. and T.M. Hinkley. 1977. Impact of Water Level Changes on Woody Riparian and Wetland Plant Communities; Vol. I: Plant and Soil Responses to Flooding. U.S. Fish and Wildlife

Service FWS/OBS-77-58.

- Thomas, T. and M. Collette. 1986. BPA Project 84-9: Grande Ronde River Habitat Enhancement Project. Annual Report FY 1985. In Natural Propagation and Habitat Enhancement. Vol. I--Oregon. Annual and Final Reports 1985. Dept. of Energy, Bonneville Power Administration, Division of Fish and Wildlife.
- Tuhy, J.S. and S.E. Jensen. 1982. Riparian Classification for the Upper Salmon/Middle Fork Salmon Rivers, Idaho. Unpublished U.S. Forest Service Report, Ogden, Utah.
- U.S. Fish and Wildlife Service. 1980. Habitat Evaluation Procedures. Division of Ecological Services, Washington D.C.
- U.S. Forest Service. 1985. Fisheries Habitat Surveys Handbook. Region 4, FSH 2609.23.
- Vinson, M.R. 1988. An ecological and sedimentological evaluation of a relocated cold desert stream. M.S. Thesis. Idaho State University, Pocatello, Idaho.

- Walters, A.M., R.O. Tesky, and T.M. Hinkley. 1980. ^{*} n pact of Water Level Changes on Woody Riparian and Wetland Communities; Volume VIII: Pacific Northwest and Rocky Mountain Regions. U.S. Fish and Wildlife Service FWS/OBS 78/94.
- Welling, K. 1986. Final On-Site Revegetation Plan. LQ/LS Drain (Pigeon Cove). FERC No. 5767. Hosey and Associates.
- Wertz, W.A. and J.F. Arnold. 1972. Land Systems Inventory. U.S. Forest Service, Ogden, Utah.
- Whitlow, T.H. and R.W. Harris. 1979. Flood Tolerance in Plants: A State-of-the-Art Review. Technical Report E-79-2, U.S. Army Engineer Waterways Experiment Station, Vicksburg, Mississippi.
- Whittier, T.R., R.M. Hughes, and D.P. Larsen. 1988. The correspondence between ecoregions and spatial patterns in stream ecosystems in Oregon. <u>Can.</u> Jour. Fish. Aquat. Sci. 45:1-15.
- Youngblood, A.P., W.G. Padgett, and A.H. Winward. 1985. Riparian Community Type Classification of Eastern Idaho--Western Wyoming. U.S. Forest Service, R4-Ecol-85-01.

APPENDIX I: RECOMMENDED READING

Adamus, P. R. and L. T. Stockwell. 1983. A Method for Wetland Functional Assessment; Volume 1: Critical Review and Evaluation Concepts. FHWA, U.S. Dept. of Transportation, Report No. FHWA-IP-82-23.

This manual reviews wetland functions and the potential impacts of highways on these functions.

Harvey, M.D., C.C. Watson, and S.A. Schumm. 1985. Gully Erosion. Bureau of Land Management Tech. Note 366. U.S. Government Printing Office, Washington D.C.

Reviews literature on incised channels, discusses their causes and evolution, and provides resource specialists a conceptual framework for dealing with them.

Heede, B. H. 1980. Stream Dynamics: An Overview for Land Managers. U.S. Depart. Agric., A Forest Service, Rocky Mountain Research Station, General Technical Report RM-72, Fort Collins, Colorado.

Covers the general concepts of fluvial dynamics and how management actions affect streams and vegetative bank cover.

Jackson, W. L. and B. P. Van Haveren. 1984. Design for a stable channel in coarse alluvium for riparian zone restoration. <u>Water Resources</u> <u>Bulletin</u> 20(5):695-703.

Geomorphic, hydraulic, and hydrologic principles are applied to the design of a stable stream channel and riparian habitat.

Mutz, K.M. and L.C. Lee (Eds.). 1987. Wetland and Riparian Ecosystems of the American West. Eighth Annual Meeting of the Society of Wetland Scientists. Seattle, Washington.

A compendium of articles relating to wetland/ riparian habitats including several papers on creation and restoration. Platts, W.S., C. Armour, G.D. Booth, M. Bryant, J.L. Bufford, P. Cuplin, S. Jensen, G.W. Lienkaemper, G.W. Minshall, S.B. Monsen, R.L. Nelson, J.R. Sedell, and J.S. Tuhy. 1987. Methods for Evaluating Riparian Habitats with Applications to Management. U.S. Dept. Agric., Forest Service, Intermountain Research Station, Gen. Tech. Rep. INT-221. Boise, Idaho.

A compilation of methods for managing, evaluating, and monitoring riverine/riparian habitat.

Platts, W.S. and J.N. Rinne. 1985. Riparian and stream enhancement management and research in the Rocky Mountains. North Amer. Jour. Fish. Manag. 5(2A):115-125.

Reviews stream enhancement research in the Rocky Mountains, its adequacy, and research needs to improve the effectiveness of stream enhancement projects.

United States General Accounting Office. 1988. Public Rangelands--Some Riparian Areas Restored But Widespread Improvement Will Be Slow. GAO/RCED-88-105. Gaithersburg, Maryland.

Evaluates the condition of riparian habitats in the western United States, gives examples of some restored riparian areas, discusses barriers to restoration and makes recommendations to the Committee of Interior and Insular Affairs. This document doesn't cut the Forest Service and BLM any slack!

Warner, R.E. and K.M. Hendrix (Eds.). 1984. California Riparian Systems--Ecology, Conservation, and Productive Management. University of California Press, Berkeley, California.

A compendium of papers addressing a wide range of riparian topics.

APPENDIX II

BIRCH CREEK, IDAHO

Riparian and fish habitats were created in association with a feeder canal leading to a hydroelectric generating facility in southeastern Idaho. The goal of the project was to mitigate for losses of fish and riparian habitat downstream from the diversion. Due to extremely permeable substrate, an innovative design was necessary.

The 2 km channel was constructed to include 12 meanders (sinuosity ratio = 1.25) and a 6 m wide riparian zone on each side. Substrate was excavated and a plastic liner was installed to eliminate bedloss from the channel and riparian zones. Gravelly substrate was backfilled over the liner to facilitate establishment of an artificial aquifer for sustenance of riparian habitat. The substrate was judged suitable for creation of fish habitat in the constructed channel. Topsoil was used to create topographic features on the riparian zones (e.g., levees and backwashes). A structure for controlling stream stage and a fish screen were placed at the downstream end of the project area. Artificial bank overhangs and boulder placements were used to enhance fish habitat.

Preliminary evaluations indicate that the meandering pattern of the constructed channel is probably the most important factor in the success of the project. Fine sediments are accumulating on convex banks (point bars), creating favorable conditions for vegetation. A pool-riffle sequence similar to that of a natural stream is developing. Fish populations about 200 percent of the stipulated goal were measured only 18 months after construction.

An experimental approach was used to establish riparian vegetation. The stream reach was divided into 24 experimental units, each consisting of a convex bank, concave bank, and adjacent straight channel segments. Variables tested for establishment of riparian vegetation were:

- 1. Controlled flooding during periods when propagules of desirable species were being transported in the stream.
- Cuttings versus rooted propagules for several shrub species.
- 3. Transplanting versus seeding of sedges. The entire riparian zone was broadcast with native grass seeds.

Survival of unrooted willow cuttings was about

the same as for rooted stock after one season. Site conditions (i.e. available moisture) appeared to be more important to survival than method of propagation. Ten to twenty unrooted cuttings could be planted with the same effort (and expense) of one rooted cutting. Unrooted cuttings of red-osier dogwood were less successful; cuttings of choke cherry all died. Controlled flooding of the riparian zone was very successful for diversifying the composition of riparian habitat and resulted in numbers of shrub seedlings many times greater than were planted. Seeding of sedges was not successful; transplanted sedges are spreading rapidly; natural colonization of sedges is also occurring. Native grasses cover the most riparian zone (80 to 90 percent cover) and have stabilized streambanks, which are evolving to enhance cover for fish. Monitoring of revegetation is continuing.

Some factors limiting the success of this project were:

- 1. Failure of the contractor to follow procedures for stripping and stockpiling of topsoil. Mixing of topsoil with substrates resulted in shortage for construction of design features.
- 2 Failure of the contractor to adhere to the design plan. Some mid-course design changes were required to compensate for errors in construction.
- 3. Failure to anticipate the effects of ice, which covered the riparian zone to depths of several feet during winter months. Many young shrubs were "plucked" out of the ground by ice.

Cost to enhance fish and riparian habitats was about \$100,000.

Reports:

- Jensen, S.E., J. Griffith, and M. Vinson. 1987. Creation of riparian and fish habitat, Birch Creek hydroelectric facility, Clark County, Idaho, p. 144-149. In Mutz, K.M. and C.L. Lee (Eds.) Wetland and Riparian Ecosystems of the American West. Proceedings of the Eight Annual Meeting of the Society of Wetland Scientists, May 26-29, 1987, Seattle, Washington.
- Vinson, M.R. 1988. An ecological and sedimentological evaluation of a relocated cold desert stream. M.S. Thesis, Department of Biology, Idaho State University, Pocatello, Idaho.

CEDAR DRAW, SNAKE RIVER, IDAHO

Wetland habitat was created as mitigation for that destroyed by construction of a road and penstock along a minor tributary of the Snake River, near Twin Falls. The goal of the project was to create about 0.3

hectares of emergent wetland habitat to compensate for that filled by construction.

A series of 12 hydrologically linked basins were

constructed and flooded to a maximum depth of about 1.03 meters. Wetland vegetation was planted around the periphery of each pond. Soon after completion, the inlet pipe to the ponds clogged, the ponds drained and emergent vegetation went dormant or died. A more reliable water source was constructed and the basins re-flooded. In September, 1987, Less than 4 weeks following reflooding, about 11 percent of the pond surfaces were vegetated with emergent plants. Propagules are thought to have originated from an existing wetland in the immediate vicinity. Emergent plant cover varied as a function of distance from the existing wetland. In June, 1988 emergent vegetation covered about 19 percent of the ponded area. The rate of emergent vegetation establishment in a pond varied directly with the ratio of its circumference and surface area. Vegetation establishment proceeded from the edges of the ponds towards the centers. The smaller the pond, the more rapidly it was vegetated.

Cost for construction of about 0.3 hectares of wetland habitat was about \$30,000.

Reports:

- Jensen, S.E. 1986. Wetland Establishment, Cedar Draw Creek, Twin Falls County, Idaho. White Horse Associates, Smithfield, Utah.
- Jensen, S.E. 1987. Progress Report, Wetland Establishment, Cedar Draw Creek, Idaho. White Horse Associates, Smithfield, Utah.
- Jensen, S.E. 1988a. Monitoring Report, Wetland Establishment, Cedar Draw Creek, Idaho. White Horse Associates, Smithfield, Utah.

BEAR VALLEY CREEK, IDAHO

Bear Valley Creek is located in a glaciated portion of a granite batholith in central Idaho. It joins Marsh Creek to form the Middle Fork of the Salmon River. Historically, Bear Valley Creek provided spawning and rearing habitat for chinook salmon, but these habitats were seriously degraded by dredge mining in the 1950's.

A project to restore about 3.2 km of Bear Valley Creek was implemented in 1985 and 1986. Objectives of restoration were:

- 1. To reduce sediment recruitment from dredge-mined areas and sediment transport to lower stream segments.
- 2. To stabilize the channel and streambanks.
- 3. To improve water quality through minimizing turbidity.
- 4. To improve the aesthetic qualities of the mined areas.
- 5. To create or improve habitats for spawning and rearing of chinook salmon.

The approach to restoration entailed realignment of the channel, construction of a floodplain about 100 m wide, stabilization, and revegetation.

Contouring was conducted to create surfaces similar to those existing prior to mining activity. A combination of geotextile fabric, erosion control blankets, vegetation, and riprap was used to stabilize recontoured surfaces. The realigned segment of Bear Valley Creek was designed to allow the river freedom to form meanders in the constructed floodplain. Design criteria approximated the natural stream pattern and grade. Shallow sinks for collection of sediment were also created. Construction of this project was a major engineering endeavor.

Seeding and rooted willow cuttings were used to facilitate revegetation. Willow cuttings obtained from the vicinity of the site were propagated in a greenhouse and treated with an anti-transpirant to reduce dehydration before transplanting to the site. The success of one, two, and three year-old willow plantings was 97%, 88% and 82%, respectively. Redd counts have increased from 80 prior to restoration to 230 in October, 1988. The increase in redds may be attributed to factors other than restoration of the site.

Cost of the project was about \$2.5 million.

Reports:

- Konopacky, R.C., E.C. Bowles, and P.J. Cernera. 1985.
 Salmon River habitat enhancement. Annual Report FY 1984, Part 1. In Natural Propagation and Habitat Improvement. Idaho: Salmon River Habitat Enhancement. Annual Report 1984. U.S. Dept. of Energy, Bonneville Power Administration, Div. of Fish and Wildlife.
- Richards, C. and P.J. Cernera. 1987. Salmon River Enhancement. U.S. Department of Energy Bonneville Power Administration Division of Fish and Wildlife, 83-359. Corvallis, Oregon.

FELT, TETON RIVER, IDAHO

The site is located in a notch-shaped canyon incised in basalt. During construction of a road into the Teton River Canyon, fill that was side-cast down steep slopes blocked fish passage to upstream spawning habitat and covered about 0.15 hectares of riparian habitat. The purpose of the project was to mitigate for lost wetland values and functions.

The objectives were to restore fish passage, to re-establish riparian vegetation similar to that existing prior to disturbance, and to stabilize the site. Fish passage was restored by removal of rock from the stream channel. The goal of revegetation was to establish communities similar to those existing prior to disturbance. The percent shrub canopy cover and species composition were stipulated by the regulatory agency. Riparian shrubs were planted on 0.15 hectares.

Preliminary results indicate that fish passage has been restored. Permanent vegetation quadrants have been established in each community type and monitoring will take place every June and September. Revegetation has been largely unsuccessful in the riparian zone due to lack of adequate moisture and porous substrates. The incomplete status of riparian restoration precludes any judgement of success/failure at this time.

To provide compensation for temporary and

permanent losses of wildlife habitat a plot of land encompassing 730 meters of Teton Creek that was impacted by livestock grazing was purchased and will be donated to The Nature Conservancy. Plans to restore this section of Teton Creek were prepared. Restoration plans call for planting of riparian shrubs and sedges, tree revetments to enhance streambank stability, and fencing to eliminate livestock grazing. The restored habitat will compensate for that damaged by road construction.

Reports:

Johnson, C.K. 1987. Final Mitigation Plan for the Felt Hydroelectric Project. FERC No. 5089. Ecosystems Research Institute, Logan, Utah.

PIGEON COVE/SNAKE RIVER, IDAHO

Several hundred feet of riparian vegetation were destroyed during construction of a road into the Snake River Canyon near Twin Falls. A rock slide initiated by construction activities blocked much of the river, causing increased streamflow velocities that eroded streambanks. Wetland habitat supported by seeps along the canyon walls was also destroyed. A total of about 7.6 hectares of wetland/riparian habitat was impacted. Baseline assessments indicated that about 3.8 hectares could be restored.

Rock was removed from the river and used to create a bench. Sediment dredged from the river was spread over the rock to enhance vegetative establishment. Specific revegetation goals were based on Habitat Evaluation Procedures (HEP) conducted in the vicinity. Vegetation was planted in 1987.

Plans called for the surface of the bench to be 2-3 feet below the high water line to ensure seasonal flooding. Abnormally low runoff in 1987 and 1988 resulted in peak flow levels well below the elevation of the bench, resulting in minimally successful revegetation. The coarse nature of substrates used to construct the bench limited its water retention and its capacity for establishment and sustenance of vegetation. Seeps from the canyon walls rapidly percolated through the porous substrate and were thus unavailable to plants. It is anticipated that future flooding will deposit fine sediments on the bench and improve conditions for revegetation.

Monitoring of revegetation indicated that shrub/tree plantings were 80% successful in seep areas along the canyon wall. Revegetation of riparian areas were only 30 to 50 percent successful due to droughty conditions. Irrigation will be required for revegetation of the riparian areas. Transplanted xeric shrubs were mostly unsuccessful due to drought. Important lessons learned during restoration at Pigeon Cove include:

- 1. Seasonal flooding of rivers that are heavily committed for irrigation may not be counted on for restoration.
- 2 A reliable source of water may make the difference between nearly complete transplant survival (>95%) and low transplant survival (<50%).
- 3. Plant protectors intended to prevent wildlife browsing may damage transplants by falling over and bending or breaking the plants.

Revegetation efforts and monitoring of this site are continuing.

To mitigate for the 3.8 hectares of habitat that were permanently lost as well as for the temporary loss of habitat, approximately 20 hectares of relatively pristine habitat in Gooding County, Idaho, were purchased and donated to The Nature Conservancy.

Construction costs for this project were about \$500,000.

Reports:

- Johnson, C.K. 1986. Final Off-Site Mitigation Plan for LQ/LS Drain (Pigeon Cove) Hydroelectric Project. Ecosystems Research Institute, Logan, Utah.
- Welling, K. 1986. Final On-Site Revegetation Plan. LQ/LS Drain (Pigeon Cove). FERC No. 5767. Hosey and Associates.

RED RIVER AND CROOKED RIVER, IDAHO

The Red River project area consists of approximately 30 km of stream, including meandering meadow

reaches and timbered valley bottoms. The area has been impacted by dredge mining and livestock grazing. The Crooked River project area consists of 16 km of stream devastated by dredge mining.

The project areas were divided into reaches where problems and potential solutions were identified. In 1983-1985, habitat improvement was implemented, including contouring, weirs, deflectors, bank overhangs, bank stabilization structures, boulder placements, fencing of riparian zones and planting of riparian vegetation.

Monitoring of aquatic habitat condition for two years revealed several significant differences in habitat quality following stream enhancement at the lower Red River study site. Stream depth, percent pool width, bank water depth and pool quality improved in the treatment site as compared to the control site. Increases in fine sediments were evident in the treatment section, and were probably associated with the increased pool-riffle ratio. The riparian habitat variables exhibited no significant changes.

Evaluation of Crooked River habitat enhancement activities has been postponed until those activities are completed. No data are available with which to judge success. Problems encountered included inability to obtain easements from land owners to implement plans. Low survival of vegetation was attributed to planting during the hottest time of the year.

Reports:

- Hair, D. and R. Stowell. 1986. South Fork Clearwater River Habitat Enhancement. Annual Report-1985.
 In Natural Propagation and Habitat Improvement, Volume II-Idaho. Annual and Final Reports. Dept. of Energy, Bonneville Power Administration, Division of Fish and Wildlife.
- Platts, W.S., M. McHenry, and R. Torquemada. 1986. Evaluation of Fish Habitat Enhancement Projects in Crooked River, Red River, and Bear Valley Creek. Progress Report II. In Idaho Habitat Evaluation for Off-Site Mitigation Record. Annual Report 1985. U.S. Dept. of Energy, Bonneville Power Administration, Div. of Fish and Wildlife.

ELDORADO CREEK, IDAHO

Eldorado Creek is a sixth order tributary of Lolo Creek, an important anadromous fishery. Construction of a road which parallels Eldorado Creek substantially altered the configuration of the channel and blocked upstream migration of steelhead trout.

The goals of the project were to enhance streambank stability, increase pool frequency and quality, reduce substrate embeddedness, and to increase in-stream and streambank cover for three stream reaches. The approach included construction of instream structures (Log and boulder weirs, boulder placements, root wads, tree revetments), partial removal of debris dams, and planting of riparian vegetation. Measures were implemented in 1984, 1985, and 1986. At this time, all physical stream enhancements have been completed and fish have been stocked in the improved reaches. No judgement of results in terms of fisheries or revegetation success was given in the final report.

Reports:

Murphy, W. and A. Espinosa, Jr., 1985. Eldorado Creek Fish Passage Final Report, Modification M001 to Agreement DE-A179-54BP16535, In Natural Propagation and Habitat Improvement, Volume II Idaho. Annual and Final Reports. Dept. of Energy, Bonneville Power Administration. Division of Fish and Wildlife.

GRANDE RONDE RIVER, OREGON/WASHINGTON

The Joseph Creek and Upper Grande Ronde River drainages were examined as part of a study to identify, evaluate, prioritize, and recommend solutions to problems influencing anadromous fisheries. These two rivers have historically been excellent producers of anadromous fish but recent censuses indicate a decline in populations from those observed in the late 1960's and early 1970's. Declines were attributed to passage problems at mainstem Columbia and Snake River dams, user demands for the fishery resource, and impacts of logging, agriculture, roads, placer mining, and stream channelization. The goal of this project was to provide optimum spawning and rearing habitats for summer steelhead and spring chinook in selected portions of the Grande Ronde River Basin. Summaries of work proposed and implemented on these portions of streams follow.

New pools were excavated at numerous locations on Elk Creek. A number of existing pools were enlarged. Instream structures were installed to stabilize pools and to improve instream spawning and rearing habitat. Willow, alder, Siberian crabapple, and dogwood were planted along unstable streambanks. Planted areas were seeded with a grass mixture and fenced to prevent grazing by livestock.

Trees and shrubs were planted along 3.9 km of Swamp Creek. Species included white willow, Siberian crabapple, Midwest crabapple, wavey-leaf alder, river birch, and red-osier dogwood. Planted areas were seeded with a grass mixture and fenced to exclude livestock.

A habitat inventory was performed and instream structures were installed to improve pools along Fly

and Sheep Creeks. Structures include wing deflectors, sills, weirs, revetments, and digger logs, rootwads, boulder placements, and bank-covers. Planting of riparian vegetation and fencing to protect plantings were also anticipated.

Monitoring of stream and riparian enhancement projects has been scheduled but little data is available at this time. Observation of instream structures indicates that creation of pool habitat has generally accomplished project goals. Structures show little damage since their installation. No judgment of success in terms of revegetation success or fishery enhancement is possible with the information presently available.

Reports:

Miller, R. and J.P. Olivarez. 1986. Joseph Creek Drainage Off-Site Enhancement Project. Annual Report FY 1985. (July 1, 1985 through June 30, 1986). In Natural Propagation and Habitat Volume I -Oregon. Annual and Final Reports 1985. Dept. of Energy, Bonneville Power Administration, Division of Fish and Wildlife.

- Noll, W.T. 1986. Grande Ronde Habitat Improvement Project: Joseph Creek and Upper Grande Ronde River Drainages, Annual Report. In Natural Propagation and Habitat Enhancement. Volume I Oregon. Annual and Final Reports 1985. Dept. of Energy, Bonneville Power Administration, Division of Fish and Wildlife.
- Thomas, T. and M. Collette. 1986. BPA Project 84-9: Grande Ronde River Habitat Enhancement. Effective Period: April 1, 1985 to June 30, 1986. In Natural Propagation and Habitat Enhancement. Volume I - Oregon. Annual and Final Reports 1985. Dept. of Energy, Bonneville Power Administration, Division of Fish and Wildlife.

MEYERS COVE/CAMAS CREEK, IDAHO

Meyers Cove is located on Camas Creek, a tributary of the Middle Fork of the Salmon River, which is a significant producer of wild anadromous fish. The site was impacted by livestock grazing and agricultural practices. The goal of restoration was to improve habitat for spring chinook and steelhead trout spawning and rearing.

An enhancement plan was developed based on evaluations of streambank and channel morphology. Livestock management was evaluated to determine solutions to multiple use resource conflicts.

The riparian zone will be fenced and alternate water sources will be developed for livestock. Upland meadows will be reseeded with more productive grasses to compensate for loss of forage in riparian areas. The riparian zone will be contoured to eliminate high streambanks and to reduce sediment recruitment. Revegetation will consist of transplanting of willow, cottonwood, and alder seedlings and seeding of herbaceous plants. Unstable banks will be stabilized using deflectors and revetments. Instream cover will be enhanced with boulder placements. It is anticipated that streambank cover will be enhanced as the riparian zone recovers.

No data are available regarding success of implementation of these plans.

Report:

May, B.E. and R.W. Rose. 1986. Camas Creek (Meyers Cove) Anadromous Species Habitat Improvement Plant Final Report. In Natural Propagation and Habitat Improvement. Volume II--Idaho. Annual and Final Reports. Dept. of Energy, Bonneville Power Administration, Division of Fish and Wildlife.

RIPARIAN WETLAND CREATION AND RESTORATION IN THE FAR WEST: A COMPILATION OF INFORMATION

John T. Stanley¹ The Habitat Restoration Group

ABSTRACT. This chapter presents a summary of published literature pertaining to riparian habitat restoration in the far west. It is intended to assist 404 personnel in their review and development of restoration plans for mitigation of impacts to riparian habitat. Numerous references are cited dealing with the planning, design, installation, maintenance and monitoring of riparian restoration sites with emphasis on revegetation projects in California. Appendices include the following bibliographies and listings:

- 1. 13 proceedings and publications pertaining to riparian ecology,
- 2. 88 publications dealing with the selection, propagation, planting, care and growth characteristics of plant materials suitable for use in the revegetation of riparian sites,
- 3. 95 papers, reports, and texts describing riparian restoration projects, programs, techniques and standards (annotations have been prepared for 20 of these publications).

The author also presents suggested outlines for the preparation of conceptual and detailed riparian revegetation plans which can be used as checklists during the review of mitigation plans. Project profiles are presented for 37 riparian restoration projects in California and 3 projects in Oregon.

INTRODUCTION

The art/science of riparian habitat restoration is still young and still experimental. The short history of this field, its complexity, and the variable environmental conditions of different riparian communities make it difficult to synthesize successful technologies into a guide for riparian restoration project design, installation, and maintenance. The material presented in this chapter has been compiled to assist EPA 404 personnel with the analysis and review of restoration plans for mitigation of impacted riparian habitat. These materials are included to familiarize the restoration project designer or reviewer with the various factors which should be addressed. They present several of the successful approaches to riparian restoration which have been implemented in the western United States. Emphasis has been placed on identifying literature and existing projects exemplifying state-of-the-art techniques for the revegetation of riparian corridors with native riparian plant species (hence the term riparian revegetation will often be used interchangeably

with riparian restoration).

RIPARIAN ECOLOGY AND RIPARIAN RESTORATION

An understanding of the ecology of riparian systems is essential if restorationists (i.e., those planning and implementing restoration projects) are to achieve the re-creation of naturally functioning riparian systems of value to fish and wildlife. The literature on the ecology of western riparian systems was limited merely a decade ago. Since then, it has increased and continues to grow rapidly. An excellent introduction to the subject of riparian ecology can be obtained by referring to some of the following conference proceedings; Abell (In press), Johnson et al., (1985), Johnson and Jones (1977), Raedeke (1988), Sands (1977), Johnson and McCormick (1978), Warner and Hendrix (1984). A few recent summaries of the ecology of riparian systems, their current status, and their

¹EDITOR'S NOTE: Mr. Stanley's chapter differs from the other regional reviews because it was commissioned late in the process of producing this document. There was not adequate time for him to complete a synthesis, however, we felt the information he was able to compile would be useful to the readers. monitoring and management include: Brinson, Swift, Plantico, and Barclay (1981), Knopf, Johnson, Rich, Samson, and Szaro (1988), Ohmart and Anderson (1986), Platts et al. (1987), and Warner and Hendrix (1985).

Designers of riparian restoration projects need to understand how riparian habitats are exploited by wildlife. Knowing this will ensure more reliable and effective designs which are targeted at specific species or groups of species. Many papers deal with the importance of riparian habitat primarily for avifauna wildlife, although other species are addressed. Also of interest is an annotated bibliography on the importance of riparian zones to terrestrial wildlife compiled for the U.S. Army Corps of Engineers, Sacramento District's Sacramento River and Tributaries Investigation (Matroni 1980). A valuable bibliography of references pertaining to the ecology and management of Arizona riparian areas is Simcox and Zube (1985).

PREPARING OR REVIEWING RIPARIAN RESTORATION PLANS

A great deal of effort generally goes into the planning of a riparian revegetation project. The input of a variety of specialists (hydrologists, plant and animal ecologists, horticulturists, etc.) must be synthesized into one implementable approach to riparian restoration. Frequently there are specific permit requirements which must be addressed in the design of the restoration plan. The final restoration plan must be clear and sufficiently detailed for bidding and implementation by the various engineering, construction, and landscape contractors involved.

For the above reasons and because no two project sites are exactly alike, riparian restoration plans are best prepared in phases with review by agency personnel periodically during the process. The normal approach starts with site selection and evaluation followed by the riparian preparation of a preliminary restoration/revegetation plan. An outline of the contents of a typical preliminary riparian revegetation plan is presented as Appendix I. Agency review and approval of this conceptual plan helps to ensure compliance with permit conditions before considerable effort has been expended by the permittee. Since revegetation plans are frequently prepared by consultants, permittee review and approval of conceptual plans helps to eliminate conflicting interpretations of mitigation requirements between the consultant, agency personnel, and the permittee. This review also presents an opportunity for the various regulatory agencies to reach a consensus on the key elements of the

restoration plan. Another benefit of the permittee's obtaining tentative approval on a concept plan is the ability to place an order from a supplier for necessary plant species and quantities while the final plan is under preparation and review. The plant materials will, thus, be available when plans are ready for implementation, and substitution of other than appropriate species will be avoided.

Following tentative approval of the conceptual riparian revegetation plan, a final riparian revegetation plan is prepared and submitted for agency review and final approval. A suggested format and contents for a final (detailed) riparian revegetation plan is presented as Appendix II. After receiving approval of the final revegetation plan those who will be putting the restoration work out to bid must prepare contract specifications and bid documents.

Sample conceptual and final riparian revegetation plan outlines are presented in this chapter as an aid to 404 personnel responsible for the review and approval of restoration plans. They identify those considerations which generally must be addressed to plan a successful riparian restoration project. These outlines can be used as checklists for determining that the necessary steps have been taken by project planners to ensure successful plan implementation. The outlines may also prove valuable as guidelines for persons who are required to submit riparian revegetation plans but are unfamiliar with the type and extent of information which should be included.

RIPARIAN PLANT MATERIALS FOR REVEGETATION

The distribution and ecology of riparian plant species in the Western United States is discussed in many of the professional papers contained in the conference proceedings previously cited. Another body of literature which more directly addresses the concerns of restoration ecologists and horticulturists deals with the selection, propagation, installation, and maintenance of riparian plant species at revegetation sites. These references (Appendix III) are useful in the preparation of riparian revegetation plans and contract specifications. Some of these citations address plant distributions and habitat requirements and will be useful in making decisions regarding appropriate plant selection. Some papers focus on propagation techniques in general or specific propagation methods for certain riparian species. Also included are references discussing planting techniques and measures required for the proper care of these riparian species through the establishment period. Many of the references included in Appendix III contain information on

the growth characteristics of riparian species, which can often be a deciding factor in plant selection, and the avoidance of maintenance problems, especially when designing urban stream restoration projects. There are, of course, many other fine field guides of native flora, which have not been included in Appendix III, which will also be valuable in making decisions on the appropriate plant pallette. It should be remembered that availability of the specified plant materials is critical to the execution of the restoration design.

Fortunately, many nurseries now include several riparian tree and shrub species as part of their regular stock. However, many riparian plants still are not readily available or are available only in very small quantities at commercial nurseries. Depending upon the size of the project and the species composition, the quantities needed may often exceed quantity levels normally stocked by nurseries. However, many native plant nurseries are willing to contract-grow most species. As a rule, a full year or more lead time should be anticipated between ordering plant materials and their availability for installation. Another factor to consider when deciding whether to contract grow or purchase available plants is "ecological purity"; nursery stock rarely is composed of local genetic material. Information on seed collection and propagation is also available from the U.S. Department of Agriculture (Schopmeyer 1974) and the Soil Conservation Service plant material laboratories.

RIPARIAN RESTORATION/REVEGETATION LITERATURE

A wide variety of riparian restoration projects have been reported in the literature. The annotated bibliography (Appendix IV) included with this chapter contains 20 references. They have been included to give the reader an awareness of the variety of goals, objectives, and approaches to riparian restoration and the complexity of expertise, planning, and analysis required in the design and implementation of a successful riparian restoration project.

Appendix V contains 75 additional references which document the planning, design, installation, and maintenance of riparian restoration projects in the Western United States (with emphasis on California). Selection of helpful references can be based on similarities with the region in which the documented restoration project occurred, the type of stream, the type of riparian community, the type of associated upland habitat, target wildlife species, environmental conditions (climate, groundwater levels, frequency of flooding) and so forth. Those who wish to stay abreast of current developments and activities in the field of restoration ecology may wish to read Restoration and Management Notes (R&MN), the journal of the Society for Ecological Restoration. R&MN is prepared by the University of Wisconsin Arboretum staff (editor, William R. Jordan, III) and is published by the University of Wisconsin Press. Summaries of riparian restoration projects have been contained in many of the semiannual issues since R&MN's inception in 1981.

RIPARIAN RESTORATION/REVEGETATION PROJECT PROFILES

The design and installation of riparian restoration projects followed closely upon the heels of our renewed concern over the magnitude of loss of riparian habitat in the western United States. During the past 10 years several hundred riparian restoration projects have been implemented in California (Stanley et al. in press.) and southeastern Oregon. Some of these projects have been experimental, with the goal of perfecting effective and cost-efficient means of re-establishing riparian plant species. Often the project goal has been to restore or enhance habitat values for riparian dependent bird species which are either endangered or of concern. Numerous stream restoration projects have included the re-establishment of riparian vegetation to stabilize streambanks, to provide shade and cover for fish, and to reduce siltation for the enhancement of fishery habitat. Some restoration projects have focused on the re-establishment of favorable environmental conditions for the natural regrowth of riparian vegetation (such as restoring higher ground water tables achieved through the installation of grade stabilization structures) while at the same time preventing controllable habitat loss (such as the use of temporary fencing for the exclusion of livestock). Many riparian revegetation projects have been designed as mitigation for project impacts; especially for flood control and channel improvement projects, transportation (highway and bridge construction) projects, and industrial and residential development. Many of the riparian restoration projects in urban areas have had the dual goals of habitat improvement and enhancement of the aesthetic environment. The Soil Conservation Service and other public agencies have been planting riparian vegetation for many years in connection with streambank stabilization projects and now are promoting the use of riparian vegetation in biotechnical bank protection measures.

The project profiles presented in Appendix VI represent a cross-section of riparian restoration projects in California and southeastern Oregon.

Only those projects which have been partially or entirely installed are included although it is recognized that there are many possibly more significant projects which are presently in the planning phase or which have been planned but not yet implemented. The projects profiled include a wide variety of geographic areas, elevations, and habitat types. The 40 riparian restoration projects described in these profiles are located in 23 different counties in California and 2 in Oregon. They range in elevation from near sea level along the coast to over 7,500 feet in the Sierra. Habitat types being restored include many of the 34 different types of riparian and bottomland communities described by the California Department of Fish and Game (Holland 1986). They are adjacent to many different stream types (as per Rosgen 1985). They include a wide range in project size from 0.3 acre to over 400 acres and from 300 linear feet of streambank to over 10 miles.

ACKNOWLEDGEMENTS

I wish to gratefully acknowledge the assistance of John P. Rieger of the California Department of Transportation, San Diego, for his contributions to this chapter. Mr. Rieger drafted a number of the annotations for the bibliography and prepared the profiles for southern California revegetation projects. A number of other professionals assisted with the preparation of the project profiles, including Bertin Anderson with the Revegetation and Wildlife Center; Frank Chan and Roland Risser with the Pacific Gas and Electric Company; Wayne Elmore with the U.S. Department of the Interior, Bureau of Land Management; Bruce Follansbee of LSA Associates; Don Engler with the Marin County Flood Control and Water Conservation District; Dr. Bernard Goldner of the Santa Clara Valley Water District; John Key with the U.S. Department of Interior, Bureau of Land Management; Jim King formerly with the California Department of Water Resources and presently with the California State Coastal

Conservancy; Nancy Reichard and Sungnome Madrone with the Redwood Community Action Agency; Skip Mills with the Sacramento District Office of the U.S. Army Corps of Engineers; Johnathan Oldham and Brad Valentine with the Kings River Conservation District; Ron Schultze and Ralph Blair with the U.S. Department of Agriculture, Soil Conservation Service; John Sully with the California Department of Transportation; Greg Sutter and Steve Chainey with Jones and Stokes Associates; Ronald Tiller and Tom Griggs with The Nature Conservancy; Leah Wills and Mike Kossow with the Plumas Corporation; and Fred Wollin and Rick Baker of the Alameda County Flood Control and Water Conservation District. I especially wish to thank my secretary, Marleah Scott, for typing the project profiles and bibliographies and my staff, Michael Marangio and William Lapaz, for assisting with the development and editing of these materials.

LITERATURE CITED

- Abell, D. (Ed.). In press. California Riparian Systems Conference: Protection, Management and Restoration for the 1990's. September 22-24, 1988. U.S. Dept. Agric., Forest Service.
- Brinson, M.M., B.L. Swift, R.C. Plantico, and J.S. Barclay. 1981. Riparian Ecosystems: Their Ecology and Status. U.S. Dept. Interior, Fish and Wildlife Service, Biological Services Program. FWS/ OBS-81/17.
- Holland, R.F. 1986. Preliminary Descriptions of the Terrestrial Communities of California. State of California, The Resources Agency, Department of Fish and Game.
- Johnson, R.R., C.D. Ziebell, D.R. Patton, P.F. Ffolliott, and R.H. Hamre (Eds.). 1985. Riparian Ecosystems and Their Management: Reconciling Conflicting Uses. U.S. Dept. Agric., Forest Service, General Technical Report RM-120.

- Johnson, R.R. and D.A. Jones (Eds.). 1977. Importance, Preservation and Management of Riparian Habitat: A Symposium. U.S. Dept. Agric., Forest Service, General Technical Report RM-43.
- Johnson, R.R. and J.F. McCormick (Eds.). 1978. Strategies for Protection and Management of Floodplain Wetlands and Other Riparian Ecosystems. U.S. Dept. Agric., Forest Service, General Technical Report WO-12. Washington, D.C.
- Knopf, F.L., R.R. Johnson, T. Rich, F.B. Samson, and R.C. Szaro. 1988. Conservation of riparian ecosystems in the United States. <u>Wilson Bull.</u> 100(2):272-284.
- Motroni, R. 1980. The Importance of Riparian Zones to Terrestrial Wildlife: An Annotated Bibliography.
 U.S. Fish and Wildlife Service, Division of Ecological Services, Sacramento, California.

- Ohmart, R.D. and B.W. Anderson. 1986. Riparian Habitat, p. 169-199. In A.W. Cooperrider, R.J. Boyd, and H.R. Stuart (Eds.), Inventory and Monitoring of Wildlife Habitat. U.S. Dept. Interior, Bureau of Land Management Service Center, Denver Colorado.
- Platts, W.S., C. Maour, G.D. Booth, M. Bryant, J.L. Bufford, P. Cupin, S. Jensen, G.W. Lienkaemper, G.W. Minshall, S.B. Monsen, R.L. Nelson, J.R. Sedell, and J. Tuhy. 1987. Methods for Evaluating Riparian Habitats with Applications to Management. U.S. Dept. Agric., Forest Service, General Technical Report INT-221.
- Raedeke, K.J. (Ed.). 1988. Streamside Management: Riparian Wildlife and Forestry Interactions. Proceedings of Symposium. Institute of Forest Resources, University of Washington, Seattle, Washington.
- Rosgen, D.L. 1985. A stream classification system, p. 91-95. In R.R. Johnson, C.D. Ziebell, D.R. Patton, P.F. Ffolliott, and R.H. Hamre (Eds.), Riparian Ecosystems and Their Management: Reconciling Conflicting Uses. U.S. Dept. Agric., Forest Service, General Technical Report RM-120.

- Sands, A. (Ed.). 1977. Riparian Forests in California: Their Ecology and Conservation. Institute of Ecology Publication No. 15, University of California, Davis, California.
- Simcox, D.E. and E.H. Zube. 1985. Arizona Riparian Areas: A Bibliography. School of Renewable Natural Resources, College of Agriculture, University of Arizona. Tucson, Arizona.
- Stanley, J.T., J. Rieger, and A. Sands. In press. A survey of riparian restoration projects in California. In D. Abell (Ed.), California Riparian Systems Conference: Protection, Management and Restoration for the 1990's. September 22-24, 1988. U.S. Dept. Agric., Forest Service.
- Warner, R.E. and K.M. Hendrix (Eds.). 1984. California Riparian Systems: Ecology, Conservation and Productive Management. University of California Press, Berkeley.
- Warner, R.E. and K.M. Hendrix. 1985. Riparian Resources of the Central Valley and California Desert. State of California, The Resources Agency, Department of Fish and Game.

APPENDIX I: INFORMATION NEEDED FOR REVIEW AND APPROVAL OF A PRELIMINARY (CONCEPTUAL LEVEL) RIPARIAN REVEGETATION PLAN

Because of the effort involved in preparing a detailed riparian revegetation plan, it is often appropriate to first review a preliminary, conceptual level, plan. A more detailed, final, riparian revegetation plan can then be prepared following approval of the guidelines presented in the preliminary plan. A preliminary, or conceptual level, riparian revegetation plan generally should contain the following information:

- 1. A map of the area(s) which are to be revegetated.
- 2. A brief statement of project goals and objectives.
- 3. A list of the acceptable plant species to be installed (depending upon timing and availability) and a preliminary estimate of the amount of each required.
- 4. A schematic planting plan showing: a) planting zones which will be revegetated with the appropriate plant materials for use in each zone; b) desired percent composition of plant species to be planted in each area and guidelines for plant spacing and planting density.
- 5. A discussion of major site improvements required before installation and a preliminary grading and drainage plan.
- 6. Identification of any major constraints.
- 7. A preliminary cost estimate for each of the major project components (final plan preparation, site preparation, purchase of plant materials, plant installation, establishment period maintenance, etc.).

APPENDIX II: SUGGESTED FORMAT AND CONTENTS FOR A FINAL (DETAILED) RIPARIAN REVEGETATION PLAN

A final revegetation plan for riparian restoration should contain the following information, as appropriate. The depth of background analysis, thoroughness of planning, and level of detail for presentation of each of the plan components will depend upon a number of circumstances. For example, riparian revegetation plans which will be accompanied by specifications for competitive bid by contractors will need to be presented in much more detail than plans which are intended for installation on private property using volunteer labor under the direction of advisors. Regardless of the level of detail of plan presentation some consideration must be given to each of the following topics in order to ensure that the plan is well conceived, cost effective, and will result in the successful establishment of riparian vegetation.

INTRODUCTION

- l. Statement of goals and objectives.
- 2. Location map(s) showing project site.
- 3. Map or plan showing areas which will be revegetated.
- 4. Discussion of any permit conditions or requirements affecting revegetation design and plant selection.
- 5. Rationale for design (i.e., database used to select plant pallette, plant composition, planting densities, pattern, etc.).

ANALYSIS OF SITE CONDITIONS

- 1. Laboratory analysis and evaluation of soil samples.
- 2. Description of soils and soil moisture.
- 3. Discussion of soil problems and need for correction.
- 4. Summary of available information on depth to groundwater and/or the results of field tests (piezometer monitoring).
- Evaluation of rainfall data (as it may affect plant selection, choice of propagule, irrigation requirements, etc.).
- 6. Anticipated extent and duration of flooding/inundation.
- 7. Analysis of the effect of slope and aspect of areas to be planted on plant selection and planting plan.
- 8. Determination of availability of water for irrigation.

9. Evaluation of the effect of the above site conditions on plant selection, installation methods, etc.

PLANT MATERIALS

- 1. List of plant species which will be installed (sometimes referred to as the plant palette).
- 2 Selected or preferred type of planting stock (i.e., propagules) to be utilized (i.e., seeds, cuttings, rooted cuttings, liners, tublings, 1 gallon containers, etc.).
- 3. Amount of each type of plant material required.
- Available/recommended commercial source(s) of plant materials.
- 5. Localities available for collection of plant materials (seeds, cuttings, etc.).
- 6. Lead time required for the procurement of plant materials.
- 7. Suitable (recommended) planting time period.

PLANTING DESIGN AND LAYOUT

This is sometimes called planting plan.

- 1. Recommended plant mixes/planting associations.
- 2 Zones to be planted (with appropriate mixes).
- 3. Desired percent composition for each plant species.
- 4. Plant spacing and planting density.
- 5. Design considerations (clustering of plants, etc.)
- 6. Recommended seed mix and application rate for herbaceous ground cover (where appropriate for erosion control, weed control, habitat enhancement, etc.).

SITE PREPARATION

- 1. Grading and drainage plans.
- 2. Weed control.
- 3. Removal of invasive non-native plants.
- 4. Pest control.
- 5. Tillage.
 - Soil augmentation.

6

IRRIGATION SYSTEM (where appropriate)

- 1. Type of irrigation (e.g., overhead sprinkler, flood irrigation, drip emitter, hand watering, etc.).
- 2. System layout and specifications.
- 3. Installation.

INSTALLATION OF PLANT MATERIALS

- 1. Purchasing, transportation, and storage of plant materials on-site.
- 2. Collection and handling of on-site material.
- 3. Lay-out (flagging of planting locations).
- 4. Methods of installation (e.g. water jet, augered holes).
- 5. Schematic drawings of installation procedures.
- 6. Application of fertilizer in planting holes.
- 7. Watering basins, etc.
- 8. Timing and coordination.

PLANT PROTECTION

These should be implemented at the time of plant installation and/or during the establishment period.

- 1. Browse protection.
- 2. Seed protection.
- 3. Staking.
- 4. Sun protection.
- 5. Insect protection (e.g., grasshoppers).
- 6. Weed Control (e.g., fabric, mulch, etc.).

ESTABLISHMENT PERIOD MAINTENANCE

- 1. Length of establishment period.
- 2. Control of weed competition.
- 3. Acceptable level of mortality and required replacement of dead plants.
- Supplemental planting of additional areas and/or species not available in the first year.
- Frequency and amount of irrigation (including monitoring of necessity for irrigation).
- 6. Other maintenance (e.g., fertilization, thinning of direct seed sites, etc.).
- 7. Maintenance schedule.
- 8. Potential for vandalism and strategy for control of vandalism.

MONITORING PROCEDURE (where required)

- 1. Documentation procedures during installation.
- 2 Monitoring of plant survival, growth, and vigor.
- 3. Monitoring of environmental conditions.
- 4. Photodocumentation of results.
- 5. Periodic sampling of composition and cover.
- 6. Monitoring of wildlife use.

COST ANALYSIS

- 1. Labor and equipment needed for site preparation and installation.
- 2 Establishment period maintenance costs.
- 3. Itemized budget.

APPENDIX III: BIBLIOGRAPHY OF LITERATURE PERTAINING TO THE SELECTION, PROPAGATION, PLANTING, CARE AND GROWTH CHARACTERISTICS OF PLANT MATERIALS SUITABLE FOR USE IN THE REVEGETATION OF RIPARIAN SITES IN THE WESTERN UNITED STATES WITH EMPHASIS ON CALIFORNIA.

- Abrams, L. 1944. Illustrated Flora of the Pacific States. Stanford University Press. Stanford University, California.
- Bakker, E. 1984. An Island Called California. University of California Press, Berkeley, California.
- Barbour, M.G. and J. Major (Eds.). 1977. Terrestrial Vegetation of California. John Wiley and Sons, New York, New York.
- Barry, W.J. 1988. Some uses of riparian species in the landscape and for revegetation, p. 164-168. In J.P. Rieger and B.K. Williams (Eds.), Proceedings of the Second Native Plant Revegetation Symposium. San Diego, California. Society for Ecology Restoration and Management, Madison, Wisconsin.
- Barry, W.J. and R.M. Sachs. 1968. Vegetative Propagation of Quaking Aspen. <u>Cal. Ag.</u> 22(1):14-16.
- Butterfield, H.M. 1965. Shrubs for Coast Counties in California. University of California, Agricultural Extension Service.
- Chan, F.J. 1974. Direct seeding--from experimentation to application, p. 44-48. In W.C. Sharp and T.E. Adams, Jr. (Eds.), Erosion Control Symposium Proceedings, U.S. Dept. Agric., Soil Conservation Service and Univ. of California, Cooperative Extension, Sacramento, California.
- Chan, F.J., R.W. Harris, and A.T. Leiser. 1977. Direct Seeding Woody Plants in the Landscape. University of California, Division of Agricultural Sciences. Leaflet 2577.
- County of Los Angeles. 1974. Green Belts for Brush Fire Protection and Soil Erosion Control in Hillside Residential Areas. Department of Arboreta and Botanic Gardens, Arcadia, California.
- Crampton, B. 1974. Grasses in California. University of California Press, Berkeley and Los Angeles, California.
- Cummings, M.W., M.H. Kimball, and W.M. Longhurst. 1971. Deer-Resistant Plants for Ornamental Use. Division of Agricultural Sciences, University of California, Berkeley, California.
- Daar, S., N. Hardesty, R. Hileman, D. Michaelson, and
 W. Olkowski. 1979. Vegetation checklist of potentially useful plant species for introduction into Dept. of Water Resources level ecosystems, p. 42-59. In Third Integrated Pest Management Report for Division of Planning, Department of Water Resources. Center for the Integration of Applied Sciences, John Muir Institute, Berkeley, California.

Danielsen, C. 1982. Sources of native plants:

nurseries, seeds, and sales. Fremontia 10(3):25-28.

- Doran, W.L. 1957. Propagation of Woody Plants by Cuttings. Experiment Station Bulletin 491. University of Massachusetts, College of Agriculture, Amhurst, Massachusetts.
- Edmunds, L.L. 1943. Native Plants for Ground Cover. Journal of the California Horticultural Society 4:58-63.
- Emery, D. 1964. Seed propagation of native California plants. Leaflets of the Santa Barbara Botanic Garden. Santa Barbara, California. 1(10):82-95.
- Evans, M. 1984. Revegetation nursery stock availability and supply problems--the propagator's perspective. In J.P. Rieger and B.A. Steele (Eds.), Proceedings of the Native Plant Revegetation Symposium. California Native Plant Society, San Diego, California.
- Everett, P.C. 1957. A Summary of the Culture of California Plants. Rancho Santa Ana Botanic Garden, Claremont, California.
- Ferguson, B. (Ed.) No date. All About Trees. Ortho Books, Chevron Chemical Company, San Francisco, California.
- Ferris, R.S. 1968. Native Shrubs of the San Francisco Bay Region. University of California Press, Berkeley and Los Angeles, California.
- Fowells, H.A. 1965. Silvics of Forest Trees of the United States. Agriculture Handbook No. 271. Prepared by the Division of Timber Management Research, U.S. Dept. of Agriculture, Forest Service, Washington, D.C.
- Griffin, J.R. and W.B. Critchfield. 1972. The Distribution of Forest Trees in California. U.S. Dept. Agric., Forest Service Research Paper PSW-82. Pacific Southwest Forest and Range Experiment Station, Berkeley, California.
- Hardesty, N.M. 1984. Oak Woodland Preservation and Land Planning: Portola Valley Ranch. Hardesty Associates. Menlo Park, California.
- Harlacher, R.A. 1984. Production of native plant materials for wildlife management programs, p. 62-69. In J.P. Rieger and B.A. Steele (Eds.), Proceedings of the Native Plant Revegetation Symposium, California Native Plant Society, San Diego, California.
- Harris, R.W. 1983. Arboriculture, Care of Trees, Shrubs, and Vines in the Landscape. Prentice Hall, Inc., Englewood Cliffs, New Jersey.

Hartman, H.T. and D.E. Keser. No date. Plant

Propagation, Principles and Practices. Prentice Hall, Inc., Englewood Cliffs, New Jersey.

- Heebner, C.F. and M.J. Bergener. 1983. Red Alder: A Bibliography with Abstracts. U.S. Dept. Agric., Forest Service, Pacific Northwest Forest and Range Experiment Station, General Technical Report PNW-161.
- Henry, W.P., N.L. Sodman, A.R. Black, R. Clark, B. Holton, S.L. Granholm, W.D. Kanemoto, and R.E. Palmer. 1986. Riparian Planting Design Manual for the Sacramento River--Chico Landing to Collinsville. U.S. Army Corps of Engineers, Sacramento District, Sacramento, California.
- Hepting, G.H. 1971. Diseases of Forest and Shade Trees of the United States. U.S. Dept. of Agriculture, Forest Service. Agriculture Handbook No. 386. Superintendent of Documents, U.S. Government Printing Office, Washington, D.C.
- Heritage Oaks Committee. 1977. Native Oaks--Our Valley Heritage. A Guide to the Botany, Care, and Planting of Native Oaks in the Sacramento Valley. Sacramento County Office of Education, Sacramento, California.
- Horton, J.S. 1949. Trees and Shrubs for Erosion Control on Southern California Mountains. California Department of Natural Resources, Division of Forestry, Sacramento, California.
- Howell, J.T. 1970. Marin Flora. University of California Press, Berkeley, California.
- Howitt, B.F. and J.T. Howell. 1964. The Vascular Plants of Monterey County, California. University of San Francisco, San Francisco, California.
- Jepson, W.L. 1923-1925. A Manual of the Flowering Plants of California. Associated Students Store, University of California, Berkeley, California.
- Jepson, W.L. 1923. The Trees of California. Associated Students Store, University of California, Berkeley, California.
- Labadie, E.L. 1978. Native Plants for Use in the California Landscape. Sierra City Press. Sierra City, California.
- Landis, T.D. and E.J. Simonich. 1984. Producing native plants as container seedlings, p. 16-25. In Proc. Intermountain Nurseryman's Association 1983 Conference, August 8-11, 1983, Las Vegas, Nevada. U.S. Dept. Agric., Forest Service General Technical Report INT-168.
- Leiser, A.T. and J.J. Nussbaum. 1974. Trees and shrubs for recreation areas, p. 49-66. In W.C. Sharp and T.E. Adams, Jr. (Eds.), Erosion Control Symposium Proceedings, U.S. Dept. Agric., Soil Conservation Service and Univ. of California Cooperative Extension, June 11-12, 1974, Sacramento, California.
- Lenz, L.W. 1977. Native Plants for California Gardens. Rancho Santa Ana Botanic Garden. Claremont, California.

Lenz, L.W. and J. Dourley. 1981. California Native

Trees and Shrubs for Garden and Environmental Use in Southern California and Adjacent Areas. Rancho Santa Ana Bctanic Garden. Claremont, California.

- Martin, A.C., H.S. Zim, and A.L Nelson. 1951. American Wildlife & Plants--a Guide to Wildlife Food Habits. Dover Publications, Inc. New York, New York.
- Mason, H.L. 1969. A Flora of the Marshes of California. University of California Press, Berkeley, California.
- Mathias, M.E., H. Lewis, and M.H. Kimball. 1974. Native California Plants for Ornamental Use. Cooperative Extension, University of California.
- McClintock, E. and A.T. Leiser. 1979. An Annotated Checklist of Woody Ornamental Plants of California, Oregon and Washington. Division of Agricultural Sciences, University of California, Berkeley, California.
- McMinn, H.E. 1939. An Illustrated Manual of California Shrubs. University of California Press. Berkeley and Los Angeles, California.
- McMinn, H.E. 1948. Sixteen Choice California Woody Plants Used in Landscaping. <u>Journal of the</u> <u>California Horticultural Society</u> 9:70-74.
- McMinn, H.E. and E. Maino. 1947. An Illustrated Manual of Pacific Coast Trees. University of California Press. Berkeley, California.
- Metcalf, W. 1959. Native Trees of the San Francisco Bay Region. University of California Press, Berkeley and Los Angeles, California.
- Mirov, N.T. and C.J. Kraebel. 1939. Collecting and Handling Seeds of Wild Plants. Forestry Pub. No. 5. U.S. Department of Agriculture, Government Printing Office, Washington, D.C.
- Mirov, N.T. and C.J. Kraebel. 1945. Additional Data on Collecting and Propagating Seeds of California Wild Plants. California Forest and Range Experiment Station. Berkeley, California.
- Monsen, S.B. 1981. Plants for revegetation of riparian sites within the Intermountain Region, p. 83-89. In U.S. Dept. Agric., Forest Service Technical Report INT-152.
- Munz, P.A. and D.D. Keck. 1973. A California Flora and Supplement. University of California Press, Berkeley and Los Angeles, California.
- Peattie, D.C. 1953. A Natural History of Western Trees. The Riverside Press, Cambridge, Massachusetts.
- Peterson, V. 1966. Native Trees of Southern California. University of California Press.
- Platts, W.S., C. Maour, G.D. Booth, M. Bryant, J.L. Bufford, P. Cupin, S. Jensen, G.W. Lienkaemper, G.W. Minshall, S.B. Monsen, R.L. Nelson, J.R. Sedell, and J. Tuhy. 1987. Methods for Evaluating Riparian Habitats with Applications to Management. U.S. Dept. Agric., Forest Service, General Technical Report INT-221.

- Raven, P.H. 1966. Native Shrubs of Southern California. University of California Press, Berkeley and Los Angeles, California.
- Robbins, W.W., M.K. Bellue, and W.S. Ball. 1970. Weeds of California. State of California, Sacramento, California.
- Roof, J.B. 1959. Guide to the Plant Species of the Regional Parks Botanic Garden. East Bay Regional Park District, Oakland, California.
- Rowntree, L. 1936. Hardy Californians. The McMillan Company, New York, New York.
- Rowntree, L. 1939. Flowering Shrubs of California. Stanford University Press.
- Sampson, A.W. and B.S Jespersen. 1963. California Range, Brushland and Browse Plants. University of California, Division of Agricultural Sciences. California Agriculture Experiment Station, Extension Service.
- Saratoga Horticultural Foundation. 1979. Selected California Native Plants with Commercial Sources. Saratoga Horticultural Foundation, Saratoga, California.
- Saratoga Horticultural Foundation. 1980. Selected California Native Plants in Color. Saratoga Horticultural Foundation, Saratoga, California.
- Saratoga Horticulture Foundation. 1982. Success List of Water Conserving Plants. Saratoga Horticultural Foundation, Saratoga, California.
- Sargent, C.S. 1961. Manual of the Trees of North America (exclusive of Mexico), Volume One. Dover Publications, Inc., New York.
- Sargent, C.S. 1961. Manual of the Trees of North America (exclusive of Mexico), Volume Two. Dover Publications, Inc. New York.
- Schettler, S. and M. Smith. 1979. Nursery propagation of California Oaks, p. 143-148. In T. Plumb (Ed.), Ecology, Management, and Utilization of California Oaks. Pacific Southwest Forest and Range Experiment Station General Technical Report. PSW-44.
- Schmidt, M.G. 1980. Growing California Native Plants. University of California Press. Berkeley and Los Angeles, California.
- Schmidt, R.A., Sr. (Ed.) 1983. Management of Cottonwood-Willow Riparian Associations in Colorado. The Wildlife Society, Colorado Chapter.
- Schopmeyer, C. S. 1974. Seeds of Woody Plants in the United States. Agriculture Handbook No. 450. Forest Service, U.S. Department of Agriculture, Washington, D.C.
- Singer, S. 1981. Groundcover-A Planting Guide for Erosion Control in Santa Cruz County. U.S. Soil Conservation Service. Santa Cruz County Resource Conservation District, Soquel, California.

- State of California. 1979, 1981. Bulletin 209: Plants of California Landscapes. State of California, The Resources Agency, Department of Water Resources. Sacramento, California.
- Stiles, W.A. III. 1975. A Landscaping Guide to Native and Naturalized Plants for Santa Clara County. Santa Clara Valley Water District, San Jose, California.
- Sudworth, G.B. 1908. Forest Trees of the Pacific Slope. United States Government Printing Office, Washington, D.C.
- Sunset. 1979. New Western Garden Book. Lane Publishing Co., Menlo Park, California.
- Thomas, J.H. 1975. Flora of the Santa Cruz Mountains of California. Stanford University Press. Stanford, California.
- Thomas, J.H. and D.R. Parnell. 1974. Native Shrubs of the Sierra Nevada. University of California Press, Berkeley and Los Angeles, California.
- University of California, Division of Agricultural Sciences. 1979. Landscape Trees for the Great Central Valley of California. Leaflet 2580.
- University of California, Division of Agricultural Sciences. 1978. Native California Plants for Ornamental Use. Leaflet 2831.
- University of California, Division of Agricultural Sciences. 1984. Oaks on Home Grounds. Leaflet 2783.
- University of California, Division of Agricultural Sciences. 1983. Plant Your Own Oak Tree. Leaflet 21334.
- University of California, Division of Agricultural Sciences. 1983. Ten Common Questions About Forest Tree Planting. Leaflet 21368.
- U.S. Dept. of Agriculture, Soil Conservation Service. 1972-1976. Management and Uses of California Blackberry, California Rose, California Sycamore, White Alder. U.S. Dept. Agric., Soil Cons. Serv., Portland, Oregon.
- U.S. Dept. of Agriculture. 1977. Wildlife Habitat Leaflet No. 6--Willow, Cottonwood. U.S. Dept. of Agriculture, U.S. Soil Conservation Service, California Dept. of Fish and Game.
- U.S. National Park Service. 1980. Technical Specifications for Erosion Control Measures and Watershed Rehabilitation. Redwood National Park, California.
- Van Dersal, W.R. 1942. Ornamental American Shrubs. Oxford University Press, New York, London, Toronto.
- Van Rensselaer, M. and H.E. McMinn. 1942. Ceanothus. Gilleck Press, Berkeley, California.
- Western Nature Study. 1930. Trees of valley and foothill. San Jose State College, San Jose, California.

APPENDIX IV: ANNOTATED BIBLIOGRAPHY OF SOME KEY LITERATURE PERTAINING TO RIPARIAN RESTORATION/REVEGETATION IN THE WESTERN UNITED STATES.

Anderson, B.W. and R.D. Ohmart. 1985. Riparian revegetation as a mitigating process in stream and river restoration, p. 41-79. In J.A. Gore (Ed.). The Restoration of Rivers and Streams: Theories and Experience. Butterworth Publishers. Boston, .-Massachusetts.

This chapter describes some of the early revegetation efforts performed by the authors on the Lower Colorado River. Before discussing the techniques of the revegetation, a discussion of avian habitat analysis and rodent habitat relationships is presented. This forms the data basis for decision in the restoration design. General predictions are concluded from the database. Species preference was identified and species richness predicted upon species composition of the riparian habitat. Specific discussion concerning the actual installation of a project on the Colorado River follows, including deep tillage (to 3 m.) which is directly related to increased survivorship. Shorter discussions are included which address the impact of weeds, eliminating salt cedar, density of food and irrigation requirements, growth and survival of the vegetation, and avian uses of revegetation. A discussion of itemized costs concludes the chapter. This latter section is valuable from the standpoint of items to consider or include in the development of a design. The costs, while representative of the operations on the Colorado River, do not reflect fair market wages, union labor, or general contractor's overhead. The costs can at least be used on a percentage level in estimating costs using current costs. The needs of monitoring and accurate data gathering are addressed so that desired objectives can be met. An outline is included describing the procedures involved in planning for mitigation. This chapter covers a lot of information that directly relates to the designing and installation of a restoration site. The chapter is limited in that some unique situations exist on the Colorado River which do not occur everywhere (i.e., soil density, need for deep tillage). Almost universal is the need for control of weeds and exotics, especially salt cedar, away from the Colorado River. In addition to the installation and irrigation discussion, the itemization forms a sound foundation from which most revegetation projects can be developed.

Anderson, B.W., J. Disano, D.L. Brooks, and R.D. Ohmart. 1984. Mortality and growth of cottonwood on dredge-spoil, p. 438-444. In R.E. Warner, and K.M. Hendrix (Eds.), California Riparian Systems: Ecology, Conservation and Productive Management. University of California Press, Berkeley.

Summarizes results of test plantings of Fremont cottonwood rooted cuttings on a 30 ha dredge-spoil site next to the Colorado River (southeast of Palo Verde, Imperial County, California). Reports on the survival and growth of trees planted in augered holes of various depths and for controls planted without any deep tillage. Also evaluates the effects of varying duration of drip irrigation combined with various depths of tillage on the survival and growth of cottonwood trees. Makes recommendations regarding type and size of plant material, soil conditions, size and depth of augered holes, planting time period, fertilization, the amount and length of irrigation and weed and herbivore control.

Anderson, B.W., R.D. Ohmart, and J. Disano. 1978.
 Revegetating the riparian floodplain for wildlife, p. 318-331. In Strategies for Protection and Management of Floodplain Wetlands and Other Riparian Ecosystems. U.S. Department of Agriculture, Forest Service, Calloway Gardens, Georgia.

Presents results of a two-phased study of riparian vegetation-wildlife interactions begun in 1973 in the lower reaches of the Colorado River. Summarizes data concerning the vegetative parameters associated with large avian densities and diversities along the Colorado River. Presents a model for riparian revegetation designed to enhance wildlife value by maximizing foliage height diversity and horizontal foliage diversity. Presents data on growth and survival at the end of one year for Goodings willows, cottonwoods, honey mesquite, palo verde, quail bush, and salt bush. Summarizes faunal data collected after monitoring the revegetation site for one year.

Apple, L.L. 1985. Riparian habitat restoration and beavers, p. 489-490. In R.R. Johnson, C.D. Ziebell, D.R. Patton, P.F. Ffolliott, and R.H. Hamre (Eds.), Riparian Ecosystems and Their Management: Reconciling Conflicting Uses. U.S. Dept. Agric., Forest Service, General Technical Report RM-120.

Reports on results of a study using relocated beavers as a management tool for stabilizing and improving degraded riparian habitats in southwestern Wyoming. Evaluates effectiveness of providing relocated beavers with aspen trees and artificial materials for dam construction. Describes the process wherein stream flow velocities and sediment transport are reduced and the water table is elevated, resulting in reestablishment of the riparian community.

Clay, D.H. 1984. High mountain meadow restoration, p. 477-479. In R.E. Warner, and K.M. Hendrix (Eds.), California Riparian Systems: Ecology, Conservation and Productive Management. University of California Press, Berkeley.

Discusses techniques employed by the Soil Conservation Service for stabilizing streams and restoring riparian vegetation in high mountain wet meadows damaged by livestock grazing. Outlines procedure for the installation of rock sills in order to cause sediment to fill in eroded channels, thereby restoring a high water table necessary for the growth of wet meadow vegetation and streambank willows. Gives cost of a typical rock grade-stabilization structure and shows before and after photos of a project site on Willow Creek in Modoc County, California. Goldner, B.H. 1988. The Alamitos Creek revegetation project: the lessons learned, p. 185-192. In J.P. Rieger and B.K. Williams (Eds.), Proceedings of the Second Native Plant Revegetation Symposium. San Diego, California. Society for Ecological Restoration and Management, Madison, Wisconsin.

Riparian revegetation on a levee system in an urban environment is analyzed, including design features, construction issues, and establishment. Negative and positive results are discussed, including the need for community support to reduce vandalism, the major source of problems with this project. Contractor selection procedures may insure a more reliable planting effort. As many projects occur in urban settings, the experiences discussed can help eliminate problems and project constraints.

Goldner, B.H. 1984. Riparian restoration efforts associated with structurally modified flood control channels, p. 445-451. In R.E. Warner, and K.M. Hendrix (Eds.), California Riparian Systems: Ecology, Conservation and Productive Management. University of California Press, Berkeley.

Describes the history of Santa Clara Valley Water District's program for revegetation along flood control channels in Santa Clara County, California. Discusses plant selection, design concepts, irrigation systems and establishment period maintenance for four "landscape projects" installed in 1976. Evaluates plant survival, growth rates, and community acceptance of two revegetation projects with buried drip irrigation installed in 1979. Describes plant selection, design and layout, site preparation, irrigation system and maintenance for a revegetation project installed along a gabion-lined excavated earth channel in 1981. Evaluates plant survival and vigor at the end of the first three months.

Granholm, S.L., W.P. Henry, W.D. Kanemoto, and R.E. Palmer. 1988. Designing riparian plantings to mimic native forests within four hydrologic zones along the Sacramento River, p. 198-212. In J.P. Rieger and B.K. Williams (Eds.), Proceedings of the Second Native Plant Revegetation Symposium. San Diego, California. Society for Ecological Restoration and Management, Madison, Wisconsin.

A detailed approach to designing a riparian system within the constraints of a major river system levee facility on the Sacramento River from Chico to Collinsville. Discusses rationale for spacing, pattern of spacing, and species selection in relation to the seasonal river elevations. Incorporates historic habitats present along the river as a model against which designs can be established. Distinct species compositions occur in the four identified hydrologic zones. These include, from lowest elevation, Willow Scrub, Cottonwood Riparian Forest, Mixed Riparian Forest, and Valley Oak Riparian Forest. Lists of species and appropriate zones for planting along with graphics illustrating the elevations and pattern of spacing complete this chapter. The design approach of this chapter should be helpful in designing riparian habitat in areas where severe fluctuations and/or topography exist on the restoration site.

Gray, D.H. and A.T. Leiser. 1982. Biotechnical Slope Protection and Erosion Control. Van Nostrand Sinhold Company, Inc., New York.

A handbook for professionals involved in the design of measures to stabilize slopes and prevent soil loss. Explains how vegetation and structures can be used together in attractive, environmentally compatible, and cost-effective ways for slope protection and bank stabilization. Describes the design and installation of a wide variety of biotechnical slope protection systems. Provides installation diagrams illustrating the feasibility and techniques for incorporating live vegetation into structuralmechanical measures to stabilize streambanks. Discusses site preparation and installation procedures for quasi-vegetative methods (e.g., contour wattling, brush layering, live staking, brush matting) involving the use of live and/or dead plant material to stabilize slopes and provide a favorable environment for the establishment of permanent vegetative cover. Gives numerous examples involving the use of riparian plant species in bank stabilization and gully control measures.

Hall, R.S. and A.R. Bammann. 1988. Riparian restoration techniques on Arizona's public lands, p. 178-184. In J.P. Rieger and B.K. Williams (Eds.), Proceedings of the Second Native Plant Revegetation Symposium. San Diego, California. Society for Ecological Restoration and Management, Madison, Wisconsin.

This paper documents briefly the BLM's efforts in riparian management in Arizona. Several techniques and approaches in the southwest desert are discussed, incorporating constraints such as grazing pressure, flooding, limited size of project, and availability of materials. A general background of riparian habitat occurring in Arizona is followed by the philosophical approach BLM has taken beginning in the 1970's. Current techniques and specific projects illustrate the program conducted by the BLM. Specific programs are highlighted for Yuma, Safford, the Arizona Strip, and Phoenix. BLM biologists consider livestock grazing as the most significant influence in riparian habitats.

Henry, W.P., N.L. Sodman, A.R. Black, R. Clark, B. Holton, S.L. Granholm, W.D. Kanemoto, and R.E. Palmer. 1986. Riparian Planting Design Manual for the Sacramento River, Chico Landing to Collinsville. U.S. Army Corps of Engineers, Sacramento District, Sacramento, Calif.

Provides guidelines for the development of plans and specifications for the revegetation of riparian corridors along the Sacramento River. Describes natural vegetation within the project area and identifies specific goals of the riparian planting program. Recommends appropriate riparian trees, shrubs and vines to be used in the planting of each of four hydrological zones (terraces) at different heights above the river. Outlines procedure for the determination of the hydrological zone(s) at each planting site based on the relationship of land elevation with flood levels and duration. Recommends appropriate planting densities and spacing patterns for each plant species. Gives specific information on the ecological characteristics, plant characteristics, planting and propagation techniques for each of the 26 woody species (12 trees, 11 shrubs, 3 vines) recommended for riparian plantings at U.S. Army Corps of Engineers' project sites along the Sacramento River. Presents guidelines for the preparation of revegetation plans and contract specifications.

Lines, I.L., Jr., J.R. Carlson, and R.A. Corthell. 1978. Repairing flood-damaged streams in the Pacific Northwest. In Strategies for Protection and Management of Floodplain Wetlands and Other Riparian Ecosystems. U.S. Department of Agriculture, Forest Service, Calloway Gardens, Georgia.

An overview of vegetative streambank stabilization treatments used by the Soil Conservation Service in Oregon and Washington. Describes emergency watershed protection work performed in 5 counties in Oregon and 13 counties in Washington to treat damage to streambanks in 1975 and 1977. Discusses SCS policy and philosophy for revising specifications for streambank protection with an emphasis on reducing structural work and featuring vegetative measures which also result in improved fish and wildlife habitat. Outlines guidelines used for planning 216 bank stabilization projects in Oregon and Washington. Evaluates success and limitations of the use of woody revegetation for streambank stabilization. Also describes combined structural-vegetative measures. Describes current research evaluating strains of native plant species to find those with superior characteristics for streambank stabilization.

Patterson, D.W., C.U. Finch, and G.I. Wilcox. 1984.
Streambank stabilization techniques used by the Soil Conservation Service in California, p. 452-458.
In R.E. Warner, and K.M. Hendrix (Eds.), California Riparian Systems: Ecology, Conservation and Productive Management. University of California Press, Berkeley.

Provides an overview of combined structural and vegetative measures used for streambank protection by the U.S. Department of Agriculture, Soil Conservation Service in California. Discusses design and planning considerations and the cooperative role of SCS engineers, private landowners, SCS biologists, the California Department of Fish and Game, and the U.S. Fish and Wildlife Service. Identifies opportunities for the incorporation of vegetation into predominantly physical protection techniques (grade stabilization structures, rock riprap, post and wire revetment, rail and cable revetment, rock and wire revetment, gabion baskets). Provides guidelines on the use of vegetative protection techniques including procedures for the taking and planting of woody cuttings and rooted woody plants. Gives costs per foot for various types of revetments and cost per acre for vegetative measures.

Platts, W.S., C. Maour, G.D. Booth, M. Bryant, J.L. Bufford, P. Cupin, S. Jensen, G.W. Lienkaemper, and G.W. Minshall, S.B. Monsen, R.L. Nelson, J.R. Sedell, and J. Tuhy. 1987. Methods for Evaluating Riparian Habitats with Applications to Management. U.S. Dept. Agric., Forest Service. Intermountain Research Station. General Technical Report INT-221.

A comprehensive explanation and evaluation of

state-of-the-art riparian area evaluation methods available for use by resource specialists in managing, evaluating, and monitoring riparian conditions adjacent to streams, lake, ponds and reservoirs. Includes 16 page section (p. 109-124) entitled "Planting of Riparian Sites" in which the authors discuss factors influencing revegetation, restoration by natural means, site preparation and alterations, seeding riparian communities, plant selection and uses, and the planting of woody species. Contains tables evaluating appropriate plant zones, suitable habitats, establishment traits, methods of culture, tolerance to soil salinity and flooding, plantability and spreadability for 27 species of sedges and rushes, 27 grasses, 18 broadleaf herbs, and 49 woody species (including 14 willow species) useful in riparian

Rieger, J.P. 1988. California Department of Transportation riparian restoration projects in San Diego County, p. 213-220. In J.P. Rieger and B.K. Williams (Eds.), Proceedings of the Second Native Plant Revegetation Symposium. San Diego, California. Society for Ecological Restoration and Management, Madison, Wisconsin.

This paper discusses in some detail 3 restoration projects done on the Sweetwater River (1) and San Diego River (2). The sites were selected for their present upland conditions and graded to become part of the existing riverbed system and therefore subject to flooding as well as being closer to the groundwater level. Growth rates for 2 sites indicate a difference of up to one foot per year. No reasons were identified. Contracting problems and the relationship of a restoration project in concert with a construction job are discussed. Delays in planting contributed to mortality as well as improper installation. Several recommendations and experiences are conveyed which should be helpful in anticipating problems with other projects. Specific items discussed include grading, contract plans and specifications, site restrictions, groundcover testing, growth rates, irrigation, exotics, tree transplanting, and habitat structure.

Schiechtl, H. 1980. Bioengineering for Land Reclamation and Conservation. University of Alberta Press. Edmonton, Alberta.

World-wide overview of techniques utilizing plant materials for the stabilization of eroding watershed slopes. Chapter 3 - Waterway (hydro) Bioengineering explains the history and methods of installation for a wide variety of stabilization techniques using live plant material (most often live brush) for bank and shore protection and streambed stabilization. Well illustrated and with numerous photographs. Specifically addresses the appropriate time for installation, effectiveness, advantages and disadvantages, relative cost, application (usefulness) and maintenance requirements of each technique.

Schultze, R.F. and G.I. Wilcox. 1985. Emergency measures for streambank stabilization: an evaluation, p. 59-61. In R.R. Johnson, C.D. Ziebell, D.R. Patton, P.F. Ffolliott, and R.H. Hamre (Eds.), Riparian Ecosystems and Their Management: Reconciling Conflicting Uses. U.S. Dept. Agric., Forest Service, General Technical Report RM-120. Reports on the results of 1983 evaluations made by the U.S. Dept. Agric., 86²¹ Conservation Service of 29 emergency streambank stabilization projects in California's central coast area. The 20 projects which included woody as well as herbaceous vegetation were evaluated to determine if revegetation measures accomplished their purpose and the reasons for success or failure. Based on these observations, recommendations are made regarding the use of woody cuttings in future projects that combine structural and vegetative measures for streambank restoration.

Stanley, J.T. and W.A. Stiles, III. 1983. Revegetation Manual for the Alameda County Flood Control and Water Conservation District. County of Alameda Public Works Agency, Hayward, California.

Provides a list of 97 recommended plants (24 trees, 32 shrubs, 21 groundcovers and vines, 10 herbs and grasses, 10 aquatic and marsh plants) for use in revegetation of flood control project sites within Alameda County. Outlines a step-by-step plant selection process using a series of matrices identifying suitable plant materials for the geographic area in which the project site is located, the type of channel which is to be revegetated, planting locations within the channel cross-section which are to be revegetated and special circumstances. Contains data sheets for each of the ninety-seven (97) recommended plants with specific information on the appearance, growth, ecological relationships, wildlife habitat value, erosion control value, design/landscaping value, adverse characteristics, disease and pest susceptibility, suitable planting locations, plant requirements, maintenance requirements, propagation, planting options, planting procedures, and nursery lead time. Presents guidelines for the preparation of revegetation plans and contract specifications.

Swenson, E.A. and C.L. Mullins. 1985. Revegetating riparian trees in southwestern floodplains, p. 135-138. In R.R. Johnson, C.D. Ziebell, D.R. Patton, P.F. Ffolliott, and R.H. Hamre (Eds.), Riparian Ecosystems and Their Management: Reconciling Conflicting Uses. U.S. Dept. Agric., Forest Service, General Technical Report RM-120.

Reports on the results of experiments studying the feasibility of using native cottonwood and willow pole cuttings to re-establish riparian stands within the historic floodplain of the Rio Grande, south of Albuquerque, New Mexico. Tested the survival of large pole cuttings (13-20 feet long) planted in holes drilled to deep water tables (7-12 feet below ground surface) versus dormant poles placed at shallower depths. Also evaluated the relationships between tree survival and the depth of cutting placement above constant water tables using lysimeters.

York, J.C. 1985. Dormant stub planting techniques, p. 513-514. In R.R. Johnson, C.D. Ziebell, D.R. Patton, P.F. Ffolliott, and R.H. Hamre (Eds.), Riparian Ecosystems and Their Management: Reconciling Conflicting Uses. U.S. Dept. Agric., Forest Service, General Technical Report RM-120.

Reports on the use of dormant log cuttings of willow and cottonwood to establish habitat at the toe of a 2,000 foot long levee near Bylas, Arizona. Provides guidelines for the planting of dormant logs 3-6" in diameter. Explores potential for the use of dormant logs for revegetation in difficult situations.

APPENDIX V: BIBLIOGRAPHY OF LITERATURE DESCRIBING RIPARIAN RESTORATION/REVEGETATION PROJECTS, PROGRAMS, TECHNIQUES AND STANDARDS IN THE WESTERN UNITED STATES WITH EMPHASIS ON CALIFORNIA.

- American Fisheries Society, Western Division. 1982. The Best Management Practices for the Management and Protection of Western Riparian Stream Ecosystems.
- Anderson, B.W. In press. Creating habitat for the Yellow-billed Cuckoo (<u>Cuccyzus americana</u>). In D.
 Abell (Ed.), California Riparian Systems Conference: Protection, Management and Restoration for the 1990's. September 22-24, 1988. U.S. Dept. Agric., Forest Service.
- Anderson, B.W. and R.D. Ohmart. 1985. Riparian revegetation as a mitigating process in stream and river restoration, p. 41-79. In J.A. Gore (Ed.), The Restoration of Rivers and Streams: Theories and Experience. Butterworth Publishers. Boston, Massachusetts.
- Anderson, B.W., W.C. Hunter, and R.D. Ohmart. In press. Changes from 1977 to 1983 in bird species using riparian revegetation sites on the lower Colorado River. In D. Abell (Ed.), California Riparian Systems Conference: Protection, Management and Restoration for the 1990's. September 22-24, 1988. U.S. Dept. Agric., Forest Service.
- Anderson, B.W. In press. Need for experimentation associated with desert riparian revegetation projects. In D. Abell (Ed.), California Riparian Systems Conference: Protection, Management and Restoration for the 1990's. September 22-24, 1988. Davis, California. U.S. Dept. Agric., Forest Service.
- Anderson, B.W., J. Disano, D.L. Brooks, and R.D. Ohmart. 1984. Mortality and growth of cottonwood on dredge spoil, p. 438-444. In R.E. Warner and K.M. Hendrix (Eds.), California Riparian Systems: Ecology, Conservation and Productive Management. University of California Press, Berkeley.
- Anderson, B.W., R.D. Ohmart, and J. Disano. 1978. Revegetating the riparian floodplain for wildlife, p. 318-331. In Strategies for Protection and Management of Floodplain Wetlands and Other Riparian Ecosystems. U.S. Dept. Agric., Forest Service, General Technical Report WO-12.
- Anderson, B.W. and R.D. Ohmart. 1984. Avian Use of Revegetated Riparian Zones, p. 626-631. In R.E. Warner and K.M. Hendrix (Eds.), California Riparian Systems: Ecology, Conservation and Productive Management. University of California Press. Berkeley.
- Anderson, B.W. and R.D. Ohmart. 1982. Revegetation for Wildlife Enhancement Along the Lower Colorado River. U.S. Dept. Interior, Bureau of Reclamation. Boulder City, Nevada.

- Anderson, B.W. and R.D. Ohmart. 1981. Revegetation Efforts Along the Lower Colorado River. Final report to U.S. Dept. Interior, Bureau of Reclamation, Boulder City, Nevada.
- Anderson, B.W. and R.D. Ohmart. 1979. Riparian revegetation: an approach to mitigating for a disappearing habitat in the Southwest, p. 481-487. In The Mitigation Symposium: A National Workshop on Mitigating Losses of Fish and Wildlife Habitats. Fort Collins, Colorado. U.S. Dept. Agric., Forest Service General Technical Report RM-65.
- Apple, L.L. 1985. Riparian habitat restoration and beavers, p. 489-490. In R.R. Johnson, C.D. Ziebell, D.R. Paton, P.F. Ffolliott, and R.H. Hamre (Eds.), Riparian Ecosystems and Their Management: Reconciling Conflicting Uses. U.S. Dept. Agric., Forest Service, General Technical Report RM-120.
- Barry, W.J. 1984. Management and protection of riparian ecosystems in the state park system, p. 758-766. In R.E. Warner, and K.M. Hendrix (Eds.), California Riparian Systems: Ecology, Conservation and Productive Management. University of California Press, Berkeley.
- Barry, W.J. 1988. Some uses of riparian species in the landscape and for revegetation, p. 164-168. In J.P. Rieger and B.K. Williams (Eds.), Proceedings of the Second Native Plant Revegetation Symposium, San Diego, California. Society for Ecological Restoration and Management, Madison, Wisconsin.
- California Department of Water Resources. 1987. Origins and Objectives of the Urban Stream Restoration Program. California Department of Water Resources, Sacramento.
- California Department of Water Resources. 1973. Sacramento River Levee Revegetation Study, Final Report, 1968-1973. District Report, Central District, California Department of Water Resources, Sacramento.
- California Reclamation Board. 1967, revised 1981. Guide for Vegetation on Project Levees.
- California Reclamation Board. 1967, revised 1976. Levee Encroachment, Guide for Vegetation on Project Levees.
- Capelli, M.H. 1984. San Simeon State Beach: riparian restoration program, p. 74-81. In J.P. Riger and B.A. Steele (Eds.), Proceedings of the Native Plant Revegetation Symposium, California Native Plant Society, San Diego, California.
- Carter, L.W. and G.L. Anderson. 1984. Riparian vegetation on flood control project levees: constraints and opportunities, p. 548-550. In R.E.

Ē

Warner and K.M. Hendrix (Eds.), California Riparian Systems: Ecology, Conservation and Productive Management. University of California Press, Berkeley.

- Chaimson, J.F. 1984. Riparian Vegetation Planting for Flood Control, p. 120-123. In R.E. Warner and K.M. Hendrix (Eds.), California Riparian Systems: Ecology, Conservation and Productive Management. University of California Press, Berkeley.
- Chainey, S. and S. Mills. In press. Revegetation of riparian trees and shrubs on alluvial soils along the upper Sacramento River, 1987-88. In D. Abell (Ed.), California Riparian Systems Conference: Protection, Management and Restoration for the 1990's. September 22-24, 1988. Davis, California. U.S. Dept. Agric., Forest Service.
- Chan, F. In press. Reestablishment of native riparian species at a disturbed high elevation site. In D. Abell (Ed.), California Riparian Systems Conference: Protection, Management and Restoration for the 1990's. September 22-24, 1988. Davis, California. U.S. Dept. Agric., Forest Service.
- Chan, F. 1985. Vegetation Establishment (Pacific Gas and Electric, San Francisco). Proc. of International Erosion Control Association Conference XVI, February 21-22, 1985.
- Clay, D.H. 1984. High mountain meadow restoration, p. 477-479. In R.E. Warner and K.M. Hendrix (Eds.), California Riparian Systems: Ecology, Conservation and Productive Management. University of California Press, Berkeley.
- Crumpacker, D.W. 1985. The Boulder Creek Corridor projects: riparian ecosystem management in an urban setting, p. 389-392. In R.R. Johnson, C.D.
 Ziebell, D.R. Patton, P.F. Ffolliott, and R.H. Hamre (Eds.), Riparian Ecosystems and Their Management: Reconciling Conflicting Uses. U.S.
 Dept. Agric., Forest Service, General Technical Report RM-120.
- Daar, S., W. Klitz, and W. Olkowski. 1984. The role of vegetation in an integrated pest management approach to levee management, p. 551-557. In R.E.
 Warner and K.M. Hendrix (Eds.), California Riparian Systems: Ecology, Conservation, and Productive Management. University of California Press, Berkeley.
- Dawson, K.J. 1984. Planting design inventory techniques for modeling the restoration of native riparian landscapes, p. 465-470. In R.E. Warner and K.M. Hendrix (Eds.), California Riparian Systems: Ecology, Conservation and Productive Management. University of California Press, Berkeley.
- Dawson, K.J. and G.E. Sutter. 1985. Research issues in riparian landscape planning, p. 408-412. In R.R. Johnson, C.D. Ziebell, D.R. Patton, P.F. Ffolliott, and R.H. Hamre (Eds.), Riparian Ecosystems and Their Management: Reconciling Conflicting Uses. U.S. Dept. Agric., Forest Service, General Technical Report RM-120.
- Department of the Army, Office of the Chief of Engineers. 1984. Fish and Wildlife Program for

the Sacramento River Bank Project, California, First Phase. House Document 98-264.

- Department of Water Resources. 1973. Sacramento River Levee Revegetation Study. Department of Water Resources Central District, State of California.
- Disano, J., B.W. Anderson, and R.D. Ohmart. 1984. Irrigation systems for riparian zone revegetation, p. 471-476. In R.E. Warner and K.M. Hendrix (Eds.), California Riparian Systems: Ecology, Conservation and Productive Management. University of California Press, Berkeley.
- Elmore, Wayne. In press. Riparian management: ten streams in ten years. In D. Abell (Ed.), California Riparian Systems Conference: Protection, Management and Restoration for the 1990's. September 22-24, 1988. U.S. Dept. Agric., Forest Service.
- Elmore, W. In press. The fallacy of structures and the fortitude of vegetation. In D. Abell (Ed.), California Riparian Systems Conference: Protection, Management and Restoration for the 1990's. September 22-24, 1988. U.S. Dept. Agric., Forest Service.
- Frazier, J.W., T.W. Beck and S.R. Robertson. In press. Ground zero: An approach to recreating forested riparian areas--the aftermath of the Stanislaus Complex Fire of 1987. In D. Abell (Ed.), California Riparian Systems Conference: Protection, Management and Restoration for the 1990's. September 22-24, 1988. U.S. Dept. Agric., Forest Service.
- Fulton, R. 1988. Los Coches mitigation area--a case study in native plant revegetation, U.S. Army Corps of Engineers, Los Angeles District, p. 169-177. In J.P. Reiger and B.K. Williams (Eds.), Proceedings of the Second Native Plant Revegetation Symposium. San Diego, California. Society for Ecology Restoration and Management, Madison, Wisconsin.
- Goldner, B.H. 1984. Riparian restoration efforts associated with structurally modified flood control channels, p. 445-451. In R.E. Warner and K.M. Hendrix (Eds.), California Riparian Systems: Ecology, Conservation and Productive Management. University of California Press, Berkeley.
- Goldner, B.H. 1988. The Alamitos Creek revegetation project--the lessons learned, p. 185-192. In J.P. Rieger and B.K. Williams (Eds.), Proceedings of the Second Native Plant Revegetation Symposium, San Diego, California. Society for Ecological Restoration and Management, Madison, Wisconsin.
- Granholm, S.L., W.P. Henry, W.K. Kanemoto, and R.E. Palmer. 1984. Designing riparian plantings to mimic native forests within four hydrologic zones along the Sacramento River, p. 198-212. In J.P. Rieger and B.K. Williams (Eds.), Proceedings of the Second Native Plant Revegetation Symposium, San Diego, California. Society for Ecological Restoration and Management, Madison, Wisconsin.

- Gray, D.H. and A.T. Leiser. 1982. Biotechnical Slope Protection and Erosion Control. Van Nostrand Reinhold Company, New York.
- Griggs, F.T. and R.B. Hansen. In press. Recovery of riparian vegetation following the removal of livestock on three sites in the San Joaquin Valley. In D. Abell (Ed.), California Riparian Systems Conference: Protection, Management and Restoration for the 1990's. September 22-24, 1988. U.S. Dept. Agric., Forest Service.
- Hall, R.S. and A.R. Bammann. 1988. Riparian restoration techniques on Arizona's public lands, p. .178-184. In J.P. Rieger and B.K. Williams (Eds.), Proceedings of the Second Native Plant Revegetation Symposium, San Diego, California. Society for Ecological Restoration and Management, Madison, Wisconsin.
- Harlacher, R.A. 1988. Determination of planting densities for revegetation projects, p. 22-27. In J.P. Rieger and B.K. Williams (Eds.), Proceedings of the Second Native Plant Revegetation Symposium, San Diego, California. Society for Ecological Restoration and Management, Madison, Wisconsin.
- Henry, W.P., N.L. Sodman, A.R. Black, R. Clark, B. Holton, S.L. Granholm, W.D. Kanemoto, and R.E. Palmer. 1986. Riparian Planting Design Manual for the Sacramento River, Chico Landing to Collinsville. U.S. Army Corps of Engineers, Sacramento District, Sacramento, California.
- Hunter, W.C., B.W. Anderson, and R.E. Tollefson. In press. Bird use of natural and recently revegetated cottonwood-willow habitats on the Kern River. In D. Abell (Ed.), California Riparian Systems Conference: Protection, Management and Restoration for the 1990's. September 22-24, 1988. U.S. Dept. Agric., Forest Service.
- Key, J.W. 1987. Small instream structure construction for meadow restoration in Clark Canyon, California. In Proceedings of the California Watershed Management Conference. November 18-28, 1986. West Sacramento, California. University of California Wildlands Resource Center Report No. 11:161.
- Key, J.W. and M.A. Gish. In press. The Clark Canyon Demonstration Area, Mono County, California. In D. Abell (Ed.). California Riparian Systems Conference: Protection, Management and Restoration for the 1990's. September 22-24, 1988. U.S. Dept. Agric., Forest Service.
- Kindel, F. 1977. Environmental applications in Corps of Engineers work with reference to riparian vegetation management, p. 99-100. In A. Sands (Ed.), Riparian Forests in California: their ecology and conservation. Institute of Ecology Publication No. 15, University of California, Davis.
- King, J.R. 1984. Revegetation banks and levees of the Sacramento River System, p. 70-73. In J.P. Rieger and B.A. Steele (Eds.), Proceedings of the Native Plant Revegetation Symposium, California Native Plant Society, San Diego, California.
- Klingeman, P.C. and J.B. Bradley. 1976. Willamette Oldham, J.A. and B.E. Valentine. In press. The Crescent

River Basin streambank stabilization by natural means. U.S. Army Corps of Engineers, Portland District.

- LaRosa, R. 1984. Environmental resource conservation: riparian system enhancement through water reclamation, p. 459-464. In R.E. Warner and K.M. Hendrix (Eds.), California Riparian Systems: Ecology, Conservation and Productive Management. University of California Press, Berkeley.
- Lindquist, D.S. and L.Y. Bowie. In press. Riparian restoration in the northern Sierra Nevada: A biotechnical approach. In D. Abell (Ed.), California Riparian Systems Conference: Protection, Management and Restoration for the 1990's. September 22-24, 1988. Davis, California. U.S. Dept. Agric., Forest Service.
- Lines, I.L. Jr., J.R. Carlson, and R.A. Corthell. 1978. Repairing flood damaged streams in the Pacific Northwest. In Strategies for Protection and Management of Floodplain Wetlands and Other Riparian Ecosystems. U.S. Dept. Agric., Forest Service, General Technical Report WO-12.
- Marcus, L. In press. Riparian restoration and watershed management: some examples from the California coast. In D. Abell (Ed.), California Riparian Systems Conference: Protection, Management and Restoration for the 1990's. September 22-24, 1988. U.S. Dept. Agric., Forest Service.
- McCall, J.D. and R.F. Knox. 1978. Riparian habitat in channelization projects. In Strategies for Protection and Management of Floodplain Wetlands and Other Riparian Ecosystems. U.S. Dept. Agric., Forest Service, General Technical Report WO-12.
- McCluskey, C.D., J. Brown, D. Bornholdt, D.A. Duff, and A.H. Winward. 1983. Willow Planting for Riparian Habitat Improvement. Technical Note 363. U.S. Department of the Interior, Bureau of Land Management, Denver, Colorado.
- Miller, C.R. and W.M. Borland. 1963. Stabilization of Five-Mile and Muddy Creeks. Amer. Soc. of Civil Engineers, Proc. ASCE, J. Hydrolics Div., paper 3392, 89 (HYI), p. 69-98.
- Morris, R. 1976. Monument Bend plantings review. Internal document, U.S. Army Corps of Engineers, Sacramento District, Sacramento, California.
- Morris, R.H. 1984. Planning recreation development and wildlife enhancement in a riparian environment at Orestimba Creek, p. 767-772. În R.E. Warner and K.M. Hendrix (Eds.), California Riparian Systems: Ecology, Conservation and Productive Management. University of California Press, Berkeley.
- Nolan, M.F. 1984. Vegetation on U.S. Army Corps of Engineers project levees in the Sacramento/San Joaquin Valley, California, p. 738-747. In R.E. Warner and K.M. Hendrix (Eds.), California Riparian Systems: Ecology, Conservation and Productive Management. University of California Press, Berkeley.

Bypass: A riparian restoration project on the Kings River, Fresno County. In D. Abell (Ed.), California Riparian Systems Conference: Protection, Management and Restoration for the 1990's. September 22-24, 1988. Davis, California. U.S. Dept. Agric., Forest Service.

- Parsons, D.A. 1963. Vegetative control of streambank erosion, p. 130-136. In Proc. of the Federal Interagency Sedimentation Conference. U.S. Dept. Agric.-Agric. Research Serv. (SEA) Misc. Publ. 970.
- Patterson, D.W., C.U. Finch, and G.I. Wilcox. 1984.
 Streambank stabilization techniques used by the Soil Conservation Service in California, p. 452-458.
 In R.E. Warner and K.M. Hendrix (Eds.), California Riparian Systems: Ecology, Conservation and Productive Management. University of California Press, Berkeley.
- Platts, W.S., C. Maour, G.D. Booth, M. Bryant, J.L.Bufford, P. Cupin, S. Jensen, G.W. Lienkaemper, G.W. Minshall, S.B. Monsen, R.L. Nelson, J.R. Sedell, and J. Tuhy. 1987. Methods for Evaluating Riparian Habitats with Applications to Management. U.S. Dept. Agric., Forest Service General Technical Report INT-221.
- Reichard, N. In press. Restoring and maintaining riparian habitat on private pastureland along North Coast streams. In D. Abell (Ed.), California Riparian Systems Conference: Protection, Management and Restoration for the 1990's. September 22-24, 1988. U.S. Dept. Agric., Forest Service.
- Rieger, J.P. 1988. California Department of Transportation riparian restoration projects in San Diego County, p. 213-220. In J.P. Rieger and B.K.
 Williams (Eds.), Proceedings of the Second Native Plant Revegetation Symposium, San Diego, California. Society for Ecological Restoration and Management, Madison, Wisconsin.
- Rieger, J.P. and K. Baird. In press. A restoration design for least Bell's vireo habitat in San Diego County, California. In D. Abell (Ed.), California Riparian System Conference: Protection, Management and Restoration for the 1990's. September 22-24, 1988. Davis, California. U.S. Dept. Agric., Forest Service.
- Rigney, M., L.R. Mewaldt, B.O. Wolf and R.R. Duke. In press. Wildlife monitoring of a riparian mitigation site. In D. Abell (Ed.), California Riparian Systems Conference: Protection, Management and Restoration for the 1990's. September 22-24, 1988. U.S. Dept. Agric., Forest Service.
- Riley, A. and A. Sands. 1984. The design and planning approach to flood damage reduction--a way to restore the riparian environment, p. 82-86. In J.P. Rieger and B.A. Steele (Eds.), Proceedings of the Native Plant Revegetation Symposium. California Native Plant Society, San Diego, California.
- Rosgen, D.L. In press. Conversion of a braided river pattern to meandering--a landmark restoration project. In D. Abell (Ed.), California Riparian Systems Conference: Protection, Management and Restoration for the 1990's. September 22-24, 1988.

U.S. Dept. Agric., Forest Service.

- Schiechtl, H. 1980. Bioengineering for Land Reclamation and Conservation. University of Alberta Press. Edmonton, Alberta, Canada.
- Schultze, R.F. and G.I. Wilcox. 1985. Emergency measures for streambank stabilization: an evaluation, p. 59-61. In R.R. Johnson, C.D. Ziebell, D.R. Patton, P.F. Ffolliott, and R.H. Hamre (Eds.), Riparian Ecosystems and Their Management: Reconciling Conflicting Uses. U.S. Dept. Agric., Forest Service, General Technical Report RM-120.
- Schultze, R.F. 1984. Riparian system restoration by private landowners: an example of coordinated interagency assistance, p. 965-967. In R.E. Warner and K.M. Hendrix (Eds.), California Riparian Systems: Ecology, Conservation and Productive Management. University of California Press, Berkeley.
- Sheeter, G.R. and E.W. Claire. In press. Juniper for streambank stabilization in Eastern Oregon. In D. Abell (Ed.), California Riparian Systems Conference: Protection, Management and Restoration for the 1990's. September 22-24, 1988. Davis, California. U.S. Dept. Agric., Forest Service.
- Smith, J.J. In press. Recovery of riparian vegetation on an intermittent stream following removal of cattle. In D. Abell (Ed.), California Riparian Systems Conference: Protection, Management and Restoration for the 1990's. September 22-24, 1988. U.S. Dept. Agric., Forest Service.
- Stanley, J.T., J. Rieger and A. Sands. In press. A survey of riparian restoration projects in California. In D. Abell (Ed.), California Riparian Systems Conference: Protection, Management and Restoration for the 1990's. September 22-24, 1988. U.S. Dept. Agric., Forest Service.
- Stanley, J.T., L.R. Silva, H.C. Appleton, M.S. Marangio, and B. Goldner. In press. Lower Coyote Creek (Santa Clara County) pilot revegetation project. In D. Abell (Ed.), California Riparian Systems Conference: Protection, Management and Restoration for the 1990's. September 22-24, 1988. Davis, California. U.S. Dept. Agric., Forest Service.
- Stanley, J.T. and W.A. Stiles, III. 1983. Revegetation Manual for the Alameda County Flood Control and Water Conservation District. County of Alameda Public Works Agency, Hayward, California.
- Stiles, W.A. III. 1975. A Landscaping Guide to Native and Naturalized Plants for Santa Clara County. Santa Clara Valley Water District, San Jose, California.
- Swenson, E.A. and C.L. Mullins. 1985. Revegetating riparian trees in southwestern floodplains, p. 135-138. In R.R. Johnson, C.D. Ziebell, D.R. Patton, P.F. Ffolliott, and R.H. Hamre (Eds.), Riparian Ecosystems and Their Management: Reconciling Conflicting Uses. U.S. Dept. Agric., Forest Service, General Technical Report RM-120.
- U.S. Army Corps of Engineers. 1972 (rev. 1975). Landscape Planting at Floodwalls, Levees and

Embankment Dams. Engineering Manual 1110-2-301. Department of the Army, Office of the Chief Engineer, Publications Depot, Alexandria, Virginia.

- U.S. Army Waterways Experiment Station. 1986. Review of "Riparian Planting Design Manual for the Sacramento River, Chico Landing to Collinsville". Memorandum for Record, March 13, 1986.
- U.S. Department of Agriculture, Soil Conservation Service. 1985. Llagas Creek Watershed, Riparian Restoration Project, Santa Clara County, California.
- U.S. Department of Agriculture, Soil Conservation Service. 1983. Dormant Stock Planting for Channel Stabilization. Biology Note No. 22 - Arizona. June, 1983.
- Van Cleve, D.H., H.A. Wier, and L.A. Comrack. In press. Coyote Creek management and restoration project, Anza Borrego Desert State Park, California. In D. Abell (Ed.), California Riparian Systems Conference: Protection, Management and Restoration for the 1990's. September 22-24, 1988. U.S. Dept. Agric., Forest Service.
- Vorster, P. and G.M. Kondolf. In press. Restoration of riparian and aquatic habitats in the Mono Lake Watershed. In D. Abell (Ed.), California Riparian Systems Conference: Protection, Management and Restoration for the 1990's. September 22-24, 1988. U.S. Dept. Agric., Forest Service.
- Wheeler, G.P. and J.M Fancher. 1984. San Diego County riparian systems: current threats and statutory protection efforts, p. 838-843. In R.E. Warner and K.M. Hendrix (Eds.), California Riparian Systems: Ecology, Conservation and Productive Management. University of California Press, Berkeley.

- Whitlow, T.H., R.W. Harris, and A.T. Leiser. 1984. Experimenting with levee vegetation: some unexpected findings, p. 558-565. In R.E. Warner and K.M. Hendrix (Eds.), California Riparian Systems: Ecology, Conservation and Productive Management. University of California Press, Berkeley.
- Whitlow, T.H., R.W. Harris, and A.T. Leiser. 1979. Use of Vegetation to Reduce Levee Erosion in the Sacramento/San Joaquin Delta. Annual progress report. California Department of Water Resources, Sacramento.
- Whitlow, T.H., R.W. Harris and A.T. Leiser. 1980. Use of Vegetation to Reduce Levee Erosion in the Sacramento-San Joaquin Delta. Annual progress report. California Department of Water Resources, Sacramento.
- Wolfe, D. 1988. Recreating a "natural" riparian environment, or getting the creek out of the culvert, p. 193-197. In J.P. Rieger and B.K. Williams (Eds.), Proceedings of the Second Native Plant Revegetation Symposium, San Diego, California. Society for Ecological Restoration and Management, Madison, Wisconsin.
- York, J.C. 1985. Dormant stub planting techniques, p. 513-514. In R.R. Johnson, C.D. Ziebell, D.R. Patton, P.F. Ffolliott, and R.H. Hamre (Eds.), Riparian Ecosystems and Their Management: Reconciling Conflicting Uses. U.S. Dept. Agric., Forest Service, General Technical Report RM-120.

APPENDIX VI: PROJECT PROFILES

GLEN ECHO CREEK, ALAMEDA COUNTY, CALIFORNIA

Wetland Type: Urban riparian. Dominant tree species used in revegetation: White Alder, Redwood, Bay. Native shrubs <u>Ribes viburnifolium</u>, <u>Ribes</u> <u>sangiuneum</u>, <u>Prunus ilicifolia</u>, <u>Arctostaphylos</u> <u>densiflora</u>, ferns (Sword fern), and hydroseed mix (Clyde Robbins "Oakland Creek Mix" - a mix of grasses and annual wildflowers).

Date Planted and Type of Propagule: Project implemented in 1986. Planted with container stock. On-going monitoring in progress. Bubbler irrigation system.

Location: On Glen Echo Creek between Glen Ave. and Monte Vista in Oakland, Alameda County, California.

Size: Approximately 300 linear feet, both banks. Approximately 187 plants.

Lead Agency or Organization:

Alameda County Flood Control & Water Conservation District 399 Elmhurst Street Hayward, CA 94544

Goals of Project:

Mitigation for habitat loss (i.e., riparian and ornamental trees lost due to construction).

Associated Structural Improvements:

Soil layer atop gabion walls planted with shrubs

and vines, trees planted on top of banks, other trees on banks where no gabions were used.

Judgement of Success:

Banks and channel stabilized. Plantings growing well. Irrigation system with bubbler at each plant. Larger sized trees (15 gallon) were used because they are more vandal resistant and less prone to vandalism.

Significance:

The Urban Creeks Council and a neighborhood group proposed the use of gabions and native plants as an alternative to the proposed plan of vertical concrete walls. The District, in conjunction with the neighborhood group, developed a compromise alternative and implemented a project acceptable to the neighborhood and satisfactory for flood control purposes.

Contacts

Rick Baker Alameda County Flood Control & Water Conservation District (415) 670-5545

F.M. Wolin Alameda County Flood Control & Water Conservation District (415) 670-5510

STRAWBERRY CREEK PARK, ALAMEDA COUNTY, CALIFORNIA

Wetland Type:

Urban creek restoration, coastal riparian. Red and arroyo willows, coast redwood, coast live oak, Fremont cottonwood, white alder, California buckeye, California bay laurel, western sycamore, plus 19 species of shrubs and 10 groundcovers.

Date Planted and Type of Propagule: Planted in 1983. Container stock.

Location: City of Berkeley, Alameda County, California.

Size: 4 acre site (1,200' long reach). 130 trees, 173 shrubs, 791 ground cover.

Lead Agency or Organization:

City of Berkeley Department of Public Works Parks/Marina Division 201 University Ave. Berkeley, CA 94710 (415) 644-6371

Goals of Project:

To transform abandoned California Santa Fe Railroad Freight yard into a city park with extensive riparian habitat.

Associated Structural Improvements:

Used chunks of concrete recycled from removal of cross- street to stabilize streambanks.

Judgement of Success:

Tremendous community support for restoration project. Overall survival rate for all trees taken together 86% (as of 1987). Plant growth is transforming the formerly barren site into a riparian oasis.

Significance:

A highly successful urban creek restoration project. Involved taking a section of Strawberry Creek out of 200 foot long underground (20 feet down) concrete culvert where it had been since 1904. A prototype for future schaiming of urban creeks. Learned a number of techniques to minimize vandalism in urban area. Irrigated planting beds for first dry season only.

Reports

City of Berkeley Parks and Recreation Department. 1983. Final Design Plan: Strawberry Creek Park.

Wolfe, D. 1988. Recreating a "natural" riparian environment, or getting the creek out of the culvert. In J.P. Rieger and B.K. Williams (Eds.), Proceedings of the Second Native Plant Revegetation Symposium. San Diego, California. Society for Ecological Restoration and Madison, Wisconsin.

Contacts

Douglas Wolfe Wolfe Mason Associates 2119 West Street Berkeley, CA 94702 (415) 841-8455

Bill Montgomery City of Berkeley Department of Public Works Parks/Marina Division

M&T RANCH ELDERBERRY MITIGATION, BUTTE COUNTY, CALIFORNIA

Wetland Type: Upland Elderberry Savannah.

Date Planted and Type of Propagule: Project implemented in November 1987. Planted rooted cuttings (1 year old in 1 galloncontainers). Blue Elderberry (<u>Sambucus caerulea</u>).

Location: Sacramento River (east bank), River Mile 190, 5 miles north of Ord Ferry Bridge, Butte County, California.

Size: Scattered plantings in a 167 acre parcel. 400 elderberries.

Lead Agency or Organization:

California Department of Water Resources Northern District P.O. Box 607 Red Bluff, CA 96080

Goals of Project:

Mitigation for endangered species habitat loss, Valley Elderberry Longhorn Beetle (VELB), associated with Sacramento River Bank Protection Project.

Associated Structural Improvements: None.

Judgement of Success:

Too early to judge, but the project is looking favorable. Monitoring in progress.

Significance:

Monitoring program includes a broader 10 year study on 167 acre upland fallow field to determine the rate of natural regeneration of riparian vegetation. Adjacent parcels contain some of the finest riparian oak woodland in California.

Contacts

Stacey Capello California Department of Water Resources Northern District (916) 527-2352

Joyce Lacey California Department of Water Resources Northern District (916) 527-2233

Jim King (formerly with Dept. of Water Resources) California State Coastal Conservancy 1330 Broadway, Suite 1100 Oakland, CA 94612 (415) 464 4167

SACRAMENTO RIVER MILE 154.6 RIGHT, COLUSA COUNTY, CALIFORNIA

Wetland Type: High terrace riparian. Key species: Blue Elderberry, Cottonwood, Sycamore, and Valley Oak.

Date Planted and Type of Propagule: Project implemented in January 1988. On-going monitoring in progress. Elderberry grown in state CCC nursery from cuttings. Tublings and acorns purchased from nurseries. Also outplanted material from containers (1 and 5 gallon), leach tubes, tree bands, styrofoam caps, half-gallon cartons, and bare root cuttings, and used some live cuttings. Location: City of Princeton (5 miles north of Colusa), Colusa County, California.

Size: 2 acres.

Lead Agoncy or Organization:

Army Corps of Engineers Sacramento District 650 Capital Mall, Room 5000 Sacramento, CA 95814-4794

Goals of Project:

Mitigation for loss of Valley Elderberry Longhorn Beetle (VELB) habitat due to installation of rock slope protection. Demonstration of Sacramento River high terrace revegetation techniques.

Associated Structural Improvements: None.

Judgement of Success:

Excellent survival to date. Monitoring experimental treatments (container type, preplanting hole depth, soil amendment/soil texture, depth to seasonal water table) for analysis with respect to plant species survival, growth rate and vigor.

Significance:

In addition to satisfying mitigation requirement, the project is serving as a test of COE Riparian Planting Design Manual for the Sacramento River. Design Manual may be modified based upon results of trial plantings.

Reports:

- Chainey, S. and S. Mills. In press. Revegetation of riparian trees and shrubs on alluvial terrace soils along the Upper Sacramento River. In D. Abell. 1988. California Riparian Systems Conference: Protection, Management and Restoration for the 1990's. September 22-24, 1988. U.S. Dept. Agric., Forest Service.
- Sutter, G.E., Dr. J. Singleton, J. King and A. Fisher. In press. Practical techniques for Valley Elderberry Longhorn Beetle mitigation. In D. Abell. 1988. California Riparian Systems Conference: Protection, Management and Restoration for the 1990's. September 22-24, 1988. U.S. Dept. Agric., Forest Service.

Contacts

Skip Mills Army Corps of Engineers (916) 551-2069

Steve Chainey Greg Sutter Jones & Stokes Associates 1725 - 23rd Street Sacramento, CA 95816 (916) 444-5638

TRYON CREEK RESTORATION PROJECT, DEL NORTE COUNTY, CALIFORNIA

Wetland Type: Dominant trees: Willow, Alder, other deciduous trees including Maple and Ash. Also conifers - Sitka Spruce, Bishop Pine, Douglas Fir, Grand Fir.

Date Planted and Type of Propagule: Project implemented 1984-1987 (mostly completed in 1987). On-going monitoring and maintenance in progress by landowner. Willow cuttings, Alder transplants, Conifer bareroot.

Location: Tryon Creek (tributary to the Smith River), 10 miles north of Crescent City, Del Norte County, California.

Size: 15 acres (along approximately 1 mile reach).

Lead Agency or Organization:

Redwood Community Action Agency 904 "G" Street Eureka, CA 95501

Goals of Project:

Riparian restoration. Also open water habitat enhancement for waterfowl, cutthroat trout, and steelhead.

Associated Structural Improvements: Fencing to exclude livestock.

Judgement of Success:

Planting 50% successful due to livestock and beaver damage. Overall project excellent; fencing and dredging and landowner commitment.

Significance:

Diverse trees were installed, some non-native as landowner wanted increased use by birds. Native species are established more easily. This is a landowner conceived project. Long term success and quality is enhanced by cooperative and energetic landowner.

Reports

- Madrone, S.S. 1988. Final report for Tryon Creek project. Redwood Community Action Agency.
- Reichard, N. In prep. North coast riparian habitat restoration via livestock exclusion fencing on private land. In D. Abell (Ed.). California Riparian Systems Conference: Protection, Management and Restoration for the 1990's. September 22-24, 1988. U.S. Dept. Agric., Forest Service.

Contacts

Sungnome Madrone Redwood Community Action Agency (707) 445-0881 Wetland Type: Montane riparian; Quaking Aspen, Willow, White Alder, Sambucus, Black Cottonwood, etc. Also adjacent Montane forest; Jeffrey and Lodgepole Pine, Red and White Fir, etc.

Date Planted and Type of Propagule: Project implemented 1983-1985 (aerial seeding 1982; test planting 1983; operational plantings 1984 & 1985). On-going monitoring in progress. Willow cuttings and others--liners.

Location: Helms Pumped Storage Project, Wishon Reservoir (east of Fresno), Fresno County, California. Planting occurred in Lost Canyon between Courtright Reservoir and Wishon Reservoir. Elevation in this portion of the Central Sierra Nevada ranges between 6,300 and 7,700 feet.

Size: 90 acres. 3 miles of streamside (100+ feet each side of stream). 46,000-48,000 plants estimated living as of 7/87.

Lead Agency or Organization:

Pacific Gas & Electric Company 77 Beale Street San Francisco, CA 94106

Goals of Project:

Rehabilitation of erosion and habitat loss caused by pipeline rupture. Key objectives: 1) reestablishment of native vegetation, with regard to species diversification; 2) establishment of herbaceous vegetation where feasible to control sedimentation; 3) development of wildlife and fish habitat, including food and cover; and 4) reforestation of selected areas.

Associated Structural Improvements: None.

Judgement of Success:

To date, survival of plantings is above the required level and growth in general is normal throughout the area. In favorable sites growth is outstanding. Diversity is good. Biomass is developing. And plantings are being weaned to perpetuate themselves without further maintenance.

Significance:

Recovery by planting was extremely enhanced after this catastrophic event. Large numbers of plants and good diversity of species were installed. Soil at time of planting was sterile and consisted of granite sand in most places. Supplemental watering was done, as needed. Aerial seeding of grasses and Lodgepole Pine were only successful where pines were present in the soil.

Reports

Chan, F.J. In press. Re-establishment of native riparian species at a disturbed high elevation site. In D. Abell (Ed.). California Riparian Systems Conference: Protection, Management and Restoration for the 1990's. September 22-24, 1988. U.S. Forest Service.

Contacts:

Frank Chan Pacific Gas and Electric (415)974-3832

BAYSHORE MALL, HUMBOLDT COUNTY, CALIFORNIA

Wetland Type: Riparian; Red and Yellow Willow, Red Alder. Saltwater Marsh; Cordgrass, Pickleweed. Freshwater Marsh; Bullrush.

Date Planted and Type of Propagule: Project implemented in October 1986.

Location: Bayshore Mall, Eureka, Humboldt County, California.

Size: Riparian - 7.9 acres. Saltwater Marsh - 3.5 acres. Freshwater Marsh - 3.7 acres.

Lead Agency or Organization:

General Growth of California 15821 Ventura Blvd., Suite 525 Encino, CA 91436

Goals of Project:

To establish riparian forest and enhance freshwater marshes associated with the riparian stand. To establish saltmarsh. Integrate hydrologic function of three wetland types. On-site mitigation for mall construction impacts.

Judgement of Success:

Required replanting because of drought. Expected to meet permit conditions and agencies sign-off at end of two-year period.

Significance:

Integrated hydrologic system of adjacent wetland types. Also designed to absorb storm flows from adjacent impervious surfaces of mall.

Reports

LSA Associates. 1987. First Annual Monitoring Report. Submitted to General Growth of California.

Contacts:

Jim Kass General Growth of California (818) 907-3400

Bruce Follansbee LSA Associates, Inc. 157 Park Place Pt. Richmond, CA 94801 (415) 236-6801

McDONALD CREEK RESTORATION PROJECT, HUMBOLDT COUNTY, CALIFORNIA

Wetland Type: Dominant tree species: Alder, Willow. Also conifers: Spruce, Bishop Pine, Redwood.

Date Planted and Type of Propagule: Project implemented in 1983 (follow-up planting done in 1986). Five-year monitoring program in progress. Alder transplants, Willow cuttings, Conifers--bare root 1-0 & 20.

Location: McDonald Creek (tributary to Stone Lagoon), 8 miles south of Orick, Humboldt County, California.

Size: 9 acres (both sides of 2 creeks, 1 mile along main fork and 1/2 mile along north fork). Approximately 4,000 trees.

Lead Agency or Organization:

Redwood Community Action Agency 904 "G" Street Eureka, CA 95501

Goals of Project:

Restore streambank degradation resulting from grazing impacts and reduce sedimentation of Stone Lagoon. Improve in-stream habitat values for cuthroat trout, and steelhead.

Associated Structural Improvements: Rock riprap at erosion points.

Judgement of Success:

Excellent success. Follow-up planting was done in 1986 due to elk damage to fences, which allowed cattle into planting sites.

Significance:

Exclusionary fencing was installed with no streambank stabilization. Consequently, banks failed and took out some fence. Subsequent projects of this type included streambank work at onset of project.

Reports:

- Murray, A. and B. Wunner. 1983. Improvement of Biological Productivity on McDonald Creek and Stone Lagoon. Redwood Community Action Agency.
- Reichard, N. In press. North Coast riparian habitat restoration via livestock exclusion fencing on private land. In D. Abell (Ed.). California Riparian Systems Conference: Protection, Management and Restoration for the 1990's. September 22-24, 1988. U.S. Dept. Agric., Forest Service.

Contacts

Sungnome Madrone Redwood Community Action Agency (707) 445-0881

PRAIRIE CREEK RESTORATION PROJECT, HUMBOLDT COUNTY, CALIFORNIA

Wetland Type: Streamside deciduous forest and adjacent conifer forest. Dominant tree species--Willow & Alder. Also planted Sitka spruce and redwood.

Date Planted and Type of Propagule: Project implemented in 1986. On-going monitoring in progress by landowner. Willow cuttings, Alder transplants, Conifer bare root.

Location: On Prairie Creek (a tributary of Redwood Creek), 5 miles north of Orick (south of Prairie Creek State Park), Humboldt County, California.

Size: 8 acres, sporadic planting, total of approximately 2 miles of river frontage.

Lead Agency or Organization:

Redwood Community Action Agency 904 "G" Street Eureka, CA 95501

Goals of Project:

Restore riparian zone through bank protection/ restoration and the exclusion of cattle. Improve in-stream habitat values for coho salmon, steelhead, and cutthroat trout.

Associated Structural Improvements:

Bank protection at erosion points (rock riprap, post & wire, tree deflectors, willow mattress).

Judgement of Success:

Excellent--biggest problem was elk damage to fence, which allowed cattle into planted areas.

Significance:

Planted along cut banks. Terraces harder to establish than stream channel. Volunteer growth significant in channel. Exclusionary fencing needs long term maintenance.

Reports

- Reichard, N. In press. North Coast riparian habitat restoration via livestock exclusion fencing on private land. In D. Abell (Ed.). California Riparian Systems Conference: Protection, Management and Restoration for the 1990's. September 22-24, 1988. U.S. Dept. Agric., Forest Service.
- Schwabe, J. 1988. Final report for Prairie Creek project. Redwood Community Action Agency.

Contacts

Sungnome Madrone Redwood Community Action Agency (707) 445-0881

CIBOLA NATIONAL WILDLIFE REFUGE RIPARIAN REVEGETATION, IMPERIAL COUNTY CALIFORNIA

Wetland Type: Fremont Cottonwood, Honey Mesquite, <u>Atriplex lentiformis</u> (Quailbush), and <u>Sueada</u> <u>terreyana</u> (Inkweed).

Date Planted and Type of Propagule: Plants installed winter 1979/80.

Location: Colorado River, on the Cibola National Wildlife Refuge, approximately 40 km south of Blythe, Imperial County, California.

Size: 20 ha. 750 Honey Mesquite.

Lead Agency or Organization:

U.S. Bureau of Reclamation Yuma Projects Office Boulder City, Nevada

Associated Structural Improvements:

None. Site cleared of salt cedar trees. Area was then root-ripped about 30 cm below the surface.

Judgement of Success:

Excellent for salt tolerant species (<u>Atriplex</u> <u>lentiformis</u>, <u>Sueada terrayana</u>).

Significance:

Provided good habitat for rodents, rabbits, wintering birds, quail, and some other breeding bird permanent residents. Provided early data concerning salt tolerance of Cottonwood, Willow, Honey Mesquite, Palo Verde, Atriplex, Inkweed, and effects of a variety of tillage techniques.

Reports

- Anderson, B.W. In press. Experimentation as an integral part of revegetation projects. In D. Abell (Ed.), California Riparian Systems Conference: Protection, Management and Restoration for the 1990's. September 22-24, 1988. U.S. Dept. of Agric., U.S. Forest Service.
- Anderson, B.W. and R.D. Ohmart. 1985. Riparian revegetation as a mitigating process in stream and river restoration, p. 41-79. In J.A. Gore (Ed.). The Restoration of Rivers and Streams: Theories and Experience. Butterworth Publishers. Boston, Massachusetts.

Contacts

Bertin W. Anderson Revegetation and Wildlife Management Center 201 S. Palm Blythe, CA 92225 (619) 922-2541

COLORADO RIVER DREDGE-SPOIL SITE RIPARIAN REVEGETATION, IMPERIAL COUNTY, CALIFORNIA

Wetland Type: Fremont Cottonwood, Black Willow, Honey Mesquite, Palo Verde.

Date Planted and Type of Propagule: Planted in January and February 1979 with rooted cuttings (approx. 0.6 m tall).

Location: Adjacent to Colorado River, 8 km southeast of Palo Verde, Imperial County, California.

Size: 30 ha. 3000 trees of species listed above.

Lead Agency or Organization:

U.S. Dept. Interior, Bureau of Reclamation Yuma Projects Office Boulder City, Nevada

Goals of Project:

To learn as much as possible about the growth of cottonwoods and other species under as wide a variety of environmental conditions as logistically possible. To determine the economic feasibility of reintroducing riparian vegetation along the Colorado River.

Associated Structural Improvements: None.

Judgement of Success;

Trees grew 3-5 m annually and survival approached 100% when rooted cuttings were planted in augered holes 3 m deep. Irrigation for five months was adequate for maximum growth and survival.

Significance:

First major attempt to scientifically investigate planting and irrigation techniques suitable to restoring avian habitat along the Colorado River. Brought to the attention of other riparian revegetation project designers the value of deep tillage (augered holes) for greatly increasing plant growth and survival.

Reports

- Anderson, B.W. and R.D. Ohmart, 1981. Revegetation Efforts Along the Lower Colorado River. Final report to U.S. Dept. Interior, Bureau of Reclamation, Boulder City, Nevada.
- Anderson, B.W., J. Disano, D.L. Brooks, and R.D. Ohmart. 1984. Mortality and growth of cottonwood on dredge-spoil, p. 438-444. In R.E. Warner and K.M. Hendrix (Eds.), California Riparian Systems: Ecology, Conservation and Productive Management. University of California Press. Berkeley, California.
- Anderson, B.W., W.L. Hunter, and R.D. Ohmart. In press. Changes in the types of bird species using riparian revegetation sites from 1977 to 1983 on the Lower Colorado River. In D. Abell (Ed.), California Riparian Systems Conference: Protection, Management and Restoration for the 1990's. September 22-24, 1988. U.S. Dept. Agric., Forest Service.
- Anderson, B.W. and R.D. Ohmart. 1985. Riparian revegetation as a mitigating process in stream and river restoration, p. 41-79. In J.A. Gore (Ed.), the Restoration of Rivers and Streams: Theories and Experience. Butterworth Publishers. Boston, Massachusetts.

Contacts

Bertin W. Anderson Revegetation and Wildlife Management Center 201 S. Palm Blythe, CA 92225 (619) 922-2541

KERN RIVER PRESERVE YELLOW-BILLED CUCKOO HABITAT ENHANCEMENT, KERN COUNTY, CALIFORNIA

Wetland Type: Cottonwood (<u>Populus fremonti</u>) and Willow (<u>Salix laevigata</u>) Riparian Woodland.

Date Planted and Type of Propagule: Project implemented in 1986 when 25 acres were planted. In 1987 an additional 60 acres were planted. On-going monitoring in progress. Planted rooted and unrooted cuttings in augered holes.

Location: Kern River Preserve, South Fork Kern River, near Weldon, Kern County, California.

Size: 85 acres planted to date. 50 acres planned for installation in winter of 1988/89.

Lead Agency or Organization:

The Nature Conservancy Kern River Preserve P.O. Box 1662 Weldon, CA 93283

Goals of Project:

This project is being undertaken primarily to

create more suitable habitat for the Yellow-billed Cuckoo and to restore the riparian forest along the South Fork Kern River. The eventual goal is the restoration of 414 acres of cottonwood-willow habitat. Also conducting well documented research to refine revegetation techniques.

Associated Structural Improvements: None.

Judgement of Success:

Project highly successful overall. Lost some plant growth because of cattle trespass. It was found that when height of saplings at planting is less than about 15 inches or greater than 32 inches there was a loss in productivity. Productivity was negatively affected when trees were planted with tillage short of the water table. Revegetation directly with long, unrooted cuttings ("poles") showed poor promise as a revegetation technique because mortality was too high. Natural germination occurred in low places where moist soil had been exposed after clearing the extant vegetation, however, these "wild" trees were significantly less productive than the planted trees.

Significance:

Conducting research on ways in which the physical characteristics of the site (soil salinity, depth to groundwater) and the type and height of saplings affect plant survival and growth. Also studying ways to effect cost savings through promoting natural germination of riparian species and evaluating the length of the irrigation period required for plant establishment. Overall project will result in a significant widening of the riparian corridor, a habitat requirement of the Yellow-billed Cuckoo.

Reports

Anderson, B.W. 1986. Revegetation of a 25 Acre Plot on the Kern River Preserve: Final Report. Prepared for The Native Conservancy and California Department of Fish and Game.

1988 Appendix to above.

- Anderson, B.W. 1987. Report on Revegetation of 2 Sites. Prepared for the Nature Conservancy and California Department of Fish and Game.
- Anderson, B.W. and S. Laymon. In press. Creating habitat for the Yellow-billed Cuckoo (<u>Coccyz</u> <u>americana</u>). In D. Abell. 1988. California Riparian Systems Conference: Protection, Management and Restoration for the 1990's. September 22-24, 1988. U.S. Dept. Agric., Forest Service.

Contacts

Ronald L. Tiller The Nature Conservancy (619) 378-2531

Bertin W. Anderson Revegetation and Wildlife Management Center 201 South Palm Drive Blythe, CA 92225 (619) 922-2541

CRESCENT BYPASS RESTORATION PROJECT, KING COUNTY, CALIFORNIA

Wetland Type: Cottonwood/Willow forest: Fremont Cottonwood, <u>Salix</u> sp., Valley Oak, Elderberry, California Rose, Buttonbush, Black Walnut.

Date Planted and Type of Propagule: Project implemented in 1986/7. On-going planting and monitoring in progress. Planted contained stock (1 gallon, some 5 gallon) and cuttings of willow, cottonwood, buttonbush).

Location: Crescent Bypass, between the South and North Forks of the Kings River, 35 miles south of Fresno (5 miles west of Hwy. 41), Kings County, California.

Size: 6 miles of levee bank, both sides (average width 10 feet), plus a 0.75 acre parcel. 1986-87: 144 trees and 641 shrubs (plus 218 shrub and tree cuttings). 1987-88: 85 trees and 200 shrubs (plus 495 shrub and tree cuttings).

Lead Agency or Organization:

Kings River Conservation District 4886 E. Jensen Ave. Fresno, CA 93725

Goals of Project:

Revegetation of flood control channelization project.

Associated Structural Improvements: None.

Judgement of Success:

62% survival of trees (container stock) and 57% survival of shrubs (container stock) after one growing season. Poor success with alders, ash trees, and black walnuts; wild grape and golden currants.

Significance:

Only riparian revegetation project known to have been undertaken on the southern Central Valley floor. Soil conditions are extremely poor with hard clays and very high salt concentrations in the soil profile. Kings River Conservation District staff has learned a great deal from project on how to plant for growth and survival under such conditions (especially with respect to irrigation and the quality of irrigation and ground water; also control of damage from beaver, and prevention of vandalism).

Report:

Oldham, J.A. and B.E. Valentine. In press. The Crescent Bypass: A Riparian Restoration Project on the Kings River. In D. Abell (Ed.), California Riparian Systems Conference: Protection, Management and Restoration for the 1990's. September 22-24, 1988. U.S. Dept. Agric., U.S. Forest Service.

Contact:

Jonathan A. Oldham and Brad Valentine Kings River Conservation District (209) 237-5567

BIG TUJUNGA, LOS ANGELES, CALIFORNIA

Wetland Type: Willow woodland (Salix lasiolepis, S. gooddingii) and 2 ponds.

Date Planted and Type of Propagule: Project implemented in September 1977. Unofficial on-going monitoring in progress. Planted cuttings.

Location: Big Tujunga Wash (south of I-210), Sunland/Lakeview Terrace, Los Angeles County, California.

Size: 14 acres.

Lead Agency or Organization:

California Department of Transportation District 7 120 S. Spring Street Los Angeles, CA 90012

Goals of Project:

Mitigation for Highway I-210 construction impacts (404 & 1601).

Judgement of Success

Very successful. Thick growth of mature willows. Closed canopy. May have been planted too densely, resulting in less than optimum avian use.

Significance:

Oldest known riparian revegetation site in southern California.

Contact

John Sully District Biologist (213) 620-2607

BASS LAKE SHORELINE REVEGETATION, MADERA COUNTY CALIFORNIA

Wetland Type: Willow, Cottonwood, Blackberries, California Grape. Also Conifers, Oak, Ceanothus.

Date Planted and Type of Propagule: Project implemented in 1987, and is on-going. 1 gallon and liners, Blackberry transplants.

Location: Bass Lake, Sierra National Forest, Madera County, California.

Size: 4 acres with 4 acres to be planted each year for 4 to 5 years.

Lead Agency or Organization:

Pacific Gas and Electric Company 77 Beale Street San Francisco, CA 94106

Goals of Project:

Re-establishment of vegetation after riprap installation, reduce visibility of riprap, erosion control, wildlife enhancement.

Associated Structural Improvements:

Small sized riprap combined with gravel.

Judgement of Success:

Generally good so far. Most favorable planting zone is +/- 2 feet from high water mark. Compared use of wattling vs. cuttings (16" placed 8-10" into the ground) planted in a line. Cuttings were more successful. Recreationists have damaged some areas. Blackberry plantings have been an effective barrier in a selected area.

Significance:

No native vines at this elevation, experimenting with California grape. The plantings below the riprap are exposed to wave action and periodic flooding. Test plantings of 12 woody and 15 herbaceous species. <u>Alta</u> <u>fescue</u> will tolerate brief flooding and dry periods.

Contact:

Frank Chan Pacific Gas & Electric (415) 974-3832

NOVATO CREEK FLOOD CONTROL PROJECT, MARIN COUNTY, CALIFORNIA

Wetland Type: Riparian habitat (6.9 acres), in association with approximately 350 acres of seasonal wetland and a 7 acre detention pond. Riparian and upland plant species; Oaks, Baccharis, Buckeye, Bay, Walnut, Sambucus. Date Planted and Type of Propagule: Project implemented in 1987. Additional installation in progress. Liners, direct seeds (acorns), 1 gallon, limited use of 5 gallon.

Location: Novato Creek (along constructed levee), Arroyo Avichi, Warner Creek, and Baccaglio Pond, City of Novato, Marin County, California.

Size: 6.9 acres total planned. About 900 plants installed to date.

Lead Agency or Organization:

Marin County Flood Control and Water Conservation District P.O. Box 4186 San Rafael, CA 94913

Goals of Project:

Streambank stabilization and mitigation for impacts from flood control channel improvements. Wildlife enhancement.

Associated Structural Improvements: Riprap concrete bank protection associated with channel widening. Flood control detention pond (Baccaglio Pond).

Judgement of Success:

Very good thus far. Initial losses were due to late planting (January) of plants, especially direct seeded acorns, and an unusually dry winter and spring of 1987.

Significance:

Plants were installed on the face of a levee and the perimeter of a flood water detention pond. Soil was extremely compacted and some areas were very high in sodium salts.

Report:

Sands, A., et al. 1986. Novato Creek Flood Control Project Enhancement Plan Workbook. California State Coastal Conservancy and the Marin County Flood Control and Water Conservation District.

Contacts

Don Engler Marin County Flood Control and Water Conservation District (415) 499-6528

Ann Sands Riparian Systems 120 Evergreen Ave. Mill Valley, CA 94941 (415) 381-2629

Steve Chatham (contractor) Prunuske Chatham P.O. Box 828 Occidental, CA 95492 (707) 874-2464

CLARK CANYON RIPARIAN DEMONSTRATION AREA, MONO COUNTY, CALIFORNIA

Wetland Type: Moist meadow riparian; Nebraska sedge and bluegrass. Deciduous woodland; narrow-leaved and arroyo willows. Planted willows in sediment deposited behind check dams.

Date Planted and Type of Propagule: Project initiated 1984-87. Cuttings.

Location: Clark Canyon Creek (tributary to Aurora Creek), East Walker River sub-basin, 4 miles southeast of Bridgeport, Mono County, California. Elevation 7,000' to 7,300'.

Size: 1 mile. Stream is approximately 3 feet wide and 4 miles long.

Lead Agency or Organization:

U.S. Dept. Interior,, Bureau of Land Management 800 Truxtun Ave., Room 311 Bakersfield, CA 93301-4782

Goals of Project:

Several different treatments have been implemented to:

1. Stabilize active erosion and gully development (headcutting);

- 2 Restore wet meadow riparian areas to high levels of productivity;
- 3. Improve aquatic habitat from poor to good condition; and
- 4. Improve wildlife cover and downstream fish habitat (rainbow trout).

These treatments include changes in grazing management practices and the construction of several types of small instream structures.

Associated Structural Improvements:

Placed approximately 13 check dams across stream to trap sediment and raise water table. Tried several different types of structures; gabion baskets with and without double fence (with erosion fabric), single fence with erosion control fabric. Managed fencing to control stock use (reduced stockage and season of use). Controlled gully headcutting.

Judgement of Success:

Monitoring stream profiles for past 4 years. Some of the grade stabilization structures have worked extremely well, trapping sediment behind them; others not so well. It is important to check on and maintain check dams. Stream has changed from ephemeral towards perennial. Riparian vegetation (sedge and bluegrass) coming back very well (sage had previously been invading meadow).

Significance:

Developed cooperation with ranches and sheepherders. Required 2 CRM's because canyon is boundary between 2 grazing allotments. Project sponsored in part by California Department of Fish and Game. Demonstrates what can be done to restore a small stream with a minimum amount of labor and money, with cooperation of ranchers.

Reports

- Key, J.W. and M.A. Gish. In press. Clark Canyon riparian demonstration area. In D. Abell (Ed.), California Riparian Systems Conference: Protection, Management and Restoration for the 1990's. September 22-24, 1988. U.S. Dept. Agric., Forest Service.
- Key, J.W. 1987. Small instream structure construction for meadow restoration in Clark Canyon, California. In Proceedings of the California Watershed Management Conference. November 18-28, 1986. West Sacramento, California. University of California Wildlands Resource Center Report No. 11:161.

Contacts

John W. Key Soil Scientist (Bakersfield) (805) 861-4191

Mark A. Gish Range Conservationist (Bishop) (619) 872-4881

CARMEL RIVER RIPARIAN REVEGETATION, MONTEREY COUNTY, CALIFORNIA

Wetland Type: Willow rows planted at toe of bank, channel slope, and terraces. Red Willow (<u>Salix</u> <u>laevigata</u>) and Arroyo Willow (<u>Salix lasiolepsis</u>), and Pacific (Yellow) Willow (<u>Salix lasiandra</u>). Some Cottonwood and alder also in small numbers.

Date Planted and Type of Propagule: Project implemented 1984-1988, and is on-going (1 fall project, 1 spring project each year). Bare stems planted on 24 inch centers in 3-4 feet deep trenches excavated by backhoe.

Location: Carmel River, Carmel, Monterey County, California.

Size: 75,000 linear feet.

Lead Agency or Organization:

Monterey Peninsula Water Management District P.O. Box 85 Monterey, CA 93942-0085

Goals of Project:

To reduce erosion losses along the Carmel River. Revegetation efforts have centered on reestablishing a series of willow rows at the toe of eroding banks and using willow groins to narrow excessively wide sections of channel.

Associated Structural Improvements:

Some riprap to protect bridges, water supply wells, etc. Some post and wire fencing. Also channel restoration (1987 project) to optimal width/depth, reestablish pool-riffle sequence, re-armor river bed.

Judgement of Success:

Success is primarily dependent on an adequate water supply, either a high water table or a properly designed and operated drip irrigation system. Success rates as high as 90% have been obtained under optimal conditions and as low as 10% where insufficient water was available or irrigation systems were improperly designed, operated, or maintained. Growth rates of 5-10 feet/year with proper irrigation.

Significance:

Attempt to control serious streambank erosion by planting willow at the toe of the bank without any accompanying structural improvements. In many places, no structural improvements, in others approximately 2000 feet biotechnical revegetated riprap, approximately 1500 feet post and wire revetment with revegetation.

Reports

Matthews, W.V.G. and J.G. Williams. In press. Progress report on riparian revegetation efforts, Carmel River, Monterey County, California. In D. Abell (Ed.), California Riparian Systems Conference: Protection Management and Restoration for the 1990's. September 22-24, 1988. U.S. Dept. Agric., Forest Service.

Contacts

W.V. Graham Matthews, Hydrologist Monterey Peninsula Water Management District (408) 649-4866

John G. Williams, Senior Associate Philip Williams and Associates Pier 33 North, The Embarcadero San Francisco, CA (415) 981-8363 Wetland Type: Arroyo Willow, adjacent emergent vegetation. Also Coastal Strand (Eschscholtzia, Abronia, Eriophyllum, Artemisia, Lotus, Convolvulus, Lupinus, etc.).

Date Planted and Type of Propagule: Project implemented 1984-1987.

Location: Pebble Beach, Monterey County, California.

Size: 5 acres of riparian. Also 65 acres of Coastal Strand.

Lead Agency or Organization:

Pebble Beach Company 101 Dewey Street Pacific Grove, CA 93950

Goals of Project:

Mitigation for hotel and golf course construction. Establish riparian woodland and coastal strand species/communities on restored sand mine. Integrate mitigation, dune stabilization, and landscaping for resort golf course (multiple use).

Judgement of Success:

Good success in establishment of riparian-functioning communities. Varied success in coastal strand communities. Where prescribed conditions were created (primarily a pure sand substrate), restoration was a success. Where poor quality imported sandy loam was utilized for dunes, native plants could not always compete with invasive exotics and nurse crop.

Significance:

Largest coastal strand restoration project in California.

Reports

Revegetation of coastal strand at site is discussed in:

- Allen, D. and M. Guinon. 1988. The Restoration of dune habitats at Spanish Bay I, Implementation, p. 116-127. In J.P. Rieger and B.K. Williams (Eds.), Proceedings of the Second Native Plant Revegetation Symposium. San Diego, California. Society for Ecological Restoration and Management, Madison, Wisconsin.
- Guinon, M. and D. Allen. 1988. The Restoration of dune habitat at Spanish Bay--preliminary results, p. 128-133. In J.P. Rieger and B.K. Williams (Eds.), Proceedings of the Second Native Plant Revegetation Symposium. San Diego, California. Society for Ecological Restoration and Management, Madison, Wisconsin.

Contacts

Marylee Guinon LSA Associates, Inc. 157 Park Place Pt. Richmond, CA 94801 (415) 236-8610

Larry Seeman (408) 649-8500

SAN JOAQUIN MARSH MITIGATION BANK, ORANGE COUNTY, CALIFORNIA

Wetland Type: Nine species: Red, Yellow, Black, Arroyo Willows, Fremont Cottonwood, Sycamore.

Date Planted and Type of Propagule: Implemented-5 acres in June 1987. 3.5 acres in March 1988. Planned: 22 additional acres.

Location: Adjacent to San Diego Creek, Irvine, Orange County, California.

Size: 8.5 acres installed (out of ultimate total of approximately 30 acres).

Lead Agency or Organization:

The Irvine Company 500 Newport Center Drive, 5th Floor Newport Beach, CA 92660

Goals of Project:

To create a large, contiguous riparian woodland adjacent to freshwater marshes. Serves as off-site mitigation for numerous industrial/commercial developments.

Judgement of Success:

Initial 8.5 acres are establishing.

Significance:

Large contiguous habitat area adjacent to existing wildlife refuge will provide approximately 250-300 acres of contiguous habitat. Mitigation bank is establishing prior to some of the construction impacts.

Contacts

Mr. Sat Tamarabuchi The Irvine Company (714) 720-2371

Bruce Follansbee and Rob Schonholtz LSA Associates, Inc. 157 Park Place Pt. Richmond, CA 94801 (415) 236-6810

RED CLOVER CREEK EROSION CONTROL DEMONSTRATION PROJECT, PLUMAS COUNTY, CALIFORNIA

Wetland Type: Revegetation of streambanks with willow, black cottonwood, aspen, and mountain alder.

Date Planted and Type of Propagule: Project implemented 1986/87. Planted 3,770 hardwood willow stakes (18-24 inches long) and 440 cottonwood, aspen, and alder rooted liners.

Lecation: Red Clover Creek, tributary of East Branch of the North Fork of the Feather River, 22 miles NW of Reno, Nevada, and 30 miles SE of Quincy, Plumas County, California. Elevation 5,500 feet.

Size: 1 mile.

Lead Agency or Organization:

Plumas Corporation 522 Lawrence Street P.O. Box 3880 Quincy, CA 95971

Goals of Project:

A cooperative, interagency watershed restoration project designed to demonstrate and monitor methods to restore riparian vegetation, stabilize streambanks, reduce downstream sedimentation (especially in Rock Creek Reservoir, 40 miles to the west) and enhance fish, wildlife, and livestock resources.

Associated Structural Improvements:

Four loose rock check dams to reduce channel downcutting, raise the streambed, and trap sediment. Three miles of enclosure fencing to control cattle access. Cut tree (pine) revetment to stabilize streambanks (in conjunction with revegetation).

Judgement of Success:

A three year monitoring program is in progress to monitor recovery of streambank and upland vegetation, fish populations, ground water levels, and stream cross-sectional changes. The Department of Water Resources plans on monitoring wildlife use/benefits. Each check dam raises the water elevation in the creek approximately 3 feet. Success rates of unrooted willow plantings probably would have been greater if longer (3 foot long) stakes had been used.

Significance:

Red Clover Creek is a demonstration project involving cooperative input from 14 federal, state, and local agencies under a CRM (Coordinated Resource Management and Planning) Memorandum of Agreement. The project is being used to test restoration techniques which will be used to control watershed and streambank erosion throughout the watershed of the East Branch of the North Fork of the Feather River, and to develop a planning process that coordinates multi-agency support. Related projects for which 205(j) funding has recently been granted are in the Spanish Creek and Last Chance Creek Drainages.

Reports:

- Plumas Corporation. A Regional Erosion Control Plan for the East Branch North Fork Feather River Watershed. California Watershed Management Council. 1989. Demonstration Area Committee. Draft Inventory Form: Red Clover Creek.
- Lindquist, D.S. and L.Y Bowie. In press. Riparian restoration in the Northern Sierra Nevada: A biotechnical approach. In D. Abell (Ed.), California Riparian Systems Conference: Protection Management and Restoration for the 1990's. September 22-24, 1988, Davis, California. U.S. Dept. Agric., Forest Service.
- Lindquist, D.S. and C.L. Filmer. 1988. Revegetation to control erosion on a degraded Sierra Nevada Stream, p. 273-283. In Proceedings of Conference XIX International Erosion Control Association: Erosion Control - Stay in Tune. Feb. 25, 1988, New Orleans, Louisiana.

Contacts

Leah Wills, Erosion Control Coordinator Plumas Corporation (916) 283-3739

Donna S. Lindquist, Research Biologist Linton Y. Bowie, Research Biologist Pacific Gas & Electric Company 3400 Crow Canyon Road San Ramon, CA 94526 (415) 866-5506

COSUMNES RIVER PRESERVE RIPARIAN RESTORATION, SACRAMENTO COUNTY, CALIFORNIA

Wetland Type: Valley Oak riparian forest, mixed riparian forest, cottonwood-willow riparian forest and buttonwillow-willow scrub forest. Dominant species: Valley Oak, Cottonwood, Willow, also Live Oak, Oregon Ash, Box Elder, and White Alder.

Date Planted and Type of Propagule: Site preparation and installation in progress. Initial planting in winter/spring 1988--10 acres. Seeds: Valley Oak, Oregon Ash. Pole cuttings in augered holes: cottonwood and willow. Acorns collected onsite. Cottonwood and willowpole cuttings cut on-site.

Location: Cosumnes River (east of confluence of the Cosumnes and Mokelumne Rivers), Sacramento County, California.

Size: 10 acres planted in 1988 (2,000 plants on 15×15 feet centers). Plans call for re-creation of 71 acres of riparian forest on 240 acre parcel. Remainder will be

managed as seasonal, shallow water, wetlands for waterfowl (42 acres Valley Oak riparian forest, 8 acres mixed riparian forest, 20 acres cottonwood-willow riparian forest, and 1 acre buttonwillow-willow forest).

Lead Agency or Organization:

The Nature Conservancy 785 Market Street San Francisco, CA 94103

Goals of Project:

Riparian and wetland habitat restoration.

Associated Structural Improvements:

None. Re-grading of "leveled" fields to re-create natural slough contours.

Judgement of Success:

Plants installed in winter/spring 1988 appear to be doing well. Outstanding response by volunteers to assist with planting, watering and weeding.

Significance:

Major restoration of riparian and wetland habitat values on 240 acres of abandoned farmland in the Sacramento Valley adjacent to mature riparian forest on the Cosumnes River. Riparian revegetation will expand the width of riparian forest along the Cosumnes River from 25 feet in average width to approximately 300 feet in width.

Contacts:

Tom Griggs The Nature Conservancy (916) 684-2816

Harold Appleton Appleton Forestry (707) 823-3776

John Stanley The Habitat Restoration Group (408) 438-4102

RIO AMERICANO ELDERBERRY MITIGATION, SACRAMENTO COUNTY, CALIFORNIA

Wetland Type: Upland Elderberry Savannah.

Date Planted and Type of Propagule: Project implemented in November 1986. Planted rooted cuttings (1 year old in 1 gallon containers) Blue Elderberry (<u>Sambucus caerulea</u>).

Location: Adjacent to Rio Americano High School, Carmichael, Sacramento County, California.

Size: 1,500 linear feet on right bank. 160 plants.

Lead Agency or Organization:

California Department of Water Resources P.O. Box 388 Sacramento, CA 95802

Goals of Project:

Mitigation for loss of endangered species habitat resulting from American River Parkway floodway maintenance vegetation removal.

Associated Structural Improvements: None.

Judgement of Success:

90% survival rate after one full year.

Significance:

First successful plantation of elderberry.

Report:

Sutter, G.E., Dr. J. Singleton, J. King, and A. Fisher. In press. Practical techniques for Valley Elderberry Longhorn Beetle mitigation. In D. Abell (Ed.), California Riparian Systems Conference: Protection, Management and Restoration for the 1990's. September 22-24, 1988. U.S. Dept. Agric., Forest Service.

Contacts:

Al Romero California Department of Water Resources Sacramento Maintenance Yard 1450 Riverbank Road Bryte, CA 95605 (916) 445-9868

Greg Sutter Jones & Stokes Associates 1725 - 23rd Street Sacramento, CA 95816 (916) 444-5648

Jim King (formerly with Dept. of Water Resources) California State Coastal Conservancy 1330 Broadway, Suite 1100 Oakland, CA 94612 (415) 464-4167 Wetland Type: High terrace riparian habitat.

Date Planted and Type of Propagule: Project implemented in December 1981. Limited monitoring in progress.

Location: East Bank of Sacramento River, Greenhaven (River Mile 48) to Road 755 (River Mile 37), Sacramento County, California.

Size: 11 mile strip on upper levee slope (waterside).

Lead Agency or Organization:

California Department of Water Resources P.O. Box 942836 Sacramento, CA 94236-0001

Goals of Project:

Agency initiative.

Associated Structural Improvements:

Levee with rock riprap lining below planting area.

Judgement of Success:

Poor survival of planted material (approximately 10%) due to design conflicts and inadequate maintenance. However, in association with the

project, levee maintenance practices have been altered and volunteer saplings have come in, complementing the project.

Significance:

Revegetation work was combined with a vegetation management program. The combined result has been a significant improvement in the riparian habitat value for the area. Volunteer trees are encouraged and pruned to meet state levee inspection standards.

Reports:

King, J. 1984. Revegetation banks and levees of the Sacramento River System, p.70-73. In J.P. Rieger and B.A. Steele (Eds.), Proceedings of the Native Plant Revegetation Symposium, San Diego, California.

Contacts:

George Qualley California Department of Water Resources (916) 445-8984

Jim King (formerly with Dept. of Water Resources) California State Coastal Conservancy 1330 Broadway, Suite 1100 Oakland, CA 94612 (415) 464 4167

18/115 MITIGATION, SAN DIEGO COUNTY, CALIFORNIA

Wetland Type: Willow/Cottonwood Riparian Woodland with Sycamore, i.e., Cottonwood (<u>Populus</u> fremontii), Sycamore (<u>Platanus racemosa</u>), Willow (<u>Salix lasiolepis; S. gooddingii</u>).

Date Planted and Type of Propagule: Project implemented in July 1982. On-going monitoring in progress. Planted container stock (1 gallon and some 5 gallon) and seed mix.

Location: San Diego River, San Diego (nr. Grantville in Mission Valley), San Diego County, California.

Size: 6.2 acres.

Lead Agency or Organization:

California Department of Transportation P.O. Box 85406 San Diego, CA 92138-5406

Goals of Project:

Mitigation for riparian habitat loss due to construction of freeway interchange. Create riparian

habitat values in general (i.e., no target wildlife species).

Associated Structural Improvements: None.

Judgement of Success:

Visual inspection by Jack Fancher of USFWS has verified the successful replacement of habitat lost by the restoration project 5+ years after installation in 1988.

Significance:

Demonstrates the interplay of hydrology and plant establishment as well as the natural invasion of willow in areas of concentration. Topography greatly modified following two severe flooding seasons. Fine detailed planning and design not recommended in sites subject to this type of flooding.

Reports

Rieger, J.F. 1988. California Department of Transportation riparian restoration projects in San Diego County, p.213-220. In J.P. Rieger and B.K.
Williams (Eds.), Proceedings of the Second Native Plant Revegetation Symposium. San Diego, California. Society for Ecological Restoration and Management, Madison, Wisconsin.

Contact

John Rieger CalTrans (619) 237-6754

MORENA STREET SITE, SAN DIEGO COUNTY, CALIFORNIA

Wetland Type: Riparian scrub (Willow) woodland with Cottonwood component. Cottonwood, Sycamore, <u>Baccharis glutinosa</u>, <u>Salix laseolepis</u>, <u>Salix hudsiana</u>, <u>Rosa Californica</u>.

Date Planted and Type of Propagule: Project implemented in June 1985, replanting 1988. On-going monitoring in progress. Planted container stock (1 gallon & 5 gallon) and herbaceous seed mix.

Location: San Diego (1 mile from Mission Bay), San Diego County, California.

Size: 3.5 acres (also 0.8 acre freshwater marsh and 0.7 acre pond).

Lead Agency or Organization:

California Department of Transportation P.O. Box 85406 San Diego, CA 92138-5406

Goals of Project:

Mitigation for riparian habitat loss per Section 404 permit requirement. Create riparian habitat of general nature on San Diego River.

Judgement of Success:

Partially successful, about 25%. Problems with persistent flooding and extreme water elevation and duration, probably retarding growth and development of plants.

Significance:

Sites located near end of drainage system are subject to higher flooding and more extreme elevational changes than site upstream.

Report:

Rieger, J.P. 1988. California Department of Transportation riparian restoration projects in San Diego County, p. 213-220. In J.P. Rieger and B.K. Williams (Eds.), Proceedings of the Second Native Plant Revegetation Symposium. San Diego, California. Society for Ecological Restoration and Management, Madison, Wisconsin.

Contact

John Rieger CalTrans (619) 237-6754

SWEETWATER BRIDGE MITIGATION, SAN DIEGO COUNTY, CALIFORNIA

Wetland Type: Willow scrub woodland, <u>Salix</u> lasiolepis, <u>S.</u> laevigata, <u>S.hindsiana</u>, <u>Baccharis</u> glutinosa, <u>Rosa</u> californica, <u>Artemisia</u> douglasiana, <u>Populus fremontii</u>.

Date Planted and Type of Propagule: Project implemented in May 1987 with on-going monitoring in progress until 1992. Planted cuttings, rooted cuttings, liners, containers and mature tree transplants.

Location: Sweetwater River, South of El Cajon (west of Jamal-Jamacha Junction), San Diego County, California.

Size: 2 acres.

Lead Agency or Organization:

California Department of Transportation P.O. Box 85406 San Diego, CA 92138-5406

Goals of Project:

Mitigation for loss of Least Bell's Vireo habitat per Section 404 permit requirement.

Associated Structural Improvements: None.

Judgement of Success:

Largely failed in first year. Several problems with installation and high mortality. Original design done by USFWS with poor habitat description and limited knowledge of restoration methods and constraints. Following second design changes success is moderate, higher survivorship, nearly 60% in most species. Some species more sensitive than others.

Significance:

Sites can be replanted and retrofitted. Basic requirement is timing of installation as evidenced by this site. Irrigation was present. Problem was in delay of construction at an inappropriate time to use cuttings. Contract constraints, increased costs, and plant availability prevented change in timely manner.

Report:

Rieger, J.P. 1988. California Department of Transportation riparian restoration projects in San Diego County, p. 213-220. In J.P. Rieger and B.K. Williams (Eds.), Proceedings of the Second Native Plant Revegetation Symposium. San Diego, California. Society for Ecological Restoration and Management, Madison, Wisconsin.

ALAMITOS CREEK REVEGETATION PROJECT, SANTA CLARA COUNTY, CALIFORNIA

Wetland Type: Mixed riparian trees, shrubs, and groundcover. Dominant Species - Trees: <u>Platanus</u> racemosa, <u>Populus</u> fremontii, <u>Aescalus</u> californica. Shrubs: <u>Baccharis</u> pilularis ssp. consanguinea, <u>Ceanothus</u> ssp., <u>Rhamnus</u> californica, <u>Heteromeles</u> <u>arbutifolia</u>. Groundcover: <u>Baccharis</u> pilularis ("Twin Peaks No. 2").

Date Planted and Type of Propagule: Project implemented in 1984 with on-going monitoring in progress. Container stock cuttings liners.

Location: Alamitos Creek, San Jose (Winfield Blvd. to McKean Rd.), Santa Clara County, California.

Reach 1 -Winfield Blvd. to Mazzone Drive Bridge (920 ft.).

Reach 2 -Greystone Lane Bridge to Camden Ave. Bridge (5850 ft.).

Reach 3 -Camden Ave. Bridge to McKean Rd. Bridge (4200 ft.).

Size: 21 acres. Planted 3500 trees and shrubs and 35,000 groundcover.

Lead Agency or Organization:

Santa Clara Valley Water District 5750 Almaden Expressway San Jose, CA 95118

Goals of Project:

Mitigation for loss of riparian habitat and visual impacts from flood control and water pipeline projects.

Associated Structural Improvements:

Flood control levees, excavated earth channel.

Judgement of Success

Over 75% survivors after 3 years. Self propagation of some species is occurring. Most species growing well. High community acceptance of project.

Significance:

Good example of project providing both visual amenities and wildlife habitat in a suburban setting. Vital to win acceptance and enthusiasm of community to caretake project and reduce vandalism.

Report:

Goldner, B.H. 1988. The Alamitos Creek revegetation project - the lessons learned, p. 185-192. In J.P. Rieger and B.K. Williams (Eds.), Proceedings of the Second Native Plant Revegetation Symposium. San Diego, California. Society for Ecological Restoration and Management, Madison, Wisconsin.

Contacts:

Dr. Bernard Goldner Santa Clara Valley Water District (408) 265-2600

GUADALUPE RIVER REVEGETATION PROJECT, SANTA CLARA COUNTY, CALIFORNIA

Wetland Type: Mixed riparian trees/shrubs. Dominant species - Trees: <u>Aescalus california</u>, <u>Quercus lobata</u>, <u>Sambucus mexicana</u>. Shrubs: <u>Baccharis pilularis ssp. consanguinea</u>, <u>Ceanothus</u> ssp., <u>Rosa californica</u>.

Date Planted and Type of Propagule: Project implemented in 1981.Seeds, container stock, liners.

Location: South of Blossom Hill Road (adjacent to Santa Clara Valley Water District office from drop structure to Blossom Hill Rd.), San Jose, Santa Clara County, California.

Size: 1 acre. Planted 576 trees & shrubs.

Contact:

John Rieger CalTrans (619) 237-6754

Lead Agency or Organization:

Santa Clara Valley Water District 5750 Almaden Expressway San Jose, CA 95118

Goals of Project:

Mitigation for riparian habitat loss and visual impacts from flood control project.

Associated Structural Improvements:

Gabion-lined and excavated earth channel.

Judgement of Success:

Most species have flourished, providing good cover. Poor germination of walnuts and acorns.

Significance:

Successful planting of gabion-lined channel by

planting within voids on slopes of channel. Should not use overhead spray irrigation to water plants located on steep slopes of channel because shallow rooting will occur; this prolongs establishment period.

Report

Goldner, B.H. 1984. Riparian restoration efforts associated with structurally modified flood control channels, p. 445-451. In R.E. Warner and K.M. Hendrix (Eds.), California Riparian Systems: Ecology, Conservation and Productive Management. University of California Press, Berkeley, California.

Contact:

Dr. Bernard Goldner Santa Clara Valley Water District (408) 265-2600

LLAGAS CREEK WATERSHED MITIGATION, SANTA CLARA COUNTY, CALIFORNIA

Wetland Type: Riparian trees and shrubs. Dominant species--Trees: California Buckeye, White Alder, Black Walnut, Fremont Cottonwood, California Sycamore, Coast Live Oak, California Bay. Shrubs: Quail Bush, Coyote Brush, Mulefat, California Rose, Toyon, Coffeeberry, Ceanothus.

Date Planted and Type of Propagule:

- 1. Reach 1--Implemented 1985; on-going monitoring in progress.
- 2 Reach 2--Implemented 1987; on-going monitoring in progress.
- 3. Reach 9b--Implemented 1984; on-going monitoring in progress.
- 4. Reach 14a--Implemented 1984; on-going monitoring in progress.
- 5. Planted liners and container stock.

Location: Gilroy/San Martin, Santa Clara County, California.

Size

- 1. Reach 1--4 acres, 6,270 linear ft. (580 1 gallon and 850 liners).
- 2. Reach 2--9.5 acres.
- Reach 9b--6.4 acres, 9,994 linear feet (530 1 gallon, 50 5 gallon).
- Reach 14a--2.1 acres, 4,500 linear feet (850 1 gallon, 60 5 gallon).
- 5. Overall (Watershed) Project--15 miles.

Lead Agency or Organization:

Reach 2: U.S. Dept. Agric., Soil Conservation Service 8352-D Church Street Gilroy, CA 95020

Reach 1, 9b, 14a: Santa Clara Valley Water District 5750 Almaden Expressway

San Jose, CA 95118 Watershed Project: Soil Conservation Service 2121-C 2nd Street

Davis, CA 95616

Maintenance to be taken over by Santa Clara Valley Water District at end of 2 year establishment period.

Goals of Project:

Mitigation for habitat loss from flood control project.

Associated Structural Improvements:

Flood control channel levees.

Judgement of Success:

Reach 2 recently evaluated (3/88). 60% survival (4,987 plants of 8,412 originally planted) results in a cover of approximately 415 plants per acre. Considered successful thus far.

Significance:

Largest flood control project revegetation program undertaken by the Soil Conservation Service in California.

Report:

U.S. Department of Agriculture; Soil Conservation Service. 1982. Llagas Creek Watershed Environmental Impact Statement/Report.

Contacts

Reach 1, 9b, 14a: Dr. Bernard Goldner Santa Clara Valley Water District Reach 2: George Ross U.S. Dept. Agric., Soil Conservation Service Gilroy, CA (408) 847-4161

Watershed Project: Ronald F. Schultze U.S. Dept. Agric., Soil Conservation Service 2121-C 2nd Street Davis, CA 95616 (916) 449-2853

LOWER COYOTE CREEK REVEGETATION PROJECT, SANTA CLARA COUNTY, CALIFORNIA

Wetland Type: Mid and upper terrace floodplain riparian forest. Fremont Cottonwood dominated portion (adjacent to existing riparian bank vegetation) with Red and Yellow Willows, Sycamore, White Alder, Blue Elderberry, Box Elder, Black Walnut, California Bay. Valley Oak/Sycamore dominated portion farther away from creek with Coast Live Oak, Elderberry, Bay and Black Walnut. Shrubs include California Blackberry and California Rose.

Date Planted and Type of Propagule: Pilot Revegetation Project--Implemented 1986/1987. Ongoing monitoring in progress. Flood Control Project Mitigation. Detailed planning in progress. Planted pole cuttings, seed, tublings and container stock for each plant species as available.

Location: Coyote Creek (downstream of Montague Expressway to City of San Jose Water Pollution Control Plant), North San Jose (1 mile west of Milpitas), Santa Clara County, California.

Size: Pilot Revegetation Project-4 acres. Flood Control Project Mitigation--an additional 28.5 acres (involving 5 additional sites). Approximately 3,640 plants installed at pilot project site.

Lead Agency or Organization:

Santa Clara Valley Water District 5750 Almaden Expressway San Jose, CA 95118

Goals of Project:

This project has the dual goals of accomplishing partial mitigation for Lower Coyote Creek Flood Control Project impacts and serving as a test site for determining the most effective, efficient, and economical means of re-establishing riparian vegetation on an additional 28.5 acres along Coyote Creek within the overall flood control project area.

Associated Structural Improvements:

None. Adjacent to "to-be" excavated high flow bypass channel. Site will eventually be confined by setback levees.

Judgement of Success:

Currently in process of evaluating the results of one year of observation comparing the survival and growth of different types of plant materials for each of the 15 native plant species installed, flood vs. overhead sprinkler irrigation, weed control techniques, and plant protection measures.

Significance:

Results of pilot project will be used in the design of plans and specifications for the installation of riparian vegetation on 28.5 additional acres along approximately 4.5 miles of channel downstream of Montague Expressway.

Reports:

- Santa Clara Valley Water District. 1984. Coyote Creek Planning Study (San Francisco Bay to Montague Expressway): Engineers Report and Final Environmental Impact Report. Santa Clara Valley Water District. San Jose, California.
- Stanley, J.T., L.R. Silva, H.C. Appleton, M.S. Marangio, W.J. Lapaz, and B.H. Goldner. In press. Coyote Creek Pilot Revegetation Project. In D. Abell (Ed.), California Riparian Systems Conference: Protection, Management, and Restoration for the 1990's. September 22-24, 1988. U.S. Dept. Agric., Forest Service.
- U.S. Army Corps of Engineers. 1987. Final Environmental Impact Statement. Coyote Creek Flood Control Proposal. Santa Clara County California. Vols I & II. San Francisco District.
- U.S. Army Corps of Engineers. 1987. Interim Feasibility Report and Final Environmental Impact Statement. Coyote Creek and Berryessa Creek. San Francisco District.

Contacts

Pilot Revegetation Project: John Stanley The Habitat Restoration Group 6001 Butler Lane, Suite 1 Scotts Valley, CA 95066 (408) 438-4102

Flood Control Project Mitigation: Dr. Bernard Goldner Santa Clara Valley Water District (408) 265-2600

SARATOGA CREEK FLOOD CONTROL PROJECT REVEGETATION, SANTA CLARA COUNTY, CALIFORNIA

Wetland Type: Mixed riparian trees/shrubs. Dominant species-- Trees: <u>Populus fremontii</u>, <u>Juglans</u> <u>hindsii</u>, <u>Quercus lobata</u>, <u>Quercus agrifolia</u>. Shrubs: <u>Ceanothus spp.</u>, <u>Rhamnus californica</u>,<u>Heteromeles</u> <u>arbutifolia</u>.

Date Planted and Type of Propagule:

- 1. Phase I Implemented 1986; on-going monitoring in progress.
- 2. Phase II Implemented 1988; on-going monitoring in progress.
- 3. Phase III Detailed planning in progress. To be installed in 1989.
- 4. Container stock.

Location: Santa Clara, Santa Clara County, California:

- 1. Phase I Cabrillo Ave. to Benton Street.
- 2. Phase II Benton Street to Homestead Rd.
- 3. Phase III Homestead Road to Pruneridge Ave.

Significance:

Successful planting of gabion-lined flood control channel. Bubblers placed in each planting basin have provided reliable irrigation system even on steep side slopes. Need to use adjustable flow-rate bubblers because of differential moisture requirements of some species.

Size:

- 1. Phase I 3.4 acres.
- 2 Phase II 3.4 acres.
- 3. Phase III 3.0 acres planned.

Lead Agency or Organization:

Santa Clara Valley Water District 5750 Almaden Expressway San Jose, CA 95118

Goals of Project:

Mitigation for riparian habitat loss and visual impacts from flood control project.

Associated Structural Improvements:

Gabion-lined (stacked and mattress) flood control channel. Soil over mattress gabions. Bare earth at top of bank.

Judgement of Success: Over 90% survival after one year. Plants thriving.

Contacts

Dr. Bernard Goldner Santa Clara Valley Water District (408) 265-2600

Ken Arutunian AKA Landscape Architects 236 Hamilton Ave. Palo Alto, CA 94301 (415) 321-8833

LYONS RESERVOIR - SOUTH FORK STANISLAUS, STANISLAUS COUNTY, CALIFORNIA

Wetland Type: Riparian and wet meadow. Dominant tree species: Alder, Willow, Cottonwood, also Conifers, especially Ponderosa Pine.

Date planted and type of Propagule: Project implemented in 1986. On-going monitoring in progress. Liners, direct seeding of <u>Ceanothus</u>.

Location: South Fork Stanislaus River, approximately 1 mile upstream of Lyons Reservoir, near Sonora (just north of Mi-Wuk Village on Highway 108), Stanislaus County, California.

Size: 10 acres total, 150' of streamside.

Lead Agency or Organization:

Pacific Gas & Electric 3400 Crow Canyon Road San Ramon, CA 94526

Goals of Project:

Streambank stabilization; meadow enhancement, fisheries enhancement and reforestation.

Associated Structural Improvements:

Riprapped eroding bank. Fence to exclude cattle.

Judgement of Success:

Good; project completed satisfactorily.

Significance:

Planted in and above large riprap boulders. Should have placed intermediate and small rock between large boulders. Should define mechanical and vegetative erosion control zones in future projects. Contacts

In-house reports, Pacific Gas and Electric.

Roland Risser Pacific Gen and Electric (415) 866-5506

SACRAMENTO RIVER MILE 237.5 LEFT, TEHAMA COUNTY, CALIFORNIA

Wetland Type: Medium terrace riparian. Key species-Blue Elderberry, Cottonwood, Sycamore, and Valley Oak. Also planted--Oregon Ash, White Alder, California Buckeye, and Box Elder.

Date Planted and Type of Propagule: Project implemented in January 1988. On-going monitoring in progress until January 1991. Tublings and acorns purchased from nurseries. Elderberry grown in state CCC nursery from cuttings taken on site. Also outplanted material from containers (1 and 5 gallon), leach tubes, tree bands, styrofoam cups, half-gallon cartons, and bare root cuttings. Also used some live cuttings.

Location: Red Bluff (6 miles north of Los Molinos), Tehema County, California.

Size: 2 acres.

Lead Agency or Organization:

Army Corps of Engineers Sacramento District 650 Capitol Mall, Room 5000 Sacramento, CA 95814-4794

Goals of Project:

Mitigation for Valley Elderberry Longhorn Beetle (VELB) habitat loss due to installation of rock slope protection. Demonstration of medium terrace revegetation techniques.

Associated Structural Improvements: None.

Judgement of Success:

Excellent survival to date. Slight top damage to larger elderberry from frost. Monitoring experimental treatments (container type, preplanting hole depth, soil amendment/soil texture, depth to seasonal water table) for analysis with respect to plant species survival, growth rate and vigor.

Significance:

In addition to satisfying mitigation requirement, the project is serving as a test of COE Riparian Planting Design Manual for the Sacramento River. Design Manual may be modified based upon results of trial plantings.

Reports

Chainey, S. and S. Mills. In press. Revegetation of riparian trees and shrubs and alluvial terrace soils along the Upper Sacramento River. In D. Abell (Ed.), California Riparian Systems Conference: Protection, Manage-ment and Restoration for the 1990's. September 22-24, 1988. U.S. Dept. Agric., Forest Service.

Sutter, G.E., Dr. J. Singleton, J. King, and A. Fisher. In press. Practical techniques for Valley Elderberry Longhorn Beetle mitigation. In D. Abell. 1988. California Riparian Systems Conference: Protection, Management and Restoration for the 1990's. September 22-24, 1988. U.S. Dept. Agric., Forest Service.

Contacts

Skip Mills Army Corps of Engineers (916) 551-2069

Steve Chainey and Greg Sutter Jones & Stokes Associates 1725 - 23rd Street Sacramento, CA 95816 (916) 444-5638

SESPE CREEK REVEGETATION, VENTURA COUNTY, CALIFORNIA

Wetland Type: Riparian woodland/scrub. Dominant tree species: Alder, Sycamore, Willow. Also, adjacent Upland Chaparral.

Date Planted and Type of Propagule: Project implemented in March 1983. Monitored for 2 years. Planted container stock and herbaceous hydroseed mix.

Location: Sespe Creek, North of Ojai, Ventura County, California.

Size: 8 miles.

Lead Agency or Organization:

California Department of Transportation District 7 120 S. Spring Street Los Angeles, CA 90012

Goals of Project:

Replace riparian vegetation cleared by road crew.

Associated Structural Improvements:

None, other than grading to achieve conditions for natural revegetation.

Judgement of Success:

×

Very successful, significant amount of natural invasion and establishment as a result of grading changes done to creek bed. Significant mortality to planted materials largely from weather extremes and late planting.

Significance:

A site may best be restored using more design attention to substrate preparation, and configuration based upon stream hydrology than on the numbers and type of plant specimens used. Natural invasion should be kept into the design of every restoration project. This, in essence, certifies the site as suitable for a perpetual habitat over a long time period.

Contact:

John Sully CalTrans - District 7 (213) 620-2607

ELKHORN REGIONAL PARK RIPARIAN RESTORATION, YOLO COUNTY, CALIFORNIA

Wetland Type: Native riparian trees, shrubs, grasses.

Date Planted and Type of Propagule: Project implemented in 1985.

Location: Sacramento River, Elkhorn Regional Park, West of Sacramento (bordering I5), Yolo County, California.

Size: 1 acre.

Lead Agency or Organization:

Yolo County Community Services.

Goals of Project:

Restoration for 8 riparian dependent bird species. Revegetate with plant species mix preferred by desirable riparian bird species. Increase insect production for avifauna.

Associated Structural Improvements: None.

Judgement of Success:

On-going monitoring.

Significance:

Used comparable area modeling of avian habitat preference in order to develop plant pallette and planting design which would favor preferred species. Revegetation of disturbed area within largest stand of riparian woodland in this stretch of the Sacramento River.

Contacts

Kerry Dawson Dept. of Environmental Design University of California at Davis Davis, CA 95616 (916) 752-2360

PUTAH CREEK RIPARIAN RESERVE, YOLO COUNTY, CALIFORNIA

Wetland Type: Cottonwood, Willow, Valley Oak forest.

Date Planted and Type of Propagule:

- 1. Phase I site preparation and installation in progress.
- 2. Phase Π to be planted in the Fall of 1988.

Location: North Bank of the South Fork of Putah Creek, Davis (between Highway 80 and Old Davis Rd. Bridges), Yolo County, California.

Lead Agency or Organization:

University of California at Davis Arboretum Davis, CA 95616

Goals of Project:

Riparian corridor enhancement.

Associated Structural Improvements:

Disking of compacted soil. Removal of exotic eucalyptus and tamarisk.

Judgement of Success:

On-going monitoring.

Significance:

Oak plantings have utilized a number of techniques for experimental plots including augering, baskets, acorns, and seedlings, and high and low watering basins.

Contacts

Kerry Dawson Dept. of Environmental Design University of California at Davis Davis, CA 95616 (916) 752-2360

BEAR CREEK, CROOK COUNTY, OREGON

Wetland Type: Stream riparian - sedge, rush, grass, willow.

Date Planted and Type of Propagule: Project implemented in 1976.

Location: Bear Creek (tributary to the Crooked River), approximately 25 miles south of Prineville, Crook County, Oregon.

Size: Approximately 3 miles of stream.

Lead Agency or Organization:

U.S. Dept. Interior, Bureau of Land Management Prineville District Office P.O. Box 550 185 East 4th Street Prineville, OR 97754

Goals of Project:

Reduce sedimentation in Prineville Reservoir, improve wildlife habitat, re-establish trout fishery, improve stream flows in late summer and improve watershed conditions.

Associated Structural Improvements:

Juniper riprap placed on some banks. Fencing to allow control of livestock access.

Judgement of Success:

Excellent. 5 years of rest from grazing has been followed by 5 years of late winter/early spring 3 pasture grazing. Grazing use increased from 72 animal unit months in 1976 to 313 animal unit months in 1986. Eroding steep cut banks have been stabilized by vegetation. The channel has also narrowed as vegetation stabilized streambanks being built from sediment deposits.

Significance:

Highly significant, approximately 1,000 people have toured the area. Example of cooperative effort involving ranchers. Grazing advisory board provided County money for fencing and ranchers provided the labor.

Report:

Contacts

John Heilmeyer, Earl McKinney, and Wayne Elmore (503) 447-4115

CAMP CREEK, CROOK COUNTY, OREGON

Wetland Type: Stream riparian - sedge, rush, grass.

Location: Camp Creek (tributary to upper Crooked River), approximately 40 miles southeast of Prineville, Crook County, Oregon.

Size: Approximately 5 miles of stream.

Lead Agency or Organization:

U.S. Dept. Interior, Bureau of Land Management Prineville District Office P.O. Box 550 Prineville, OR 97754

Oregon Department of Fish and Wildlife

Goals of Project:

Improve wildlife habitat, reduce siltation and erosion, and improve stream flows. Reverse historic downcutting and widening of Camp Creek attributed to overgrazing by sheep since 1880. To re-establish conditions which existed prior to 1875 by re-converting sagebrush-rabbitbrush community to wet meadow by raising water table.

Associated Structural Improvements:

No instream structures. Fencing for livestock exclusion to permit vegetative recovery installed in 1966 and between 1969 and 1974. Presently, approximately 4 miles of channel are fenced.

Judgement of Success:

Excellent. Plant species diversity has increased from 17 to 45 after recovery. Wildlife species diversity has increased from 75 sighted in control area one-half mile downstream of the fenced stream section to 131 sighted within the fenced enclosure.

Elmore, W. and R.L. Beschta. 1987. Riparian areas: perceptions in management. <u>Rangelands</u>, 9(6):260-265.

Significance:

Dramatic recovery has received national recognition. Riparian vegetation on streambanks has helped to reduce erosion compared to above and below this stream section by causing silt to be deposited in the thick vegetative mat. Bottom of streambed has risen between 1973 and 1979 which is raising the water level in the stream and streambank. Streamflow in treated stream section has gone from intermittent to perennial.

Reports

- Simole, W. and R.L. Beschta. 1987. Riparian areas: perceptions in management. <u>Rangelands</u>, 9(6):260-265.
- Winegar, H.H. 1977. Camp Creek Channel fencing plant, wildlife, soil and water response. <u>Rangeland's Journal</u>, 4(1):10-12.

Contact

Wayne Elmore, Riparian Specialist, and Dick Cosgriffe (503) 447-4115

FIFTEEN MILE CREEK/RAMSEY CREEK, WASCO COUNTY, OREGON

Wetland Type: Alder, Cottonwood, Willow.

Date Planted and Type of Propagule: Project implemented in 1974. Cuttings (presumably not Alder).

Location: Fifteen Mile Creek and Ramsey Creek (tributary to Fifteen Mile Creek), near Dufur, Wasco County, Oregon. Private property--Carlton Ranch, Underhill Ranch.

Size: 10 miles of streambank.

Lead Agency or Organization:

Wasco County Soil and Water Conservation District in cooperation with: Local landowners, Oregon Department of Fish and Wildlife, and The Dalles Chapter of the Northwest Steelheaders.

Goals of Project:

Control severe bank erosion caused by continual use by livestock and farming and 1964 and 1974 floods. Improve habitat conditions for anadromous steelhead trout.

Associated Structural Improvements:

Sections of the streambank were fenced to control grazing while riparian vegetation was re-established. Limited use of heavy rock riprap where sever bank erosion was likely to re-occur.

Judgement of Success:

The level of stream corridor recovery along Fifteen Mile Creek between 1974 and 1981 has been described as "phenomenal". In fenced livestock exclosures, young alder, cottonwood and willow growth along the stream often form nearly continuous hedge-like bands from 15 to 20 feet high. Where growth has been accelerated with fertilizer and irrigation water, the stream disappeared beneath a complete tree canopy within five growing seasons.

Significance:

Improved riparian condition eliminated the need for annual rechannelization.

Report:

Newton, J. 1981. A Stream on the Mend. <u>Oregon</u> <u>Wildlife</u>, February, p. 3-6.

Contact:

Wayne Elmore Bureau of Land Management P.O. Box 550 Prineville, OR 97754 (503) 447-4115

OVERVIEW AND FUTURE DIRECTIONS

Joy B. Zedler Pacific Estuarine Research Laboratory San Diego State University

and

Milton W. Weller Department of Wildlife and Fisheries Sciences Texas A & M University

INTRODUCTION

Despite loss of over 50% of the wetlands in the contiguous United States, there is continuing pressure to use wetlands for immediate economic gain. Functional values that are nearly perpetual (self-maintaining) are rarely considered, and the complexity, integrity, and uniqueness of natural wetlands are undervalued. It is commonly assumed that wetland losses can be mitigated by restoring or creating wetlands of equal value. Some feel that replication is not always necessary if certain functions are replaced; others, including most wetland scientists, recognize that duplication is impossible and simulation is improbable. All would agree that we need substantially more

information about what functions are being lost and how to replace them. This overview highlights the topics for which information needs are greatest and provides a research strategy to: a) improve wetland restoration/creation efforts, b) determine the degree to which constructed systems can replace lost functions, and c) determine the potential for persistence (resilience) of restored and constructed wetlands. We rely on authors of papers in this volume (hereafter called reviewers), our own experience, other wetland restoration literature, and discussions with other members of the National Wetlands Technical Council.

REASONS FOR RESTORING/CONSTRUCTING WETLANDS

While mitigation policies are the stimulus for most wetland restoration/creation projects today, there have been many efforts to alter or create wetlands in the past. Replacement of lost values has not always been required; rather, wetlands have been created or modified specifically to: 1) provide waterfowl and other wetland wildlife habitats; 2) minimize flood damage through increased flood-storage capacity; 3) store rainwater for livestock use or crop irrigation; 4) create agricultural basins for rice, cranberries, fish or crayfish; 5) improve water quality by trapping sediments; and 6) confine acid mine wastes, chemical contaminants, or fertilizer waste products. In addition, wetlands have been created inadvertently where topographic changes, such as roadway construction, have impounded water, or where gravel extraction or other mining has created suitable basins for wetland development. The marshes adjacent to the Salton Sea are perhaps the most extensive inadvertent wetlands in North America; the dry basin became a sea in 1904 when an irrigation canal overflowed with

floodwater from the Colorado River.

Today, wetland restoration and creation projects involve a variety of ecosystems and many kinds of target species (e.g., fishes, birds, plants). Most of the freshwater projects have been in palustrine or open marsh wetlands that are aesthetically pleasing and have high, or at least more visible, wildlife values. Intentional conversion of shrub-dominated wetlands to herbaceous marshes has been common in the northeast, where it is easy to do and where wildlife become easier to view than in forests. The creation of open-water areas for agricultural water supplies has been extensive, involving tens of thousands of ponds in Missouri, Kansas, Oklahoma, and Texas. Their functions are limited by pond depth, turbidity and watershed characteristics. Nevertheless, these wetlands are new to the landscape. In the southwest, riparian restoration projects have been implemented to improve bird habitat. Throughout the country, streams have been restored for fisheries through structural modifications and the reduction of

disturbance from livestock. Bogs and fens, which are extremely mature and complex systems, seem not to have been the target of restoration/creation attempts.

Forested palustrine wetlands are being lost at up to five times the rate of upland forests, according to a recent review of U.S. Forest Service data (Abernethy and Turner 1987). These habitats have been studied for plant-water relationships, and the water purification values of trees such as cypress are now well understood. Still, little has been done to create such forests beyond tree planting in agricultural settings, and much needs to be learned about the management of woody succession, the creation of natural understory communities, and the impoundment of waters to create bottomland habitat for wildlife.

Along the coasts, restoration efforts have been widespread (but not extensive) in intertidal marshes dominated by cordgrass, in mangrove forests, and in subtidal seagrass beds. Compared to inland restoration projects, coastal systems involve fewer plant species. Although providing monotypic vegetation (e.g., cordgrass) is often the immediate restoration objective, the ultimate goal is to provide habitat for a diverse coastal animal community that includes benthic infauna, fishes, terrestrial and aquatic insects, and birds. In California, mitigation agreements often require enhancement of habitat for target species, such as commercially valuable fishes or mammals, waterfowl, or plants and animals that are threatened with extinction and protected by federal and state laws.

Most projects involve modifications of former or degraded wetlands. Because many freshwater wetlands have been degraded by sedimentation, water turbidity, eutrophication, or altered water levels, and because many coastal wetlands have been filled or diked, there are numerous opportunities to restore or enhance existing sites. Some mitigation projects attempt to compensate for lost area by changing one wetland type (e.g., shallow water) to another (e.g., deeper water), or vice versa. Few projects replace lost wetland by converting upland to new wetland. A few attempts have been made to create vernal pools from upland habitat for the purpose of conserving endangered plant species. However, upland conversions or deeper water conversions are complex and expensive, and less likely to achieve agreed-upon goals than enhancement of degraded sites. Most former wetlands sites retain at least some vegetation and/or seed banks, and thus have potential for recovery. This is especially true of wildlife habitat development using water control structures and of the construction of farm ponds in the southern Great Plains, which often occurs in small drainages.

SETTING GOALS AND EVALUATING SUCCESS

Evaluating whether an attempt to create or restore a wetland has been successful is always controversial, largely because criteria for success differ. As Josselyn et al. (this volume) reiterate, success may be viewed as replacement of natural functional values or as compliance with a specific contract. The former is often the mitigation requirement, but natural functions are too complex to be identified in detail in a construction contract. The reviewers agreed that goals are too often vague or unrealistic. On the other hand, objectives listed in a contract may be too narrow in scope or too few in number.

The overall recommendation is to improve goal setting by beginning the mitigation permit process with a thorough evaluation of functions that will be lost when the wetland is destroyed or modified. In order to set goals for in-kind replacement, it is essential to know how the wetland is functioning; then, mitigation can be planned, and compliance of the resulting project evaluated. In discussing restoration/creation projects, the term "success" is best avoided or used only with qualifiers that identify the measurement criteria. Scientifically defensible standards are needed, based on research to develop suitable sampling protocols and identify appropriate reference (comparison) data sets.

Follow-up efforts to evaluate progress toward some goal have been almost totally lacking in the mitigation process. Legal mandates to do so vary by project and often are not enforced. A few studies have incorporated vegetation assessments of the mitigation sites, but quantification is often lacking and the timing of the assessment may be inadequate (e.g., two weeks after planting is insufficient to distinguish live from dead cordgrass). It is imperative that constructed wetlands be persistent. Reviewers agreed that more detailed and longer-term monitoring programs are required to determine if wetland functions are being replaced in perpetuity. Elsewhere in this volume (cf. paper by Erwin), specific suggestions are made for evaluating wetland ecosystem development.

Long-term commitments to maintain restored/created wetlands seem rare except in

government agency projects, where weed control and maintenance of dikes and water-level control structures are often included in the longrange plan or forced by local advocates. Coastal wetlands are dynamic, and mitigation wetlands won't necessarily develop according to engineering or landscape plans. Initial seedings or plantings may not perform as expected due to weather, substrate type, elevation, or other unpredictable conditions. Water regimes may not meet expectations. Thus, many reviewers recommended that projects provide for "midcourse corrections"-- recognizing that something

unplanned may happen. The conscientious evaluator sees the need for a change of direction to meet the original or changing goals, but contracts may not allow it. Such readjustments are more common in wildlife or flood control projects where goals are more general and perhaps less restrictive. Ongoing monitoring and evaluation of data can and should allow for readjustments. If an unplanned event is beneficial to the region, it can be capitalized upon; if it is a problem, plans can be made to correct it.

THE ROLE OF RESEARCH

The process of restoring wetlands involves at least three steps that can benefit from scientific research.

Step 1: Setting general (large-scale, region-wide) goals. Usually these are loosely stated as "maintain regional biodiversity" and/or solve societal problems, such as "improve water quality" or "enhance fisheries" or "reduce shoreline erosion". For this step, the kinds of information needed include: a) broad surveys of species distributions and knowledge of the relationships of species and their biotic and abiotic habitats and; b) general models of wetland functions for filtering materials from flowing water, supporting fisheries, and reducing hydrologic hazards. The fields of study range from taxonomy, biogeography, and landscape ecology, to water and soil chemistry and hydrology.

Step 2: Specifying project objectives and implementation procedures. The targets here are usually biological ones – with waterfowl, fisheries, endangered species, and/or selected vegetation types to be enhanced or exotic and pest species to be removed. Altering the topography or changing channel or shoreline morphometry is often prescribed. The information required includes detailed knowledge of species-habitat relationships and existing hydrology; in many cases, hydrologic models of existing and future changes in water circulation and sediment distribution will also be needed. Plant and animal population ecology, autecology, sedimentology, and hydrology are fields of study that can contribute understanding at this stage of restoration planning.

Step 3: Assessing how well the project matches its goals. Monitoring plans and on-site sampling are needed to characterize the effectiveness of restored, enhanced, or created wetlands. Controversies over whether projects are successful or not have already developed, and it is not clear which aspects of the project must be measured (contract compliance versus wetland functional value). In the future, it is likely that the methods of sampling the site and the data analysis required to interpret the results will also become more controversial, especially if penalties are established for inadequate mitigation. Sampling design and statistics become important.

INFORMATION NEEDS: SIMILARITIES AMONG REGIONS

The reviewers agree on one general principle---that mitigation efforts cannot yet claim to have duplicated lost wetland functional values. It has not been shown that restored or constructed wetlands maintain regional biodiversity and recreate functional ecosystems--there is some evidence that constructed wetlands can <u>look</u> like natural ones; there are few data to show they <u>behave</u> like natural ones. We can plant cordgrass gardens, but we don't know how well they resemble native cordgrass ecosystems.

The restoration planning process does not include baseline studies of wetland ecosystem functioning, i.e. the dynamics of the wetland. Permits may require inventories, but these are rarely more than "snapshots" of the ecosystem, i.e., one-time characterizations of structure.

The greatest need is to understand wetland hydrology. As one hydrologist concluded, the interaction between wetlands, surface water, and ground water is still poorly understood or documented for most wetland types. The interactions that occur in wetlands among hydrologic elements, soils, water quality, and plant communities are rarely studied long enough, or in sufficient detail or precision, to provide complete understanding. We need to understand wetland hydrology before we can effectively understand any of the other interactions or processes that occur in wetlands. The range of hydrologic conditions typical for each wetland type, and the extremes that stress or destroy each wetland type, must be determined (R. Novitzki, U.S.G.S., pers. comm.).

A widespread need is to understand the relationships between wetland species and wetland topography. Grading must be planned and implemented with high precision---a few centimeters too high or too low will prevent the desired community from developing. While the concept seems simple, one of the most common errors in site construction is incorrect elevation.

Closely tied to hydrology and topography is the need to understand the importance of substrate type to wetland species. It is not yet clear how particle size and organic matter content interact to influence the establishment, distribution and growth of plants and animals, or the chemistry of the soil (e.g., pH, nutrients, oxygen, sulfides).

Several reviewers identified the need for more information about the gene pools that will be affected by wetland alterations. There is concern both about loss of local diversity and introduction of "alien" genes during transplantation of stock from distant sources. Because of ecotypic variation, foreign plants may lack necessary adaptations for environmental conditions at the transplant site. Such shortcomings may not be obvious until several years after transplantation, if the gene lacking is one that allows tolerance to rare extremes in temperature, salinity, or other conditions. It is also possible that foreign stock

might outcompete local material in the short run and eliminate important genes from remnant populations. Because there are so many unknowns, several reviewers recommended: that transplant stock be taken from the nearest possible source, that nursery grown stock be labeled to specify the location where seeds or sprigs were obtained, and that contracts require local stock.

More information is needed to predict which methods of planting will achieve vegetative cover most rapidly across a variety of site conditions. Existing techniques include: 1) reliance on natural germination, often enhanced by water level management or irrigation; 2) seeding; 3) planting of tubers, rhizomes or whole emergent plants; and 4) planting of trees from cuttings, dormant poles, or potted plants.

Individual reviewers identified additional information needs for problems that are widespread among regions of the U.S.: 1) We need to understand what conditions favor and discourage nuisance species. Weedy exotics are more likely to invade disturbed sites; they may outcompete the restoration target species. Both preventative and control measures are needed. 2) We need to understand the dispersal of plants and the movements of animals among wetlands. Linkages with adjacent wetlands may be cut, so that the native species may not have ready access to the mitigation site. 3) We need to know more about the content of toxic substances at mitigation sites. Old landfills may be exposed by grading, heavy metals and organic toxins may be present in concentrations high enough to stress transplants and reduce their survival. The mobility and the potential for trophic concentration of exposed materials need to be predictable so that hazards can be identified. 4) We need to understand wetland soil chemistry. Nutrient dynamics are influenced by inundation and exposure. Aeration of some wetland soils (cat clays) may lead to very low pH and soils that retain their acidity for many years.

INFORMATION NEEDS: DIFFERENCES AMONG REGIONS

The concerns of reviewers differed widely by region and wetland type:

1. The scale of restoration problems differs enormously from region to region. In Louisiana, 40 square miles of wetland are being lost each year. Along the Florida coast, mangrove forests are being chipped away a few hectares at a time.

2. Sedimentation problems differ drastically by

region: In Louisiana, river flows need to be redirected so that sediment-starved marshes will accrete and keep up with subsidence and rising sea level. In southern California, sediment-choked lagoons are filling too fast. The tidal prism declines, and the ocean inlet becomes blocked to tidal flow. Extreme environmental conditions eliminate species with narrow ranges of tolerance.

3. Dredge spoil islands can provide an

important substrate for marsh creation where the coastal shelf is flat and wide (e.g., Atlantic and Gulf Coasts); they compete for rare subtidal habitat where the shelf is steep and narrow (Pacific Coast). In most regions, bay disposal is not permitted.

- 4. The functions that are most valued differ for each region.
- a. Hydrologic benefits that are most valued range from shoreline anchoring along the Atlantic Coast, to flood storage along major rivers, to providing wet habitat for wetland plants and animals in southern California.
- b. Water quality problems may focus on sediment load in Louisiana and industrial wastes in the northeast.
- c. The dominant vegetation differs, and research on transplanting cordgrass in North Carolina doesn't necessarily transfer to problems concerning mangroves in Florida or sedge-dominated marshes in Oregon. Where endangered plants are present (e.g., Mesa mint in vernal pools, salt marsh bird's beak in coastal marshes), very specific vegetation plantings are called for. One might expect that a single transplanting protocol could be developed, at least for sea grasses, which occur nearly everywhere along the nation's coast.

including Hawaii and Alaska. But, among the ecological regions, the species grow differently and transplanting recommendations do not transfer from one region to the next (cf. Fonseca, this volume).

- d. The animal uses of different wetland types vary by region. In the Pacific Northwest, and the Atlantic and Gulf of Mexico, wetlands may be managed for various fisheries, while some in San Francisco Bay may be designed for the endangered salt marsh harvest mouse, and many in southern California and Florida are managed for endangered birds.
- 5. Finally, regions differ in information availability, which is a function of the time span over which scientists have been involved in restoration research (10+ years in N. Carolina), the number of projects that have been done in a region (e.g., Florida mangrove work), the type of restoration problem (e.g., U.S. Army Corps of Engineers Dredged Material Research Program) and whether or not anyone has taken the initiative to review past projects (e.g., Shisler's work in New Jersey).

Because of these different information needs, individual papers provided research recommendations specific to their region or a single wetland type.

RESEARCH STRATEGIES

To meet the wide variety of information needs, we propose a research program (Figure 1) that is based on improved understanding of wetland functioning (a national wetland ecosystem initiative), that will characterize similarities and differences in the functioning of natural and constructed wetlands (comparisons within regions), and that will respond to specific needs for local projects and regional regulatory personnel (demonstration sites, each with an experimental component). Of these three goals, the first is broad and openended, requiring a long-term funding commitment and many investigations; yet a commitment to basic understanding underlies all wetland science. The second and third goals focus on comparisons within biogeographic regions and these studies would provide the most rapid and direct input to regulatory personnel. The rationale for each research goal is discussed, with priorities for the types of studies that should be undertaken:

I. NATIONAL WETLAND ECOSYSTEM RESEARCH PROGRAM

A national wetland ecosystem research program is needed to provide better understanding of wetland ecosystem functioning, wherein science is applied to wetland restoration and construction. We need to move from descriptive to hypothesis generating and testing studies. Long-term efforts of 5 to 15 years and multidisciplinary involvement is Studies of soils, chemistry, required. microbiology, and physiology of wetland components must be included. A national program encompassing many wetland types would allow an interactive and creative setting for basic science, as well as problem solving. Where one branch of science has provided predictive powers (e.g., non-point source pollution models and lake restoration models), technology transfers should be included in the research programs (O. Loucks, Butler University, pers.

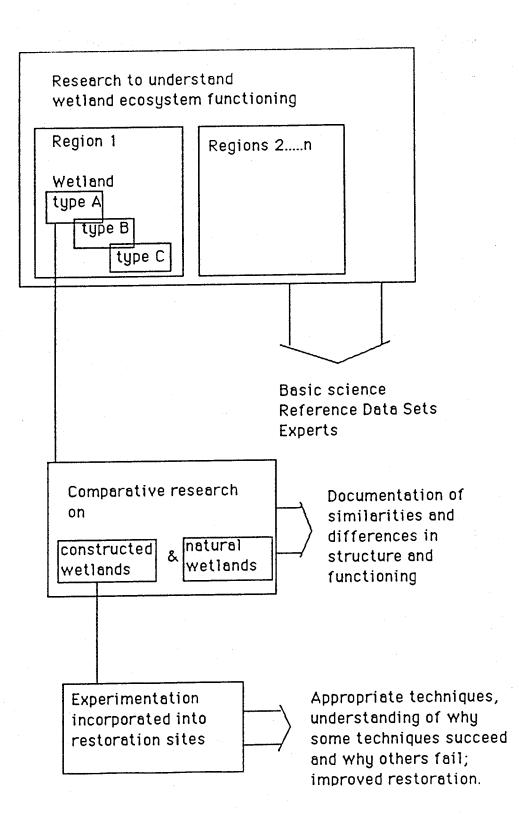


Figure 1. Research strategy to improve wetland restoration programs. Elements should be implemented simultaneously, i.e., research need not proceed from top to bottom.

comm.). Studies of vegetation should recognize the dynamic, often stochastic, nature of wetlands that are subject to catastrophic events and rare environmental extremes (W. Niering, Connecticut College, pers. comm.).

Current ecosystem research programs (e.g., NSF-LTER program) focus on a few sites chosen to represent major biomes. We recommend a broader approach for wetland ecosystem research that focuses on wetland types---not just a single site for each type but an understanding of wetland types with a biogeographic region---to provide reference data sets that characterize the spatial and temporal dynamics of ecosystem structure and functioning. Specific studies should address:

- 1. The history of species composition, microstratigraphy, development of organic soil deposits and other soil characteristics. While considerable work of this type has been done in peat beds and bogs, goals have focused on describing climate and species change, and have been less oriented to processes and changes in functional components of the system.
- 2. The importance and functional significance of organic soil and of the chemical and biological processes in wetlands.
- 3. The geochemical and geomorphological processes that influence soil-water holding capacity, movement and quality.
- 4. Relationships between substrate type and geomorphology to wetland autonomy, e.g., perched wetlands, water-table wetlands, and flow-through basins.
- 5. Biochemical processes of nutrient turnover at various water regimes. The relationship of macroinvertebrates to nutrient dynamics.
- 6. Life-history patterns of plants at various water regimes, especially minima and maxima. Plant responses to fixed-water regimes.
- 7. Persistence of communities and resilience to extreme events.
- 8. The relative values of wetlands and uplands in performing hydrologic functions such as flood desynchronization and ground water recharge.

II. LANDSCAPE-LEVEL COMPARISONS

Landscape-level comparisons of natural and constructed wetlands are needed to understand controls on short and long-term achievement of restoration goals. Within regions and within wetland types, we need to identify the rates with which constructed wetlands approach the functional characteristics of more natural systems, the factors that slow wetland development, and the techniques for accelerating the achievement of restoration goals. Pilot studies are underway in Florida, the Pacific Northwest, and Louisiana, with funding from EPA. Their focus is on structural similarities and differences between constructed and "reference" wetlands (M. Kentula, NSI Technology Services, Corp., pers. comm.). These studies need to be extended to identify beneficial attributes and shortcomings of wetland mitigation projects and to identify causes of successes and failures in developing the proper hydrologic and biologic functions. They also need to be extended to all regions of the country.

Reviewers provided a number of specific suggestions for research. These include:

- 1. Determination of the range of hydrologic conditions typical for each wetland type, and identification of the extremes that stress or destroy each wetland type. Important questions are: what changes in groundwater are tolerable; what degree of streamflow alteration is permissible; what degree of salinity change will alter ecosystem structure; what degree of sediment input can the ecosystem absorb?
- 2. Physiological requirements and tolerance of plants to soil and water chemistry (including salinity) and temperature. Important questions for natural and constructed wetlands are: is nitrogen fixation similar; is the nutrient trapping function present; do toxic materials have similar impacts; is productivity similar; are the species groupings likely to persist?
- 3. Genetic make-up of hydrophytes across their distributional range. It is important to know if the vegetation in constructed wetlands has the potential to withstand extremes in physical and biological (e.g., insect irruptions) conditions.
- 4. Cumulative impacts of adjacent projects on hydrology and water quality of the developed site. Can the constructed wetlands persist within regions where multiple impacts occur?
- 5. Ecological merits of mitigating damages onsite vs. off-site and with restoration vs. construction efforts. Can regional biodiversity and functional values be maintained with off-site mitigation; are newly constructed systems less likely to succeed than restored systems?

- 6. Weed problems and control methods. It is hypothesized that constructed wetlands are less resilient than natural systems, and that considerable effort will be needed to control weedy species.
- 7. Studies of various "buffer concepts", including protective zones (bands around wetlands) that might reduce negative impacts at the upland-wetland interface. How broad must buffers be, and what qualities must they possess to protect functional values? Are requirements similar for natural and constructed systems?

The comparative research programs should include interaction with regulatory agencies to provide rapid information transfer. The research should analyze monitoring data from regional restoration sites to identify problems and evaluate the need for mid-course corrections. The biological goals of ongoing and future restoration projects should be updated continuously as information on regionally significant species becomes available.

Finally, we recommend that the regional approach initiated in this review book be augmented with preparation of <u>regional</u> resource information banks that list high-priority restoration goals, characterize additional restoration projects by describing their problems and achievements, and continue to update the literature on restoration within the region and nationwide.

III. WETLAND RESTORATION DEMONSTRATION SITES

Wetland restoration demonstration sites with manipulative experimentation and rapid information transfer are needed to improve restoration projects and to foster a close working relationship between regulatory personnel and scientists---beyond the publication of research findings. Wetland scientists can offer new data, but there should be incentive and opportunity to contribute more---those scientists interested in wetland restoration can identify questions that should be asked of permit applicants and can offer opinions based on unique experiences. In many situations, this interaction already exists and should be fostered. In other situations, it needs to be developed. Therefore, we suggest that EPA fund at least one restoration research program in each of its regions.

The priority goals of the research program should be to develop best restoration methods, to understand the causes of successes and failures, to transfer information to regulatory personnel, and to provide expert consultation on highly controversial permits. The criteria used to identify suitable research programs should include the following:

- The mitigation project(s) should be "representative" of the region---preferably, it will include more than one type of habitat type, including the one most commonly mitigated in the region. At least one reference site should also be selected.
- 2. The project should include an experimental component, so that cause-effect relationships can be tested. At least some of the region's important questions should be answerable through manipulative experimentation at the restoration site.
- 3. There should be a designated mechanism for rapid information transfer to regulatory personnel, including field site visits and video or slide shows. Where multiple responses to the requests for proposals are obtained, on-site reviews that include regulatory personnel should be implemented. This review process alone would identify specific problems, sites, and available expertise.
- 4. There should be opportunities for several experts in the region to interact with agency personnel---in reviewing the research program and in evaluating successful and unsuccessful mitigation programs.
- 5. The research program should begin with 2-3 years of intensive study, and include a longterm component, if only reevaluation at 5, 10 and 15-year intervals. Continued commitment by funding agencies will allow the most basic restoration question to be answered, i.e., are we creating gardens or functional, resilient ecosystems? Long-term projects will insure that advice continues even after regulatory personnel change.

Specific objectives should be geared to each region according to recommendations in this volume; they include studies of each of the research objectives recommended above, plus detailed, site-specific studies identifying and investigating:

- 1. Dependencies between animals, plants and substrate, including hydroperiods required by individual plant species, host specificity of herbivorous insects, dependence of infauna on substrate texture, nesting and feeding requirements of birds. Special, detailed studies are needed for each region's rare and endangered species.
- 2. Merits of using natural seed banks or seedbearing mulch from other wetlands vs.

adding seeds and the merits of various planting techniques.

- 3. Required watering regimes (irrigation requirements, if any; elevation and inundation tolerances), fertilizer needs, and salinity tolerances for species planted at the site. The value of (need for) organic soil for successful plant establishment.
- 4. Control regimes to reduce or eradicate local nuisance species.
- 5. Indicator species that can help quantify wetland functions, e.g., use of invertebrates as measures of food chain support; abundance of blue-green algae or legumes as indicators of nitrogen fixation potential; presence of clean-water species of fishes or invertebrates that indicate filtering functions.

IV. PRIORITIES FOR FUNDING

If EPA research budgets are limited, every

attempt should be made to identify other federal. regional, and local sources of research support, so that efforts can be coordinated. Immediate funding of regional demonstration sites will provide the most direct contribution of scientific understanding to improved restoration (Strategy III). A long-term commitment to systematic data gathering (monitoring) of selected sites will be necessary to understand if restored wetlands have the resilience to persist well into the future. Expansion of research to compare a diverse selection of wetland types within and among regions (Strategy II) would broaden the basis for sound management. Finally, the commitment to understanding wetland functioning at the broadest geographic scale (Strategy I) is basic to wetland science. There will be progress toward this goal if Strategies III and II are adopted. The demonstration sites and regional comparisons are important components of the research program needed to insure successful restoration and management of the nation's existing wetland resources.

CONCLUSION

There is a national need to understand wetland functioning at its most basic and detailed levels, to compare natural and constructed wetlands within biogeographic regions, and to test methods of restoring wetlands using manipulative experimentation. Wetland research should be directed toward the proximate goal of preserving wetland values, and ultimately, of understanding the details of how wetlands function. Problems and objectives involve different research levels (e.g., size of areas, time scales, precision and complexity). Some problems require immediate solutions for crisis situations; with answers based on research that uses a less precise level or a smaller size scale. The research program must build shortterm goals into a long-term design, both to gain perspective and to prioritize projects and funding.

Interaction between researchers and regulatory personnel will help solve practical problems and crisis decision-making and help develop technology for restoring degraded wetlands or constructing new ones. Transfer of information between programs will enhance effectiveness and aid in research problem identification. A national program of wetland ecosystem research will move the process of wetland construction, restoration and enhancement from trial-and-error to a sound management program.

LITERATURE CITED

Abernethy, Y., and R.E. Turner. 1987. U.S. Forested Wetlands: 1940-1980. <u>BioScience</u> 37:721-727