Natural Floodplain Functions Alliance Webinar

Reforming Federal Support for Risky Development

Hosted by the Association of State Wetland Managers

Welcome!


If you have any technical difficulties during the webinar you can send us a question in the webinar question



box or call Laura at (207) 892-3399 during the webinar.

Presenters





David Conrad, Consultant, Water Resources Policy, and Edward A. Thomas, Esq. President, Natural Hazard Mitigation Association

NFFA Webinar Series Moderator



Jeanne Christie,

Association of State Wetland Managers

Agenda

(5minutes)



- 2) Reforming Federal Support for Risky Development (20 minutes)
- 3) Beyond Federal Reform: Next Steps(20 minutes)
- 4) Comments, Suggestions, Discussion & Questions and Answer (20 minutes)
 5) Wrap-up (5 minutes)

Audio

After joining the webinar, open the Audio panel on the right hand side of your screen.

 Telephone Mic & Speakers 	(test)	Ed
MUTED	4>000000000	

VoIP Users

Select **Mic & Speakers**. You must have speakers and a microphone to communicate.

Audio

Telephone Users

Select **Telephone** in the Audio pane. You will see the call-in number, an access code and



audio PIN that will allow us to unmute your line if you wish to ask a question during the webinar.

When using the **telephone**, please mute both the speakers and microphone on your computer, as they may cause an echo.

Audio

Telephone Users

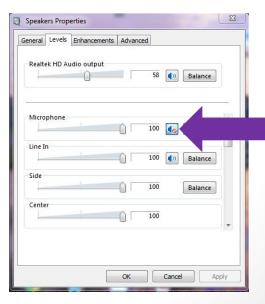
Click on the speaker icon on the



Speakers

bottom right of your screen and click on the speaker to mute or slide the bar down.

Click on Speakers, then click on the icon next to microphone to mute.



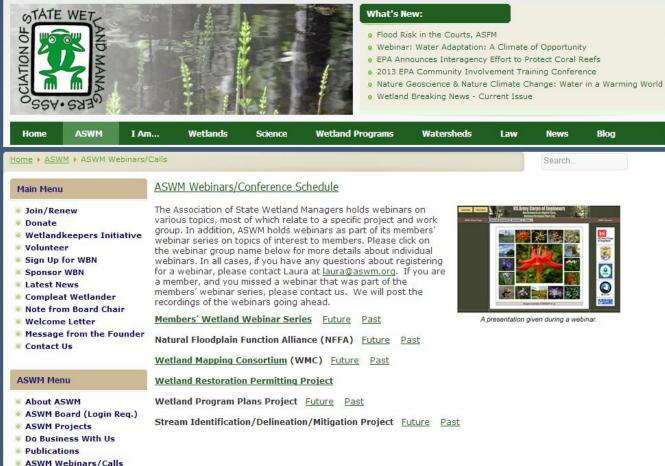
Webinar Recordings

The recorded webcasts and PowerPoints for the July 2012 through April 2013 are available.



Webinar Schedule/Recordings

Association of State Wetland Managers - Protecting the Nation's Wetlands.



ASWM Webinars/ Calls

Webinar Schedule/Recordings

Monday, April 8, 2013 3:00 p.m. EST (2:00 p.m. CST, 1:00 p.m. MST, 12:00 p.m. PST)

Webinar: Mapping Floodplains in Iowa Part II

The Iowa-Cedar Rivers Basin is home to Iowa's largest university and second largest city and supports millions of acres of agriculture. Intensive land use and altered hydrology have resulted in erosion, loss of natural habitat and impacts on water quality from nutrients and sediment. Additionally, the Cedar River flood in 2008 devastated crops and property and caused more than \$10 billion in damages in the region. This catastrophe prompted the creation of the Iowa-Cedar Watershed Interagency Coordination Team, a multi-agency, multi-stakeholder effort convened to reduce flood risk, improve water quality, and conserve habitat. The Nature Conservancy is supporting the work of the Interagency Team through identification, analysis and mapping of ecosystem services. A critical first step in this process is mapping the floodplain, and in this webinar we will discuss our approach for delineating the floodplain for the IA-Cedar Rivers Basin.

Kris Johnson is the Ecosystem Services Scientist for the North America Freshwater Program of The Nature Conservancy. In this role he works with pilot projects to provide scientific support that can highlight how floodplains can be managed to minimize risk, support communities and sustain healthy and productive ecosystems.

Jan Slaats is a GIS Manager for the North America Conservation Region of The Nature Conservancy. His projects typically span multiple ecoregions or States. Working together with TNC's Science team, his focus has been on the impact of wind energy development and floodplain mapping.

To view presentation, click here.



Part 1: Kris Johnson, The Nature Conservancy



Part 2: Jan Slaats, The Nature Conservancy



Part 3: Questions & Answers

Future Schedule



- NFFA Alternates between conference calls and webinars each month. Future dates and times will be based on survey results
- NFFA webpages are located at: <u>http://aswm.org/watersheds/-</u> <u>natural-floodplain-function-alliance</u>
- Steering committee schedule: In addition to the NFFA calls and webinars, steering committee conference calls are held on the 4th Thursday of each month at 3:00 p.m. eastern. If interested in participating on the steering group, please contact Shana Udvardy at <u>sudvardy@gmail.com</u>

Future Schedule (2013_



- October 21 at 3:00 p.m. eastern conference call
- November 18 at 3:00 p.m. eastern webinar
- December 9 at 3:00 p.m. eastern conference call

Currently conference calls and webinars are generally held alternating months on the second Monday of the month at 3:00 p.m. eastern, 2:00 central, 1:00 mountain, and 12:00 pacific – October and November have been moved a week later due to holidays on the 2nd Monday those months.

Next Steps

- This is part of the monthly series of webinars and conference calls for participants in the Natural Floodplain Function Alliance
- This webinar will be recorded and will be posted to the NFFA web page following post processing (@ 3 weeks)
- If you would like to identify future topics you would like please contact Shana Udvarney, <u>SUdvardy@ccap.org</u>



Agenda

(5minutes)



- 2) Reforming Federal Support for Risky Development (20 minutes)
- 3) Beyond Federal Reform: Next Steps(20 minutes)
- 4) Comments, Suggestions, Discussion & Questions and Answer (20 minutes)
 5) Wrap-up (5 minutes)

Changing over to David's Computer...



Questions/Discussion



Thank You for Participating!

